# STATUS PERFORMANCE ASSESSMENT: BIODIVERSITY CONSERVATION ON WESTERN AUSTRALIAN ISLANDS

PHASE 1





Conservation Commission of Western Australia



Conservation Commission performance assessments are undertaken primarily to fulfil the functions described in S 19(g) of the Conservation and Land Management Act 1984. That is to "assess and audit the performance of the Department and the Forest Products Commission in carrying out and complying with the management plans". They will also help inform its policy development function and its responsibility to advise the Minister on conservation and management of biodiversity components throughout the State.

This performance assessment was undertaken in accord with the "Conservation Commission policy and guidelines for the performance assessment of conservation reserve and forest management plans and biodiversity management in WA". Further details are available at www.conservation.wa.gov.au.

The use of Department of Environment and Conservation (DEC) data for the production of this report is acknowledged.

Approved at Conservation Commission meeting –11<sup>th</sup> May 2009

Conservation Commission of Western Australia

Corner of Hackett Drive and Australia II Drive

Crawley WA 6009

# **CONTENTS**

EXEC	UTIVE SUMMARY	1
1.	INTRODUCTION	2
1.1	Background	2
1.2	Methodology	3
2.	WESTERN AUSTRALIAN ISLANDS THAT ARE VESTED IN THE COMMISSIO	N 4
2.1	Terrestrial biodiversity conservation values of Western Australian islands	4
	2.1.1 Kimberley Region	5
	2.1.2 Pilbara Region	6
	2.1.3 Midwest Region	8
	2.1.4 Swan Region	.10
	2.1.5 South West Region	.10
	2.1.6 Warren Region	.10
	2.1.7 South Coast Region	.11
2.2	Littoral zone biodiversity conservation values of Western Australian islands	.13
2.3	State of knowledge of Western Australian island biodiversity	
	2.3.1 Terrestrial	
	2.3.2 Littoral zone	.15
3.	CONTEXT	.15
3.1	Biosecurity	.15
	3.1.1 Quarantine	.17
	3.1.2 Surveillance	.17
	3.1.3 Eradication	.17
	3.1.4 Biosecurity synthesis	.17
3.2	Climate change	
	3.2.1 Sea level and ocean current changes	.18
	3.2.2 Storm surge, cyclones	
	3.2.3 Oceanic current changes	
	3.2.4 Temperature and rainfall	.19
	3.2.5 Climate change and fire	.20
3.3	Fire regimes	.20
3.4	Context – Findings	.20
3.5	Context – Recommendations	.21
4.	PLANNING	.21
4.1	Security of tenure	
4.2	Seaward limit of reserve	
4.3	Management Plans	.22
4.4	Translocations	.23
4.5	Ranking islands for conservation surveillance and management	.25
4.6	Planning – Findings	.26
4.7	Planning – Recommendations	
5.	INPUTS	.27
5.1	Inputs – Findings	.28
5.2	Inputs – Recommendations	.28
6.	MANAGEMENT SYSTEMS	
6.1	Management systems – Findings	.29
6.2	Management systems – Recommendations	
7.	OUTPUTS	
8.	OUTCOMES	.30
8.1	Outcomes – Findings	.30
8.2	Outcomes – Recommendations	
9.	REFERENCES	.32

Status Performance Assessment - Biodiversity Conservation on Western Australian Islands

#### ATTACHMENT

Ward, T.J. (2008). Brief Overview of Littoral Zone Conservation and Management Issues of Western Australia's Islands. Greenward Consulting, Perth WA.

#### **APPENDICES**

- APPENDIX 1List of vested larger islands by region, with summary ancillary dataAPPENDIX 2Extract from 'Mammals on Islands Database' for vested islands
- APPENDIX 3 Extract from 'Seabird Breeding Islands Database' for vested islands
- APPENDIX 4 Extract from WA Marine Turtle Project database
- APPENDIX 5 Limited WA island bibliography
- APPENDIX 6 Department of Environment and Conservation response to the findings and recommendations in this report

#### **EXECUTIVE SUMMARY**

Western Australia's island reserves represent a valuable part of the State's biodiversity conservation estate. Of the islands, islets and rocks in Western Australia (WA), 635 (24.7%) are vested in the Conservation Commission as conservation reserves.

These island reserves harbour threatened species that have become extinct or have greatly declined on the mainland. Many islands are unaffected by the key threatening processes causing decline of mainland biodiversity such as grazing, altered fire regimes, pests and diseases, urban development and pollution. However, in WA, there have been several mammal extinctions associated with introductions of exotic predators to islands and introduction of herbivores has caused ecosystem degradation. The establishment of weeds on conservation reserve islands is also a significant issue. Feral animals have been eradicated on numerous WA islands, including the very important Barrow Island.

In total there are 29 recommendations for future action in this report. Biosecurity management action is needed at three levels to prevent additional extinctions on islands and degradation of island ecosystems: quarantine, surveillance and eradication. Global warming and the resulting climate change will further impact on global biodiversity already significantly affected by other threatening processes. Translocation is one of a limited number of management actions that are available to limit the effects of climate change on biodiversity. Translocation on islands of highly threatened animals such as Gilbert's potoroo, dibbler, mala and djoongari has led to a significant improvement in their conservation status.

Many island conservation reserves are not covered by management plans, including some with very high nature conservation values. Allocation of resources (staff and financial) to island biodiversity conservation is limited, even where management plans exist and many high-value islands are inadequately managed. With increasing boat ownership and growth in the charter boat industry, the number of people visiting island conservation reserves is increasing. Major issues relate to biosecurity surveillance, wildfire response, and climate change planning and response. A ranking system that can be used by policy makers and management actions.

The process of reserving islands for biodiversity conservation and vesting islands in the Conservation Commission of Western Australia has proved a successful method of conserving Western Australia's biodiversity. Many island conservation reserves have been proclaimed Class A under the Land Administration Act, however, a few are Class B and many are not classified. The littoral zone of islands contains valuable biodiversity that needs protection in its own right and also provides energy and food for terrestrial organisms. Islands where the contiguous terrestrial, littoral and subtidal zones are (or could be) placed within a highly protected reserve system are likely to make an extremely valuable contribution to the biodiversity conservation reserve system.

The major gaps in the reserve system are in the Kimberley, where there are 343 islands more than 20 ha (only 2% of which are conservation reserves) plus many smaller islands, and the Houtman Abrolhos (150 islands, islets and rocks), which are vested in the Minister for Fisheries.

## 1. INTRODUCTION

## 1.1 Background

The Conservation Commission of Western Australia is a statutory body set up under the *Conservation and Land Management Act 1984*. Pursuant to section 19(1)(g) of the Act, the Commission has responsibility to assess and audit the performance of the Department of Environment and Conservation (DEC) and the Forest Products Commission in carrying out and complying with management plans. 'Status Performance Assessments' (SPA) are conducted with the agreement of DEC and focus on documenting the status of the biodiversity in a geographic area to provide an overall view of management performance. Performance assessments help inform the Conservation Commission's policy development function and its responsibility to advise the Minister on conservation and management of biodiversity components throughout the State.

The Commission decided to conduct a SPA of biodiversity conservation on Western Australian islands. The assessment has a broad focus. Phase 1, reported here, covers islands vested in the Commission. A recommended second phase (see recommendation under section 8.2) would assess biodiversity conservation on islands that are not vested in the Commission.

Of the 2562 islands, islets and rocks in Western Australia (WA), about 635 (24.7%) are vested in the Conservation Commission. Of these, 235 make up the Archipelago of the Recherche, 180 comprise the Montebello Islands and 28 are within the Dampier Archipelago. The major gaps are in the Kimberley, where there are 343 islands more than 20 ha (only 2% of which are conservation reserves) plus many smaller islands, and the Houtman Abrolhos (150 islands, islets and rocks), which are vested in the Minister for Fisheries.

WA's islands have very high biodiversity conservation values. They conserve unique subsets of Australia's continental biodiversity, they harbour threatened species that have become extinct or have greatly declined on the mainland, they have genetically-unique populations of mainland species, they provide breeding sites unaffected by terrestrial predators (including exotic predators such as foxes, cats and rats) for sea turtles, seabirds, seals and sealions, and most are unaffected by most of the threatening processes causing decline of mainland biodiversity such as grazing, altered fire regimes, pests and diseases, urban development and pollution. The littoral zone of islands contains valuable biodiversity that needs protection in its own right and also provides energy and food for terrestrial organisms.

Worldwide, islands are of two major types: oceanic (usually derived from mid-ocean volcanic or tectonic action) and continental (or landbridge) islands on continental shelves—sometimes these are called 'offshore' islands. None of the islands within the jurisdiction of the State of Western Australia are oceanic in origin. Most WA islands are continental in origin, having separated from the Australian mainland between 14,000 and 6,000 years before present as sea levels rose at the end of the last Pleistocene glaciation. Cays, accumulations of sand and/or coral rubble on reefs, usually have a more recent origin.

WA's islands can be divided into two groups:

• islands with mainly terrestrial values, containing unique ecosystems resulting from subsets of mainland ecosystems; many terrestrial-value islands are large enough to allow vegetation communities to grow away from the immediate influence of sea spray, and

• islands with mainly marine values (seabird breeding and resting, sea turtle breeding, seal and sealion breeding and haul-out sites); marine-value islands can be cays (sand and/or coral rubble) or small rocky islands and islets with or without beaches.

On some islands both values are present, as turtles nest on large islands such as Barrow Island and seabirds will use many beaches and headlands on larger islands for resting.

## 1.2 Methodology

The Conservation Commission employed Dr Andrew Burbidge as the assessor. The objective of the assessment was defined as 'Provide a systematic, documented and objective process that will assess the overarching status and specific objectives of biodiversity conservation on Conservation Commission vested WA islands'. The scope was defined as 'The assessment will be of full scope (e.g. a broad range of geographic locations). The final report will include descriptions of locations, responsible organisational units, broad activities and processes', and the assessment depth was defined as 'The assessment will be of limited depth (e.g. seeking overview level information on current status and management systems)'.

As many vested islands extend to low water mark and therefore protect littoral (inter-tidal) sedentary organisms, the Commission also let a contract to Dr T.J. Ward (Greenward Consulting) to provide a brief overview of littoral zone conservation and management issues of WA islands. The report is provided as Attachment 1.

A workshop was help on 6 March 2008. Attendees included:

- Conservation Commission members and staff,
- A member of the Marine Parks and Reserves Authority,
- DEC staff: representatives of all Regions (except Goldfields), Science Division, Parks and Visitor Services Division and Nature Conservation Division (Management Planning Branch, Marine Planning and Policy Branch, Species and Communities Branch, and Environmental Management Branch).
- Dr Nic Dunlop, seabird expert, representing the Conservation Council.

Mr Ron Johnstone (a seabird expert, WA Museum) and Dr Kellie Pendoley of Pendoley Environmental (a sea turtle expert) were unable to attend.

Workshop attendees were sent drafts of sections 2.1, 4.4 and Appendices 1 to 5 of this report, plus draft papers on biosecurity, climate change and translocations. Presentations were made by a representative of each DEC Region, DEC Science Division, Management Planning Branch and Marine Planning and Policy Branch. Workshop sessions covered Context, Planning, Management Systems and Outcomes.

Findings in this report are based on workshop presentations and discussion, discussions with DEC staff, information in the scientific literature and in unpublished reports, and the author's knowledge about WA's islands, the conservation values and management. There are 29 recommendations in this report. The initial DEC response to the recommendations has been predominantly supportive and is included as Appendix 6 to this report.

# 2. WESTERN AUSTRALIAN ISLANDS THAT ARE VESTED IN THE COMMISSION

## 2.1 Terrestrial biodiversity conservation values of Western Australian islands

This section starts with an overview of the general terrestrial biodiversity conservation values of WA's islands and then continues with a DEC Region by Region overview (section 2.1.1, etc.) that briefly summarises information in Appendices 1, 2 and 3. Descriptions start near the Northern Territory border and move westwards, southwards and eastwards towards the border with South Australia.

WA islands are of very high biodiversity conservation value:

- They protect unique ecosystems isolated for thousands of years. Each of the larger islands has a unique assemblage of plants and animals, a subset of the biota of the mainland from which they were isolated, reduced in variety dependent on the size of the island, the interactions between the species that were isolated, and chance. The more mobile species (eg, birds, plants with wind-blown or bird-carried seeds) may establish and disappear from time to time (species turnover), but many sedentary species have been restricted to an island since it was isolated from the mainland.
- For islands south of Dampier, there has been no human occupation or impact between isolation 6,000 to 14,000 years ago and the arrival of Europeans; this is rare for offshore islands anywhere in the world.
- Australian islands are extremely important for mammal conservation. Without islands, Australia's appalling extinction record of 22 extinct species since European settlement would be even worse as eight species that became extinct on the mainland survive on islands. WA islands have conserved five species:
  - *Perameles bougainville*, western barred bandicoot (Bernier and Dorre Islands)
  - *Bettongia lesueur*, boodie or burrowing bettong (Barrow, Bernier and Dorre Islands)
  - o Lagorchestes hirsutus, mala or rufous hare-wallaby (Bernier and Dorre Islands)
  - o *Lagostrophus fasciatus*, banded hare-wallaby (Bernier and Dorre Islands)
  - o Pseudomys fieldi, djoongari or Shark Bay mouse (Bernier Island).
- Many islands have subspecies or populations of threatened mammals, some harbour threatened birds and reptiles, a few have threatened or priority flora.
- Many populations on islands, particularly of non-flying animals, are genetically distinct from their mainland conspecifics because of the long period of isolation, some have been described as subspecies, and all are likely to be 'conservation management units'. The small size of some island populations has led to reduced genetic variability through inbreeding, eg, Eldridge *et al.* (2004).
- Some plant species on islands are listed as threatened species, or are on DEC's priority flora list because they are poorly known and possibly threatened.
- Most islands are infrequently burnt.
- Most seabird breeding occurs on islands, many species breed only on islands. WA retains valuable populations of some seabird species that are declining elsewhere, eg, the fairy tern *Sterna nereis* is likely to be listed as a threatened species in Australia because of significant declines in all States except WA; here the species breeds mostly on islands where major threats (beach use by people and vehicles, disturbance by dogs, predation of roosting adults by foxes and cats, egg predation by dogs, foxes, cats and bandicoots) are low or absent; and WA now has the best (and expanding) populations of the obligate island-nesting roseate tern *Sterna dougallii* anywhere is the world.

Status Performance Assessment - Biodiversity Conservation on Western Australian Islands

- In WA, most sea turtle breeding is on islands. Island rookeries, unlike those on mainland beaches, are not affected by egg predation from exotic predators such as foxes and pigs.
- All New Zealand fur seal and almost all Australian sealion breeding occurs on islands.

Often, particularly on the larger islands, some of the above features occur in combination: Barrow Island, for example, has unique vegetation communities, threatened mammals, endemic subspecies of mammals, reptiles and birds, the world's only known stygofaunal snake, a blind fish and invertebrate stygofauna and troglofauna, as well as major sea turtle rookeries.

Islands provide recreational opportunities for WA's human population. Many islands on the west coast have eastward-facing beaches that are protected from the strong summer south-south-westerly sea breezes. Islands off the Pilbara coast provide safe anchorages and a relatively cooler climate than the adjacent mainland. Woody Island in the Archipelago of the Recherche Nature Reserve is leased as a tourist resort. On Thevenard Island, a Land Administration Act lease, effectively surrounded by the nature reserve, is held by the Mackerel Islands resort and the whole of Direction Island is also leased to the same company.

In the Pilbara, some islands are used by the oil and gas industry as bases for hydrocarbon production, either from onshore wells (Barrow Island and Thevenard Island) or offshore wells (Varanus, Airlie and Thevenard Islands). Kimberley islands are being targeted for liquefied natural gas plants.

#### 2.1.1 Kimberley Region

There are 343 islands 20 ha or larger in the Kimberley and numerous smaller ones. Knowledge of the biodiversity on Kimberley islands is poor. While there have been limited surveys since the 1970s, the large number of islands and the small number of surveys have combined to greatly limit data. Most survey work has been on the larger islands and the current 'Biological Survey of Kimberley Islands' is examining only the largest 19 islands. Many of the smaller islands can be expected to have high biodiversity values as well. For example, a brief Kimberley Land Council Land and Sea Unit visit to Jar Island (150 ha) located echidna and golden-backed tree-rat (the latter species being listed nationally as vulnerable) and some small islands examined for land snails are known to be rich in species currently known from nowhere else.

**Pelican Island**: Pelican Island seems to have received little attention and there are apparently no data to show whether pelicans still breed there or whether the colony (if it exists) is suffering from interference.

Lesueur Island: Cay. Flatback turtle rookery. Seabird breeding.

Low Rocks, Admiralty Gulf: Formerly a significant seabird breeding island, but recent information suggests that most species have moved to Sterna Island, on the west side of the Gulf, which is not reserved.

**Browse Island**: The site of a major turtle rookery. It was extensively disturbed by guano mining more than 100 years ago. House mice occur on the island. Helipad used by the oil and gas industry. Visited by Indonesian fishers.

Adele Island: A very significant seabird breeding island with several Japan-Australia Migratory Birds Agreement (JAMBA), China-Australia Migratory Birds Agreement (CAMBA) and Republic of Korea Migratory Birds Agreement (ROKAMBA) listed species breeding there. The exotic *Rattus exulans* is present and a recent attempt by DEC's West Kimberley District to eradicate it failed.

**Swan Island**: Swan Island was reserved at a time when boobies nested there, but there is nothing to indicate that they still do and there is no other information.

**Lacepede Islands**: A very significant seabird and sea turtle breeding site. Black Rats have been eradicated. Visited by tourist charter boats.

**Bedwell and Cunningham Islands**: Red-tailed tropicbirds breed on Bedwell, but it is a minor breeding site for the species, which has large breeding colonies on oceanic islands. No information on Cunningham Island. The Rowley Shoals Marine Park Management Plan covers the surrounding waters.

#### 2.1.2 Pilbara Region

There are 101 islands 20 ha or larger in the Pilbara, plus many smaller ones. Information on most of the vested islands is good, with high quality data for Barrow Island, the Montebello Islands and the Dampier Archipelago. A survey of islands in the 'Great Sandy Island Nature Reserve' is nearing publication. Information on the eastern islands (Forestier Archipelago and others) is poor, while information on Exmouth Gulf islands, apart from the Muiron Islands and Doole Island, is also poor.

**Bedout Island**: A very important seabird breeding site. Black rats eradicated. Limited recent data. Lighthouse, so some surveillance information could be obtained via lighthouse maintenance staff.

**North Turtle Island**: An important seabird breeding site. Turtles presumably breed there, but there are no data in the WA Marine Turtle Project database.

**Dampier Archipelago**: A very important island group with many high biodiversity conservation values. High value mammal populations. Diverse reptile fauna. Botanically diverse. Very significant recreational usage, including holiday shacks. Very high cultural values (petroglyphs). Regularly visited by DEC staff from Karratha office. Cats and foxes eradicated from some islands. Existing management plan, revision underway. Dampier Archipelago Marine Park finalisation awaiting government approval.

**Montebello Islands**: About 180 islands, islets and rocks; most are small. Significant turtle rookeries and seabird breeding sites. Significant reptile populations, including recently-rediscovered *Aprasia rostrata rostrata*. Three species of native mammals plus one (perhaps two) species of bird have been extirpated by cats and rats. Nuclear weapons testing in 1952 and 1956 caused major damage to many islands, with residual radiation remaining on Trimouille Island (two locations) and Alpha Island. Cats and rats now eradicated. Conservation introduction of mala (*Lagorchestes hirsutus* central Australian subspecies) to Trimouille Island and djoongari (*Pseudomys fieldi*) to North West Island have both been successful. There is a current plan to reintroduce extinct mammals and birds to Hermite Island from Barrow Island when the Gorgon project clears land on Barrow. Major pearl aquaculture operation, which is water based, uses most bays, but has history of storing equipment on islands. Increasing visits by charter and private vessels, small floating tourist accommodation in one bay. Very limited surveillance by DEC. Possibility of increased surveillance once DEC has staff at Barrow Island? Management Plan for the Montebello-Barrow Islands Marine Conservation Reserves covers Montebello Islands Marine Park.

**Lowendal Islands**: Seabird and turtle breeding. Apache Energy lease on Varanus Island with onshore oil and gas processing facility and accommodation. Regular environmental reporting. Some surveillance by DEC. A small number of the small northern islands and the southernmost islands are surrounded by the Barrow Island Marine Management Area. Possibility of increased surveillance once DEC has staff at Barrow Island.

Barrow Island: Arguably the most important island in WA for biodiversity conservation and also threatened by industrial development. A producing oil field covers the southern two thirds of the island and has been operating since the 1960s. Chevron oil base with accommodation, offices, workshops, wells, storage tanks, roads, barge landing, etc. Barrow is one of the three most important islands in WA for mammal conservation. It also has significant sea turtle breeding, unique vegetation communities, endemic stygofauna and troglofauna, endemic subspecies of birds and reptiles, etc. Black rats occurred in small part of southern end of island, now eradicated. No exotic vertebrates known, but two species of exotic invertebrate, a 'crazy' ant and a collembolan, have been introduced by the oil operation. Weeds present, but controlled. Gorgon project will lead to construction of a very large LNG plant, port with jetty and extensive dredging and increased quarantine risk. DEC staff visit most years, but no regular timetable. Annual mammal monitoring has been underway for some years as a joint DEC Science Division - Chevron project, but visits were of less regularity during Gorgon EIS studies. DEC staff proposed to be based on island once Gorgon project starts. The management plan for the Montebello-Barrow Islands Marine Conservation Reserves covers Barrow Island Marine Park and Barrow Island Marine Management Area.

**Middle, Boodie and other islands near Barrow**: Middle and Boodie Islands have significant conservation values, especially for mammals and turtles. Black rats eradicated. Boodies reintroduced to Boodie Island. Surveillance level is reasonable and should increase once DEC staff are based on Barrow Island. Weed control being carried out by Chevron. The management plan for the Montebello-Barrow Islands Marine Conservation Reserves covers adjacent waters.

**Great Sandy Island Nature Reserve** and nearby islands (Regnard Islands, Passage group, Mary Anne group, etc.): Biological survey by Pilbara Region, publication in preparation. High value for sea turtles. *Dasykaluta rosamondae* (only known island population) and *Pseudomys nanus* occur on Potter Island. *Rattus tunneyi* occurs on South West Regnard. Carey and Potter are close to the coast; euros, foxes and house mice have been recorded on Carey Island. Potter should be regularly checked for rats, as they eliminate native rodents. Some islands, including Fortescue, Mardie, Sholl and Steamboat, are used for camping by the Pannawonica Fishing Club and other people who launch boats at the mouth of the Fortescue River.

**Sholl Island**: *Pseudomys nanus*, wedge-tailed shearwater and other seabirds. 1950s record of black-and-white fairy-wren not substantiated; not recorded during recent surveys.

**Airlie Island**: Airlie Island skink (threatened), turtle rookery, seabirds. Oil base, lighthouse. Major buffel grass infestation, controlled for a period, but now expanding.

Little Rocky Island: Australian Pelican nesting site. No recent data.

**Thevenard Island**: Turtle nesting, seabirds, 'giant' form of short-tailed mouse (*Leggadina lakedownensis*). House mice present and plague occasionally. Chevron oil base on lease on nature reserve part of island. Mackerel Islands fishing resort operates under Land Administration Act lease and DEC has no control. Eradication of mice considered and favoured by Chevron;

however, without a biosecurity plan accepted and implemented by Mackerel islands, reinvasion would be likely.

**Serrurier Island**: Introduced (insurance) population of Thevenard Island short-tailed mouse. No recent monitoring, significant wedge-tailed shearwater breeding site. Turtle nesting. A rodent skull recently found on the island has tentatively been identified as from a house mouse.

**Muiron Islands**: Major loggerhead turtle breeding beaches. Wedge-tailed shearwater breeding site. Significant tourist and local use.

Bessieres Island: Wedge-tailed shearwater breeding site.

Locker Island: Significant wedge-tailed shearwater breeding site.

Y Island: Seabird breeding island (more than 1000 pairs of crested terns breeding ca 1990).

**Tent Island**: Joined to mainland at low tide; foxes and house mice present. Appears to be a relatively pristine area of Pilbara coastline as it may not have been grazed by sheep or cattle.

Burnside Island: Joined to mainland at low tide; foxes present. Euros present.

**Simpson Island**. Unpublished report from 1992 Science Division survey (also visited other nearby islands). Euros and *Rattus tunneyi* present. Narrow channel to mainland. Needs surveillance for black rats, which will eliminate the native rat if they arrive there.

Whalebone Island: No data.

Whitmore Island: No data.

**Roberts Island**: *Rattus tunneyi* present. Narrow channel to mainland. Needs surveillance for Black Rats. Seabird breeding. Camping?

**Doole Island**: Djoongari (*Pseudomys fieldi*) introduced 1993-2000, did not establish. Extensive storm surge flooding caused by Cyclone Vance in 1999. Limited seabird breeding. Used for camping by Hale School (and others?).

Frazer Island: A seabird breeding island. Surrounded by Ningaloo Marine Park.

#### 2.1.3 Midwest Region

There are 17 islands 20 ha or larger in the Midwest Region; however, there are numerous smaller ones, many of which have high biodiversity values. There are good data available on Bernier and Dorre Islands and reasonable information on the smaller Shark Bay islands and the small islands between Dongara and Lancelin. Dirk Hartog Island has significant biodiversity values however it is currently not vested in the Conservation Commission but may be in the future.

#### **Shark Bay Islands**

**Koks Island**: Seabird breeding island. Amalgamation of reserve with Bernier and Dorre Island Nature Reserve proposed in draft management plan.

**Bernier and Dorre Islands**: Extremely important biodiversity conservation islands. Most important islands in WA for mammal conservation. Threatened and other mammals—*Bettongia lesueur, Lagorchestes hirsutus, Lagostrophus fasciatus, Nyctophilus geoffroyi, Perameles bougainville, Pseudomys albocinereus, Pseudomys desertor* (extinct), *Pseudomys fieldi* (Bernier only), *Vespadalus finlaysoni*. Terrestrial birds including endemic listed subspecies. Reptiles and birds at northern edge of range. Plants at northern end of range. Climate change likely to impact significantly via reduced winter rainfall; recent major drought. Recreation pressure. Surveillance very limited.

**Salutation Island**: Introduced population of Greater Sticknest Rat *Leporillus conditor*. Surveillance limited.

**Other small Shark Bay islands**: Almost all are used by seabirds for breeding, some are more important than others, eg, Pelican Island and Freycinet Island. Endemic subspecies (? taxonomy may change) of *Egernia stokesii* on Baudin Island. Many small Shark Bay islands used by seabirds for breeding are unallocated Crown land, but amalgamation of all into a single Class A reserve ongoing. House mouse occurs on Three Bays Island.

**Islands between Dongara and Lancelin**: Significant seabird and sealion breeding sites. Unpublished survey by Science Division conducted during the 1980s. Turquoise Coast Island Nature Reserves Management Plan covers all vested islands.

**Beagle Islands**: Australian sealion breeding, seabird breeding. African Boxthorn present, some control, more needed, but need to replace with native plants that will act as shelter for sealion pups.

Fisherman Islands: Important seabird breeding islands, Australian sealion breeding.

Sandland Island: Seabird breeding.

**Favorite Island**: Introduced population of Lancelin Island skink. Minor wedge-tailed shearwater colony, other seabird breeding.

Tern and Osprey islands: Seabird breeding.

**Boullanger Island**: Very important dibbler and grey-bellied dunnart populations. House mouse present and requires eradication. Minor wedge-tailed shearwater colony, other seabirds. Considerable recreational use from Jurien.

**Whitlock Island**: Very important dibbler population. House mouse present and requires eradication. Wedge-tailed shearwater breeding colony (600-700 pairs in 1998).

Escape Island: Introduced dibbler population, seabirds, large king skink population.

Cervantes Islands: Major seabird breeding islands, Australian sealion usage.

**Buller Island**: Seabird breeding, Australian sealion usage. Adjacent to Grey, vistitation high.

Whittell Island: Seabird breeding. Adjacent to Grey.

Status Performance Assessment - Biodiversity Conservation on Western Australian Islands

Green Islands: Seabird breeding. Rabbits eradicated. Near Grey.

**Wedge Island**: Formerly had a wedge-tailed shearwater breeding colony, but foxes accessed island when it was joined to mainland by tombolo. Current status of colony? Four-wheel-drive access to island at same time. Wedge Island settlement on coast opposite with high level of boat usage during holiday periods.

**Lancelin Island**: Very important for seabirds and Lancelin Island skink. Close to Lancelin. Significant recreational use. Boardwalk installed. Friends of Lancelin Island are helping protect conservation values.

Edwards Island: Seabird breeding.

## 2.1.4 Swan Region

Swan Region has only three islands 20 ha or larger and only one of these is vested in the Commission. Knowledge of vested islands is good.

**Little Island** (Marmion Marine Park): Australian sealion haulout site, limited seabird breeding. High recreational use.

**Carnac Island**: Important seabird colonies (northernmost little penguin colony), tiger snake colony, Australian sealion haulout site, considerable recreational use.

Shoalwater Bay islets (Bird, Seal): Seabird breeding, sealion haulout.

**Penguin Island**: Major little penguin and other seabird breeding island. Significant recreational use; visitor management procedures in place, environmental education.

**Creery** and **Boodalan Islands** (Peel Inlet): Australian pelican breeding recorded, wading birds. Boodalan was constructed from soil dredged from a canal estate. Creery is largely samphire.

## 2.1.5 South West Region

Very few islands are located within South West Region. None are 20 ha or larger.

**Sugarloaf Rock**: Red-tailed tropicbird breeding site, but numbers much reduced compared with 1980s. House mice recorded.

Hamelin Island: Seabird breeding. Close to boat launching area and receives much visitation.

Seal Island: New Zealand fur seal use and breeding, seabird breeding.

Saint Alouarn Island: Seabird breeding.

Flinders Island: no data?

#### 2.1.6 Warren Region

Few islands occur in Warren Region. Four are 20 ha or larger and there are some smaller islands, three of which are located within inlets. The largest island in the Region, Stanley Island, is unallocated Crown land.

Quagering Island: Flesh-footed shearwater, little penguin and other seabirds breed there.

Sandy Island: Major flesh-footed shearwater colony, other seabirds.

Shannon Island (Broke Inlet): Southern bush rat *Rattus fuscipes* ? (sight record only).

**Clarke Island** (Broke Inlet): Western grey kangaroos and quenda recorded (island joins to mainland when inlet water level low).

**Chatham Island**: *Rattus fuscipes*, little penguin and flesh-footed shearwater breed there. Major New Zealand fur seal colony. Only known occurrence of the threatened fern *Asplenium obtusatum* in WA. No management.

Newdegate Island (Nornalup Inlet): Rattus fuscipes, Caspian tern recorded breeding.

Saddle Island: Flesh-footed shearwater and little shearwater reported breeding, but no recent records.

**Walpole-Nornalup National Park**: There are 12 un-named islets and rocks that are legally part of the park.

#### 2.1.7 South Coast Region

South Coast Region is richly endowed with islands; 77 are 20 ha or larger, while there are numerous smaller islands. The Archipelago of the Recherche Nature Reserve has more than 230 islands, islets and rocks.

**William Bay National Park**: There are 36 un-named islets/rocks that are legally part of the park. Used by seabirds for resting, some breeding?

**Shelter Island** (known locally as Mutton Bird Island, this is actually the name of a nearby islet): Burrowing seabirds. Black rats, eradication project conducted in 2003, requires monitoring. Very close to mainland.

**Eclipse Island**: Great-winged Petrel, major colony; little shearwater, major colony; little penguin, minor colony. New Zealand fur seal (colony?). Rabbits, black rats, weeds, lighthouse. Derelict, possibly heritage value, buildings with crumbling asbestos.

**Mistaken Island**: Little penguin colony. Rabbits, black rats. Occasionally joined to mainland, so eradication not possible. Penguins need monitoring to ensure survival in the face of exotic mammals.

**Michaelmas Island**: Mardo *Antechinus flavipes* and southern bush rat *Rattus fuscipes*, flesh-footed shearwater (moderate-sized colony), great-winged petrel, white-faced storm-petrel, little penguin. Rabbits present.

**Breaksea Island**: Little penguin, major colony; Flesh-footed shearwater, minor colony; greatwinged petrel. Quokkas may have been present and exterminated by lighthouse keepers or sealers. Rabbits present from at least 1881. Lighthouse keepers' houses present. Weed control operations underway. **Black Rock, Rock Dunder, Inner Island** (part of Two Peoples Bay Nature Reserve): No information, probably used by seals and seabirds.

**Coffin Island** (part of Two Peoples Bay Nature Reserve): Great-winged petrel (major colony), flesh-footed shearwater, little penguin, little shearwater, and other seabirds.

**Bald Island**: Extremely important biodiversity conservation island. Quokka *Setonix brachyurus* population, introduced Gilbert's potoroo *Potorous gilbertii* colony, seabirds. Long unburnt.

Cheyne Island: Little penguin colony.

**Doubtful Islands**: Important group. Australian sealion, New Zealand fur seal. Little penguin, flesh-footed shearwater. The middle island (un-named) has a mardo population and rabbits.

Red Island (part of Fitzgerald River NP): Cape Barren goose recorded, no other data.

Investigator Island: Bridled tern colony.

Archipelago of the Recherche. About 230 islands, islets and rocks; many of the smaller ones are un-named. Many very important islands, mammal populations, seabird breeding, Cape Barren goose (endemic listed subspecies) breeding, reptile subspecies, eg, the listed threatened Recherche pygmy dugite (*Pseudonaja affinis tanneri*), which occurs on Boxer and Figure of Eight Islands. Information varies from good (eg, Middle Island, Mondrain Island) to absent (many islands have never been examined by biologists). Only the larger islands are covered below.

**Figure of Eight Island**: Little penguin, flesh-footed shearwater, short-tailed shearwater, great-winged petrel. Used for sheep grazing in the past, house mice present? Recherche pygmy dugite.

**Cull Island**: Overgrazing by goats has led to major degradation of vegetation and, paradoxically, to a large breeding colony of Cape Barren geese, which favour open country. African Boxthorn present. Goats are degrading island but are considered to be a tourist attraction.

Wilson Island: Recherche rock-wallaby Petrogale lateralis hackettii population.

Sandy Hook Island: Death adder population.

**Woody Island**: Leased for tourist resort. Introduction of black rats caused extinction of *Rattus fuscipes* and a *Pseudomys* sp. Seabird breeding. Grey kangaroos illegally introduced. 31 species of weeds recorded.

**Mondrain Island**: Recherche Rock-wallaby *Petrogale lateralis hackettii*, *Rattus fuscipes*, little penguin, flesh-footed shearwater, carpet python, death adder. Recent major wildfire with research into recovery.

North Twin Peak Island: Tammar wallaby *Macropus eugenii*, *Rattus fuscipes*. Little penguin, flesh-footed shearwater. Death adder. Unconfirmed record of *Rattus rattus*, 1950.

Westall Island: Petrogale lateralis hackettii, little penguin, little shearwater.

Middle Island: Macropus eugenii, Rattus fuscipes. Important vegetation. Carpet python.

**Salisbury Island**: Black-flanked rock-wallaby *Petrogale lateralis lateralis*, *Rattus fuscipes*, NZ fur seal (major breeding colony), major great-winged petrel colony, other seabirds. Major wildfire in 1991, which burnt limestone-based, northern two-thirds of island, but not the migmatite southern part.

Daw Island: Quenda Isoodon obesulus, Rattus fuscipes, geese, seabirds, death adders.

# 2.2 Littoral zone biodiversity conservation values of Western Australian islands

This section is taken from Ward (2008; Attachment 1). He reported that it is highly likely that the littoral zone of the vested islands in WA waters has fundamental importance for both the terrestrial and marine biodiversity values of the islands and adjacent waters. Any islands where the contiguous terrestrial, littoral and subtidal zones are (or could be) placed within a highly protected reserve system are likely to be extremely valuable for incorporation within the DEC biodiversity conservation network. These values may be greater in the tropical macrotidal island ecosystems, where littoral zones can be very extensive with highly developed littoral habitats that are well recognised as having global values, including beaches, mangals, coral and rocky reefs, and mudflats. All the littoral zones are also likely to have important roles as refuges for the biodiversity of mainland ecosystems, and to play a major role in ecological connectivity, contributing substantively to the regional maintenance of biodiversity values across both island and mainland ecosystems.

Tidal effects provide an energy subsidy in relation to islands and their littoral zone ecology. The tidal forces provide a major source of energy input to the ecological systems, including transportation of suspended material for filter feeders of soft sediment and reef systems, and the transport/delivery underpinning considerable primary productivity in the littoral zones. This is especially important in the mangals, the saltmarshes, the coral reefs, pavement reefs and the mudflats where the tides bring dissolved and particulate materials, provide for the tidal migrations of predatory and grazing fish, reptiles and invertebrates (both adult and newly recruited juveniles), temporarily expose the seabed for predatory and shorebirds, and export the productivity to adjacent waters. The larger the tide range, the greater this energy subsidy, and at least potentially, the greater the area of seabed that is influenced in adjacent waters by exported materials and species diurnal ranges.

Islands and island networks provide refuges for species and samples of minimally disturbed littoral habitats, because they can be spatially removed from threats that would otherwise degrade the same types of habitats on the mainland. Islands can provide important refuges for all the dominant WA littoral habitat types: mangals, mudflats, coral reefs, beaches, seagrasses, granitic rocky shores, and dissected limestone pavements. Each of the habitat types that occur in the littoral zones have strong ecological connections with both the adjacent terrestrial and marine systems. Some of these connections can be far reaching, as in the case of the pavement reefs, coral reefs, mangals, saltmarshes, seagrasses and mudflats which provide breeding or nursery grounds for large numbers of marine species, some of which are threatened (such as turtles), and others later become important commercial species (such as lobsters, prawns). Indeed, there is a strong contention that the islands themselves provide stepping stone links for many species that

help to maintain their metapopulations across a wider region, through such processes as providing sources of new recruits for replenishment of island habitats after storm damage.

On islands where there are intact terrestrial ecosystems, the contiguous littoral zone habitats of the mangals, pavement and coral reefs, and mudflats provide for productive foraging grounds at low tide for a range of birds, reptiles, bats and small coastal-dwelling mammals. At high tide, both seabirds and other birds fish in the littoral zone. In the tropics, the distinction between mangal and coastal lowland rainforest is often subtle, with a gradual blending of the tree species, and typically is not recognised as a barrier by the arboreal species of birds, mammals and reptiles, many of whom appear to forage seamlessly throughout. In this sense, it could be argued that the mangals and adjacent terrestrial forest ecosystems are one part of a single ecosystem for these many arboreal species. Similarly, for littoral beach or reef habitats, foraging by terrestrial species is well known, and should probably be considered as an important component of their range. High tide roosts on sheltered beach habitat is also a vital resource for many wading bird species.

## 2.3 State of knowledge of Western Australian island biodiversity

## 2.3.1 Terrestrial

Research projects by DEC Science Division and its predecessors relating to islands include:

- targeted island biological surveys, 1970s ongoing,
- seabird surveys, monitoring and the development of the 'seabird breeding islands database', 1970s 2002,
- marine turtle program, 1983 ongoing,
- threatened fauna translocations, 1990 present,
- assistance with island management plan preparation, 1980s ongoing,
- limited fire ecology research,
- interactions with oil and gas industry, 1969 ongoing
- Herbarium collections, early days of colony ongoing.

In addition, the WA museum holds collections of animals from many islands and has conducted some surveys of island fauna, and many individual scientists and naturalists have recorded information relating to island biodiversity.

Scientists from DEC and its predecessors have initiated and driven eradication projects for introduced animals, starting with rabbits on Carnac Island in 1969 and have had inputs into quarantine programs and weed control.

The Science Division presentation at the workshop stated that knowledge of the biodiversity of vested islands was reasonable. It identified major knowledge gaps as:

- biota of Kimberley islands,
- invertebrate distribution and taxonomy,
- marine turtle population trends and dynamics,
- techniques for house mouse eradication,
- flora and fauna monitoring protocols,
- lack of review of weed occurrence and control methods,
- development of an experimental approach to fire management,
- restoration after disturbance,
- climate change impacts,

Status Performance Assessment - Biodiversity Conservation on Western Australian Islands

- use of knowledge for biosecurity, and
- database development.

In addition, surveys are needed for many islands outside the Kimberley and the seabird breeding islands database needs updating and maintaining. The State oil-spill contingency plan uses data from the seabird database and requires regular updates from it.

## 2.3.2 Littoral zone

Ward (2008; Attachment 1) found that while there are some hotspots of knowledge where specific islands have been targeted for research surveys, overall the ecological information base is very weak. Nonetheless, from studies of islands elsewhere, it is highly likely that the littoral zone of the vested islands in WA waters has fundamental importance for both the terrestrial and marine biodiversity values of the islands and adjacent waters.

**Kimberley**. There appear to have been very few studies of the littoral zones of the Kimberley islands. The islands are mostly remote, difficult to work in, and intertidal work is dangerous and expensive. There have been studies of a number of the mainland littoral habitats (such as the mangals), but there is little data about island littoral habitats (other than for Barrow Island, as mentioned above). The WWF workshop identified the existence of a significant amount of local knowledge about the islands, but this has not been formally documented. The Working Group reports a number of flora and fauna studies of the Kimberley region prior to 1994, some of which may include the islands. Nesting beaches for turtles and seabirds are specifically cited as an iconic feature of the islands by both the Working Group and the WWF report.

**Pilbara**. In the Pilbara, investigations of littoral zone values have been undertaken in the planning for marine conservation reserves, such as the Montebello/Barrow Island reserves (reported in the Montebello/Barrow MCR Management Plan 55, 2007-2017) and the Dampier Archipelago/Regnard reserve. These marine reserve planning surveys have highlighted the various values of the littoral zones for several areas, and have also highlighted the issues with tenure. For example in the Montebellos, most of the vested islands have reserves declared down to LWM, which brings the management of a number of very important littoral zones (mangals, beaches, rocky reef, coral reefs, etc) within the vesting of the Conservation Commission. The marine conservation reserve boundaries have been declared (mostly) up to the LWM, thus providing for a seamless single DEC jurisdiction for the sanctuary zones and the island reserves in the Montebellos (other than for marine species – see above – which fall under the jurisdiction of the DoF).

**Southern areas**. For the islands of the remaining zones, it is unclear how much biological data on the littoral zones are available for management purposes. There has been considerable data gathered on the utilisation of littoral zone habitats by birds and turtles on various groups of west coast islands, including the Abrolhos, the islands of which are Class A reserves vested in the Minister for Fisheries. There are also significant data on the use of littoral zones by seals and sea lions on the more temperate islands, including those of Jurien Marine Park.

# 3. CONTEXT

## 3.1 Biosecurity

World-wide, the introduction of non-indigenous plants and animals to islands has led to a greater loss of biodiversity than any other threatening process. This has been most evident on oceanic

islands, but continental islands are also affected. In Australia, Burbidge and Manly (2002) found that foxes, cats and rats are associated with 'critical weight range' mammal extinctions on islands, but cats are associated with extinctions only on more arid islands. Extinctions are more likely on islands with an absence of significant areas of rockpile habitat and where the native mammal is restricted to the ground's surface (ie, not arboreal or a burrow dweller). They concluded that the introduction of exotic predators to Australian islands with native mammal species should be avoided and should any of these predators establish all means should be employed to eradicate them. For Australian continental islands the introduction of exotic predators, not habitat clearance, has been the major cause of mammal extinctions.

In WA, There have been several mammal extinctions associated with introductions of exotics, eg,

- Fox: *Petrogale lateralis* (black-footed rock-wallaby) on Depuch Island.
- Cat: up to 12 mammal species on Dirk Hartog Island,
- Cat and Black Rat: *Lagorchestes conspicillatus* (spectacled hare-wallaby), *Isoodon auratus* (golden bandicoot), *Hydromys chrysogaster* (water rat) and *Eremiornis carteri* (spinifexbird) on Hermite Island, and *Lagorchestes conspicillatus* on Trimouille Island.
- Black Rat: *Rattus fuscipes* (southern bush rat) and a *Pseudomys* on Woody Island.

It is probable that Rothschild's rock-wallaby *Petrogale rothschildi* would have become extinct on Dolphin Island without management action to eradicate foxes and cats. The boodie *Bettongia lesueur* population on Boodie Island became extinct soon after a rat eradication project; boodie numbers were extremely low before the project and it is debatable whether they would have survived much longer in the presence of rats. A reintroduction project has lead to the establishment of a significant population.

Exotic predators also cause extinctions of other island fauna. Cats, and possibly rats, caused the extinction of the State's largest seabird colonies on Rat Island in the Houtman Abrolhos, although guano mining contributed to the loss of a burrowing species. The Rat Island population of the spiny-tailed skink *Egernia stokesii stokesii* also became extinct. On Bedout and the Lacepede Islands, small seabirds such as common noddies and sooty terns stopped breeding after rats established. Black rats caused roseate terns to abort a breeding attempt on Bloodwood Island (Montebellos) in 1996 (Burbidge *et al.* 2000).

Introduced herbivores cause ecosystem degradation. Goats caused massive sand blowouts on Bernier Island before they were eradicated, rabbits degraded Carnac Island and recently tammar wallabies have caused enormous damage to North Island in the Houtman Abrolhos, leading to a population of a listed bird becoming highly threatened.

The establishment of weeds on conservation reserve islands is also a significant issue. Weeds occur on some island conservation reserves (eg, Montebellos, Barrow Island, Boodie Island, other smaller Pilbara islands, and many other small coastal islands), but there has been no review of this subject. Buffel grass (*Cenchrus ciliaris*) is eliminating native vegetation on many sandy Pilbara islands and expert opinion suggests that it may extend as far south as Perth if not checked. Ice plant *Mesembryanthemum crystallinum* is a major invasive weed on many islands of the south west coast. African boxthorn Lycium ferocissimum continues to invade south west islands as its seeds are carried by birds and ocean currents.

Biosecurity management action is needed at three levels to prevent additional extinctions on islands and degradation of island ecosystems: quarantine, surveillance and eradication.

## 3.1.1 Quarantine

Quarantine conditions must be placed on any commercial enterprise that uses island conservation reserves (or any island with biodiversity values). This should be a straightforward issue where the land is vested in the Conservation Commission, but becomes much more problematic where the enterprise is on land controlled by another agency (eg, the Mackerel Islands fishing resort on Thevenard Island), where the operation is in sheltered waters adjacent to an island conservation reserve (eg, floating tourist accommodation at the Montebellos, aquaculture at the Montebellos) or where ecotourism operators take people to islands (increasingly the case for many islands).

The boating public also clearly presents a biosecurity risk with more and more people visiting islands, plus the increasing possibility of boats with pets on them being wrecked on islands. Public education seems the best way of reducing this risk. In 2006 a pamphlet explaining simple actions that should be taken by boat owners to reduce biosecurity risks for islands was prepared to be distributed to all private boat owners but CALM/DEC has not printed or distributed it.

#### 3.1.2 Surveillance

Eradication of an exotic is often much easier if carried out early in the establishment phase rather than when the species is well established. Eradication of an exotic soon after arrival on an island should also reduce the risk of extinction of indigenous species, ie, lack of surveillance for exotics on islands increases the risk of local extinctions.

Currently, there is no State-wide biosecurity surveillance system for island conservation reserves. Visits to islands by DEC staff tend to be *ad hoc* and usually for purposes other than detecting exotics.

### 3.1.3 Eradication

WA has a good record of eradicating exotic mammals from islands (Burbidge and Morris 2002), with foxes, cats, goats, rabbits and black rats having been removed from several islands. Eradication expertise currently resides mainly in Science Division and needs to be maintained within DEC, so that rapid response is possible when needed. Eradication equipment, such as the helicopter-borne rodenticide spreader bucket (currently at Karratha), needs to be maintained in good condition. The Department has also been involved in weed eradication and control projects, but there is no overall plan to set priorities.

#### **3.1.4** Biosecurity synthesis

The level of visitation to islands near human population centres is increasing rapidly; such islands include the Lacepede Islands, the Dampier Archipelago, the Montebello Islands, the Great Sandy Island Nature Reserve (islands near the mouth of the Fortescue River), Bernier and Dorre Islands, Doole Island, Lancelin Island, Wedge Island, Little Island (Marmion Marine Park), Penguin Island, Hamelin Island, Woody Island and Middle Island (Archipelago of the Recherche).

Preventing the establishment of exotic species on island conservation reserves should have a very high priority, as should the eradication, where feasible, of any exotics detected on island conservation reserves. Currently, surveillance of islands aimed at detecting incursions of exotic animals or plants is *ad hoc* and should, for high priority islands at least, become a high priority regular action. Eradication expertise needs to be maintained.

## 3.2 Climate change

Climate change presents a major medium- to long-term threat to island biodiversity and provides a significant challenge to policy makers, managers and researchers. Global warming and the resulting climate change will further impact on global biodiversity already significantly affected by other threatening processes. Adaptation technologies and strategies are few. We are already seeing changes in distribution patterns of some species (eg, some seabirds) and can expect to see many more.

Additional work is needed to provide policy makers and managers with information about probable climate change effects on island biotas. In particular, the coastal digital elevation model being developed (see below) should be used to predict the effects of sea level rise impact on island conservation reserves and bioclimatic modelling is needed to predict effects of climate change on taxa restricted to islands.

There are only limited management actions available to ameliorate (adapt to) the effects of climate change on biodiversity and some adaptation strategies proposed for mainland Australia, such as increasing connectivity, are unavailable for islands. Mitigation (global reduction in greenhouse gas emissions) is the only strategy that will limit change to levels where impact on biodiversity is predicted to be relatively small. Even with significant short-term mitigation by most high-emitting nations, some warming is locked in and will occur.

Many authorities consider that a temperature increase of more than 2°C above pre-industrial levels will have major impacts on biodiversity. If a 4°C increase occurs (if current trends in greenhouse gas emissions continue at the current rate this is likely by 2100) predictions are that 40% of global ecosystems will be transformed and that there will be major extinctions around the globe. Even the most optimistic predictions of future reductions in greenhouse gas emissions suggest at least 2.5° by 2100. Recent measurements of atmospheric greenhouse gases show that levels are growing at a rate close to or above the most pessimistic scenarios.

Chapter 11 of the Intergovernmental Panel on Climate Change (IPCC) Fourth Assessment Report (4AR) deals with climate change in Australia and New Zealand (Hennessy *et al.* 2007). Chapter 16 of the 4AR deals with effects on small islands (Mimura *et al.* 2007); much of Chapter 16 concerns small island nations and the effects of climate change on humans and their social and economic systems, however, some is relevant to small or low-lying WA islands.

Climate change is predicted to impact biodiversity on WA islands in several ways: through rising sea levels, greater storm surges and sea current changes, through changes in temperature, rainfall and humidity regimes and through changed fire regimes.

#### **3.2.1** Sea level and ocean current changes

IPCC predictions in 4AR (2007) are that the world's sea levels will rise by between 18 and 59 cm by 2100. Many scientists have criticised 4AR for being too conservative on sea level rises, as it does not take account of possible significant rises due ice melting from glaciers. Worldwide, most glaciers are in retreat. Possible significant melting of the Greenland and West Antarctic ice sheets are also not included in the models. There is now considerable evidence that Greenland's glaciers are speeding up and there is some evidence that the West Antarctic ice sheet is melting more rapidly than in the past. The Indian Ocean Climate Initiative's (IOCI) Climate Note 9/05 (IOCI 2005a) summarised how WA sea levels have changed in the recent past and predicted beach erosion of up to 40 m by 2040.

The Commonwealth Department of Climate Change has commissioned a digital elevation model of the Australian coastline that will include all islands with an area of greater than  $600 \text{ m}^2$ . When this is available, better estimates of direct impact on low-lying WA islands will be possible. Even without total inundation it can be expected that, as will be the case on the mainland, many island beaches will reduce in size or disappear.

Low-lying islands are often important seabird nesting sites and sea turtle rookeries. A few have important terrestrial animals, eg, Thevenard Island and Boullanger Island. Low lying islands will be significantly affected by rising sea levels. Many sand and coral cays occur in WA, often rising to only one to three metres above sea level; such islands are likely to be significantly impacted by a combination of sea level rise and storms. Some cays are situated within coral reef systems that provide protection from storms and which are also the source of the raw materials for the cays. Under gradual sea level rise scenarios the reefs might be expected to grow vertically in tune with the sea level, as has happened in the past with many atolls (when the volcanic land on which they developed subsided). However, coral reefs will themselves be affected by global warming: higher sea temperatures will cause coral bleaching leading to the replacement of coral communities with algal communities, while acidification due to increasing concentrations of dissolved  $CO_2$  will lead to reef erosion through decreased calcification rates and carbonate dissolution (Kleypas *et al.* 2006). Thus, even coral reef cays may disappear with global warming. New coral reefs may appear in higher latitudes but this will be a slow process and may be inhibited by ocean acidification.

## 3.2.2 Storm surge, cyclones

The CSIRO fact sheet on sea-level rise (CSIRO 2001) noted that storm surges and resulting erosion are likely to become more frequent. This will exacerbate the effects of sea level rise on cays and other low-lying islands. The 2007 CSIRO report <u>www.climatechangeinaustralia.gov.au</u> stated that Australian region studies indicate a likely increase in the proportion of tropical cyclones in the more intense categories, but a possible decrease in the total number of cyclones.

#### **3.2.3** Oceanic current changes

Some species that utilise islands, such as seabirds and sea turtles, may be affected by changes in oceanic currents. The Leeuwin Current is a major driver of ocean productivity along much of the WA coast. At the Houtman Abrolhos, for example, seabird breeding participation and success rates vary considerably between strong and weak Leeuwin Current years. IOCI Climate Note 10/05 (IOCI 2005b) suggests that the Leeuwin Current will become slightly stronger by 2100, but that the change is considered to be small compared to the inter-annual variability.

#### 3.2.4 Temperature and rainfall

Predictions of global temperature rises associated with increased levels of greenhouse gases are of very high confidence. Predictions about rainfall changes are of lower confidence. There has been significant reduction in winter rainfall in the south west of WA since the mid-1970s and drought impacts on island biotas have already been observed, eg, at Bernier and Dorre Islands. It is expected that island plants and animals will come under increasing temperature and water availability stress in coming decades, but no detailed assessment has been done. Bioclimatic modelling can provide some indication of which species might be most affected. While bioclimatic modelling is not always an accurate predictor of the effects of climate change because it examines a species' realised niche rather than its fundamental niche, it is the only available tool. Once species at risk are identified, the only management action that seems possible is translocation and this may be possible only for a small number of species (see section 4.4).

Marine turtles nest on beaches on many WA islands and, unlike mainland beaches, island beaches are secure from egg and hatchling predation by exotics such as dingoes, dogs, foxes and pigs and less susceptible to human disturbance. Rising sea and air temperatures may significantly impact the sex ratio of hatchlings as sex is determined by incubation temperature with males being produced at higher temperatures. Management actions to prevent such changes are limited; translocation of eggs or hatchlings to cooler beaches further south may be possible, but success of such a strategy can not be measured for decades.

## 3.2.5 Climate change and fire

Wildfire incidence is expected to increase with climate change, as is fire intensity. There is some evidence that lightning-caused fires have already increased in parts of WA, particularly along the south coast. Fire caused by lightning strikes seems to have become more common in the Archipelago of the Recherche with 20 strikes starting fires since 1992. This may put plant and animal populations on islands under increasing threat of local extinction. Fire suppression on islands is currently limited by lack of access by vehicles, with crews having to be transported by boat or helicopter. Use of new aerial suppression technology (fixed-wing water bombers and helitacs) will aid fire suppression on islands, but their operation is currently limited to a small part of the coastline. Fire suppression priorities when multiple wildfires occur mean that mainland fires threatening human life will be suppressed first and fires threatening significant property assets may also get a higher priority than fires threatening island biodiversity.

## 3.3 Fire regimes

Most marine value islands are small with sparse, salt tolerant vegetation and fire is unlikely. Most larger, terrestrial value islands burn infrequently, but when fire does occur it can have significant detrimental impact (Hopkins 1989). There is limited information on fire effects on important terrestrial islands and almost no monitoring of fire impacts. Prescribed burning might be an option to reduce the extent of island fires, but only for large islands with good access such as Barrow Island.

## 3.4 Context – Findings

- 1. Regular biosecurity surveillance of high priority biodiversity conservation islands is essential but island biosecurity is not getting a high enough overall priority in nature conservation delivery in WA. DEC requires that oil and gas companies using islands maintain very high biosecurity standards but does not have similarly high standards for islands it manages.
- 2. Public education about biosecurity on islands is needed.
- 3. Climate change is predicted to significantly affect many vested islands. In coming decades, rising sea levels and increased storm surge will erode beaches used by turtles and seabirds for breeding, and rising sea levels will flood many cays and other low-lying islands. The timing of island loss will depend on the rate of global greenhouse gas emissions and the amount if ice sheet melting. Cays within coral reef systems are unlikely to keep pace with rising sea levels, because coral reefs will not grow due to increased sea temperatures and increasing ocean acidity. Turtle breeding will be affected by increasing incubation temperatures resulting in a sex bias in hatchlings or failure to hatch. Many continental islands, particularly those in the south west of WA, will be affected by rising temperatures and reduced rainfall, with islands in northern parts of the south west, eg Bernier and Dorre Islands, being more affected. Significant drought effects are already evident on Bernier and Dorre, and these can be expected to become worse with time, increasing the risk of local extinctions.

- 4. Biodiversity and other information necessary for developing island management priorities and actions varies greatly in quantity and quality between islands and archipelagos. Some islands have never been visited by DEC staff or biologists from other institutions, while others have sufficient information to guide planning and day-to-day management.
- 5. Fire regimes on islands are different from those on the mainland. 'Marine' islands rarely or never burn. Most 'terrestrial' islands burn infrequently, but when fires occur they may be damaging because of their intensity and extent.
- 6. Knowledge of the littoral zone of islands is poor, despite it being included within many island reserve boundaries and it being of value to adjacent terrestrial systems.

## 3.5 Context – Recommendations

It is recommended that:

- 1. Priorities for island surveillance and management be developed. Priority development should take a risk management approach. Biosecurity surveillance of important islands be allocated a high priority.
- 2. A public education program about island biosecurity be developed and implemented, the primary target should be boat owners.
- 3. Further research into the conservation of island (including littoral zone) biodiversity is required. Priorities include: biogeographic survey of reserved islands for which data do not exist or are of poor quality, fire effects and management, and weed distribution, effects and control.
- 4. Research be conducted to identify islands and species on islands, particularly endemics, that will be deleteriously affected by climate change. A first step should be to conduct bioclimatic modelling for species, subspecies or populations of mammals, land birds and reptiles restricted to WA islands. Bioclimatic modelling should also be conducted for all threatened species and any others identified by experts as being likely to be adversely affected by climate change. DEC Policy 29 'Translocation of threatened fauna and flora' should be reviewed so that it includes climate change as a factor to be considered when considering proposed translocations.
- 5. Information on sea turtle breeding beaches should be reviewed and those likely to be affected deleteriously by climate change identified. Modelling and other information should be used to develop climate change response plans.
- 6. Research priorities for islands be reviewed and funds be allocated to conduct high priority projects. There be a specific allocation in the Nature Conservation budget to island conservation reserve management and research.

# 4. PLANNING

# 4.1 Security of tenure

Many island conservation reserves have been proclaimed Class A under the Land Administration Act, however, a few are Class B and many are not classified (see Appendix 1). (Class B reserves declared before passage of the Land Administration Act removed that classification retain that status, unless it is changed later by Ministerial Notice.) Class A provides the highest level of security of tenure as Class A reserves may not be cancelled, reduced in area or have their purpose changed unless by Act of Parliament. Reserves that are not Class A have only limited protection and can be cancelled or altered by Ministerial Notice in the *Government Gazette*. For this reason Class A status should be sought for all conservation reserve islands that are not so classified.

## 4.2 Seaward limit of reserve

As detailed under Section 2.2 and in Attachment 1 to this report (Ward 2008), any islands where the contiguous terrestrial, littoral and subtidal zones are (or could be) placed within a highly protected reserve system are likely to make an extremely valuable contribution to the biodiversity conservation reserve system.

Appendix 1 details the seaward limit of the existing island reserves. As can be seen some island reserves extend to high water mark only, some extend to low water mark and for others the seaward boundary was not defined at gazettal. Some island conservation reserves are surrounded by marine conservation reserves, which usually extend to high water mark on adjacent islands and other land masses.

For particular islands, especially those where the tidal range is large, the protection of biodiversity conservation values would be increased, if the littoral area was included in the conservation reserve, either marine or terrestrial. The preference for either marine or terrestrial reservation has been previously considered by the Conservation Commission. On balance the Commission concluded that there is benefit in retaining or moving the terrestrial (Land Administration Act) reserve's limit to high water mark (from reservation to low water mark), when the reserve is complemented by an adjacent marine reserve. However, given that the creation of a new marine reserve or the addition of waters to an existing marine reserve can take a considerable period of time, protection under the Land Administration Act in the interim followed by the incorporation of the littoral areas into the marine conservation reserve later on has merit.

In the instance where no marine reserve is adjacent, the best outcome for biodiversity protection of the littoral zone can be achieved through maintaining or extending terrestrial reserves with a seaward limit extending to low water mark. This assumes that there are complementary management resources and regulatory activities to protect these areas (see comments under the sections relating to Inputs and Management Systems). For example, the Lacepede Islands Nature Reserve extends only to high water mark, and access cannot be controlled to the beaches (important for turtle and seabird nesting) or the wide littoral zone. Bottom-dwelling biodiversity in the littoral zone may also gain improved protection in island reserves that extend to low water mark where there is no adjacent marine reserve.

## 4.3 Management Plans

Island conservation reserves that are covered by formal management plans, or for which draft plans exist, or for which management plans are being developed are listed in Table 1, while islands surrounded by marine conservation reserves are listed in Table 2.

# Table 1.Conservation reserve islands with management plans, draft management<br/>plan or plans in preparation

Island(s)	Management Plan name	
Endorsed plans		
Dampier Archipelago	Dampier Archipelago Nature Reserves, 1990	
Muiron Islands	Jurabi, Bundegi Coastal Parks and Muiron	
	Islands, 2000	
Bernier, Dorre, other Shark Bay islands	Shark Bay Terrestrial Reserves, 2000	

Status Performance Assessment - Biodiversity Conservation on Western Australian Islands

Penguin, Seal and Bird Islands, islets	Shoalwater Bay Islands Nature Reserve, 1992		
Islands between Dongara and Lancelin	Turquoise Coast Island Nature Reserves, 2006		
Carnac Island	Carnac Island Nature Reserve, 2003		
Islands in Shark Bay	Shark Bay Terrestrial Reserves 2000-2009		
Draft Management Plans in preparation			
Dampier Archipelago (revision)	Dampier Archipelago Nature Reserves and		
	5(g) reserves		
Barrow Island, Middle Island, Boodie Island			
Eclipse, Michaelmas, Breaksea, Bald, etc.	Management plan for Albany coastal reserves		
Investigator, Archipelago of the Recherche	Management plan for Esperance coastal		
	reserves		

#### Table 2. Marine conservation reserve plans where the reserve surrounds islands

Islands affected	Marine Management Plan	Comment	
Cunningham, Bedwell	Rowley Shoals Marine Park		
	Management Plan 2007-2017		
Dampier Archipelago,	Dampier Archipelago Marine	Awaiting government	
Regnard Islands	Park and Regnard Marine	approval (March 08)	
	Management Area		
Montebello Islands, Barrow,	Montebello-Barrow Islands	Barrow Island Nature Reserve	
Middle and Boodie Islands	Management Plan 2007-2017	management plan in	
		preparation	
Frazer Island	Ningaloo Marine Park 2005		
Shark Bay islands	Shark Bay Marine Reserves		
	2005		
Many small islands	Jurien Marine Park 2005	Turquoise Coast Island Nature	
		Reserves Management Plan	
Little Island	Marmion Marine Park		
Penguin, Seal and Bird	Shoalwater Islands Marine	Shoalwater Bay Islands	
Islands, plus islets	Park Management Plan 2007-	Nature Reserve	
	2017		

Many island conservation reserves are not covered by management plans, including some with very high nature conservation values. Planning for these could be covered by plans for coastal reserves, as is currently being undertaken for Albany and Esperance Districts, or by developing plans for groups of islands, as has been done for the Turquoise Coast islands.

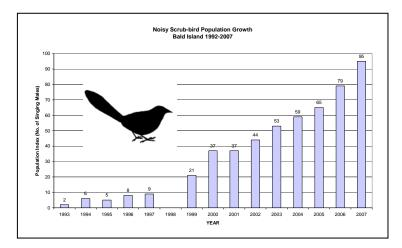
#### 4.4 Translocations

Translocation can be an effective conservation action, especially for threatened species. Translocation is one of a limited number of management actions that are available to limit the effects of climate change on biodiversity. In WA, translocations are subject to approval with DEC Policy Statement No. 29 outlining policy and guidance.

Major threatening processes on the mainland are often absent from islands and under warmer temperatures the ameliorating effects of the ocean may reduce the impact of climate change on island biotas, ie, they may escape the extreme events that could tip mainland species over the edge. Several conservation translocations (sometimes called marooning) of animals to islands have occurred in WA. Morris (2000) provides a summary of translocations prior to 1999. Examples are:

Mala to Trimouille Island, Montebellos (Langford and Burbidge 2001) Rothschild's Rock-wallaby to West Lewis Island Gilbert's Potoroo and Noisy Scrub-bird (see figure below) to Bald Island Dibbler to Escape Island (Moro 2003) Djoongari (Shark Bay Mouse) to Doole Island (no longer present) and North West Island, Montebello Islands Short-tailed Mouse (Thevenard Island population) to Serrurier Island Greater Sticknest Rat to Salutation Island Lancelin Island Skink to Favorite Island.

Banded Hare-wallaby, Boodie (Burrowing Bettong), Western Barred Bandicoot, and Djoongari to Faure Island (Australian Wildlife Conservancy, not a nature reserve)



Noisy Scrub-bird population index on Bald Island Nature Reserve, courtesy DEC South Coast Region.

Translocation planning has been largely on a species by species basis, with limited long-term strategic planning. For example, an opportunity seems to have been missed to translocate the central rock-rat *Zyzomys pedunculatus* to an island in the Montebellos at a time when there were surplus animals in breeding colonies. There are indicative plans to reintroduce mammals and birds to Hermite Island in the Montebellos from Barrow Island (Gorgon project clearing) and several species to Dirk Hartog Island once cats have been eradicated.

There are numerous examples world-wide of plant and animal introductions to islands that have resulted in major detrimental impact (see section 3.1); some of the best known in our region being Mauritius, Lord Howe and Norfolk Islands, Hawaii, Guam and New Zealand. The greatest impact has been on oceanic islands, but continental islands can also be severely impacted, such as Rat Island in the Houtman Abrolhos, Woody Island and the Montebellos. A recent WA example has been the significant vegetation degradation with resulting severe impact on a threatened bird population after tammar wallabies were illegally introduced to North Island in the Houtman Abrolhos resulting in serious vegetation.

Abbott (2000) examined all WA islands of more than 100 ha (of which 90% are in tropical seas) for their suitability for translocating threatened mammals and concluded that more than 100 islands offer potential sites for introducing mammals not otherwise represented by island populations and with restricted distributions on mainland WA.

Climate change is expected to lead to increased temperatures throughout WA and, in the southern two-thirds to three quarters of the State, to reduced rainfall (see section 3.1). This combination will lead to reduced water availability for plants and the animals that depend on them as well as temperature-stressing species close to the edge of their bioclimatic envelope. Bioclimatic modelling can identify high risk taxa, and can also identify target islands to which they might be translocated. Similarly, modelling could indicate islands that may be able to support island taxa that may become extinct in their current location(s). The islands identified by Abbott (2000) are mostly in the tropics, and thus less likely to be targets for marooning taxa that need to be moved to cooler areas, so it seems likely that relatively few islands will be available for climate-change-induced translocations, suggesting that careful planning is required.

## 4.5 Ranking islands for conservation surveillance and management

Resources to manage islands reserved for biodiversity conservation are limited. A ranking system that can be used by policy makers and managers to aid decisions on resource allocation would promote efficient and effective surveillance and management actions.

One method of ranking islands vested in the Commission for biodiversity surveillance and management action is to use a risk management process. Risk management is a structured approach to managing uncertainty through risk assessment, developing strategies to manage it, and mitigation of risk using managerial resources. The objective of risk management is to reduce different risks related to a preselected domain to the level accepted by society.

A simple scoring system could be used to rank islands for risk assessment. A two-level ranking is provided here purely as an example; it assesses the value of the island to biodiversity conservation and the risk that those values might be lost, with scores being multiplied.

#### **Biodiversity conservation values:**

4 Exceptional:	Exceptional: island is more than 5 000 ha, or has listed threatened species, or major				
	turtle rookeries, or large (especially burrowing) seabird colonies, or				
	threatened taxa, or endemic taxa				
3 High:	island is more than 1000 ha but less than 5000 ha, has non-listed				
terrestrial mammal populations, or small turtle rookeries, or signification					

- **2 Moderate**: seabird colonies, or seal breeding colonies island is more than 100 ha but less than 1000 ha, or has minor turtle rookery, or has small seabird colonies, or is regularly used by seals for resting
- **1** Low: island is less than 100 ha, or has no species of note.

#### **Risk of loss of biodiversity values:**

4 High:	island has commercial operations on or immediately adjacent to it, or has a high level of visitor activity, or has exotic animals or plants that
3 Moderate:	threaten indigenous species island has moderate to low visitor activity, or no or inconsequential exotic animals or plants
1 Low:	island has little or no visitation.

When considering exotics, it may be necessary to score adjacent islands together if all are within the swimming distance of an exotic such as the black rat, eg, if rats reappeared in any island of the Montebellos, they would eventually invade all islands in the group.

Island/archipelago	Value	Risk of loss of value	Score
Barrow Island	4	4	16
Bernier and Dorre Islands	4	4	16
Dampier Archipelago	3	4	12
Lowendal Islands	3	4	12
Lacepede Islands	4	3	12
Sandy Island (Windy Harbour)	4	3	12
Carnac Island	3	3	9
Eclipse Island	2	4	8
Hamelin Island	1	3	3
Swan Island	1	1	1

The above system could easily be expanded and refined. Some examples using the above methodology follow.

# 4.6 Planning – Findings

- 1. Many island conservation reserves are not Class A (Appendix 1).
- 2. Some island reserves extend to high water mark, some extend to low water mark and for others the seaward boundary was not defined at gazettal. For islands, particularly those where the tidal range is large conservation values would be increased if the reserve extended to the littoral zone. Bottom-dwelling biodiversity inhabiting the littoral zone would also gain improved protection.
- 3. Where a marine conservation reserve surrounds an island conservation reserve, recent tenure decisions by the Conservation Commission indicate that there is benefit in moving the Land Administration Act reserve's limits to high water mark. Where there is no marine conservation reserve adjacent to the island the littoral zone would gain protection by extending the seaward limit of the island reserve to the low water mark.
- 4. Some islands and archipelagos are covered by formal management plans (Dampier Archipelago, Muiron Islands, Turquoise Coast, Carnac, and Shoalwater Bay islands), while others will be included in plans currently being developed, eg, Barrow and nearby islands, Albany and Esperance Coasts. Many reserved islands are not included in management plans.
- 5. Translocations to islands have been planned on a species by species basis. Demand for island translocations is likely to increase as a response to climate change, requiring a State-wide planning approach.
- 6. There has been no modelling to identify which islands and which species on them, particularly endemics, will be deleteriously affected by climate change or which islands might be available for translocations (see section 3.4).
- 7. While DEC staff often have a good idea of which islands are of high priority for conservation and management, no formal prioritisation processes are in place, either within any Region or State-wide.
- 8. Emergency response plans for islands are few; the only ones are a fire response plan for Bald Island and quarantine breach response plans for Barrow Island (company plan, not DEC).

# 4.7 Planning – Recommendations

It is recommended that:

- 1. Class A status should be sought for all conservation reserve islands that are not so classified.
- 2. The seaward limit of island conservation reserves should be extended to low water mark to protect the littoral zone, excluding those surrounded by marine conservation reserves where the littoral area should be incorporated into the marine park.

- 3. Management Plans be developed for all islands with important biodiversity conservation values. Islands with no management plans could be covered by developing plans that include many islands within a region. While some islands will necessarily require a detailed plan that covers one or a few islands; the majority can be adequately covered by 'overview' plans embracing many islands. Groupings could be by archipelago, Interim Bioregionalisation of Australia (IBRA) or Integrated Marine and Coastal Regionalisation of Australia (IMCRA) regions or by DEC administrative Region or District boundaries.
- 4. Translocations to islands, particularly in the southern two-thirds of WA, be considered further only after a wide-ranging review as there are few suitable islands and likely to be increasing demand.
- 5. A State-wide biosecurity plan be developed for island conservation reserves. The Plan should include procedures for regular surveillance, response to incursions and public education. (See also section 3.5.)
- 6. An island ranking system be developed so that biosecurity surveillance and the use of scarce resources can be better planned.
- 7. Emergency response plans for emergencies such as wildfire, biosecurity breaches, oil spills, etc. be prepared for all high priority islands. Climate change response plans also be developed (see also section 3.5)
- 8. Phase 2 of this SPA be conducted to review biodiversity conservation on islands not reserved and vested in CCWA.

# 5. INPUTS

Allocation of resources (staff and financial) to island biodiversity conservation is limited, even where management plans exist. An example is provided by the Turquoise Coast Island Nature Reserves Management Plan, the Preface of which states "This management plan should be viewed in conjunction with the management plan for the Jurien Bay Marine Park in which many of the islands lie. The planning process for both the islands and marine park was undertaken concurrently, and their management will be integrated and implemented together." While resourcing for management of the marine park has been provided and is clearly tied to the Jurien Marine Park Management Plan, this is not the case for the Turquoise Coast Island Nature Reserves Management Plan. Unlike marine reserve management plans, resources for management plans for islands (and many other terrestrial areas) are not necessarily provided when a management plan is approved, resulting in many of the actions in terrestrial management plans not being implemented. Islands not covered by management plans are no better off.

Access to islands by DEC staff is limited. Many DEC Regions do not have suitable boats and their budgets do not allow boat charter or use of helicopters. In some DEC Regions, island management activity seems to have reduced, eg, Pilbara Region did not replace the position of Island Reserves Management Officer when it became vacant.

Scientific research relevant to island biodiversity conservation is limited and appears to be largely *ad hoc*. The current Kimberley Islands Biological Survey will lead to much better information about the distribution and status of island biodiversity within that region, but is limited to a small number of islands. Similar projects for other parts of the State do not exist. The Science Division presentation at the workshop highlighted several areas where better information is needed, including sea turtle population trends, flora and fauna monitoring, weed occurrence and control, climate change impacts, and fire management.

Information acquisition and storage could be greatly improved with better databases and easier input methods. Acquiring information from naturalists, tour guides, etc. would add to information collected by scientists.

## 5.1 Inputs – Findings

- 1. Most regions do not have an identified budget for island conservation activities.
- 2. Financial and staff resource inputs to island conservation activities vary considerably from island to island and region to region; this variability does not reflect the relative importance of islands within or between regions.
- 3. Recent lack of Wildlife Officers in many Districts has reduced the amount of regular reporting on island biodiversity and reporting on and of policing human activities on islands.
- 4. Some visits by DEC staff are primarily for Parks and Visitor Services (PVS) activities and often there is no attempt to record biodiversity information.
- 5. Lack of suitable DEC boats, and shortage of money to charter boats or helicopters, restricts visits to islands by DEC staff.
- 6. While much survey and other information is published or available as reports in DEC or other libraries, other important information is scattered and not easily accessible; locations include Head Office files, Regional office files, District office files, Science Division unpublished data, staff notebooks and information in peoples' memories. Information resulting from visits to islands by DEC staff is often never recorded, partly because there is no easy way of doing so. For example, for the relatively well-studied Pilbara islands, there is little information on the eastern islands (Forestier Islands, etc.) or Exmouth Gulf islands apart from the Muiron Islands and Doole Island.
- 7. Valuable information could be generated from non-DEC staff (including charter boat industry tour guides, other naturalists).
- 8. The resources available for island conservation and management are relatively much smaller than those available for marine conservation reserve conservation and management. In the latter case, resources are allocated at the time a marine conservation reserve is declared and the management plan approved. This is not the case with islands, and some Regional Services staff stated at the workshop that this was seen as indicating that marine conservation reserves are more important than island conservation reserves.
- 9. Marine reserve staff are able to carry out only limited island conservation reserve work where islands are surrounded by marine reserves.

## 5.2 Inputs – Recommendations

It is recommended that:

- 1. All DEC Regions with islands (that is, all Regions except Goldfields) have an identified budget for island conservation activities. The budget should be sufficient to allow regular visits to high priority islands by boat or helicopter.
- 2. Visits to high priority islands be frequent and regular and include biosecurity surveillance. Staff visiting islands should be trained so that they can record necessary information.
- 3. Where marine conservation reserves surround or are adjacent to island reserves, operational activities be coordinated, as is proposed in the Turquoise Coast Island Nature Reserves Management Plan.
- 4. NatureMap or other online database system be developed for recording and extraction of information on biodiversity and management issues on islands. An easy-to-use, online data entry system would greatly improve information recording, as it would allow/encourage staff to enter data immediately after a trip. It should be a requirement that all DEC staff enter information after all island visits. Unpublished information should be acquired and entered into such a system.

Status Performance Assessment - Biodiversity Conservation on Western Australian Islands

- 5. Existing databases on islands (mammals, seabirds, turtles) be maintained and incorporated into NatureMap or other on-line database of island biodiversity.
- 6. Available knowledge of islands in relation to conservation and management needs be reviewed and islands/island groups with insufficient data be targeted for biological survey.
- 7. Procedures be developed that allow naturalists to enter island biodiversity information into databases; ecotourism companies visiting islands be required to report on observations made during visits.
- 8. A budget for research, monitoring and management be provided when island conservation management plans are approved.
- 9. Marine reserve staff carry out island conservation work where islands occur within marine reserves.

# 6. MANAGEMENT SYSTEMS

It is not the purpose of this SPA to evaluate in detail the implementation of management plans for islands, where they exist. However, it is clear that many high-value islands are inadequately managed. Major issues relating to island biodiversity management have been discussed above, including biosecurity surveillance, wildfire response, and climate change planning and response. With increasing boat ownership and growth in the charter boat industry, the number of people visiting island conservation reserves is increasing.

While visitors can deleteriously affect island biodiversity through direct impact or introduction of exotic species, there is also the issue of risk to visitors through rock fall (many islands have fragile limestone cliffs and screes) and wildlife interaction, especially with seals and sealions. While outside the terms of reference for this assessment, this issue seems to have been managed well in most cases. Camping on nature reserves is frequent in some areas, however, except where specifically authorised, camping is not permitted.

Some good initiatives have been taken to improve visitor management, such as the surveillance video camera on Carnac Island, the fire management plan for Bald Island, signposting advising of cliff hazards and issues related to interaction with sealions.

## 6.1 Management systems – Findings

- 1. Island management does not have a sufficiently high priority in most DEC Regions (see also section 5.1).
- 2. Most islands are very irregularly or never visited by DEC staff.
- 3. There is very limited monitoring or control of visitor use and impacts on many islands. Some islands, including nature reserves, are subject to high levels of visitation, including illegal camping, firewood collection and other activities that can impact biodiversity.
- 4. Feral animal eradication is required on some islands, eg, Adele, Thevenard, Boullanger, Whitlock, Michaelmas, Breaksea, Eclipse, Cull, Woody and Goose. Feral animal control expertise resides mainly in Science Division.
- 5. Weed eradication and control on islands has not been a major activity despite significant weed problems on many islands. Some weeds, such as buffel grass, are having major impact on island biodiversity and will establish on further islands, possibly as far south as Perth, if left uncontrolled. Research is needed to develop control technology for buffel and perhaps some other weeds.

# 6.2 Management systems – Recommendations

It is recommended that:

Status Performance Assessment - Biodiversity Conservation on Western Australian Islands

- 1. Island conservation management be given a higher priority State-wide.
- 2. There be better monitoring of and response to illegal use of islands.
- 3. Eradication programs, where feasible, be extended to all islands with feral animal populations.
- 4. A review be conducted on the occurrence and impact of weeds on island conservation reserves. It should include bioclimatic modelling to indicate where weeds may spread under current and forecast climates. Weed eradication technology be developed and applied to high priority weeds. Development of buffel grass eradication technology or biological control be a very high priority.

# 7. OUTPUTS

Island biodiversity is clearly a very important component of WA's biodiversity, and island conservation and management has been recognised as a significant activity for many decades. Nevertheless, resource allocation to island conservation and management, while difficult to identify accurately, is comparatively low overall and low in comparison with resources for marine conservation reserves. There seems to be no specific allocation of resources to island conservation, ie, under the Purchaser-Provider funding model used by DEC, the department is not specifically purchasing island conservation work. Some significant gaps in current activities have been identified in this SPA. High among these is the lack of a State-wide prioritisation for island conservation activities, especially biosecurity surveillance. These issues are covered above.

# 8. OUTCOMES

The conservation of biodiversity on WA islands has been a very successful method of conserving the State's and nation's biodiversity. The foresight of people who successfully sought the reservation of many of the State's islands for conservation should be commended.

## 8.1 Outcomes – Findings

Important outcomes include:

- 1. Most islands south of the Kimberley have been reserved for nature conservation, although the Houtman Abrolhos, a multiple-purpose reserve, is not vested in the Conservation Commission.
- 2. Overall, the process of reserving islands for biodiversity conservation and vesting islands in the Conservation Commission of Western Australia has proved a successful method of conserving Western Australia's biodiversity. However, in some parts of the State, especially the Kimberley and the Houtman Abrolhos, islands are not adequately represented in the reserves system and steps need to be taken to ensure that there is a 'comprehensive, adequate and representative' system of island reserves in WA.
- 3. Private ownership of WA islands is rare.
- 4. Numerous biodiversity surveys by many different people have taken place over a long period of time; not all are published, however, the need to conserve and the benefits of conserving island biodiversity are clear.
- 5. Feral animals, one of the major threats to island biodiversity, have been eradicated on numerous WA islands, including the very important Barrow Island.
- 6. Marooning on islands of highly threatened animals such as Gilbert's potoroo, dibbler, mala and djoongari has led to a significant improvement in their conservation status.
- 7. Management of industrial use of island conservation reserves, mainly in the Pilbara, has been of a high standard.

- 8. Visitor control and education has been good for some high-use islands such as Lancelin Island, Carnac Island and Penguin Island.
- 9. Limited co-management of islands surrounded by marine conservation reserves has improved island biodiversity surveillance and management.

### 8.2 Outcomes – Recommendations

It is recommended that:

1. An assessment of the status of biodiversity conservation on non-vested islands be undertaken and include an assessment of the comprehensiveness, adequacy and representativeness of the island conservation reserves system.

#### 9. **REFERENCES**

- Abbott, I. (2000). Improving the conservation of threatened and rare mammal species through translocation to islands: case study Western Australia. *Biological Conservation* **93**, 195-201.
- Burbidge, A.A. and Manly, B.F.J. (2002). Mammal extinctions on Australian islands: causes and conservation implications. *Journal of Biogeography* 29, 465-474.
- Burbidge, A.A., Blyth, J.D., Fuller, P.J., Kendrick, P.G., Stanley, F.J. and Smith, L.E. (2000). The terrestrial vertebrate fauna of the Montebello Islands, Western Australia. *CALMScience* 3(2), 95-107.
- Burbidge, A.A. and Morris, K.D. (2002). Introduced mammal eradications for nature conservation on Western Australian islands: a review. *In*: Veitch, C. R.; Clout, M. N. (eds) *Turning the tide: the eradication of invasive species*. Auckland, IUCN SSC Invasive Species Specialist Group, pp. 64-70.
- CALM (1995). Translocation of threatened flora and fauna. Policy Statement No. 29.
- CSIRO (2001). Global sea-level rise. Fact Sheet No. 45. CSIRO Marine Research, Hobart.
- Eldridge, M.D.B., King, J.M., Loupis, A.K., Spencer, P.B.S., Taylor, A.C., Pope, L.C., Hall, G.P. (1999). Unprecedented low levels of genetic variation and inbreeding depression in an island population of the black-footed rock wallaby. *Conservation Biology* 13, 531-35.
- Feely, R.A., Sabine, C.L., Lee, K. Berelson, W., Kleypas, J., Fabry, V.J., and Millero, F.J. (2004). Impact of anthropogenic CO<sub>2</sub> on the CaCO<sub>3</sub> system in the oceans. *Science* **305**, 362-366. DOI: 10.1126/science.1097329.
- Hennessy, K., B. Fitzharris, B.C. Bates, N. Harvey, S.M. Howden, L. Hughes, J. Salinger and R. Warrick, 2007: Australia and New Zealand. *Climate Change 2007: Impacts, Adaptation and Vulnerability. Contribution of Working Group II to the Fourth Assessment Report of the Intergovernmental Panel on Climate Change*, M.L. Parry, O.F. Canziani, J.P. Palutikof, P.J. van der Linden and C.E. Hanson, Eds., Cambridge University Press, Cambridge, UK, 507-540. <u>www.ipcc.ch/ipccreports/ar4-wg2.htm</u>
- Hopkins A.J.M. (1989). Monitoring for fire management in natural areas in Western Australia. In: Australian and New Zealand islands: nature conservation values and management, ed by A. Burbidge. Department of Conservation and Land Management, Western Australia, Occasional Paper 1/89, pp. 133-136.
- IOCI (2005a). How our regional sea level has changed. Indian Ocean Climate Initiative, Perth.
- IOCI (2005b). Variability in the Leeuwin Current. Indian Ocean Climate Initiative, Perth.
- Kleypas, J.A., Feely, R.A., Fabry, V.J., Langdon, C., Sabine C.L. and Robbins L.L. (2006). Impacts of Ocean Acidification on Coral Reefs and Other Marine Calcifiers: A Guide for Future Research. Report of a workshop held 18–20 April 2005, St. Petersburg, FL, sponsored by NSF, NOAA, and the U.S. Geological Survey, 88 pp.
- Langford, D. and Burbidge, A.A. (2001). Translocation of mala from the Tanami Desert, Northern Territory to Trimouille Island, Western Australia. *Australian Mammalogy* 23, 37-46.
- Mimura, N., L. Nurse, R.F. McLean, J. Agard, L. Briguglio, P. Lefale, R. Payet and G. Sem, 2007: Small islands. *Climate Change 2007: Impacts, Adaptation and Vulnerability. Contribution of Working Group II to the Fourth Assessment Report of the Intergovernmental Panel on Climate Change*, M.L. Parry, O.F. Canziani, J.P. Palutikof, P.J. van der Linden and C.E. Hanson, Eds., Cambridge University Press, Cambridge, UK, 687-716. <u>www.ipcc.ch/ipccreports/ar4-wg2.htm</u>
- Moro, D. (2003). Translocation of captive-bred dibblers *Parantechinus apicalis* (Marsupialia: Dasyuridae) to Escape Island, Western Australia. *Biological Conservation* **111**, 305-315.

- Morris, K.D. (2000). Fauna translocations in Western Australia 1971-1999. *Biodiversity and the re-introduction of native fauna at Ulu<u>r</u>u-Kata Tju<u>t</u>a National Park (ed. by J.S. Gillen, R. Hamilton, W.A. Low and C. Creagh), pp. 64-74. Bureau of Rural Sciences, Canberra.*
- Pittock, A.B. (2007). Dangerous aspirations: Beyond 3°C warming in Australia. WWF-Australia, Sydney. <u>www.wwf.org.au/publications/3degreesreportfinal/</u>
- Ward, T. J. (2008). Brief overview of littoral zone conservation and management issues of Western Australia's islands. Greenward Consulting, Perth.

# Brief Overview of Littoral Zone Conservation and Management Issues of Western Australia's Islands

Trevor J Ward PhD Greenward Consulting, Perth WA.

Prepared for Conservation Commission of Western Australia

April 2008.

### Summary

This brief desktop review considers the littoral zones of islands currently vested in the Conservation Commission of Western Australia, and associated biodiversity management issues.

# 1. Biodiversity Values and Level of Knowledge.

There are some hotspots of knowledge, where specific islands have been targeted for research surveys, but overall the ecological information base is very weak. Nonetheless, from studies of islands elsewhere, it is highly likely that the littoral zone of the vested islands in WA waters has fundamental importance for both the terrestrial and marine biodiversity values of the islands and adjacent waters. Any islands where the contiguous terrestrial, littoral and subtidal zones are (or could be) placed within a highly protected reserve system are likely to be extremely valuable for incorporation within the DEC biodiversity conservation network. These values may be greater in the tropical macrotidal island ecosystems, where littoral zones can be very extensive with highly developed littoral habitats that are well recognised as having global values, including beaches, mangals, coral and rocky reefs, and mudflats. All the littoral zones are also likely to have important roles as refuges for the biodiversity of mainland ecosystems, and to play a major role in ecological connectivity, contributing substantively to the regional maintenance of biodiversity values across both island and mainland ecosystems.

# 2. DEC's Role and Current Management of Littoral Zones

The terrestrial values are clearly within the realm of DEC's biodiversity management responsibilities, although there is some debate about where the boundary lies between marine and terrestrial biodiversity. For example, mangrove ecosystems (the mangals) seem to be claimed by both sides, perhaps reflecting the reality that they provide crucial habitat for a mix of species from both biomes. However, there is a much more significant conflict between the role of DEC and the role of the Department of Fisheries in managing marine biodiversity. While marine reptiles, mammals and seabirds are clearly DEC's responsibility wherever they occur, the misnomer 'fish' in the Fish Resources Management Act applies to all other living marine species (including the plants), allocating the management responsibility for the vast majority of marine species to the DoF. This may be in conflict with the definition of flora and fauna under the Wildlife Conservation Act, creating some uncertainty about management responsibilities for non-exploited marine species. However, in practice, only the exploited marine species are the focus for DoF management, and many of these live in, or depend upon, the littoral zone habitats of islands across all parts of WA. So DoF ostensibly has a major role in marine biodiversity management, both exploited and non-exploited species. Outside the DEC reserve network, in all littoral zones, there is very limited management of littoral zone (or marine) biodiversity by any agency.

# 3. Key Management Issues of the Littoral Zone

*Jurisdictions*: in terms of management of the biodiversity, the legal basis for managing access, erection of structures, conducting fishing and aquaculture operations, recreational fishing, and the native title claims need to be resolved as a matter of priority. Within DEC, vested island reserves that do not extend to LWM need to be extended and where possible matched to existing or proposed marine conservation reserves at sanctuary zone status. Other marine conservation reserves where they are managed for biodiversity conservation outcomes. The gap in management responsibility for marine species that utilise littoral zones and are not exploited species (hence not managed effectively by DoF) needs to be urgently resolved, so that such species can be effectively represented in reserve planning processes for the littoral zones irrespective of their vesting, and environmental protection regulation in WA can be more effectively implemented to manage this biodiversity.

<u>Access Control and Compliance</u>: access to the littoral zones (vehicle, pedestrian, boat) can be extremely damaging, and this needs to be very tightly controlled for all the vested islands. The remoteness of many of these islands seriously hampers their access management, and remote observational tools (such as satellite systems) should be considered to provide local managers with a much better chance of detecting and preventing illegal incursions. The management of access to the littoral zones needs to be carefully coordinated with DoF, which, in many areas of WA, has a strong patrol presence, and with cross-authorisation, may be able to assist with access management issues.

# 1. Background

This very brief overview of the issues associated with conservation and management of the littoral zone of Western Australia's Islands. The Terms of Reference for this desktop review are shown at Appendix 1.

The islands that are the subject of this review are those within the Coastal Waters, notionally the 3 nautical mile zone seaward of the Territorial Sea Baseline known as the 'States Waters', and those islands within the 'internal waters'—waters landward of the Territorial Sea Baseline. The seaward boundary of the Coastal Waters adjacent to the WA mainland extends in some places to more than 100 km seaward of the actual shoreline, and so the islands considered here may not be located close to the mainland. Also, these islands may sit within a zone of waters that is not contiguous with the Coastal Waters managed by WA. Appendix 2 provides a description and schematic summary of the basis for these spatial zones.

Islands not vested in the CCWA are not considered in this review.

A draft inventory of the WA islands (provided by Andrew Burbidge and the Conservation Commission) has been used as the basis of this review.

# 2. Biodiversity Values

Western Australia's waters have been classified into approximately 7 provinces and 16 bioregions, based on the IMCRA process

(http://www.environment.gov.au/coasts/mbp/imcra/index.html). The WA islands within the terms of this review fall mainly into the Kimberley and the Pilbara (bioregions of Kimberley, King Sound, Canning, Pilbara Nearshore), the Abrolhos, and the south coast (Recherché Archipelago: bioregion WA South Coast). Few biological surveys have been conducted in the littoral zones of any of these islands, and speaking generally, the biodiversity values of the littoral zones of the islands of these bioregions are poorly known. The biodiversity values of the littoral zones of the adjacent mainland habitats are usually taken as a guide to the values that might be expected to occur on any nearby islands, although recognising that the more limited areas of occupancy on the islands may have an impact on the relative values.

The most comprehensive summary of knowledge on the islands was prepared in 1994 by the Marine Parks and Reserves Selection Working Group. The only subsequent substantial littoral island survey is that of Barrow Island, which was surveyed for WAPET (at the time) by consultants and staff from the WA Museum. There is a current major upsurge in marine research in WA waters, but almost none of this work is devoted to the littoral zones other than some on Barrow Island. A recent WWF Kimberley workshop (February 2008) captured and summarised a substantial amount of local knowledge and information sources for the Kimberley coast and islands, but it is unclear how much of this relates to the littoral zones of the islands.

For the purposes of this brief review, a generic set of values and typical relationships expected for the islands will be presented here. No attempt is made to provide an inventory of habitat types, ecological relationships or dependencies. This is a high level and cursory synopsis of the types of values and spatial/temporal dependencies that would be most likely observable in the WA islands, presented here as the basis for assessment/synthesis of the likely management and conservation issues to be resolved.

# 2.1 Boundary Definitions and Jurisdictional Issues

The littoral zone is formally considered to be the zone between Highest Astronomical Tide (HAT) and Lowest Astronomical Tide (LAT). Whilst this is a useful statistical description, delineating such areas and their boundaries for the purposes of establishing title is much more problematical. For title purposes in most jurisdictions, the Mean High Water (MHW) is usually used as the high tide boundary (see Appendix 2;

http://www.ga.gov.au/nmd/mapping/marbound/computation.jsp#lat).

Generally speaking, both boundaries can be defined by a biophysical analysis (of the biological zonation), but such boundaries may move over time with changes in climatic conditions, sea level rise etc. Typically, the MHW is simply established by the competent authority of the day, using the on-ground survey of appropriate resolution, tied to an appropriate local or regional benchmark. In NSW when this was conducted in the 1900s, this resulted in some very (ecologically) unusual boundaries, which placed the MHW through mangrove swamps and other obvious intertidal features. Nonetheless, the surveyed title became the legal basis for land development and resource consent etc, independent of the ecological reality, creating many difficult situations for all parties in modern-day resource development and management situations.

Typically LAT is poorly defined in most situations in Australia, except in urban areas that are classified as microtidal (see below) where specific developments (such as ports and marinas) have specific requirements. In most other areas, for land title and Law of the Sea purposes, LAT is usually established as a subjective 'best guess' based on multiple lines of evidence determined by the competent authority of the day.

For the purposes of conservation and natural resource management, the littoral zone extends from the supratidal to the physical level of lowest tide. The supratidal landward boundary may be somewhat higher than HAT, because of splash zone, wind/wave setup, proximity to river discharges, and other local-scale characteristics of a site. Similarly, the lowest tide level boundary may be lower than the LAT because of local site features such as submerged topography interacting with climatic features such as wind setup. In any local situation, while this may be substantially inconsistent with boundaries that may be applied for title definition, these are the boundaries that should be used for conservation purposes because they are the boundaries consistent with the ecological issues.

Supratidal zones are usually relatively easily defined by biophysical parameters (such as vegetation types, species composition) and can be reasonably well defined by an experienced ecological survey team. This can be difficult on some parts of the mainland - where there is very low relief intertidal salt marsh zones grade barely perceptibly into halophyte-saltbush fringing habitats often with the same plant species but almost never influenced by marine waters. Such situations are likely to be rare on the vested islands. Lowest tide levels are however much more difficult to establish, and while there are biophysical structures that can define the lowest tide boundary, actually delineating this boundary on the seabed in any local area is very costly and is rarely accomplished with any significant level of spatial resolution. This is usually established as the 'best guess' boundary, and may be very inaccurate in local situations.

The present jurisdictional situation of littoral zones within the DEC-managed estate seems confused. Some of the islands have reserves declared to MHW, while others are declared to 'LWM'. This could be consistent if:

(a) island reserves are always supported by contiguous marine conservation reserves; and(b) the vesting intent, and regulatory and management support are identical for both reserves and marine conservation reserves.

Neither (a) nor (b) seem to be true, and the end result is therefore an inconsistency in the jurisdictional arrangements. This is further compounded where there are Native Title implications, as is the case for many of the islands.

The present situation therefore seems to be that any single littoral zone of an island reserve may fall into one of the following situations: Class A reserve, Class B reserve, 'other' Land Administration Act reserve, marine conservation reserve with one of four main management intents (sanctuary, special purpose, general use, marine management area), or no reserve status. In terms of the intent of vesting and regulatory support, it could be argued that only a sanctuary zone of a marine conservation reserve is closely equivalent to that of the Class A reserve, although the Class A reservation does not appear to specifically infer any specific level of management performance, only secure title tenure. For example, the Abrolhos Islands are all Class A reserve but are not vested in DEC and are managed primarily for fishing purposes. However, both the sanctuary zone of a marine conservation reserve and the Class A reserve in the DEC estate apply management practices designed to secure high levels of biodiversity conservation/protection.

It could therefore be posited that, to ensure the highest level of biodiversity protection and management of the littoral zone of islands, vesting within the DEC estate and either reservation through Class A designation or sanctuary zone of a marine conservation reserve would be equally effective. However, in both cases, the majority of living marine species of the littoral zone mainly falls within the jurisdiction of the Department of Fisheries (DoF), since the Fish Resources Management Act defines 'fish' to be all living marine species (including vertebrates, invertebrates and plants) excepting marine mammals, birds and reptiles protected under the Wildlife Conservation Act. The practical focus of DoF on exploited species leaves a major gap in WA's marine biodiversity protection which applies to the littoral zones of islands as well as all other marine ecosystems. Non-exploited marine species fall outside the DoF management capacity and only marginally fall within the DEC role within the littoral zone management of vested reserves and the marine conservation reserve network. [Collectively less than 13% of the state waters is contained within marine conservation reserve, with less than 3% in high protection zones. Most of WA marine reserve area is accounted for by Ningaloo, Shark Bay, Jurien Bay, Montebellos and the offshore islands; the contribution of littoral zones to these figures is unknown but undoubtedly very small].

The practical outcome of this is that marine biodiversity that does not fall within the ambit of the Wildlife Act or is exploited in WA waters must be conserved through the DEC reserve network (marine and terrestrial) and the application of the Environment Protection Act. Beyond this, all fishing activities (recreational and commercial) in littoral and other waters are managed by DoF, irrespective of the status of reserved littoral zone lands/waters. Management of the non-exploited marine species in DEC reserves could be implemented through joint management arrangements with DoF, but this has not been able to be effectively implemented for marine conservation reserves other than for sanctuary zones. It is not clear if Conservation Commission vesting has, or would be able, to achieve a more effective conservation outcome in relation to the non-wildlife marine flora and fauna of island littoral zones.

### 2.2 Tidal Effect

Clearly the tidal influence is the dominant factor that drives the upper and lower boundaries of the littoral zone. In WA, the coastal and island areas range from the macrotidal (<4m range between mean spring high and low tides) in the Kimberley and northern Pilbara (thought to be in the top few, and possibly the worlds largest, shoreline tide ranges) to the microtidal (<2m range) on the south and central coasts. Where islands experience a large diurnal tide range (say greater than 5m), and where the shoreline relief is gently sloping, the physical area of the littoral zone,

no matter how it is defined or mapped, can be very large. In some places on the shoreline of the mainland in the macrotidal Pilbara or the Kimberley, the littoral zone may extend 10 km from the shoreline, beyond the horizon for the shore-based observer. Whilst this is not likely to be a common feature of the islands, it demonstrates that in the macrotidal systems, depending on the topography, there may be very large tracts of seabed within this jurisdictional interface zone.

The second key point about the tidal effect in relation to islands and their littoral zone ecology is the energy subsidy. The tidal forces provide a major source of energy input to the ecological systems, including transportation of suspended material for filter feeders of soft sediment and reef systems, and the transport/delivery underpinning considerable primary productivity in the littoral zones. This is especially important in the mangals, the saltmarshes, the coral reefs, pavement reefs and the mudflats where the tides bring dissolved and particulate materials, provide for the tidal migrations of predatory and grazing fish, reptiles and invertebrates (both adult and newly recruited juveniles), temporarily expose the seabed for predatory and shorebirds, and export the productivity to adjacent waters. The larger the tide range, the greater this energy subsidy, and at least potentially, the greater the area of seabed that is influenced in adjacent waters by exported materials and species diurnal ranges.

### 2.3 Littoral Zone Conservation Values of Islands

Islands and island networks provide refuges for species and samples of minimally disturbed littoral habitats, because they can be spatially removed from threats that would otherwise degrade the same types of habitats on the mainland. Islands can provide important refuges for all the dominant WA littoral habitat types: mangals, mudflats, coral reefs, beaches, seagrasses, granitic rocky shores, and dissected limestone pavements. Each of the habitat types that occur in the littoral zones have strong ecological connections with both the adjacent terrestrial and marine systems. Some of these connections can be far reaching, as in the case of the pavement reefs, coral reefs, mangals, saltmarshes, seagrasses and mudflats which provide breeding or nursery grounds for large numbers of marine species, some of which are threatened (such as turtles), and others later become important commercial species (such as lobsters, prawns). Indeed, there is a strong contention that the islands themselves provide stepping stone links for many species that help to maintain their metapopulations across a wider region, through such processes as providing sources of new recruits for replenishment of island habitats after storm damage.

*Terrestrial connections*: On islands where there are intact terrestrial ecosystems, the contiguous littoral zone habitats of the mangals, pavement and coral reefs, and mudflats provide for productive foraging grounds at low tide for a range of birds, reptiles, bats and small coastal-dwelling mammals. At high tide, both seabirds and other birds fish in the littoral zone. In the tropics, the distinction between mangal and coastal lowland rainforest is often subtle, with a gradual blending of the tree species, and typically is not recognised as a barrier by the arboreal species of birds, mammals and reptiles, many of whom appear to forage seamlessly throughout. In this sense, it could be argued that the mangals and adjacent terrestrial forest ecosystems are one part of a single ecosystem for these many arboreal species. Similarly, for littoral beach or reef habitats, foraging by terrestrial species is well known, and should probably be considered as an important component of their range. High tide roosts on sheltered beach habitat is also a vital resource for many wading bird species.

*Marine connections*: The littoral zones of each the habitat types have important ecological values for marine species. For example, even on the microtidal islands, the littoral zone is an important grazing area for many invertebrates and small fish. Whilst not large in area, the production of crustose and small foliose algae on the littoral reef and rock structures is probably high, and is of local importance for coastal species. On the macrotidal islands, the littoral zone is used by much larger animals and plants, including fish of commercial importance, and reptiles (crocodiles,

turtles, sea snakes), sharks and other fish species of high conservation value. Mangals, saltmarshes, and the intertidal seagrass/algal, coral and limestone reef systems are all noted for their importance to many marine species as foraging and nursery areas.

The marine species that depend on these littoral habitats include resident species, surviving the low tide period either by inherent water conservation and heat resistance (such as limpets, barnacles, oysters) or by actively seeking refuge in residual pools or damp cover (such as small fish, lobsters, shrimps). Other dependent marine species diurnally migrate into the littoral areas with the advancing tide (many small and large fish species, reptiles, etc). The export of local productivity, both generated *in situ* in the littoral zone and exported from nearby terrestrial areas, is a driving feature of nearshore marine ecosystems, providing large amounts of productivity for nearshore subtidal marine ecosystems. This occurs both from rocky reefs and from sand and mudflats, where there are large amounts of primary production in the well-lit surficial sediments. This production, together with that of the shallow adjacent waters, supports the vast and productive littoral zone of Eighty-mile Beach, summer home to vast numbers of migratory wading birds. This same type of production is important on the macrotidal islands where protected waters and littoral sand/mudflats have developed. The export of productivity derived from mangals and saltmarshes is a well documented and important ecological process for littoral and nearshore shallow marine waters.

# 3. Level of Knowledge

There appear to have been very few studies of the littoral zones of the Kimberley islands. The islands are mostly remote, difficult to work in, and intertidal work is dangerous and expensive. There have been studies of a number of the mainland littoral habitats (such as the mangals), but there is little data about island littoral habitats (other than for Barrow Island, as mentioned above). The WWF workshop identified the existence of a significant amount of local knowledge about the islands, but this has not been formally documented. The Working Group reports a number of flora and fauna studies of the Kimberley region prior to 1994, some of which may include the islands. Nesting beaches for turtles and seabirds are specifically cited as an iconic feature of the islands by both the Working Group and the WWF report.

In the Pilbara, investigations of littoral zone values have been undertaken in the planning for marine conservation reserves, such as the Montebello/Barrow Island reserves (reported in the Montebello/Barrow MCR Management Plan 55, 2007-2017) and the Dampier Archipelago/Regnard reserve. These marine reserve planning surveys have highlighted the various values of the littoral zones for several areas, and have also highlighted the issues with tenure. For example in the Montebellos, most of the vested islands have reserves declared down to LWM, which brings the management of a number of very important littoral zones (mangals, beaches, rocky reef, coral reefs, etc) within the vesting of the Conservation Commission. The marine conservation reserve boundaries have been declared (mostly) up to the LWM, thus providing for a seamless single DEC jurisdiction for the sanctuary zones and the island reserves in the Montebellos (other than for marine species – see above – which fall under the jurisdiction of the DoF).

For the islands of the remaining zones, it is unclear how much biological data on the littoral zones are available for management purposes. There has been considerable data gathered on the utilisation of littoral zone habitats by birds and turtles on various groups of west coast islands, including the Abrolhos, the islands of which are Class A reserves vested in the Minister for Fisheries. There are also significant data on the use of littoral zones by seals and sea lions on the more temperate islands, including those of Jurien Marine Park.

# 4. Management Needs and Issues

### 4.1 Jurisdictional Issues

The littoral zones of many of the islands appear to be under Native Title claim, and any outstanding such claims this should be resolved as a matter of priority. Irrespective of Native Title, the seaward boundary of any islands vested in the Conservation Commission (where it is not vested in the MPRA) in any class of reserve should be established to the LAT (or MLW, or other normal low tide jurisdictional boundary for WA). Any such boundary of any reserve should be clearly established and defined through an on-ground survey. This provides vesting of the littoral zone seabed in the Conservation Commission to enable the strongest possible control of direct access to the seabed during all stages of the tide and from all sources.

The exception to this is where there is (or is planned to be soon) a marine conservation reserve, the littoral zone would be effectively protected under either Class A reserve or under sanctuary zone management (only) of a marine conservation reserve. It is unclear which of these management categories is most legally effective in restricting access, but if one of them is more effective either legally or for practical management, then this one would be the preferred form of management.

A key issue for the management of the littoral zone is management of the marine species that migrate into and out of the zone with the tide movements. The exploited species are currently managed by DoF (to some extent), but are a key aspect of the littoral zone ecology. Even where fishing is not permitted in a littoral zone, depletion of these species adjacent to the island can have an important ecological impact, depending on the island littoral habitats and the resource species concerned. If a Class A reserve to low water is to be effective for these important species, then fishing controls will need to be applied to maintain population sizes within the littoral zone at levels that are estimated to be close to unfished levels. [Modern approaches to fish stock management - outside WA - increasingly use 'unfished biomass' as the benchmark parameter]. Because the littoral zone conservation values depend typically on the small and juvenile individuals of such species, this may require high levels of breeding adult stocks to be maintained in adjacent zones of the island, and possibly throughout the region through application of zonal fishing controls, and associated with sympathetic marine conservation reserve zoning. Resolving this jurisdictional issue is central to securing the biodiversity of the tropical and west coast littoral island systems that are meso- or macrotidal, and is presently a major failing of the conservation network across all these islands. This requires a very intensive analysis of the littoral and marine reserve planning system, and the detailed cooperation of the Conservation Commission with both DoF and the MPRA with a view to establishing agreed design principles and criteria and a fully cooperative management and compliance assessment regime.

### 4.2 Access Control

The main direct threats to the integrity of the littoral zones of islands associated with uncontrolled access are:

(a) pedestrian, vehicle and boat access: this brings fishing and collecting pressures; direct disturbance that may have long-lasting impacts; wastes and pest species; local pollution from camping, anchoring, solid waste, fires, accidents and spillages; and direct disturbance of sensitive species (such as birds at high tide roosts) and habitats (such as vehicle tracks through saltmarsh).

(b) fishing pressures: fishing and collecting within the littoral zone is a major problem on the islands with a high tide range, where either land or water access is permitted or feasible; also fishing in adjacent zones will have a detrimental impact in the littoral zones by reducing stock sizes and affecting species that may be ecologically dependent on juveniles and the young stages of recreationally or commercially targeted species that usually recruit into the littoral habitats. (c) physical disturbance: structures and access points for recreation or industrial activities, including small jetties and dredged channels may create altered hydrological regimes in the littoral zone, as well as sources of pollution and solid wastes

(d) water pollution from distant sources: river discharges, industrial activities such as dredging activities can have major impacts of sedimentation rates and water quality in the littoral zone (e) land-based sources: where the island reserve permits developments (such as fishing shacks, tourism etc), adjacent activities may create solid and liquid waste issues, as well as providing for access as discussed above.

Maintenance of management control over all such forms of access and resource exploitation is central to achieving biodiversity conservation of the littoral zones.

### 4.3 Remote Area Compliance.

As the number of marine parks increases, and possibly terrestrial reserves on islands, with increasing development of mainland centres and better road access, the incentive/opportunity to illegally enter and exploit resources increases. From the marine perspective this is becoming increasingly obvious, as fish stocks continue to diminish, reserves (where stocks may be somewhat better) become increasingly attractive for illegal fishing and harvesting. This is particularly an issue for the tropical islands, where there are important littoral zone stocks of

prized species (such as trochus and trepang) that can be easily collected by hand. Also, with increased tourism and more capable terrestrial and marine vehicles/boats, the threat from recreation and tourism is rapidly increasing. Surveillance of such remote areas is expensive, and probably beyond the current resources of DEC or DoF. The most obvious cost-effective solution is the establishment of stratified randomised satellite survey/reporting system direct to local managers. This could be developed for surveillance of island, marine and coastal areas and have a number of management uses beyond compliance, including fire management. DEC has developed a small-scale remote monitoring system for popular coastal sites, and this might be able to be expanded into a more comprehensive surveillance system based on satellite remote sensing in conjunction with DoF.

### 4.4 Water Pollution

Although the littoral zones of the islands may have protected tenure, some suffer from degraded water quality resulting from activities and discharges remote the island concerned. In particular, littoral zones are very susceptible to dredging and spoil disposal, which can have dramatic impacts on the flora and fauna, re-orient channels and water flow, and in the soft sediment habitats, create new hydrological regimes that alter habitat structures.

# **APPENDIX 1**

# Terms of Reference for this Littoral Zones Review

### ISLAND LITTORAL ZONES ASSESSMENT PLAN

The littoral zones assessment is to incorporate to the following objectives and other details:-

#### **Objective**

An overview of the littoral zones of WA islands and how their conservation and management is linked with the conservation and management of terrestrial areas of islands.

#### <u>Scope</u>

- · Islands for this stage of the assessment are those which are currently vested in the Conservation Commission.
- · Islands with littoral areas where there is no marine conservation reserve.

#### Criteria

• What are the general biodiversity values of island littoral areas, and what is the level of knowledge of these values?

- What is the Department of Environment and Conservation's role in managing these areas?
- In general terms, how are such areas currently managed?
- · What management activities should be undertaken in these littoral areas to protect biodiversity values?

#### Information needs

Andrew Burbidge has been contracted to the Conservation Commission to undertake the main biodiversity and status assessment on Islands vested in the Conservation Commission. Andrew can be contacted for background data such as database listings of the islands which are subject to this assessment. Requests for other information that may be held by the Department of Conservation and Environment can be made through the Conservation Commission as required.

#### Expected outputs

The provision of an overview report with the content specified above is requested within agreed timeframes. A useful addition to the document would be specific examples of particular islands which are subject to this assessment. A comprehensive assessment of all the individual areas in the assessment database is not required.

### **APPENDIX 2**

Definition and schematic representation of Australia's maritime zones, as promulgated under the Law of the Sea (from Geoscience Australia

http://www.ga.gov.au/nmd/mapping/marbound/bndrs.jsp#eez)

### **Territorial Sea Baseline (TSB)**

The term **Territorial Sea Baseline** refers to the line from which the seaward limits of Australia's Maritime Zones are measured. These include the breadth of the territorial sea; the seaward limits of the contiguous zone, the exclusive economic zone and, in some cases, the continental shelf.

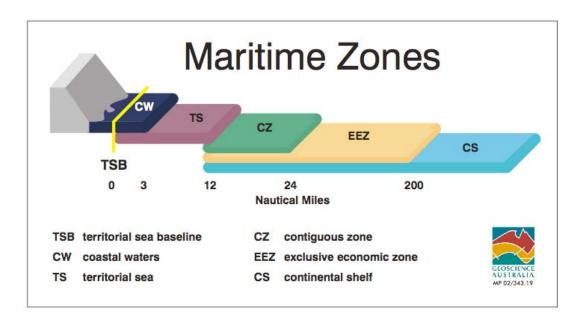
The territorial sea baseline may be of various types depending upon the shape of the coastline in any given locality: The **Normal baseline** corresponds with the low water line along the coast, including the coasts of islands. Under the Convention, normal baseline can be drawn around low tide elevations which are defined as naturally formed areas of land surrounded by and above water at low tide but submerged at high tide, provided they are wholly or partly within 12 nautical miles of the coast. For Australian purposes, normal baseline corresponds to the level of Lowest Astronomical Tide (LAT).

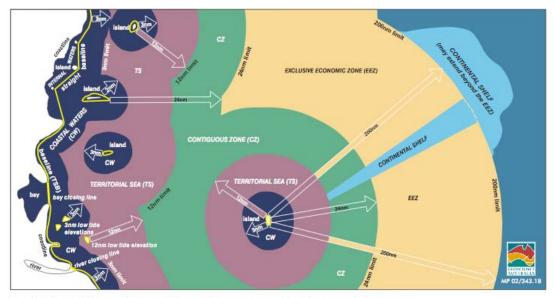
Straight baselines are a system of straight lines joining specified or discrete points on the low-water line, usually known as straight baseline end points. These may be used in localities where the coastline is deeply indented and cut into, or where there is a fringe of islands along the coast in its immediate vicinity.
 Bay or river closing lines are straight lines drawn between the respective low-water marks of the natural

entrance points of bays or rivers.

Waters on the landward side of the baseline are internal waters for the purposes of international law.

**Coastal Waters (CW)** is a belt of water between the limits of the Australian States and the Northern Territory and a line 3 nautical miles seaward of the territorial sea baseline\*. Jurisdiction over the water column and the subjacent seabed is vested in the adjacent State or Territory as if the area formed part of that State or Territory. This, and other arrangements for the management of offshore resources such as fisheries and petroleum, are defined by the Offshore Constitutional Settlement (OCS). The principal legislation implementing the OCS (*Coastal Water (State Powers) Act 1980, Coastal Waters (State Title) Act 1980, Coastal Waters (Northern Territory Powers) Act 1980) and the Coastal Waters (Northern Territory Title) Act 1980)* entered into force in January 1982 and February 1983. \* The TSB used to determine Coastal Waters does not include low tide elevations greater than 3 nautical miles from the coastline or islands.





Relationship of maritime features, limits and zones




Photo: North Reef, Gladstone, Queensland (Copyright John Ibbotson 2000) http://www.ga.gov.au/image\_cache/GA5589.gif

#### Status Performance Assessment - Biodiversity Conservation on Western Australian Islands Main report Appendix 1 is a list of the larger islands by region with summary ancillary data APPENDIX 1 - Warren

	AREA	Decimal	Decimal	ARCHIPELAGO/					Geomorphology	Biodiversity Conservation Values	Management Issues
ISLAND	(ha)	Lat	Long	GROUP	LAND STATUS	Not Class A	HWM/LWM	JOINED?			
Chatham	100	-35.0289	116.4972		Nature Reserve A31904		LWM	no		DRF Asplenium obtusatum, fur seals	
								occasionally when			
Clarke	35	-34.9431	116.4958 '	"Broke Inlet"	National Park A36996		?	inlet at low level			
Newdegate	4	-35.0083	116.7110 '	"Nornalup Inlet"			?				
Saddle	20	-35.0497	116.7325 (	Casuarina Isles	National Park A31362		?	no		shearwaters	
Shannon	18	-34.8958	116.4194 '	"Broke Inlet"	National Park A36996		?	no			
										Flesh-footed Shearwater, major	
Quagering	6	-34.8498	115.9963 '	"Windy Harbour"	Nature Reserve A25027		Unknown	no		colony	
										Flesh-footed Shearwater, major	
										colony; Little shearwater, minor	
Sandy	20	-34.8667	116.0400 '	"Windy Harbour"	Nature Reserve A25027		Unknown	no		colony	

in TENIS Quagering + Sandy = 32 ha

	AREA	Decimal	Decimal						Geomorphology	Biodiversity	Management Issues
ISLAND	(ha)	Lat	Long	ARCHIPELAGO/GROUP	LAND STATUS	Not Class A	HWM/LWM	JOINED?		Conservation Values	
Burns Rocks	?	-31.7333	115.6833		Nature Reserve A39873		HWM	no	limestone		
Little	4.6	-31.8117	115.7083		Nature Reserve A39872		HWM	no	limestone, sand	sealion haulout	high recreational use
										seabirds, sealion	high recreational use, feral
Carnac	19	-32.1242	115.6644		Nature Reserve A26646		Unknown	no	limestone, sand	haulout	pigeons, weeds
											commercial operators, high
Penguin	11	-32.3058	115.6900	"Shoalwater Bay"	Conservation Park A17070		LWM	no	limestone, sand	seabirds	recreational use, weeds
										seabirds, sealion	
Bird		-32.2783	115.6900	"Shoalwater Bay"	Nature Reserve A24204		HWM	no	limestone, sand	haulout	high recreational use
										seabirds, sealion	high recreational use, weeds,
Seal		-32.2933	115.6900	"Shoalwater Bay"	Nature Reserve A24204		HWM	no	limestone, sand	haulout	feral pigeons
									alluvium, salt	pelican breeding,	disturbance by humans, weeds,
Creery	74	-32.5633	115.7267	"Peel Inlet"	Nature Reserve A8185		?	?	marsh	waterbird habitat	pests
Boodalan	1.2	-32.5917	115.7517	"Peel Inlet"	Nature Reserve 33747	Х	?	no	dredge spoil	pelican breeding	

Shoalwater Bay islands reserve includes White Rock, Bird Island, Gull Rock, Seal Island, Shag Rock, First Rock, Second Rock, Third Rocks, Passage Rocks, The Sisters total area = 4.0598 ha

#### Status Performance Assessment - Biodiversity Conservation on Western Australian Islands Main report Appendix 1 is a list of the larger islands by region with summary ancillary data APPENDIX 1 - South West

	AREA	Decimal	Decimal	ARCHIPELAGO/					Geomorphology	Biodiversity	Management Issues
ISLAND	(ha)	Lat	Long	GROUP	LAND STATUS	Not Class A	HWM/LWM	JOINED?		Conservation Values	
Sugarloaf Rock	0.8094	-33.5600	115.0047		Nature Reserve A31634		Unknown	No	igneous	seabirds	mice?
Hamelin	8.7	-34.2225	115.0150	1	Nature Reserve A41901		LWM	No	limestone	seabirds, flora	visitor usage, fire
Seal	2.8	-34.3795	115.1570		Nature Reserve A32199		LWM	No	igneous	seabirds	woody weeds
St Alouarn	8.5	-34.4033	115.1950		Nature Reserve A25646		Unknown	No	limestone, migmatite	NZ fur seal, seabirds	visitor usage
Flinders	3	-34.4133	115.2055	"Flinders Bay"	Nature Reserve A39421		LWM	No		NZ fur seal, seabirds	visitor usage

Flinders Bay nature reserve includes Flinders Island, Square Rock, South East Rocks

ISLAND			Decimal ARCHIPELAGO/GROUP	LAND STATUS	Not Class A	HWM/LWM	JOINED?	Geomorphology	Ranking	Mammals	Seabirds	other values	Management Issues
Shelter	(ha)	Lat 25.0517	Long	Natura Reconia A21008		Linknower	vonu eless	migmatito					
Eclipse	99	-35.1825		Nature Reserve A31908 Nature Reserve A44686		Unknown	no	e migmatite migmatite			Great-winged Petrel, major colony; Little shearwater, major colony; Little penguin, minor colony		rabbits, arum lily, old lighthouse buildings, asbestos
Mistaken			117.9433 "King George Sound"	Nature Reserve A144		LWM							
Michaelmas	92	-35.0433	118.0378 "King George Sound"	Nature Reserve A30049		LWM	no	migmatite, sand		Antechinus flavipes, Rattus fuscipes	Flesh-footed shearwater, mod colony; great-winged petrel, white-faced storm- petrel, little penguin		rabbits, arum lily
Breaksea	104	-35.0631	118.0544 "King George Sound"	Nature Reserve A27614		LWM	no	migmatite, sand			Little penguin, major colony; Flesh-foote shearwater, minor colony; great-winged petrel	3	rabbits, Cotyledon orbiculare, arum lily, old lighthouse buildings
Black Rock		-34.9917		Nature Reserve A27956		LWM	no						
Rock Dunder		-35.0317		Nature Reserve A27956			no						
Inner Coffin		-35.0050 -34.9975		Nature Reserve A27956 Nature Reserve A27956		LWM LWM	no no				Great-winge Petrel, minor colony; Little		
Collin	33	-34.9975	116.2106	Nature Reserve A27956			no				penguin, minor colony; Little shearwater; White-faced storm-petrel		
Bald	809	-34.9172	118.4642	Nature Reserve A25869		Unknown	no			Setonix brachyurus; Potorous gilbertii (introduced)	Great-winged Petrel, Little penguin, White-faced storm-petrel		
Cheyne	20	-34.6042	118.7517	Nature Reserve A14944		Unknown	no						boxthorn
Seal Rock			119.5667 Doubtful Islands	Nature Reserve A23516		Unknown	no						
Unnamed (Doubtful Islands, west island)			119.5803 Doubtful Islands	Nature Reserve A23516		Unknown	no				Little penguin, Flesh-footed shearwater		Dakkita kauthara
Unnamed (Doubtful Islands, middle island)	60	-34.3744	119.6106 Doubtful Islands	Nature Reserve A23516		Unknown	no				Little penguin, Flesh-footed shearwater		Rabbits, boxthorn
Unnamed (Doubtful	13	-34.3800	119.6167 Doubtful Islands	Nature Reserve A23516		Unknown	close to				no data?		
Islands, east island)							middle						
Red	12	-34.0350	119 7850	FR National Park		2	island no				no data?		
Investigator		-34.0330		Nature Reserve A36056	-	HWM	no				no data?		
Lion				Nature Reserve A22796		LWM	no				no data:		
Red		-33.8683		?			no						
Red	36	-33.8714	121.3503 Archipelago of the Recherche	Nature Reserve A22796		LWM	no				Crested tern, major colony		
Figure of Eight	248	-34.0269	121.6067 Archipelago of the Recherche	Nature Reserve A22796		LWM	no				Little penguin, Flesh-footed shearwater, short-tailed shearwater, great-winged petrel.		house mouse, ? boxthorn
Boxer	166	-33.9975	121.6769 Archipelago of the Recherche	Nature Reserve A22796		LWM	no				no data?	Death adder, pygmy dugite	
Capps			121.6822 Archipelago of the Recherche			LWM	no				no data?		
Canning	10		121.773 Archipelago of the Recherche			LWM	no						
Observatory	82		121.7936 Archipelago of the Recherche			LWM	no				Little penguin		
Charley			121.8769 Archipelago of the Recherche				no				Little penguin, Flesh-footed shearwater		
Rabbit			121.8933 Archipelago of the Recherche				no						
Cull			121.9036 Archipelago of the Recherche			LWM	no	_			Little penguin	large Cape Barren goose breeding population	goats, overgrazing, boxthorn,
Davy			121.933 Archipelago of the Recherche			LWM	no				Fleek feeted eksenveter		
Long Corbett			121.9633 Archipelago of the Recherche 121.9775 Archipelago of the Recherche				no no				Flesh-footed shearwater Flesh-footed shearwater		
Thomas			121.9853 Archipelago of the Recherche			LWM	no				Flesh-footed shearwater		
Remark			121.9858 Archipelago of the Recherche			LWM	no				Little penguin, Great-winged petrel, Flest footed shearwater	h-	
Termination			121.9919 Archipelago of the Recherche				no				Little penguin, Great-winged petrel		
Black			121.9936 Archipelago of the Recherche				no				no data?		
Gunton			121.9958 Archipelago of the Recherche				no				Flesh-footed shearwater		
Sandy Hook			121.9981 Archipelago of the Recherche				no			Determinate later if the target	Little penguin, Flesh-footed shearwater	Death adder	boxthorn
Wilson			122.0036 Archipelago of the Recherche			LWM	no			Petrogale lateralis hackettii	no data? Flesh-footed shearwater		
Frederick Woody			122.0069 Archipelago of the Recherche 122.0128 Archipelago of the Recherche			LWM	no no			Rattus fuscipes, Pseudomys			Black rats, introduced western grey
				'Conservation Of Flora And Fauna, Recreation And Tourist Development'; leased for tourism	1					sp?, both extinct			black rats, introduced western grey kangaroos, boxthorn
Howe			122.0228 Archipelago of the Recherche		_		no				no data?		
Hood			122.0497 Archipelago of the Recherche 122.0892 Archipelago of the Recherche		_	LWM	no				Little penguin, Great-winged petrel, Little shearwater no data?		
Pasco			122.0892 Archipelago of the Recherche 122.1044 Archipelago of the Recherche			LWM	no no				no data?		
Pasco			122.1044 Archipelago of the Recherche				no				no data:		
	40	54.0033	TEL. 1000 Arompolago or the reciterche	100010 1000110 122190									

Status Performance Assessment - Biodiversity Conservation on Western Australian Islands Main report Appendix 1 is a list of the larger islands by region with summary ancillary data

ISLAND	AREA De	ecimal	Decimal ARCHIPELAGO/GROUP	LAND STATUS	Not Class A H	WM/LWM	JOINED?	Geomorphology	Ranking	Mammals	Seabirds	other values	Management Issues
	(ha)	Lat	Long										
MacKenzie	36 -3	34.1969	122.1053 Archipelago of the Recherche	Nature Reserve A22796	LV	WM I	no				Little penguin, Flesh-footed shearwater, Little shearwater		
Hastings	41 -3	34.0972	122.1189 Archipelago of the Recherche	Nature Reserve A22796	LV	WM I	no				no data?		
New			122.1428 Archipelago of the Recherche				no				no data?		
Ram			122.1431 Archipelago of the Recherche				no				Little penguin, Flesh-footed shearwater		
Hope	22 -3	34.0783	122.1633 Archipelago of the Recherche	Nature Reserve A22796	LV	WM I	no				no data?		
Rob			122.2336 Archipelago of the Recherche				no				Little penguin		
unnamed (Lucky	34 -3	34.0064	122.2431 Archipelago of the Recherche	Nature Reserve A22796	LV		yes, to				no data?		
Bay)							mainland						
Manadasta	040		100 0500 Architelene of the Deckershe	Notice Descent 400700			by tombolo			Determined a lateralise is a sheef"	Links and a Flack factor data second	Or much such as	
Mondrain	810 -3	34.1236	122.2583 Archipelago of the Recherche	Nature Reserve A22796	LV	WM I	no			Petrogale lateralis hackettii, Rattus fuscipes	Little penguin, Flesh-footed shearwater	Carpet python	
unanmed (Tory	35 -3	1 0122	122.3075 Archipelago of the Recherche	Nature Reserve A22796	1.4	WM I	no			Ratius fuscipes	no data?		
Islands)	00 0		122.0010 Monipologo of the Robiotorio								no data.		
Finger	11.2 -3	34.1017	122.3450 Archipelago of the Recherche	Nature Reserve A22796	LV	WM I	no						
Pearson Islands (N)			122.348 Archipelago of the Recherche		LV	WM I	no						
Pearson Islands (S)			122.348 Archipelago of the Recherche				no						
Free		33.9533	122.41 Archipelago of the Recherche				no						
Broughton			122.435 Archipelago of the Recherche				no						
Draper			122.4958 Archipelago of the Recherche				no				no data?		
Station Cornwall			122.5228 Archipelago of the Recherche				no				Little penguin, Flesh-footed shearwater no data?		
Beaumont			122.5400 Archipelago of the Recherche 122.5406 Archipelago of the Recherche				no no				no data?		
Lorraine			122.563 Archipelago of the Recherche				no				no uata :		
unnamed (York			122.5878 Archipelago of the Recherche				to each				no data?		
Islands)			122.0010 / Wompologo of the Hosholoro				other				no data.		
unamed (Mart	34 -3	33.9989	122.6514 Archipelago of the Recherche	Nature Reserve A22796	LV		no				no data?		
Islands)													
unamed (Mart	32 -3	33.9881	122.6586 Archipelago of the Recherche	Nature Reserve A22796	LV	WM I	no				no data?		
Islands)													
Forrest			122.7097 Archipelago of the Recherche				no				Little penguin, Flesh-footed shearwater		
Wharton Creak			122.715 Archipelago of the Recherche 122.716 Archipelago of the Recherche				no						
Ben			122.7553 Archipelago of the Recherche				no				Little penguin, Great-winged Petrel, Shor		
Den		53.0505	122.7355 Archipelago or the Recherche	Nature Reserve Azzr 50	L,		110				tailed Shearwater	c .	
South Twin Peak	103 -3	34.0064	122.8050 Archipelago of the Recherche	Nature Reserve A22796	1.1	WM I	no	ļ	-		Flesh-footed shearwater	_	
Tunney			122.8139 Archipelago of the Recherche				no				no data?		
Inshore			122.8289 Archipelago of the Recherche		LV	WM I	no				Little penguin, Short-tailed Shearwater		
											(major colony), Little Shearwater		
North Twin Peak	277 -3	34.9953	122.8333 Archipelago of the Recherche	Nature Reserve A22796	LV	WM I	no			Macrpous eugenii, Rattus	Little penguin, Flesh-footed shearwater		Rattus rattus?
										fuscipes			
Kermadec Cave			122.8344 Archipelago of the Recherche				no				Little penguin, Little shearwater		
Hull			122.843 Archipelago of the Recherche 122.8439 Archipelago of the Recherche				no no				no data?		
Taylor			122.8731 Archipelago of the Recherche				no				no data?		
Westall			122.9672 Archipelago of the Recherche				no			Petrogale lateralis hackettii	Little penguin, Little shearwater		
Manicom			123.03 Archipelago of the Recherche				no			· ·····			
Archdeacon			123.0675 Archipelago of the Recherche				no				no data?		
Glennie			123.1053 Archipelago of the Recherche				no				no data?		
Douglas			123.1411 Archipelago of the Recherche				no				Flesh-footed shearwater		
Goose			123.1833 Archipelago of the Recherche				no				Little penguin, Flesh-footed shearwater		rabbits
Middle	985 -3	34.1000	123.1906 Archipelago of the Recherche	Nature Reserve A22796	LV	WM I	no			Macropus eugenii, Rattus		vegetation	visitation
Miles	44 0	4 0667	102 0001 Archinglage of the D-starts	Natura Deserve A00700		WM I				fuscipes	no data?		
Owen			123.2331 Archipelago of the Recherche 123.2372 Archipelago of the Recherche				no no				no data? Flesh-footed shearwater		
Gulch			123.2372 Archipelago of the Recherche 123.2547 Archipelago of the Recherche				no no				Flesh-footed shearwater		
Stanley			123.2947 Archipelago of the Recherche				no				1.00.1100100 3H04 Water		
Wickham			123.2914 Archipelago of the Recherche				no				Little penguin, Flesh-footed shearwater		
Dome			123.343 Archipelago of the Recherche				no						
Pasley			123.5319 Archipelago of the Recherche		LV	WM I	no						
Salisbury	350 -3	34.3597	123.5519 Archipelago of the Recherche	Nature Reserve A22796	LV	WM I	no						
Cooper			123.6067 Archipelago of the Recherche				no						
unamed (Mart	30 -3	34.0000	123.6333 Archipelago of the Recherche	Nature Reserve A22796	LV	WM I	no						
Islands)				N									
Bellinger			123.6392 Archipelago of the Recherche				no						
Round Six Mile			123.8881 Archipelago of the Recherche 123.9667 Archipelago of the Recherche				no						
unnamed (Eastern			123.9667 Archipelago of the Recherche 124.0953 Archipelago of the Recherche				no no						
Group)	00 -0		12 1.0000 Archipelago of the recherche	1444010 11030110 FILL / 30	L.								
Anvil	40 -3	33.7333	124.0967 Archipelago of the Recherche	Nature Reserve A22796	LV	WM I	no						

# Status Performance Assessment - Biodiversity Conservation on Western Australian Islands Main report Appendix 1 is a list of the larger islands by region with summary ancillary data

ISLAND	AREA	Decimal	Decimal ARCHIPELAGO/GROUP	LAND STATUS	Not Class A	HWM/LWM	JOINED?	Geomorphology	Ranking	Mammals	Seabirds	other values	Management Issues
	(ha)	Lat	Long										
Pointer	26	-33.7214	124.0978 Archipelago of the Recherche	Nature Reserve A22796		LWM	no						
unnamed (Eastern	25	-33.7200	124.0981 Archipelago of the Recherche	Nature Reserve A22796		LWM	no						
Group)													
New Year	21	-33.8550	124.1267 Archipelago of the Recherche	Nature Reserve A22796		LWM	no						
Daw	214	-33.8475	124.1361 Archipelago of the Recherche	Nature Reserve A22796		LWM	no			Isoodon obesulus		Death adder	
Spindle	16.3	-33.7617	124.1617 Archipelago of the Recherche	Nature Reserve A22796		LWM	no						

IntegrationIntegrati	ISLAND	AREA	Decimal	Decimal	ARCHIPELAGO/	LAND STATUS	Not Class A	HWM/LWM	JOINED?	Geomorphology	Biodiversity Conservation	Management Issues
Abor         24.848         113.1380         Nature Reserve A2489         LVM         no         Imension         act data         Act data         Nature Reserve A2489         LVM         no         Imension         act data         Act data         Nature Reserve A2489         Act data         Act data<	1023.112					2				econorphology		
Immin         420         2         44.841         11.31.80         Shank Bay         Nature Reserve A24669         LVM         no         Immetone, and immetone, and second base         Immetone, and second base<	Koks		-24.7495	113.1612	"Shark Bay"	Nature Reserve A33901		Unknown	no	limestone		
Order         5163         25,144         113,1003         Nature Reserve 2000         LVM         no         Immatrixe         excretational usage, likegal camping, weeds           gig	Pernier	4067	04 0404	112 1200	"Shark Boy"	Noturo Bosonio A24960			20	limestone and		
Sheric         Status         Status         Nature Reserve 2404         L.M.W         no         mersion and semigrating program and semigrating programand programand program and semigramand program and semigramand p	Dernier	4207	-24.0401	113.1308	Shark Day	Nature Reserve A24009			10	limestone, sand		recreational usage, lilegal camping, weeds
Percent         5         2-8.830         11.4 0.13         Nature Reserve 26004         Set Manue         Number Set	Dorre	5163	-25.1444	113.1033	"Shark Bay"	Nature Reserve A24869		LWM	no	limestone, sand		recreational usage, illegal camping, weeds
Image: Sign of cl         2.50.083         113.167         Test sign of close values         Nature Reserve A33828         Nature Reserve A33828<											mammals	
agg         ct         25.003         113.167         Stark Bay         Nature Reserve A33828         Manome         no         ainestone, and         ainestone, and           cody         -1         26.1000         13.2667         Stark Bay         Nature Reserve A33828         Ukinome         no         imestone, and         overdet-laid dhamvater, minor           cody         -2         26.3061         13.2667         Stark Bay         Nature Reserve 2004         X         Ukinome         no         imestone, and         overdet-laid dhamvater, minor           cody         -2         26.4461         13.6107         Nature Reserve 2004         X         Ukinome         no         imestone         overdet-laid dhamvater, minor           cody         -2         -26.4462         13.6107         Nature Reserve 2004         X         Ukinome         no         imestone         shore gal           Vibits         -2         -26.4462         13.6007         Nature Reserve 2004         X         Ukinome         no         imestone         shore gal           Kindig         -26.4462         13.6007         Nature Reserve 2004         X         Ukinome         no         imestone, and         shore gal         noo         imestone, and         shore gal	Pelican	5	-25.8536	114.0136		Nature Reserve 26004		Unknown	no	sand cay		
findly         cf         26:000         11.3467         Nature Reserve A3322         Unknown         no         imeatone, and imeatone, and sounday         wedge-laided balanvater, minor crested tar., Other seabinds           sindly         c1         26:328         11.3200         Nature Reserve A3322         Unknown         no         imeatone, and imeatone, and sounday         wedge-laided balanvater, minor colory, ped comoral, major colory,											Pied Cormorant, major colony	
findly         cf         26:000         11.3467         Nature Reserve A3322         Unknown         no         imeatone, and imeatone, and sounday         wedge-laided balanvater, minor crested tar., Other seabinds           sindly         c1         26:328         11.3200         Nature Reserve A3322         Unknown         no         imeatone, and imeatone, and sounday         wedge-laided balanvater, minor colory, ped comoral, major colory,	Faa	-1	25 0092	112 1567	"Shark Boy"	Noturo Bosonio A22020			20	aand	ailyor gull 150,200	
unday          26,1283         113.2008         Shark Bay         Nature Reserve 26004         X         Unknown         no         Immestione         column           Charling         -         26,81283         113.2008         Shark Bay         Nature Reserve 26004         X         Unknown         no         Immestione         vedge-failed sheawater, minor           Column         -         26,81283         113.2008         Shark Bay         Nature Reserve 26004         X         Unknown         no         Immestione         vedge-failed sheawater, minor           Souble         -         26,8442         113.7017         Nature Reserve 26004         X         Unknown         no         Immestione         silver guil           Mile         -         26,8442         113.7017         Nature Reserve 26004         X         Unknown         no         Immestione         silver guil           Alight         12.82,5400         113.6807         Shark Bay         Nature Reserve 26004         X         Unknown         no         Immestione, sand         minor seshird sland           Alight         12.82,5400         113.6807         Shark Bay         Nature Reserve 26004         X         Unknown         no         Immestione, sand         Siconestrat (								Linknown	1		5	
Junday        2       26,223       112,208       Shark Bay       Nature Reserve 20004       X       Unknown       no       Imestone       oreside (an, offer sabirds)         ringrinet       4       26,4067       113,6169       Shark Bay       Nature Reserve 20004       X       Unknown       no       odpsy: piad commont, major colony; pied common	Пиау		-20.1000	113.4007	Shark Day	Nature Reserve A55020		UTIKITOWIT	10	limestone, sand		
Braine         (1)         26.3685         113.5706         Shark Bay         Nature Reserve 25004         X         Unknown         no           Double         4         26.407         113.5706         Shark Bay         Nature Reserve 25004         X         Unknown         no         wedge-tabled shearwater, minor colory, pied cormorant, major colory           Double         -1         26.4142         113.5707         Shark Bay         Nature Reserve 26004         X         Unknown         no         imestone, sand         suber guil           Milds         -1         -26.4442         113.5707         Nature Reserve 26004         X         Unknown         no         imestone, sand         silver guil           Milds         -1         -26.4442         113.5607         Shark Bay         Nature Reserve 26004         X         Unknown         no         imestone, sand         Egentia stoker, minor colory, minor seabild island           Gaudin         19         26.5124         113.6037         Shark Bay         Nature Reserve 26004         X         Unknown         no         imestone, sand         Egentia stoker, minor seabild island         islore guilt         satisfans Stand	Sunday	<1	-26.1283	113.2308	"Shark Bay"	Nature Reserve 26004	Х	Unknown	no	limestone		
Duble       1       -26.4142       11.3620       Shark Bay'       Nature Reserve 2604       X       Unknown       no       colony: col	Charlie									1		
bouble of 2-6.4142 113.6200 "Shark Bay" Nature Reserve 26004 X Unkrown no limestone silver gul minor seabird island Subce in the Conservation Nature Reserve 26004 X Unkrown no limestone, sard minor seabird island Subce in the Conservation Nature Reserve 26004 X Unkrown no limestone, sard minor seabird island Subce in the Conservation Nature Reserve 26004 X Unkrown no limestone, sard minor seabird island Subce in the Conservation Nature Reserve 26004 X Unkrown no limestone, sard minor seabird island Subce in the Conservation Nature Reserve 26004 X Unkrown no limestone, sard minor seabird island Subce in the Conservation Nature Reserve 26004 X Unkrown no limestone, sard Subce in the Conservation Nature Reserve 26004 X Unkrown no limestone, sard Subce in the Conservation Nature Reserve 26004 X Unkrown no limestone, sard Subce in the Conservation Nature Reserve 26004 X Unkrown no limestone, sard Subce in the Conservation Nature Reserve 26004 X Unkrown no limestone, sard Subce in the Conservation Nature Reserve 26004 X Unkrown no limestone, sard Subce in the Conservation Nature Reserve 26004 X Unkrown no limestone, sard Subce in the Conservation Nature Reserve 26004 X Unkrown no limestone, sard Subce in the Conservation Nature Reserve 26004 X Unkrown no limestone, sard Subce in the Conservation Nature Reserve 26004 X Unkrown no limestone, sard Subce in the Conservation Nature Reserve 26004 X Unkrown no limestone, sard Subce in the Conservation Nature Reserve 26004 X Unkrown no limestone, sard Subce in the Conservation Nature Reserve 26205 LUWM no limestone, sard Subce in the Conservation Nature Reserve 26205 LUWM no limestone, sard Subter Reserve 26205 LUWM no limestone, sard Subter Reserve 26225 LUWM no limestone, sard Reserve 26225 LUWM no limestone, sard Reserve 26225 LUWM no limestone, sard	Freycinet	4	-26.4067	113.6190	"Shark Bay"	Nature Reserve 26004	Х	Unknown	no	limestone, sand	wedge-tailed shearwater, minor	
Soluble          2         2.6.4.142         113.6200         "Shark Bay"         Nature Reserve 26004         X         Unknown         no         imeestone         silver gull           Vilid          2         2.6.4.42         113.6200         "Shark Bay"         Nature Reserve 26004         X         Unknown         no         limeestone         silver gull           Mids          2         2.6.4.42         113.6200         "Shark Bay"         Nature Reserve 26004         X         Unknown         no         limeestone         silver gull           Mids          2         2.6.5.42         113.6607         "Shark Bay"         Nature Reserve 26004         X         Unknown         no         limeestone, sand         figernia stakesi ashings           Stich Guano          2         2.6.5.50         113.6617         Shark Bay"         Nature Reserve 26004         X         Unknown         no         imasshiri dishard           Vibe Bay Elsiand         10         2.6.5.50         113.617         Shark Bay"         Nature Reserve 26004         X         Unknown         no         imasshiri dishard         house mouse         Notorm Reserve 26004         X         Unknown         no         imasshiri dishard											colony; pied cormorant, major	
While         of         26.442         13.7677         Nature Reserve 26004         X         Unknown         no         linrestone         silver gul         silver gu											3	
While        2.8.442       113.7617       Nature Reserve 28004       X       Unknown       no       limestone       silver guil         Wilds        2.8.5442       113.8050       Shark Bay'       Nature Reserve 28004       X       Unknown       no       limestone       silver guil	Double	<1	-26.4142	113.6200	"Shark Bay"	Nature Reserve 26004	х	Unknown	no		5	
While         -1         -26.442         113.7617         Nature Reserve 2004         X         Unknown         no         limestone         silver gull           Vidis         -26.4480         113.0600         "Shark Bay"         Nature Reserve 2004         X         Unknown         no         limestone, sand         minor seabrid Island           Jaudin         19         -26.4480         113.0600         "Shark Bay"         Nature Reserve 2004         X         Unknown         no         limestone, sand         minor seabrid Island           Subth Guano         1         -26.5481         113.0617         "Shark Bay"         Nature Reserve 2004         X         Unknown         no         limestone, sand         minor seabrid Island           Subth Guano         1         -26.5401         113.0617         "Shark Bay"         Nature Reserve 2004         X         Unknown         no         limestone, sand         minor seabrid Island         house mouse           Subtabilitio         13.0617         "Shark Bay"         Nature Reserve 2004         X         Unknown         no         limestone, sand         minor seabrid Island         house mouse           Subtabilitio         13.0617         "Shark Bay"         Nature Reserve 202401         U/M         no         limes												
Vilids	White	-1	26 4442	110 7617		Noturo Bosonio 26004	~	Linknown	20	limostono		
fary Anne       -1       -26.482       113.680 <sup>1</sup> Shark Bay <sup>1</sup> Nature Reserve 26004       X       Unknown       no       Imore Stackeli at Binde         Sudn       -26.532       113.691 <sup>1</sup> Shark Bay <sup>1</sup> Nature Reserve 26004       X       Unknown       no       Imore Stackeli at Binde       Epermisatokesi at Binde         Sudn Guano       -26.5323       113.691 <sup>1</sup> Shark Bay <sup>1</sup> Nature Reserve 26004       X       Unknown       no       Imore Stackesi at Binde       Epermisatokesi at Binde         Sudn Guano       -26.5323       113.691 <sup>1</sup> Shark Bay <sup>1</sup> Nature Reserve 26004       X       Unknown       no       Iimestone, sand       Sticknest rat (Introduced), minor       recreational usage, fire         Subation       1.25       -26.5303       113.691 <sup>1</sup> Shark Bay <sup>1</sup> Nature Reserve 26004       X       Unknown       no       Iimestone, sand       minor seabird Island       house mouse         Subation       42.98       -29.8042       114.8750       Nature Reserve 26204       LW       No       Iimestone, sand       subratina Sea-ion breeding Island       Boxhorn?, camping         Sibernen Islands (S)       2.4       -30.125       114.940       Nature Reserve 26225       LWM       no       Iimestone, sand       Australian Sea-ion breeding Island       Boxhorn?											5	
Jaudin       19       245412       113.6503       Shark Bay       Nature Reserve 20004       X       Unknown       no       limestone, sand       Egemia stokesii aethiops       more sabiri (siand         South Guano       26.5523       113.6917       "Shark Bay"       Nature Reserve 20004       X       Unknown       no       limestone, sand       minor seabiri (sind)       more sabiri (sind)         Salutation       125       26.5383       113.7672       "Shark Bay"       Nature Reserve 20004       X       Unknown       no       limestone, sand       Sinknest rat (Introducod), minor seabiri (sind)       more sabiri (sind)       minor seabiri (sind)       more sabiri (sind)       no       sautin       no       sautin       sautin       Nature Reserve 20004       X       Unknown       no       limestone, sand       Sinknest rat (Introducod), minor seabiri (sind)       no       sautin       no       sautin       sautin       Nature Reserve 20004       X       Unknown       no       minor seabiri (sind)       no       sautin       no       sautin       Nature Reserve 20004       X       Unknown       no       sautin       Nature Reserve 20004       X       Unknown       no       limestone, sand       Sinknown, no       sautin       Nature Reserve 20255       Unknown       no </td <td></td> <td></td> <td></td> <td></td> <td></td> <td></td> <td></td> <td></td> <td>-</td> <td></td> <td>5</td> <td></td>									-		5	
dorft Guano       -26.532       113.6917       Shark Bay       Nature Reserve 28004       X       Unknown       no       mior seabird island         South Guano       -26.546       113.6917       Shark Bay       Nature Reserve 28004       X       Unknown       no       Widge-tailed shearwater, minor seabird island       recreational usage, fire         Sautation       125       -26.538       113.6517       Shark Bay       Nature Reserve 28004       X       Unknown       no       Winor seabird island       house mouse         Wingedig Island S(1)       27       26.550       113.6517       Shark Bay       Nature Reserve 28004       X       Unknown       no       minor seabird island       house mouse         Wingedig Island S(1)       22.8042       114.8750       Nature Reserve 282611       LWM       no       minor seabird island       house mouse       Boxthom?, camping       Box									-			
South Guano       1       26.540       113.6917       Shark Bay       Nature Reserve 26004       X       Unknown       no       Wedge-tailed shearwater, minor colony         Salutation       125       26.538       113.7672       Shark Bay       Nature Reserve 26004       X       Unknown       no       limestone, sand       Sticknest rat (Introduced), minor seabird Island       house mouse         Three Bays       29       26.550       113.6517       Shark Bay       Nature Reserve 26004       X       Unknown       no       sabird Island       house mouse       Boxthom?, camping         Beagle Island       1.01       -29.8042       114.8750       Nature Reserve 26041       LWM       Nume       Australian Sea-lion breeding site       Boxthom?, camping         Sindenal Island       1.01       -29.8042       114.9750       Nature Reserve 26265       LWM       no       limestone, sand       Australian Sea-lion breeding site       Boxthom?										infootorio, curia		
Adduction       125       26.538       113.6517       "Shark Bay"       Nature Reserve 26004       X       Unknown       no       limestone, sand       Sticknest rat (Introduced), minor seabird island       house mouse         NW Beagle Islands (3 islanz 24.98       29.8042       114.8750       Nature Reserve 26411       LWM       no       minor seabird island       house mouse         WW Beagle Islands (3 islanz 24.98       29.8042       114.8750       Nature Reserve 26411       LWM       no       minor seabird island       house mouse         105       28.8042       114.8750       Nature Reserve 22656       LWM       no       limestone, sand       Australian Sea-lion breeding site       Boxthom?, camping         isherman Islands (N)       2.8       30.1225       114.9450       Nature Reserve 22256       LWM       no       limestone, sand       Australian Sea-lion breeding site       god beach, close to Jurien         isherman Islands (S)       2.4       30.1295       114.9833       Nature Reserve 22256       LWM       no       limestone, sand       god beach, close to Jurien         isouritan       -30.2023       114.9833       Nature Reserve A22251       LWM       no       limestone, sand       dimestone, sand       polulation of limestone       polubation, sand, stand is node, stand, stand is node, stan	South Guano											
Nature Reserve 26004       X       Unknown       no       minor seabird island       Mature Reserve 26014       X       Unknown       no       minor seabird island       Mature Reserve 26014       Nature Reserve 260251       Nature Reserve 20251												
Three Bays       22       -26.5500       113.6517       "Shark Bay"       Nature Reserve 26041       X       Unknown       no       minor seabling island       house mouse       Boxthom?, camping         WW Beagle Islands (3 Islam       24.48       7       -28.042       114.8750       Nature Reserve A26411       LVM       Australian Sea-ilon breeding isle       Boxthom?, camping       Boxthom?, camping         WW Beagle Island       1.01       -28.9042       114.9750       Nature Reserve A26411       LVM       Australian Sea-ilon breeding isle       Boxthom?, camping         Sinterman Islands (N)       2.4       -30.1295       114.9440       Nature Reserve A29256       LVM       no       Immestone, sand       Australian Sea-ilon breeding isle       Boxthom?         Sinterman Islands (S)       2.4       -30.1295       114.9440       Nature Reserve A29256       LVM       no       Immestone, sand       Australian Sea-ilon breeding isle       Boxthom?         Sinterman Islands (S)       2.4       -30.2023       114.9833       Nature Reserve A29251       LVM       no       Immestone, sand       Dibbler, Grey-bellied Dunnart       populations, sedge-tailed Sharwater (minor colony), white-faced storm-petriel       Southander Stands (S)       Southander Stands (S)       Nature Reserve A29251       LVM       Immestone, sand       Im	Salutation	125	-26.5383	113.7672	"Shark Bay"	Nature Reserve 26004	Х	Unknown	no	limestone, sand	Sticknest rat (Introduced), minor	recreational usage, fire
WW Beagle Islands (3 islam 24.98       24.98       29.8042       114.8750       Nature Reserve A26411       LWM       No       Australian Sea-lion breeding site       Boxthom?, camping         Beagle Islands (10       -29.8042       114.8750       Nature Reserve A26411       LWM       Australian Sea-lion breeding site       Boxthom?, camping         Siberman Islands (N)       2.8       30.1295       114.9450       Nature Reserve A2256       LWM       no       Imestone, sand       Australian Sea-lion breeding site       Boxthom?, camping         Siberman Islands (N)       2.8       30.1295       114.9440       Nature Reserve A2256       LWM       no       Imestone, sand       Australian Sea-lion breeding site       Boxthom?, camping         Siberman Islands (N)       2.4       30.1295       114.9440       Nature Reserve A2255       LWM       no       Lancelin I skink (introduced)       good beach, close to Jurien         Sandland Island       -30.2001       114.9833       Nature Reserve A29251       LWM       no       LWM       good beach, close to Jurien       good beach, close to Jurien         Soullanger       -30.3000       114.9833       Nature Reserve A29251       LWM       no       Dibler, Grey-bellied Dunnart       publicins, sedge-tailed       shearwater (minor colony), whiter facad storm-petrel       Dibler, wed						1						
E Beagle Island       6.87       -29.8042       114.8750       Nature Reserve A26411       LWM       Australian Sea-lion breeding site       Boxthorn?, camping         W Beagle Island       1.01       -29.8042       114.8750       Nature Reserve A29256       LWM       no       limestone, sand       Australian Sea-lion breeding site       Boxthorn?, camping         Sindhard Islands       -30.2125       114.9440       Nature Reserve A29256       LWM       no       limestone, sand       Australian Sea-lion breeding site       Boxthorn?, camping         Sandhard Island       -30.2123       114.9440       Nature Reserve A29256       LWM       no       limestone, sand       Australian Sea-lion breeding site       good beach, close to Jurien         Sandhard Island       -30.2103       114.9893       Nature Reserve A29251       LWM       no       LWM       no         Sprey       <1	Three Bays						Х	1 C C C C C C C C C C C C C C C C C C C				
SW Beagle Island       1.01       -29.8042       114.8750       Nature Reserve A29256       LWM       no       limestone, sand       Australian Sea-lion breeding site       Boxthom?         Sisherman Islands (N)       2.8       30.125       114.9440       Nature Reserve A29256       LWM       no       limestone, sand       Australian Sea-lion breeding site       Southom?       Southom?         Sandland Island       -30.2823       115.0083       Nature Reserve A29255       LWM       no       Lancelin I skink (introduced)       good beach, close to Jurien         Server A       -30.2823       115.0003       Nature Reserve A29251       LWM       no       Lancelin I skink (introduced)       good beach, close to Jurien         Server A       -30.3000       114.9833       Nature Reserve A29251       LWM       no       Dibbler, Grey-bellied Dunnat       good beaches, visitors from Jurien         Soullanger       -34       -30.3175       115.0044       Nature Reserve A29251       LWM       no       Dibbler, wedge-tailed       shearwater (minor colony), white-faced storm-petrel       faced storm-petrel       Minor colony)       Introduced population of Dibbler       Includes Reserve 44682 for 'Conservation, Navigation, Communication, Meteorology and Survey' of 0.19 ha, vested in the Conservation Commission         Vhitlock       1       -30.32528 <t< td=""><td></td><td></td><td></td><td></td><td></td><td></td><td></td><td></td><td>no</td><td></td><td></td><td></td></t<>									no			
isherman Islands (N)       2.8       -30.1295       114.9440       Nature Reserve A29256       LWM       no       limestone, sand       Australian Sea-lion breeding site         isherman Islands (S)       2.4       -30.1295       114.9440       Nature Reserve A29256       LWM       no       limestone, sand       Australian Sea-lion breeding site         avorite       -30.2023       115.0083       Nature Reserve A29251       LWM       no       LMM       no       good beach, close to Jurien         ierm       <1											Australian Sea-lion breeding site	
isherman Islands (S)       2.4       -30.1295       114.9440       Nature Reserve A29256       LWM       no       imestone, sand         iandland Island       -30.2103       114.9895       Nature Reserve A29255       LWM       no       good beach, close to Jurien         iavoirte       -30.2823       115.0083       Nature Reserve A29251       LWM       no       Lancelin I skink (introduced)       good beach, close to Jurien         isprey       <1	Ū.				I				<b>no</b>	limostono, cond	Australian Soa lion brooding site	DOXITOTT?
Sandland Island       -30.2103       114.9895       Nature Reserve A29255       LWM       no       good beach, close to Jurien         avorite       -30.2823       115.0083       Nature Reserve A29251       LWM       no       Lancelin I skink (introduced)       good beach, close to Jurien         Sprey       -1       -30.3000       114.9833       Nature Reserve A29251       LWM       no       good beach, close to Jurien         Soullanger       34       -30.3175       115.0044       Nature Reserve A29251       LWM       no       good beaches, visitors from Jurien       good beaches, visitors from Jurien         Vhitlock       -30.3207       114.9935       Nature Reserve A29251       LWM       to Whitlock Island at sand, small area       Dibbler, Grey-bellied Dunnart       good beaches, visitors from Jurien         Vhitlock       7       -30.3207       114.9935       Nature Reserve A29251       LWM       to Boulanger Island       Dibbler, wedge-tailed shearwater       motor colony), white-faced storm-petrel         Vhitlock       7       -30.3207       114.9935       Nature Reserve A44683       ?       no       Introduced population of Dibbler       Includes Reserve 44682 for 'Conservation, Navigation, Communication, Meteorology and Survey' of 0.19 ha, vester         Cervantes Islands (N)       4       -30.5318       15.0448 </td <td></td> <td>Australian Sea-lion Dreeding site</td> <td></td>											Australian Sea-lion Dreeding site	
index       -30.2823       115.0083       Nature Reserve A29251       LWM       no       Lancelin I skink (introduced)       good beach, close to Jurien         ierm       <1	( )	2.4								innestone, sand		
Tem       <1	Favorite										Lancelin I skink (introduced)	good beach, close to Jurien
Dsprey       <1	Tern	<1										<u> </u>
extreme low tide of limestone populations, sedge-tailed shearwater (minor colony), white- faced storm-petrel Dibler, wedge-tailed shearwater (minor colony), white- faced storm-petrel Dibler, wedge-tailed shearwater (minor colony) Escape 27 -30.333 114.9864 Nature Reserve A44683 ? no limestone, sand Introduced population of Dibler Includes Reserve 44682 for 'Conservation, Navigation, Communication, Meteorology and Survey' of 0.19 ha, vested in the Conservation Commission Cervantes Islands (S) 1 -30.5228 115.0457 Nature Reserve A29253 LWM no Cervantes Islands (S) 1 -30.5683 115.1445 Nature Reserve A29252 LWM no Vhittell 1 -30.6663 115.1093 Nature Reserve A29252 LWM no	Osprey					Nature Reserve A29251		LWM				
Whitlock       7       -30.3207       114.9935       Nature Reserve A29251       LWM       to Boulanger Island at extreme low tide at extreme	Boullanger	34	-30.3175	115.0044		Nature Reserve A29251		LWM	to Whitlock Island at	t sand, small area	Dibbler, Grey-bellied Dunnart	good beaches, visitors from Jurien
Whitlock       7       -30.3207       114.9935       Nature Reserve A29251       LWM       to Boulanger Island at extreme low tide at extreme									extreme low tide	of limestone	populations, sedge-tailed	
Whitock       7       -30.3207       114.9935       Nature Reserve A29251       LWM       to Boulanger Island at extreme low tide at extreme												
Escape 27 -30.333 114.9864 Nature Reserve A44683 at extreme low tide (minor colony) Lervantes Islands (N) 4 -30.5228 115.0457 Nature Reserve A29253 LWM no Lervantes Islands (S) 1 -30.5528 115.0457 Nature Reserve A29252 LWM no Servantes Islands (S) 1 -30.6668 115.1145 Nature Reserve A29252 LWM no Vhittell 1 -30.6633 115.1093 Nature Reserve A29252 LWM no												
Escape 27 -30.3333 114.9864 Nature Reserve A44683 ? no limestone, sand Introduced population of Dibbler Includes Reserve 44682 for 'Conservation, Navigation, Communication, Meteorology and Survey' of 0.19 ha, vested in the Conservation Commission Communication, Meteorology and Survey' of 0.19 ha, vested in the Conservation Commission Commission Communication, Meteorology and Survey' of 0.19 ha, vested in the Conservation Commission Commission Commission Communication, Meteorology and Survey' of 0.19 ha, vested in the Conservation Commission Commissi Commissi Commission Commission Commission Commiss	Whitlock	7	-30.3207	114.9935		Nature Reserve A29251		LWM				
Cervantes Islands (N) 4 -30.5228 115.0457 Nature Reserve A29253 LWM no Cervantes Islands (S) 1 -30.5312 115.0448 no Suller 1 -30.6568 115.1145 Nature Reserve A29252 LWM no Whittell 1 -30.6633 115.1093 Nature Reserve A29252 LWM no	<b>F</b>	07		444.0004		No		0		Recordence and		lastedas Bassas (1000 (s. 10
Vervantes Islands (N)     4     -30.5228     115.0457     Nature Reserve A29253     LWM     no       Cervantes Islands (S)     1     -30.5312     115.0448     no       Suller     1     -30.668     115.1145     Nature Reserve A29252     LWM     no       Vihitell     1     -30.663     115.1093     Nature Reserve A29252     LWM     no	Escape	27	-30.3333	114.9864		Nature Reserve A44683		2	no	limestone, sand	Introduced population of Dibbler	
Cervantes Islands (N)         4         -30.528         115.0457         Nature Reserve A29253         LWM         no           Cervantes Islands (S)         1         -30.5312         115.0448         no           Suller         1         -30.668         15.1145         Nature Reserve A29252         LWM         no           Vhittell         1         -30.6633         115.1043         Nature Reserve A29252         LWM         no												
Cervantes Islands (S)         1         -30.5312         115.0448         no           Buller         1         -30.6568         115.1145         Nature Reserve A29252         LWM         no         adjacent Grey townsite           Vhittell         1         -30.6633         115.1093         Nature Reserve A29252         LWM         no	Cervantes Islands (N)	л	-30 5228	115 0457		Nature Reserve A20253		LWM	no			
Buller         1         -30.6568         115.1145         Nature Reserve A29252         LWM         no         adjacent Grey townsite           Vhittell         1         -30.6633         115.1093         Nature Reserve A29252         LWM         no         adjacent Grey townsite						Hature Neserve A29233						
Vhittell         1         -30.6633         115.1093         Nature Reserve A29252         LWM         no	Buller					Nature Reserve A29252		LWM				adjacent Grev townsite
	Whittell											
	Green Islands (N)											
		_										

#### Status Performance Assessment - Biodiversity Conservation on Western Australian Islands Main report Appendix 1 is a list of the larger islands by region with summary ancillary data APPENDIX 1 - Midwest

ISLAND	AREA	Decimal	Decimal	ARCHIPELAGO/	LAND STATUS	Not Class A	HWM/LWM	JOINED?	Geomorphology	Biodiversity Conservation	Management Issues
	(ha)	Lat	Long	GROUP						Values	
Green Islands (S)	4	-30.6815	115.1060	1				no			
Wedge	4	-30.8283	115.1883		Nature Reserve A29254		LWM	yes, to mainland by		wedge-tailed sheaterwater	four-wheel drive access
								tombolo		(extinct?)	
Lancelin	8	-31.0067	115.3167	,	Nature Reserve A24979		LWM	no	limestone, sand	Lancelin Island Skink, Common	visitation, sheltered beach, significant seabird colonies,
										noddy, other seabirds	Lancelin Island skink, Friends of Lancelin Island, contact
											Nic Dunlop
Edwards	1	-31.0283	115.3233		Nature Reserve A24979		LWM	no			

ISLAND	AREA (ha)	Decimal Lat	Decimal ARCHIPELAGO/GROUP	LAND STATUS	not Class A	LWM/HWM	JOINED?	Geomorphology	Biodiversity Conservation Values	Management Issues
Pelican		-14.76833	128.775	Nature Reserve 29541	Х	Unknown	no	cay	Australian Pelican breeding site	no monitoring? Caltropis.
Lesueur	58	-13.8186	127.2708	Nature Reserve A44678			no	Coral cay, well vegetated	flatback turtle rookery, seabird breeding	Includes Reserve 44677 (0.11 ha) vested in CCWA, for 'Conservation, Navigation, Communication, Meteorology and Survey'
Low Rocks	4	-14.06167	125.8690	Nature Reserve A33832		HWM	no	sandstone rocks and sand	seabird breeding, some seabirds moved to Sterna Island some years ago	exotic rodent may be present, needs checking
Browse	14	-14.1089	123.5497	Nature Reserve 22697	х	LWM	no	Limestone and sand cay	major green turtle rookery	Includes Reserve 41775 (0.24 ha), vested in CCWA, for 'Conservation, Navigation, Communication, Meteorology and Survey'. Oil and gas industry use, Indonesian fishers visit island, house mouse, buffel grass, historic wrecks in adjacent waters
Sandy (Scott Reef)	11,658			Nature Reserve 42749	??	??	no	Sand cay	major turtle rookery	Oil and gas industry use, Indonesian fishers visit under MOU
Adele	217	-15.5225	123.1561	Nature Reserve A44675			no	Sand cay	major seabird nesting site, migratory waders in large numbers during migration	Includes Reserves 44673 (0.1107 ha) and 44674 (0.1740 ha) vested in CCWA, for 'Conservation, Navigation, Communication, Meteorology and Survey', <i>Rattus exulans</i> population requires eradication, Indonesian fishers visit island
Swan	29	-16.3517	123.0453 Buccaneer Archipelago	Nature Reserve A34257		HWM	yes, at low tide	sandstone, sand	formerly a seabird nesting site	proximity to One Arm Point, cats?
West	82	-16.8531	122.1094 Lacepede Islands	Nature Reserve 7279	х	LWM	no	Cay	black rats eradicated; seabirds (incl threatened species), turtles	tourism use, silver gulls increasing
Middle	60	-16.8569	122.1386 Lacepede Islands	Nature Reserve 7279	х	LWM	no	Сау	black rats eradicated; seabirds (incl threatened species), major turtle rookeries	tourism use, silver gulls increasing
Sandy	6	-16.88167	122.1687 Lacepede Islands	Nature Reserve 7279	х	LWM	no	Сау	black rats eradicated; seabirds (incl threatened species), major turtle rookeries	tourism use, silver gulls increasing
East	1	-16.90267	122.1967 Lacepede Islands	Nature Reserve 7279	х	LWM	no	Cay	black rats eradicated; seabirds (incl threatened species), turtles	lighthouse, tenure?
Bedwell		-17.26806	119.3589 Rowley Shoals	Nature Reserve A42017		Unknown	no	Cay	seabirds (red-tailed tropicbird)	tourism use
Cunningham		-17.51583	118.9533 Rowley Shoals	Nature Reserve A42017		Unknown	no	Cay		tourism use
Tanner Islet		-16.095	123.5283 Buccaneer Archipelago	44669, 44670		LWM?	no	Sandstone?	?	proximtiy to iron ore mine
Caffarelli	233	-16.04167	123.2917 Buccaneer Archipelago	28968		LWM?	no	Sandstone?	Dasyurus hallucatus	

Area of Lacepede Islands in TENIS = 180.2 ha

ISLAND	AREA D	Decimal Lat	Decimal ARCHIPELAGO/GROUP	LAND STATUS	Not Class A	A HWM/LWM	JOINED?	Geomorphology	Biodiversity Conservation Values	Management Issues
Bedout			119.0972	Nature Reserve A33811		LWM	no		major seabird breeding island	lighthouse
North Turtle			118.8972 Turtle Islands	Nature Reserve A34578	X	Unknown	no			
Cohen			116.8056 Dampier Archipelago	Nature Reserve 36913	X	LWM	no			
Keast unnamed (Collier Rocks)			116.8317 Dampier Archipelago	Nature Reserve 36913 Nature Reserve 36913	X X	LWM	no			
unnamed (Collier Rocks)			116.8597 Dampier Archipelago		x	LWM	no			
unnamed (collier Rocks) unnamed (north of Gidley Island)			116.8522 Dampier Archipelago 116.8181 Dampier Archipelago	Nature Reserve 36913 Nature Reserve 36913	X	LWM	no no			
unnamed (north of Gidley Island)			116.8222 Dampier Archipelago	Nature Reserve 36913	x	LWM	no			
Hauy			116.9686 Dampier Archipelago	Nature Reserve 36913	x	LWM	no			
Delambre			117.0783 Dampier Archipelago	Nature Reserve 36914	x	LWM	no			
Gidley			116.8211 Dampier Archipelago	Nature Reserve 36913	X	LWM	no			
Wilcox			116.8397 Dampier Archipelago	Nature Reserve 36913	x	LWM	no			
Lady Nora			116.6283 Dampier Archipelago	Nature Reserve 36913	x	LWM	no			
Elphick Nob			116.6225 Dampier Archipelago	Nature Reserve 36913	x	LWM	no			
Kendrew			116.5381 Dampier Archipelago	Nature Reserve 36913	X	LWM	no	7		
Rosemary			116.5936 Dampier Archipelago	Nature Reserve A36915	X	LWM	no			
Angel			116.8064 Dampier Archipelago	Nature Reserve 36913	Х	LWM	no			
Dolphin			116.8494 Dampier Archipelago	Nature Reserve B34944	x	LWM	no. but narrow. shallow			
Bolphini	0200	20.0000	r toto to r Bampior r tompolago		~		channel at low tide			
Malus Islands	325 -	20 5178	116.6750 Dampier Archipelago	Nature Reserves 36910,	х	LWM	two major islands			Lease 1905/100 granted to Woodside Offshore
	020	20.0110	110.0700 Dampier Arempelago	Conservation and Recreation &	~	Livin	separated only at high			Petroleum Pty Ltd over portion of Malus Island.
				Nature Reserve 36913			spring tides			r en ele ann r y Ele ever pernen el mane lelana.
Goodwyn	65 -	20 5356	116.5389 Dampier Archipelago	Nature Reserve 36913	x	LWM	no			
unnamed (northeast of West Lewis			116.6800 Dampier Archipelago	Reserve 36909 (conservation &	x	LWM	no			
Island)	02	20.0110	release Bampior richipologo	recreation)	~					
West Lewis	2082 -	-20.5900	116.6269 Dampier Archipelago	Reserve 36909, Conservation and Recreation	х	LWM	to East Lewis at low tide			
Enderby	2400	20 0000	110 F104 Demains Archivelans	Nature Reserve A36915		LWM				
East Lewis			116.5194 Dampier Archipelago 116.6592 Dampier Archipelago	Reserve 36907, Conservation and	Х	LWM	no to West Lewis at low tide			
				Recreation						
Eaglehawk			116.4444 Dampier Archipelago	Nature Reserve 36913	Х	LWM	no			
North West			115.5258 Montebello Islands	Conservation Park A42196		HWM	no	limestone, sand	threatened mammal	
Primrose			115.5161 Montebello Islands	Conservation Park A42196		HWM	no	limestone, sand		
Bluebell			115.5206 Montebello Islands	Conservation Park A42196		HWM	no	limestone, sand		
Trimouille			115.5639 Montebello Islands	Conservation Park A42196		HWM	no	limestone, sand	threatened mammal	
Alpha			115.5225 Montebello Islands	Conservation Park A42196		HWM	no	limestone, sand	possible introduction of threatened mammal (central rock-rat)	
Crocus			115.5253 Montebello Islands	Conservation Park A42196		HWM	no	limestone, sand		
Campbell	47 -	20.4281	115.5447 Montebello Islands	Conservation Park A42196		HWM	to Delta Island at low tide	limestone, sand		
Delta			115.5019 Montebello Islands	Conservation Park A42196		HWM	no	limestone, sand		
Brooke	38 -	20.4425	115.5481 Montebello Islands	Conservation Park A42196		HWM	to Campbell Island at low tide	limestone, sand		
Renewal	58 -	20.4672	115.5489 Montebello Islands	Conservation Park A42196		HWM	to Hermite at low tide	limestone, sand		
Hermite	1022 -	20.5011	115.5225 Montebello Islands	Conservation Park A42196		HWM	to Renewal Island at low	limestone, sand	reintroduction of extinct mammals and	
							tide		birds planned	
Ah Chong	22 -	20.5239	115.5433 Montebello Islands	Conservation Park A42196		HWM	no	limestone, sand		
Bridled	27 -	20.6386	115.5578 Lowendal Islands	Nature Reserve 33902	Х	HWM	no			
Varanus	83 -	20.6497	115.5758 Lowendal Islands	Nature Reserve 33902; part leased to Apache Energy	х	HWM	no			
Abutilon	27 -	20.6669	115.5806 Lowendal Islands	Nature Reserve 33902	х	нум	no			
Parakeelva	10		115.522 Lowendal Islands	Nature Reserve 33902	x	HWM	no	limestone, sand		
Barrow			115.4000 "Barrow"	Nature Reserve A11648; Petroleum		LWM	no		threatened animals, unique taxa. unique	Oil industry, LNG plant, guarantine, weeds
				lease under Petroleum Act					veg types, green and flatback turtle rookeries	
Double Islands (north)	13 -	20.7375	115.4950 "Barrow"	Nature Reserve 38728; Petroleum lease under Petroleum Act	х	Unknown	no			
Double Islands (south)	20 -	20.7461	115.4917 "Barrow"	Nature Reserve 38728; Petroleum	Х	Unknown	no	7		
Middle	350 -	20.9075	115.3283 "Barrow"	lease under Petroleum Act Nature Reserve 38728; Petroleum	Х	Unknown	no		threatened mammal, green turtle rookery	quarantine, weeds
				lease under Petroleum Act				7	,	•
Boodie	170 -	20.9617	115.3275 "Barrow"	Nature Reserve 38728; Petroleum lease under Petroleum Act	х	Unknown	no		threatened mammal, green turtle rookery	oii industry use, quarantine, weeds

ISLAND	AREA (ha)	Decima Lat	I Decimal ARCHIPELAGO/GROUP	LAND STATUS	Not Class A	HWM/LWM	JOINED?	Geomorphology	Biodiversity Conservation Values	Management Issues
Pasco	<1	-20.9	6 115.34 "Barrow"	Nature Reserve 38728; Petroleum			no	limestone		·
				lease under Petroleum Act	х	Unknown				
North East Regnard			2 116.3094 Regnard Islands	Nature Reserve B33831	Х	LWM	no			
South West Regnard			3 116.2439 Regnard Islands	Nature Reserve B33831	Х	LWM	no		Rattus tunneyi	
Steamboat			1 116.0672	Nature Reserve B33831	х	LWM	no			camping
Preston			7 116.1942	Nature Reserve B33831	Х	LWM	?			Cape Preston development
Fortescue			9 116.0361	Nature Reserve B33831	Х	LWM	no		Rattus tunneyi	
Potter			1 116.1519	Nature Reserve B33831	Х	LWM	no			camping
Sholl	300	-20.944	7 115.8903	Nature Reserve B33831	Х	LWM	no		Pseudomys nanus	camping
Carey			0 116.1761	Nature Reserve B33831	Х	LWM	?			
Mardie	14	4 -20.963	3 115.9850	Nature Reserve B33831	Х	LWM	no			camping
Round			1 115.8622 Passage Islands	Nature Reserve B33831	Х	LWM	no			
Long			1 115.8514 Passage Islands	Nature Reserve B33831	Х	LWM	no		native rodent, unknown species, present	
Middle Passage			3 115.8417 Passage Islands	Nature Reserve B33831	Х	LWM	no			
Angle			9 115.8267 Passage Islands	Nature Reserve B33831	Х	LWM	no			
South Passage			7 115.7300 Passage Islands	Nature Reserve B33831	Х	LWM	no			
North Sandy	20	) -21.103	3 115.6533 Passage Islands	Nature Reserve A44668		LWM	no			Includes Reserve 44667( 0.14 ha) vested in CCWA, for 'Conservation, Navigation, Communication, Meteorology and Survey'
Desses		- 04 405	0 445 7007 Desses Jalanda	Nature Reserve B33831	V	LWM				Meteorology and Survey
Passage Solitary			0 115.7867 Passage Islands 3 115.8350 Passage Islands	Nature Reserve B33831	X X	LWM	no no			
					x	LWM				
Pup			0 115.6600 Passage Islands	Nature Reserve B33831	x		no			
Great Sandy			0 115.6394 Passage Islands	Nature Reserve B33831	X	LWM	no			
Cowle			0 115.7800	Nature Reserve B33831	~		no			
Mary Anne			7 115.4633	44 something?	X	1.140.4				
East			0 115.5983 Mary Anne Group	Nature Reserve B33831	X	LWM	no			
Middle Mary Anne			3 115.5733 Mary Anne Group	Nature Reserve B33831			no			
Large			3 115.5017 Mary Anne Group	Nature Reserve B33831	X X	LWM	no ?			
Thringa			7 115.6617	Nature Reserve B33831		2				
West			0 115.4500 Mary Anne Group	Nature Reserve ?number	?		no			
Airlie	41	-21.322	8 115.1669	Nature Reserve 40323	х	Unknown	no		Airlie Island skink, Wedge-tailed shearwater, major colony	oil base
Weld	23	3 -21.386	4 115.5428	Nature Reserve 42752	Х		no		Rattus tunneyi	
Little Rocky	5	5 -21.433	3 115.4150	Nature Reserve A34560		Unknown			Australian pelican colony	
Thevenard	624	4 -21.456	9 114.9986	Nature Reserve 33174; part of island	i X	LWM	no		Short-tailed mouse, turtles, spinifexbird	Area of reserve = 573 ha. Fishing resort has no
				is a special lease, part of island is a					population, seabirds	environmentla conditions, esp relating to biosecurity
				Land Act Lease for fishing resort						
Serrurier	351	-21.606	1 114.6808	Nature Reserve 33834	х	HWM	no		introduced short-tailed mouse population	
North Muiron	465	5 -21.637	2 114.3753 Muiron Islands	Nature Reserve 31775	х	Unknown	no		loggerhead turtle rookery, shearwaters	
South Muiron	450	-21.682	5 114.3253 Muiron Islands	Nature Reserve 31775	х	Unknown	no		loggerhead turtle rookery, shearwaters	
Bessieres	55	5 -21.658	1 114.7628	Nature Reserve A44666			no			
Locker	30	) -21.715	3 114.7672	Nature Reserve A29011		Unknown	no			
Observation	12	2 -21.740	0 114.5417	special lease			-			
Eva	15	5 -21.921	7 114.4317 Rivoli Islands				no			
Y			5 114.4200 Rivoli Islands	Nature Reserve 42762			no			
Tent	2015	-21.997	5 114.5161 "Exmouth Gulf"	Nature Reserve 42758	Х		to mainland at low tide			
Burnside	58	3 -22.104	7 114.5103 "Exmouth Gulf"	Nature Reserve 42760	X		to mainland at low tide			
Simpson	57	-22.127	8 114.4861 "Exmouth Gulf"	Nature Reserve 42760	X		no, but very narrow		euros	
							channel			
Whalebone	<1	-22,195	0 114.3800 "Exmouth Gulf"	Nature Reserve 42756	x					
Whitmore			7 114.2000 "Exmouth Gulf"	Nature Reserve 42755	x		no			
Roberts			1 114.1853 "Exmouth Gulf"	Nature Reserve 42755	x		no		Rattus tunneyi	recreation
Doole			9 114.1636 "Exmouth Gulf"	Nature Reserve 42755	x		no		seabirds	recreation
unnamed (northwest of Doole Island)			7 114.1422 "Exmouth Gulf"	Nature Reserve 42755	x		no			
Frazer			7 113.628 Ningaloo Marine Park	Nature Reserve 42242	x	нум	no			
		, 22.040		100010 12212						

1	Strahan, R.(ed) 1983. The Australian Museum Complete Book of Australian Mammals. Angus & Robertson, Sydney
2	Burbidge, A.A. and George, A.S. 1978. The flora and fauna of Dirk Hartog Island, Western Australia. Journal of the Royal Society of Western Australia 60, 71-90 Western Australian Museum mammal collection
3	Western Australian Nuseeum Inaminat Concession Green, R.H. 1974. Mammals, pp 367-396 in Biogeography & Ecology in Tasmania W.D. Williams, ed. Junk, The Hague
5	Kitchere, D.J., Jones, B. & Caputi, N. 1987. Revision of the genus Eptesicus. Rec. W. Aust. Mus. 13, 427-500
6	Kitchener, D.J., Jones, B. & Caputi, N. 1986. Revision of Australo-Papuan Pipistrellus and Falsistrellus (Microchiroptera: Vespertilionidae) Rec. W. Aust. Mus. 12, 435-495
7	Hope, J.H. 1973. Mamals of the Bass Strait Islands. Proc. R. Soc. Vict. 85, 163-195
8	Harney, W.E. & Elton, A.P. 1942-3. Oceania 13, 228-234
9	Butler, W.H. 1975. Additions to the fauna of Barrow Island, W.A. W. Aust. Nat. 13, 78-80
10	Barry, D.H. & Campbell, P.R. 1977. Occ. Pap. Anthropol. Univ. Qld. No.8, 147-178
11	Inns, R.W. et al. 1979. Mammals, in Natural History of Kangaroo Island (M.J. Tyler, C.R. Twidale & J.K. Ling, eds). Royal Society of South Australia, Adelaide
12	Johnson, D.H. 1964. Mammals of the Arnhem Land expedition. In Records of the American-Australian Expedition to Arnhem Land (R.L. Specht, ed). Melb. Univ. Press
13	Keith, K. 1968. Mimag 19,19-21
14	Main, A.R. 1961, J. R. Soc. W. Aust. 44, 84-89
15	Martin, J.H.D. 1975. Proc. R. Soc. Qld. 86, 73-76
16 17	Burbidge, A.A. and McKenzie, N.L. (eds) (1978). The islands of the north-west Kimberley, Western Australia. Wildlife Research Bulletin Western Australia No. 7. Department Norman, F.I. 1971. Proc. R. Soc. Vict. 84, 7-18
17	Norman, F.J. 1971. Froc. R. SOC. Vict. 64, 7-16
19	Failed, S.A. 1973, Net. 3, Addat, Mida, 10, 1707 Robinson, A.C. & Smyth, M.E.B. 1976, Trans, R. Soc, S. Aust, 100, 171-176
20	Taylor, J.M. & Horner, B.E. 1973. Bull. Am. Mus. Nat. Hist. 150, 1-130
21	Watts, C.H.S & Aslin, H.J. 1981. The rodents of Australia. Angus & Robertson, Sydney
22	Whinray, J.S. 1971. Vict. Nat. 88, 279-286
23	Wood Jones, F. 1923-5. The Mammals of South Australia. Parts I to III, Government Printer, Adelaide
24	Kitchener, D.J. et al. 1984. Rec. W. Aust. Mus. 11, 201-248
25	Butler, W.H. 1970. A summary of the vertebrate fauna of Barrow Island, W.A W. Aust. Nat. 11, 149-160
26	Burbidge, A.A. 1971. The fauna and flora of the Monte Bello Islands. Dept. Fish. Fauna W. Aust. Rept. No.9
27	Ride, W.D.L. & Tyndale-Biscoe, C.H. 1962. Mammals. In Fauna Bull. Fisheries Dept. W. Aust. No. 2, 54-97
28	Burbidge, A.A. & Prince, R.I.T. 1972. The flora, fauna and planned usage of the Dampier Archipelago. Dept. Fish. Fauna W. Aust. Rept. No. 11
29	Van Dyck, S. et al. Proc. R. Soc. Qld 90, 84
30	Magnusson, W.E. et al. 1976. Aust. Wild. Res. 3, 153-157 Robinson, A.C. 1975. Aust. Mammal. 1, 319-327
31 32	Robinson, A.C. 1975. Aust. Mariminal. 1, 519-527 Ride, W.D.L. 1970. A Guide to the Native Mammals of Australia. Oxford University Press, Melbourne
33	Rode, W.D.L. 1970. A Glide to the Native Mainmans of Adstalla. Oxford University Press, Melodine Goodsell, J.T., Tingay, A. & Tingay, S.R. 1976. A resources survey of Woody Island, Archipelago of the Recherche. Dept. Fish. Wildl. W. Aust. Rept. No. 21
34	Burbidge A. & Fuller, P. J. 1982. Field Note Book 48, CALM Wildlife Research Centre, Woodvale
35	Fuller, P.J. & Burbidge, A.A. 1987. Discovery of the Dibbler Parantechinus apicalis on islands at Jurien Bay. W. Aust. Nat. 16, 177-181
36	Kinnear, J.E. et al. 1984. SWANS 14, 3-8
37	Ride, W.D.L. et al. 1964. W. Aust. Mus. Special. Pub. No. 2
38	Young, C. 1981. SWANS 11(1), 13-16
39	Serventy, V.N. 1953. Mammals. Rept. Aust. Geog. Soc. 4, 40-47
40	Robinson, A.C. 1976. W. Aust. Nat. 13, 149-155
41	Buccaneer Archipelago Survey 1982, W. Aust. Dept. Fisheries & Wildlife, unpublished
42 43	Storr, G.M. 1960. J. R. Soc. W. Aust. 43, 59-62. Fuller, P.J. Field Note Book 48a, July 1982, CALM Wildlife Research Centre, Woodvale
43 44	Patiet, F.J. Field Note Book Foa, July 1952, CALLY Wildlife Research Centre, Woodwale Robinson, A.C. 1980. Trans, R. Soc. S. Aust. 104, 93-99
44	Robinson, A.C. 1900. Traits, K. 300. 3. roust, 104, 50-99 Robinson, Tony (Carty, Peter, Mooney, Trish and Ruddock, Penny. 1996. South Australia's offshore islands. Australian Heritage Commission, Canberra
46	Delroy, Le tal 1986 Aust Wild Res. 13, 387-396
47	Kitchener, D.J. & Sanson, G. 1978. Petrogale burbidgei (Marsupialia, Macropodidae), a new rock wallaby from Kimberley, Western Australia. Rec. West. Aust. Aust. 6, 269-2
48	Storr,G.M. 1965. J. R. Soc. W. Aust. 48, 1-14
49	Burbidge, A.A. & Fuller, P.J. (unpublished). Mammals of the islands between Dongara and Lancelin, Western Australia
50	Abbott, I. 1979. Past and present distribution and status of sea lions and fur sseals in Western Australia. Rec. W. Aust. Mus. 7, 375-390
51	Abbott, I. 1981. W. Aust. Herb. Res. Notes No. 5, 5-18
52	McKenzie, N.L. 1982. P.J. Fuller & A.A. Burbidge Field Note Book 48, CALM Wildlife Research Centre, Woodvale
53	Seebeck, J.H. 1971. Unpublished list, French Island Wildlife Reserve. Arthur Rylah Institute for Environmental Research, Dept Conservation & Environment, Vic
54 55	Seebeck, J. H. 1981. Aust. Wildl. Res. 8, 285-306 Wainer, J.H. 1976. Aust. Zool. 19, 1-7
55 56	Vrailei, J.H. 1976. Aust. 2001. 19, 1-7 White, G. 1980. Islands of South-west Tasmania. Priv. Publ., Sydney
56 57	Willedge, D. 1970. Tisainus of Southwest rashinalia. Priv. Polit, Sydley Milledge, D. 1972. (Tasmanian National Parks and Wildlife Service) pers. comm. to I. Abbott.
58	Mileoge, D. 1972. An Introduction to Australian deer. Forests Comm, Victorian, Melbourne
59	Director, Tasmanian National Parks and Wildlife Service. 1979. In litt. to I. Abbott
60	Lucas, A. 1968. Cruising the coral coast. Horwitz, Sydney
61	Morris, K.D. 1989. Feral animal control on W.A. islands. In: Aust. & N.Z. islands: nat. cons. values and mgmt (A. Burbidge, ed). CALM Occ. Pap. 2/89, pp 105-111
62	Tindale, N.B. 1974. Aboriginal tribes of Australia. University of California Press, Berkeley
63	King, P.P. 1827. Narrative of a survey of the intertropical and western coasts of Australia vol 1. John Murray, London
64	Peron, F. 1807. Voyage de decouvertes aux Terres Australes, vol 1. Paris, Imprimerie imperiale
65	MacGillvray, J. 1852. Narrative of the voyage of HMS Rattlesnake, Vol 1. Boone, London
66	Abbott, I. personal observations (various dates)
67	Ellis, A.F. 1936. Adventuring in coral seas. Angus & Robertson
68	Ramsay, E.P. 1878. Proc. Linn. Soc. NSW 1, 359-361

<ul> <li>Warham, J. 1962. Emu 62, 99-111</li> <li>Abbott, I. &amp; Black, R. 1978. J. R. Soc. W. Aust. 60, 115-128</li> <li>Burbidge, A.A. pers. obs.</li> <li>Atlas of Victorian Wildlife, Wildlife Management Branch, Department of Conservation and Environment, Victoria, printout October/November 1989</li> <li>Archer, M. 1976. Mem. Old, Mus. 17, 341-365</li> <li>Abbott, I. &amp; Watson, J.R. 1978. J. R. Soc. W. Aust. 60, 65-70</li> <li>Bonbidge, E.J. 1933. The confessions of a beachcomer Angus &amp; Robertson, Sydney</li> <li>Banfield, E.J. 1933. The confessions of a beachcomer Angus &amp; Robertson, Sydney</li> <li>Manager, Great Palm Island Aboriginal Settlement, Old Dept. Aboriginal &amp; Islander Advancement, pers.comm. to I. Abbott, 1979</li> <li>Coppinger, R.W. 1883. Cruise of the 'Alert' W. Swan Sonnenschlein &amp; Co, London</li> <li>Stokes, J.L. 1846. Discoveries in Australia. Vol. 1, 293. T. &amp; W. Boone, London</li> <li>Woodall, P.F. 1989. Aust. Mammal. 12, 31-32.</li> <li>Tindale, N.B. 1962. Kee. S. Aust. Mus. 14, 259-296</li> <li>Clarke, W.H.J. 1976. J. Agric. W. Aust. (4)17, 102-106</li> <li>Smith, K.R. 1979. The great challenge: the saga of Yampi. Priv. Publ., Perth</li> <li>Huxley, J. (ed) 1935. T.H. Huxley's diary of the voyage of HMS Rattlesnake. Chatto &amp; Windus, London</li> <li>Huxley, J. (ed) 1935. T.H. Huxley's diary of the voyage of HMS Rattlesnake. Chatto &amp; Windus, London</li> <li>Gilliam, M.E. 1967. Inc. R. Soc. Vict. 74, 21-35.</li> <li>Norman, F.I. et al. 1980. Proc. R. Soc. Vict. 91, 135-154.</li> <li>South Australian Fisheries &amp; Fauna File: History of Thistle Island</li> <li>Norman, F.I. 1970. Aust. J. 200. 18, 215-224</li> <li>Rintoul, J. 1964. Esperance: yesterday and today. Service Printing Co, Perth</li> <li>Longman, H. 1924. Old. Nat. 4, 93-95.</li> <li>Vanderwal, R.L. 1973. The Tores Strait: Protohistory and beyond. Australian National University Occas. Pap. Anthropology No 2, 157-194</li> <li>Norman, F.I. 1970. J. App. Ecol. 8, 203.</li> </ul>		
<ul> <li>Mohon, I. &amp; Black, R. 1978. J. R. Soc. W. Aust, 60, 115-128</li> <li>Burbóge, A. J. Parr, obs.</li> <li>Allas d' Victorian Wildle Managament Branch. Department of Conservation and Environment, Victoria, printout Octoben/November 1980</li> <li>Allas d' Victorian Wildle Managament Branch. Department of Conservation and Environment, Victoria, printout Octoben/November 1980</li> <li>Pathoni, I. A. Wilson, J. K. 1978. Nov. Wast, 800 Nov. 2000 November 1980</li> <li>Bandrell, E. J. 1993. The cortestastion of a beachcomer. Angue &amp; Roberton. Sydney</li> <li>Manager, Great Path Islind Aborighal Settlement, Od Degt, Aborighal &amp; Blander Advancement, pers.comm. to I. Abbott, 1979</li> <li>Orgapinger, R. W. 1983. Cause of an Akart &amp; Stora Someomethen &amp; Ack Advancement, pers.comm. to I. Abbott, 1979</li> <li>Monager, Great Path Islind Aborighal Settlement, Di Degt, Aborighal &amp; Blander Advancement, pers.comm. to I. Abbott, 1979</li> <li>Mondal, P.F. 1998. Aust, Marman, 12, 312. A.W. Boone, London</li> <li>Woodal, P.F. 1998. Aust, Marman, 12, 313. T. A.W. Boone, London</li> <li>Mondal, P.F. 1998. Aust, Marman, 12, 313. A.W. Boone, London</li> <li>Steink, W.H. 1978. The great calculation the sing of Yampi. Prof. Publ. Path</li> <li>Hunduy, J. Legi Less, S. Aust, 40, 1120-101</li> <li>Hunduy, J. Legi Less, S. Aust, 40, 1120-112</li> <li>Billman, M.E. 1981. Prof. R. Soc. Vict. 91, 315-154.</li> <li>South Australian Fabrines &amp; Faurura Fabr. Hotory of Thatle Island</li> <li>Horman, F.I. 1970. Aust. J. 2001. T. 27:524.</li> <li>Norman, F.I. 1970. J. 2001. T. 62:625. Soc. Vict. 91, 31:514.</li> <li>Nor</li></ul>	69	Abbott, I. 1980. Oecologia 44, 347-354
<ul> <li>Burlogi, A.A. pers. obs.</li> <li>Attas of Victoria Midlife Watagement Branch. Department of Conservation and Environment, Victoria, printout October/November 1989</li> <li>Arbori, I. Warta, M. (1973). All Soc. W. Aust 60, 65-70</li> <li>Barbield, E.J. 1193. The confessions of a beexhcomer. Argua &amp; Robertion, Sydney</li> <li>Manager, Tomar Pann Island Abourgina Sestement, Oli Deep, Aborigina B. Katheren, All Soc. W. Aust 60, 65-70</li> <li>Borghager, R.W. 1883. Culsie of the Alert</li></ul>		
<ol> <li>Alte of Victorian Wildle Managament Branch, Department of Conservation and Environment, Victoria, printout October/November 1989</li> <li>Arber, M. 1976, Mano, G.M. Ku, X. 1978, J. R. Son, W. Aust, 60, 65-70</li> <li>Marton, I. J. Watson, J. P. 1978, J. R. Son, W. Aust, 60, 65-70</li> <li>Bernind, E.J. 1937, The Conservation of a beachcomes, Negro &amp; Roberton, Sydney</li> <li>Manager, Graet Pann Island Aborigani Settiment, Gir Dept, Aborginal &amp; Islander Advancement, pers.comm. to I. Abbott, 1979</li> <li>Goppinger, N. 1983, Cuise of the Parker, W. Sano Sonomeschien &amp; Ack Advancement, pers.comm. to I. Abbott, 1979</li> <li>Goppinger, M. 1989, Aust, Garma T. 21, 3-22.</li> <li>Statek, W.H. J. 1976, J. Apper, W. Aust, (4), 7.102-106</li> <li>Statek, W.H. J. 1976, J. Apper, W. Aust, (4), 702-106</li> <li>Statek, W.H. J. 1976, J. Apper, W. Aust, (4), 702-106</li> <li>Statek, W.H. J. 1976, J. Apper, W. Aust, (4), 7102-106</li> <li>Tunk, J. 1987, The oper ad charging the saga of Yampi. Phr. PhJL, Perh</li> <li>Tunk, J. 1978, The oper ad charging the saga of Yampi. Phr. PhJL, Perh</li> <li>Tunk, J. 1987, Aust, Bern, Vacan, Parker, W. Sano, M. 1973, 102-106</li> <li>Norma, P. L. et al. 1989, Dec. R. Son, Vict 91, 315-144.</li> <li>Sond Avatralian Fluctures &amp; Faura File. History of Thatle Island</li> <li>Perman, P. L. 1970, Aust, 2004, T. 21, 52-24</li> <li>Romon, J. L. 1973, Dat. Torico Statil: Provinsional delytor, Darker Mathematical University Occas. Pap. Anthropology No.2, 157-194</li> <li>Norman, F. L. 1970, Juli 2004, Torico Statil: Provinsional delytor. Australian National University Occas. Pap. Anthropology No.2, 157-194</li> <li>Norman, F. L. 1973, Dat. Torico Statil: Provinsional delytor. Australian National University Occas. Pap. Anthropology No.2, 157-194</li> <li>Norman, F. L. 1970, Juli 2004, Statilian Charles and Mathematical University Occas. Pap. Anthropology No.2, 157-194</li> <li>Norman, F. L. 1970, L. 2004</li></ol>		
44         Archer, M. 1976, Mem. Cold, Mus. 17, 341-386           74         Archer, M. 1976, Mem. Cold, Mus. 17, 341-386           75         Hone, J.H. et al. 1977, J. Bopegor, 4, 385-386           76         Hone, J.H. et al. 1977, J. Bopegor, 4, 385-386           77         Hone, J.H. et al. 1977, J. Bopegor, 4, 385-386           78         Hone, J.H. et al. 1977, J. Bopegor, 4, 385-386           78         Cognopare, RW, 1983, Collise of the J.Netr., W. Swan Somersschlein & Co. London           78         Cognopare, RW, 1983, Collise of the J.Netr., W. Swan Somersschlein & Co. London           78         Cognopare, RW, 1983, Collise of the J.Netr., W. Swan Somersschlein & Co. London           78         Cognopare, RW, 1983, Collise of the J.Netr., W. Swan Somersschlein & Collise of Hone, London           78         Cognopare, RW, 1983, Collise of the J.Netr., W. Swan Somersschlein & Collise of Hone, London           78         Todage, RK & S. Audi, BW, 142, Collise of HNS Ratissenake, Chall & Windon, London           78         Todage, RK & S. Audi, RW Varcher 10, 127-131           78         Februare, J.W. 1983, Collise of HNS Ratissenake, Chall & Windon, London           79         Norman, F. L. 1970, Audi, J. 206, 18, 1459-224           70         Norman, F. L. 1970, D. Zon, U.G. 19, 155-156           70         Norman, F. L. 1970, D. Zon, U.G. 208, 5830           70         Norman, F. L.		
59         Aboxt, 1.4 Watten, J.R. 1970, J.R. Soc, W. Aust, 60, 65-70           150         Hold, J.L. 1973, T. Boyor, A. 583-365           150         Handley, C. and Pank Inder Advances, A. 583-365           150         Handley, C. and Pank Inder Advances, A. 583-365           150         Handley, C. and Pank Inder Advances, A. 583-365           150         States, J.L. 1966, Discoveries in Australia, Vol. 1, 293, T. & W. Boord           150         States, J.L. 1966, Discoveries in Australia, Vol. 1, 293, T. & W. Boord           150         States, J.L. 1968, J.L. Harman, J.L. 23, J.Z.           150         States, J.L. 1976, J. Agir, W. Mart, 197, 1970, 106           150         States, J.L. 1976, J. Agir, W. Nast, 1917, 1970-106           150         States, J.L. 1976, J. Agir, W. Nast, 1917, 1971-106           150         States, J.L. 1972, J. Kang, W. Nast, 1917, 1971-164           150         States, J.L. 1972, Net, J. 201, 193, 154.4           150         States, J.L. 1972, J. Kang, J. 200, 118, 215-224           150         Norman, F.L. 1973, J. J. 201, 193, 454.6           150         States, J.L. 1972, J. 201, 108, 453-65           150         Norman, F.L. 1972, J. J. 201, 108, 453-65           150         Norman, F.L. 1972, J. J. 201, 108, 453-65           150         Norman, F.L. 1972, J. 201, 108, 453-65           150 <td></td> <td></td>		
More, J.H. et al. 1977. J. Biogeogr. 4, 353-386           Bandiel, E., 1933. The confession of a beachcomer. Angua & Robertson, Sydney           Manager, Great Palm Bland Aborignal Settlement, Old Olgr. Aborgrant & Hander Avancement, pers.comm, to I. Abbott, 1979           Oppinger, W.H. 1983. Chuce de the Alert		
Tools         Bandage, Care and Pami Bailed Advancement, Angue & Roberton, Sydney           Manage, Care and Pami Bailed Advancement, Weith Bailender Advancement, pers.comm. tot. Abbott, 1979           Coppinger, R.W. 1883. Cruise of the 'Alert'. W. Swan Sommarshein & Co, London           Winder, F. 1989. Aust. Mammal, 12, 312.           Stokes, L.J. 1970. Jappen, W. Kats, 1977. Too:106           Winder, J. 1971. Jappen, W. Aust. 1977. Too:107           Stokes, L.J. 1971. Jappen, W. Aust. 1977. Too:106           Stokes, L.J. 1970. Jappen, W. Aust. 1977. Too:107           Stokes, L.J. 1970. Jappen, W. Aust. 1977. Too:108           Stokes, L.J. 1970. Jappen, Stoke W. 1971. Jappen Jappe		
<ol> <li>Manager, Genet Palm Island Aboriginal Settlement, Old Depf. Aboriginal &amp; Islander Advancement, pers.comm. to I. Abbott, 1979</li> <li>Coppinger, KW. 1983. Cuice de the 'Alert</li></ol>		
9         Coppinger, R.W. 1882, Cruise of the "Alert, W. Savan Sommerschlein & Co., London           9         Coppinger, R.W. 1882, Cruise of the "Alert, W. Savan Sommerschlein & Co., London           9         Modall, P.F. 1988, Aust, March. Alsstalla, Vol. 1, 232, T. & W. Booe, London           9         Coppinger, R.W. 1882, Cas. S. Aust, Man. 14, 259-269           9         Chenk, W.H. J. 1978, J. Agne, W. Aust, 6117, 102-108           9         Chenk, W.H. J. 1978, J. Agne, W. Aust, 6117, 102-108           9         Tandia, I.B. 1983, Aust, Bird Watcher 10, 127-131           9         Tandia, I.B. 1983, Aust, Bird Watcher 10, 127-131           9         Norman, F.I. 1970, Aust, J. 200, 102, 135-154.           9         Norman, F.I. 1970, Aust, J. 200, 102, 135-154.           9         Norman, F.I. 1970, Aust, J. 200, 102, 403-503           9         Vondraver, H.I. 1973, Aust, Toros Strait, Procholscoy and bayond. Australian National University Occas. Pap. Anthropology No 2, 157-194           9         Vondraver, A. R. 1970, Aust, J. 206, 162, 403-503           9         Worman, F.I. 1970, J. J. 200, 162, 403-503           9         Worman, F.I. 1970, J. J. 200, 162, 403-503           9         Worman, F.I. 1971, J. App. Cond. 62, 413-2           9         J. 1970, J. J. 1970, Divid, J. 201, 162, 403-503           9         Worman, F.I. 1971, J. App. Cond. 62, 413-2		
80         Stokes, J.L. 1946. Discoveries In Australia. Vol. 1, 228. T. & W. Boone, London           90         Woodal, P.F. 1989. Aust, Mamma 12, 31-32.           81         Tindle, N.B. 1962. Roc. S. Aust, Mus. 14, 259-286           82         Tindle, N.B. 1962. Roc. S. Aust, Mus. 14, 259-286           83         Findle, N.B. 1962. Roc. S. Aust, Mus. 14, 259-286           84         Findle, N.B. 1962. Roc. S. Aust, Mus. 14, 259-286           84         Findle, N.B. 1962. Not. Nat. 83, 110-112.           85         Findle, N.B. 1978. Vic. Nat. 83, 110-112.           85         South, Australian Fisheres & Facure To 18, 71-35.           80         South, Australian Fisheres & Facure The Interview Of Trable Island           80         South, Australian Fisheres & Facure The Interview Of Trable Island           80         Norman, F.I. 1970. Jour. 1, 260-18, 21-32.           80         Norman, F.I. 1971. Jour. 1, 260-18, 21-32.           80         Norman, F.I. 1971. Japp. Eool. 8, 21-32.           80         Norman, F.I. 1971		
19         Woodail, P.F. 1989, Aust, Marmal, 12, 31-32.           10         Tindale, N.B., 1962, Ruc, S. Juak, Mus, 14, 259-266           20         Clarke, W.H.J. 1976, J. Agric, W. Aust, 61/17, 102-106           50         Smith, K.R., 1978. The grant challenge: the saga of Yampl, Priv. PubJ, Perth           51         Holdy, J. (ed) 1935. T.H. Hudelys dairy of the voyage of HMS Rattlesnake. Chatto & Windus, London           51         Formoda, J.W. et al. 1978, Proc. Nat. 53, 110-116.           52         Reinonda, J.W. et al. 1978, Proc. Nat. 53, 110-116.           54         Wortman, F.L. 1970, Aust, J. 200, 15, 215-54.           50         Nortman, F.L. 1970, Aust, J. 200, 18, 215-224.           51         Reinoul, J. 1964. Esparance: yssteriday and today. Service Printing Co, Perth           50         Nortman, F.L. 1970, J. Job, J. 201, 201, 201, 201, 201, 201, 201, 201,		
20         Tindle, N.B. 1962. Rec. S. Aust. Mus. 14, 256-286           20         Clank, W.H. 1978. J. Agiev. Nast. (M)7. 102-106           31         Stink, K.R. 1978. The great challenge: the saga of Yampi. Piv. Pukl., Parth           43         Stink, K.R. 1978. The great challenge: the saga of Yampi. Piv. Pukl., Parth           44         Stink, K.R. 1978. The great challenge: the saga of Yampi. Piv. Pukl., Parth           45         Fondord, J.W. et al. 1978. Aust. 201. 201. 201. 201. 201. 201. 201. 201		
<ul> <li>Birke, W.H.J. 1976. J. Agric. W. Aust. (14)7, 102-106</li> <li>Smith, K.R. 1979. The grate fullelinger, the sage of Yampi. Phy. Publ., Perth.</li> <li>Hudky, J. (ed) 1935. T.H. Hudley's dary of the voyage of HMS Ratilesnake. Chatto &amp; Windus, London</li> <li>Traill, E. 1983. Aust. Bird Warkher 10, 127-131</li> <li>Gimann, M. &amp; Holl, Pror. R., Soc. Vict. 14, 136. 145.</li> <li>Gimann, J. Let al. 1908. Proc. R., Soc. Vict. 10, 136. 154.</li> <li>Gimann, M. &amp; Holl, Proc. R., Soc. Vict. 10, 136. 154.</li> <li>Komma, F. J. et al. 1900. Proc. R., Soc. Vict. 10, 136. 154.</li> <li>Komma, F. J. et al. 1900. Proc. R., Soc. Vict. 10, 136. 154.</li> <li>Norman, F. J. 1970. Aust. J. 200. 118. 215. 2214</li> <li>Ritoul, J. 1964. Esperance yesterday and today. Service Prining Co. Perth</li> <li>Longman, M. 1924. Oli, N.M. 49. 395</li> <li>Vanderwal, R.L. 1973. The Torres Static Protohistory and beyond. Australian National University Occas. Pap. Anthropology No 2, 157-194</li> <li>Norman, F. J. 1971. J. 201. Col. 6, 243. 503</li> <li>Norman, F. J. 1971. J. App. Ecol. 8, 21-32</li> <li>Beng, R.J. Conservation Commission of the Northern Territory) 1979. In itt. to I. Abbott</li> <li>Bubtiga, A.A. &amp; Hono, R. IT. 1989. psrs. obs.</li> <li>Johnson, N.D. 1990. W. Aust. 18, 28-33</li> <li>Forend, J.A. &amp; Thormas, N.D. 1990. W. Aust. 18, 28-33</li> <li>Konsenz, J. E. 1991. In its. In A.A. Bubtidge</li> <li>Konsenz, J. E. 1991. In its. In A.A. Bubtidge</li> <li>Konsenz, J. B. 1991. J. A. Soc. W. Aust. 63, 3945</li> <li>Konsenz, J. B. 1991. In K. J. A. Bubtidge</li> <li>Chayse, P. 1988. The Stoch-reat rats of Australia. Report to World Wildle Service. CALM file 0245276303</li> <li>Copiey, P. 1988. The Stoch-reat rats of Australia. Report to World Wildle Service. CALM file 02457803</li> <li>Copiey, P. 1988. The Stoch-reat rats of Australia. Report to World Wildle Service. CALM file 024567503</li> <li>Copiey, P. 1988. The St</li></ul>		
<ul> <li>Smith, K.R. 1979. The great challenge: the saga of Yamp. Priv. Publ., Perth Hucky, J. (e) 1935. T.H. Hucky 5 dary of the voyage of HMS Ratienake. Chalto &amp; Windus, London</li> <li>Trail, B. 1983. Aust. Bird Watcher 10. 127-131</li> <li>Gilham, M.E. 1961. Froc. R. Soc. Vict. 74, 21-35.</li> <li>Gilham, M.E. 1961. Froc. R. Soc. Vict. 74, 21-35.</li> <li>Norman, F.J. at 1960. Droc. R. Soc. Vict. 74, 21-35.</li> <li>South Australian Fainerise &amp; Fauna File. History of Thirdle Island</li> <li>Norman, F.J. 1970. Aust. J. 2001. 16, 216-224.</li> <li>Yangmano, H. 1924. Olit. Nat. 4, 93-93.</li> <li>Yangmano, K. 1973. The Trones Stati: Prochestory and beyond. Australian National University Occas. Pap. Anthropology. No 2, 157-194.</li> <li>Norman, F.J. 1971. J. App. Ecol. 8, 21-32.</li> <li>Bubdiga, A. &amp; Frinces, R.T. 1989. Parts. Osc.</li> <li>Yander M. 1982. A OF Entere 4(5), 431-475.</li> <li>Trend, J. &amp; Tormas, ND. 1990. W. Aust. Nat. 18, 25-93.</li> <li>Zaboet, I. 1982. The Crimity Status and management of seal populations in South Australia In Marine Mammals of Australia, pp. 87-110, R. Zool. Soc. NSW</li> <li>Staughnessy, P.D. 1988. Report to Australian National Parks and Wildlife Fund Australia. Government Printer, Adellade</li> <li>Cobayes, J. 1989. Report to Australian National Parks and Wildlife Fund Australia. Government Printer, Adellade</li> <li>Robinson, C. J. Shennis, T. E. 1985. The Status and management of seal populations in South Australia In Marine Mammals of Australia, pp. 87-110, R. Zool. Soc. NSW</li> <li>Staughnessy, V.D. K. &amp; Rodwar, K. A. Status and man</li></ul>		
85         Hudgy J. (ed) 1935. T.H. Hudey's dary of the voyage of HMS Rattlesnake. Chatto & Windus, London           87         Traill, E. 1983. Aust, Bird Varkher 10, 127-131           88         Gillam, M. E. 1997. Vict. Nat. 59, 110-112.           80         Surhan, F.L. et al. 1980. Proc. R. Soc. Vict. 9, 135-154.           80         South Australian Fabries 54 Story Of Thatle Island           70         Norman, F.L. 1870. Aust. J. Zool. 18, 215-224           81         South Australian Fabries 54 Story Of Thatle Island           71         Norman, F.L. 1970. J. Zool. 18, 215-224           80         South Australian Fabries 54 Story Of Thatle Island           71         Norman, F.L. 1970. J. Zool. 18, 213-22           71         Norman, F.L. 1970. J. Zool. 12, 2495-503           72         Begg, R.J. 1970. J. Zool. 12, 2495-503           73         Jones, D. Trayp, Ecol. 8, 213-2           74         Begg, R.J. 1977. J. App. Ecol. 8, 213-2           75         Begg, R.J. 1977. Trayp. Fonce, R.T. 1969. pers. obs.           76         Jones, D. Trayp. Fonce, R.T. 1969. Apers. obs.           76         Hornary, J.E. 1997. In the Northem Territory) 1972. In tilt. to A Abort 1980. Yes. Nas. Nas. Nas. 18, 22-93           76         Abort, 11980. J. R. Soc. W. Aust. 81, 22-93           76         Robitorin, Yes. Bos. Rok-Kochena tore of userial and Wildeif Evon A		
80       Trail, B. 1983. Aust. Bird Watcher 10, 127-131         Edmonds, W. et al. 1980. Proc. R. Soc. Vict. 74, 21-35.         81       Morma, F. 11970. Aust. J. 2001. R.		
8         Fednonds, J.W. et al. 1978. Vict. Nat. 93, 110-112.           Gillham, M.E. 1980. Proc. R. Soc. Vict. 74, 21-35.           9         Norman, F.I. et al. 1980. Proc. R. Soc. Vict. 74, 21-35.           9         Norman, F.I. et al. 1980. Proc. R. Soc. Vict. 74, 21-35.           9         Norman, F.I. et al. 1980. Proc. R. Soc. Vict. 74, 21-52.           9         Norman, F.I. et al. 1980. Proc. R. Soc. Vict. 74, 21-52.           9         Norman, F.I. 1970. Aug. J. Zool. 18, 215-224.           9         Vanderwal, R.L. 1973. The Tores Strat. Protobistory and beyond. Australian National University Occas. Pap. Anthropology No 2, 157-194.           9         Vanderwal, R.L. 1973. The Tores Strat. Protobistory and beyond. Australian National University Occas. Pap. Anthropology No 2, 157-194.           9         Vanderwal, R.L. 1973. The Colonistory of How Northern Territory) 1979. In Itt. 10 1. Abbott           9         Burger, R. Tores Strat. Protobistory and beyond. Australian National University Occas. Pap. Anthropology No 2, 157-194.           9         Jones, D. 1967. Thirty Proteomic a history of Cairns and distric Cairns 4 District Centenary Committee. Cairns           9         Jones, D. 1967. Thirty Proteins a history of Cairns and distric Cairns 4 District Centenary Committee. Cairns           9         Vanderwal, V. A. & Strating, B. Strating, Commers and Strating Covernment Protein Australia, pp 87-110. R. Zool.Soc.NSW           10         Cabut Bin Chrestrits and Australian Report to World		
<ul> <li>Billmam, ME. 1981. Proc. R. Soc. Vict. 74, 21-35.</li> <li>Norman, F. L. et al. 1800. Proc. R. Soc. Vict. 91, 135-154.</li> <li>South Australan Fibheries &amp; Fauna File: History of Thistle Island</li> <li>Norman, F. 11 1970. Aust. J. 2001. 18, 215-224</li> <li>Rintoul, J. 1964. Esperance: yesterday and today. Service Printing Co, Perth</li> <li>Longman, H. 1924. Coll. Nat. 4, 93-95</li> <li>Vanderwal, R. L. 1973. The Torres Strait. Protohistory and beyond. Australian National University Occas. Pap. Anthropology No 2, 157-194</li> <li>Norman, F. I. 1970. J. Zool. 16, 215-23</li> <li>Borg, R. J. (1970. T. Zool. 16, 215-23</li> <li>Borg, R. J. (1970. T. Zool. 16, 215-23</li> <li>Borg, R. J. (1970. T. App. Ecol. 8, 21-32</li> <li>Borg, R. J. (1970. T. App. Ecol. 8, 21-32</li> <li>Jones, D. (1970. Firing) Procumisation of the Northern Territory) 1979. in litt. tol. Abbott</li> <li>Burbágo, A.A. &amp; Prince, R.I. 1999. Desr. 06s.</li> <li>Jones, D. (1970. Firing) Procumisation of Calines and district. Calines &amp; District Centenary Committee, Calins</li> <li>Jones, D. (1970. Firing) Procensitic and Statistic Centenary Committee, Calins</li> <li>Jones, D. (1980. W. Aust. Nat. 18, 62-93</li> <li>Jones, D. (1980. W. Aust. Nat. 18, 62-93</li> <li>Calubi Idio 1714/2015/2010. Jones W. Aust. Nat. 18, 62-93</li> <li>Calubi Idio 1714/2015/2010. Jones W. J. Aust. Nat. 18, 62-93</li> <li>Colpicy, P. 1988. The Stick-nest rats of Australia. Report to World Wildlife Fund Australia In: Marine Mammats of Australia, pp 87-110. R. Zool.Soc.NSW</li> <li>Shughnessy, P.D. 1988. Report to Australia. Report to World Wildlife Fund Australia In: Marine Mammats of Australia, pp 87-110. R. Zool.Soc.NSW</li> <li>Chage, S. 1994. Penguin Isand Dardt Management Plans. Autorbing and Scalabout Conservation &amp; Environment, Perth.</li> <li>McGillwray, W.D.K. &amp; Rodway, F.A. 1931. Report of the Great Barrier Reef Committee 7, 58-83</li> <li>Tindayon, H.H</li></ul>		
<ul> <li>Norman, F.J. et al. 1980. Proc. R. Soc. Vict. 91, 135-154.</li> <li>South Australian Fisherics &amp; Franan File: History of Thistle Island</li> <li>Norman, F.J. 1970. Aust. J. Zool. 18, 215-224</li> <li>Rintoul, J. 1964. Esperance: vesterday and today. Service Printing Co. Perth</li> <li>Longman, H. 1924. Culk Nat. 4, 93-95</li> <li>Vanderwal, R.L. 1973. The Toros Strait Protobistory and beyond. Australian National University Occas. Pap. Anthropology No 2, 157-194</li> <li>Norman, F.J. 1970. J. App. Ecol. 8, 21-32</li> <li>Begg, R.J. (Conservation Commission of the Northern Territory) 1979. In itt. tol. Abbott</li> <li>Burbdgo, A.A. &amp; Prince, R.H. 1769. Ders. Obs.</li> <li>Jones, D. 1978. Trinity Phoenix: a history of Cairns and district. Cairns &amp; District Centenary Committee, Cairns</li> <li>Jones, D. 1978. Trinity Phoenix: a history of Cairns and district. Cairns &amp; District Centenary Committee, Cairns</li> <li>Jones, D. 1978. Trinity Phoenix: a history of Cairns and district. Cairns &amp; District Centenary Committee, Cairns</li> <li>Jones, D. 1978. Trinity Phoenix: a history of Cairns and district. Cairns &amp; District Centenary Committee, Cairns</li> <li>Jones, D. 1978. Trinity Phoenix: a history of Cairns and district. Cairns &amp; District Centenary Committee, Cairns</li> <li>Johnson, A.C. &amp; Donnis, T.E. 1988. The status and management of seal populations in South Australia in: Marine Marmals of Australia, pp 67-110. R.Zool.Soc NSW</li> <li>Roberson, A.C. &amp; Donnis, T.E. 1988. The status and management of seal populations in South Australia in: Marine Marmals of Australia, pp 67-110. R.Zool.Soc NSW</li> <li>Roberson, P.C. 1988. The Stochest rats of Australia. Report of World Wildlife Service. CALM file (2022) F 5803</li> <li>Colgely, P. 1988. The Stochest rats of Australia. Report of World Wildlife Service. CALM file Oxonernet Print, Adalade</li> <li>Chage, S. 1989. Australin Datal Management of seal populations in South Australia for M</li></ul>		
90         South Australian Fisheries & Fauna File: History of Thistle Island           91         Norman, F. 1: 1970. Just, 12: 02: 18, 27: 52: 24           92         Rincoul, J. 1984. Esperance: yesterday and today. Service Printing Co., Perth           94         Vanderwal, R.L. 1973. The Torres Strat: Probabistory and beyond. Australian National University Occas. Pap. Anthropology No 2, 157: 194           93         Norman, F.I. 1970. J. Joo, 10: 62, 493-503           94         Vanderwal, R.L. 1970. J. Joo, Ecol. 8, 21: 32           95         Begg, R.J. (Conservation Commission of the Northern Territory) 1973. In litt. to I. Abbott           96         Burding, A.A. & Prince, R.I. 1986, pers. obs.           91         Varneke, R.M. 1982. FAO Fisheries 4(5), 431-475.           102         Pape. This Photonics a history of Calins and district. Cairns & District Centenary Committee, Cairns           103         CALM file, A. & Tomoras, N.D. 1990. W. Aust. Nat. 18, 29: 33           104         Kinnear, J.E. 1991. In litt. to A.A. Burbidge           105         Robinson, A.C. & Dennis, The status and management of seal populations in South Australia In: Marine Marmals of Australia, pp 87:110. R.Zool.Soc.NSW           105         Robinson, W.J.W. & Robow, F.A. 1931. Report to Australia. Report to World Wildlife Fund Australia, Deventerment Printer, Adelaide           106         Colape, S. 1984. Penguin Island Draft Management Plan. National Parks Authority and Departiment of Conservation & Environ		
91         Norman, F. 1. 1970. Aust. J. Zool. 18, 215-224           Rintoul, J. 1964. Espearance: yesterday and today. Service Primting Co., Perth           31         Longman, H. 1924. Old. Nat. 4, 93-95           91         Norman, F. 1. 1970. J. Jool. 162, 439-503           91         Norman, F. 1. 1970. J. Jool. 162, 439-503           91         Norman, F. 1. 1970. J. Jool. 162, 439-503           91         Norman, F. 1. 1970. J. Jool. 162, 439-503           92         Begg, R.J. (Conservation Commission of the Northern Territory) 1979. in lit. to I. Abbott           93         Burblidge, A.A. & Prince, R.H.T. 1989. pers. obs.           94         Norman, F. 1970. J. App. Chishense 4(B), 431-475.           95         Jones, D. 1976. Trinity Phoenix: a history of Cairns and district. Cairns & District Centenary Committee, Cairns           90         Abbott. 1. 1980. J. R. Soc. V. Nust. 63, 39-45           91         CALM Mile 01742673102           92         Kinnear, J. 1980. J. R. Soc. V. Nust. 63, 39-45           93         Shaughnesey, P.D. 1988. The status and management of seal populations in South Australia In: Marine Marmals of Australia, pp 87-110. R.Zool.Soc.NSW           93         Shaughnesey, P.D. 1988. The Status and management of avastralia, Government Printer, Adalade           94         Chapley, P. 1988. The Status and management Plan. Nation and Plans Authoring and Departiment of Conselavation & Environment, Perth. <td></td> <td></td>		
<ul> <li>Rincul, J. 1964. Esperance: yesterday and today. Service Printing Co., Perth</li> <li>Longman, H. 1924. (d). Att. 4, 93-95</li> <li>Varderwal, R.L. 1973. The Torres Strait. Probibistory and beyond. Australian National University Occas. Pap. Anthropology No.2, 157-194</li> <li>Norman, F.I. 1970. J. Jool. (Ed). 2439-503</li> <li>Bogg, R.J. (Gonservation Commission of the Northern Territory) 1979. In litt. 10.1. Abbott</li> <li>Buchdge, A.A. &amp; Prince, R.I. T. 1989, pers. obs.</li> <li>Jones, D. UP67. Thinty Phoenics: a history of Cairns and district. Cairns &amp; District Centenary Committee, Cairns</li> <li>Warneke, R.M. 1982. FAO Fisheries 4(6), 431-475.</li> <li>Triend, J.A. &amp; Thomas, N.D. 1990. W. Just. Nat. 18, 92-93</li> <li>Abbott, I. 1980. J. R., Soc. W. Aust. 63, 39-45</li> <li>CALM End Ur42R2F302</li> <li>Kohnear, J.E. 1991. In litt. to A.A. Burbidge</li> <li>Robinson, A.G. &amp; Dennis, T.E. 1988. The status and management of seal populations in South Australia In: Marine Marmals of Australia, pp. 87-110. R.Zool.Soc. NSW</li> <li>Shaughnessy, P.D. 1988. Report to Australian. National Parks and Wildiffe Fandu Australia, Government Printer, Adelaide</li> <li>Chape, S. 1984. Penguin Island Draft Management Plan, National Parks Authority and Department of Conservation &amp; Environment, Perth</li> <li>MacGillwaw, F.A. 1931. Report of the Great Barier Reef Committee 7, 58-63</li> <li>Tongay, A. &amp; Tingay, S.R. 1982. Corella 6, 59-60</li> <li>OLoughin, P.M. 1985. Aust. Manmale, 77-79</li> <li>Finlayson, H.H. 1985. S. Aust. Omithologist 13, 223-228</li> <li>Finlayson, H.H. 1985. S. Aust. Omithologist 13, 223-228</li> <li>Finlayson, J. 1993. Aust. Manmale, 6, 77-79</li> <li>Finlayson, J. 1995. K. Sust. Nat. 33, 39-42</li> <li>Yandau, A. &amp; Sindigu, T.A. 1993. Aust. Marminologist 13, 223-228</li> <li>Sinfing, S.M. &amp; Shaughneesy, G. 1970. Emu 70, 189-192</li> <li>Warham, J. 1996. The Give. Nat. 07, 313-322</li> <li></li></ul>		
<ul> <li>Longman, H. 1924. Old, Nat. 4, 38-95</li> <li>Vanderwar, R.L. 1973. The Torres Strait: Protohistory and beyond. Australian National University Occas. Pap. Anthropology No 2, 157-194</li> <li>Norman, F. I. 1971. J. App. Ecol. 8, 21-32</li> <li>Begg, R.J. (Conservation Commission of the Northern Territory) 1979. In litt. to 1. Abbott</li> <li>Bubtidge, A.A. &amp; Prince, R.T. 1969. Decol. 8, 21-32</li> <li>Begg, R.J. (Conservation Commission of the Northern Territory) 1979. In litt. to 1. Abbott</li> <li>Bubtidge, A.A. &amp; Prince, R.J. 1969. Decol. 8, 21-32</li> <li>Bonsen, D. 1976. Trinity Phoenix: a history of Cairns and district. Cairns &amp; District Centenary Committee, Cairns</li> <li>Vannek, M. 1982, FAO, W. Aust, Ba, 28-43</li> <li>Akhott, J. 1980. J. R. Soc. W. Aust, 63, 39-45</li> <li>CALM Hie 017422F8102</li> <li>Kinnear, J.E. 1981. In litt. to A.A. Burbidge</li> <li>Shaughnessy, P.D. 1988. The status and management of seal populations in South Australia In: Marine Mammals of Australia, p. 87-110. R.Zool.Soc.NSW</li> <li>Shaughnessy, P.D. 1988. Report to Australian National Parks and Wildifie Fund Australia. Government Printer, Adelaide</li> <li>Chages, J. 1984. Penguin Island Draft Management Parks and Wildifie Fund Australia. Government Printers, Adelaide</li> <li>Chages, S. 1984. Penguin Island Draft Management Parks and Wildifie Fund Australia. Government Prints, Adelaide</li> <li>Chages, J. 1983. Aust. Mammal. 6, 77-19</li> <li>MacGailinray, W.D. K. &amp; Rockway, F.A. 1981. Report of the Great Barnier Reef Committee 7, 58-63</li> <li>Tringy, A. &amp; Stau, Grandian Bards and Haspedtitions to the Pelsart group of Houtman's Abrohos. Aquinas College, Manning, W.A.</li> <li>Empary, C.J. et al. 1993. Aust. Mammal. 6, 77-19</li> <li>Mador, J.H. 1995. Taxas. Combindoget 13, 222-228</li> <li>Madore, J.H. 1995. Staust. Combindoget 13, 222-228</li> <li>Madaro, J.H. 1995. Staust. Combindoget 13, 222-228</li> <li>Madaro, J</li></ul>		
94         Varderwäl, R.L. 1973. The Torres Strait: Protohistory and beyond. Australian National University Occas. Pap. Anthropology No 2, 157-194           91         Norman, F.L 1970. J. Jou, ICa, 983-003           92         Begg, R.J. (Conservation Commission of the Northern Territory) 1979. In lift. to 1. Abbott           93         Burbdge, A.A. & Prince, R.J.T. 1999. pers. obs.           94         Varneke, R.M. 1982, FAO Fibretries et 6(5), 431-475.           95         Friend, J.A. & Thomas, N.D. 1990. W. Aust. Nat. 18, 52-93           105         Abbott, I. 1960. J.R. Soc. W. Aust. 63, 39-45           106         CALM III of 1742873102           107         Kinneer, J.E. 1991. In lift. to A.A. Burbidge           108         Robinson, A.C. & Dennis, T.E. 1988. The status and management of seal populations in South Australia In: Marine Mammals of Australia, pp 87-110. R.Zool.Soc.NSW           108         Shaughneesy, P.D. 1988. Report to Australia. Report to World Wildlife Fund Australia, Government Printer, Adelaide           109         Grapley, J. 1980. J.R., Soc. VA. Aust. Soc. 59-60           111         Tongy, A. & Tingy, S. A. 1931. Report of the Great Barrier Reef Committee 7, 56-63           112         Urupus, C. J. et al. 59-50           113         Finlayson, H.H. 1988. S. Aust. Omithologist 18, 72-73           114         Uoughlin, P.M. 1989. Aguinas College 3rd and dth expeditions to the Pelsart group of Houtman's Abrohos. Aguinas College, Man		
<ul> <li>Norman, F. L. 1970. J. Zool. 162, 493-503</li> <li>Norman, F. L. 1971. J. App. Ecol. 8, 21-32</li> <li>Begg, R.J. (Conservation Commission of the Northern Territory) 1979. In litt. to 1. Abbott</li> <li>Bublidge, A.A. &amp; Prince, R.J. 1969. perc. obs.</li> <li>Jones, D. 1976. Trinity Phoenix: a history of Cairns and district. Cairns &amp; District Centenary Committee, Cairns</li> <li>Warneke, R.M. 1962, FAO. W. Aust. 63, 39-45</li> <li>CALM Ilie 01742879102</li> <li>Kinnear, J.E. 1981. B. Nico, W. Aust. Nat. 18, 92-93</li> <li>Robinson, A.C. &amp; Dennis, T.E. 1988. The status and management of seal populations in South Australia In: Marine Marmabs of Australia, pp 67-110. R.Zool.Soc.NSW</li> <li>Shaughnesy, P.D. 1988. The status and management of seal populations in South Australia In: Marine Marmabs of Australia, pp 67-110. R.Zool.Soc.NSW</li> <li>Shaughnesy, P.D. 1988. Report to Australian National Parks and Wildilfe Fund Australia, Government Printer, Adelaide</li> <li>Chapes, J. 1984. Penguin Island Draft Management Plan. National Parks Authority and Degariment of Conservation &amp; Environment, Perth</li> <li>MacGillinzy, W.D.K. &amp; Rochaw, F.A. 1931. Report to the Great Barrier Reef Committee 7, 58-63</li> <li>Togay, A. &amp; Tinge, S. Aust. Omithologist 14, 141-146</li> <li>Wood Jones F. 1963. S. Aust. Omithologist 13, 223-228</li> <li>Finlayson, L.H. 1963. S. Aust. Omithologist 13, 223-228</li> <li>Finlayson, H.H. 1963. S. Aust. Omithologist 13, 223-228</li> <li>Finlayson, L.H. 1960. Trans, Noc. R. Soc. S. Aust. 32, 252-268</li> <li>Warman, J. 1960. Leng, Circ. Rob. G. S. Aust. Common parks and Wardin Ecol. 2002</li> <li>Warman, J. 1960. J. Rop. C. R. Soc. S. Aust. 32, 252-268</li> <li>Warman, J. 1960. Trans, J. Sin 27, 243-253</li> <li>Warman, J. 1960. Trans, J. 1970. Emu 70, 189-192</li> <li>Warman, J. 1961. Emu GJ, Trans, J. Sin 27, 243-252</li> <li>Warman, J. 1960. J. 1970. Emu 70, 189-192</li> <li>Warman, J. 1960. J. 1970. Emu 70, 189-192</li> <li>Warman, J. &amp; Singrum, C.R. Soc. C. Kut. 74, 337-452</li> <li></li></ul>		
96       Norman, F.J. 1971, J. App. Ecol. 8, 21-32         97       Beg, R.J. (Conservation Commission of the Northern Territory) 1979. In litt. to I. Abbott.         98       Budhöge, A.A. & Prince, R.J.T. 1999, pers. obs.         90       Varneke, R.M. 1892, FAO Fisheries 4(6), 431-475.         101       Friend, J.A. & Thomas, N.D. 1990, W. Auxt. Nat. 18, 22-93         102       Abbott, I. 1980, J. R. Soc. W. Aust. 63, 39-45         103       KAIn file 017428/F3102         104       Kinnear, J.E. 1991. In litt. to A.A. Burbidge         105       Rabinson, A.C. & Dennis, T.E. 1988. The status and management of seal populations in South Australia In: Marine Mammals of Australia, pp 87-110. R.Zool.Soc.NSW         106       Rabinson, A.C. & Bornis, T.E. 1988. The status and management of seal populations in South Australia In: Marine Mammals of Australia, pp 87-110. R.Zool.Soc.NSW         107       Copley, P. 1988. The Stick-nest rats of Australia, Report to World Wildlife Fund Australia, Government Printer, Adelaide         108       Chapter, S. 1984. Penguin Island Draft Management Plan. National Parks Authority and Department of Conservation & Environment, Perth         108       MacGillivray, W.D.K. & Rodway, F.A. 1931. Report of the Great Barrier Reel Committee 7, 58-63         109       Loughin, P.M. 1996. Aquinas College 3rd and 4th expeditions to the Pelsart group of Houtman's Abrolhos. Aquinas College, Manning, W.A.         111       Linguso, L.J et al. 1983. Nast. Marmina G. 56-90 <td></td> <td></td>		
Burblage, A.A. & Prince, R.I.T. 1969. pers. obs.           Jones, D. 1976. Trinity Phoenix: a history of Cairns and district. Cairns & District Centenary Committee, Cairns           Warneke, R.M. 1982. FAO Fisherise 4(5), 431-475.           Triend, J.A. & Thomas, N.D. 1990. W. Aust. Nat. 18, 92-93           Abott, I. 1980. J. R. Soc. W. Aust. 63. 39-45.           CALM file 01742873102           Kinnear, S.L. 1991. In lit. to A.A. Burbidge           Robinson, A.C. & Dennis, T.E. 1998. The status and management of seal populations in South Australia. In: Marine Mammals of Australia, pp 87-110. R.Zool.Soc.NSW           Shaughnessy, P.D. 1988. Report to Australia. Report to World Wildlife Fund Australia, Covernment Printer, Adelaide           Oppley, P. 1988. The Stickness trats of Australia. Report to World Wildlife Fund Australia, Covernment Printer, Adelaide           Obscience         Specific Transport of the Great Barrier Reef Committee 7, 58-63           Tingay, A. & Tingay, S. R. 1982. Corella 6, 59-60           Ot Loughlin, P.M. 1966. Australia. National Parks. Authority and Department of Conservation & Environment, Perth           MacGillivray, W.D. K. & Rodway, F.A. 1931. Report of the Pelsart group of Houtman's Abrolhos. Aquinas College, Manning, W.A.           Littumpus, C.J. et al. 1983. Aust. Mammalo, 27-73           U Obughlin, P.H. 1998. Staust. Marmalo, 27-73           Littumpus, J. H. 1998. Staust. Matt 33, 39-42           Maidean, J. H. 1998. Trans. Proc. R. Soc. Staust. 32, 252-286           Stirling, S.		Norman, F.I. 1971. J. App. Ecol. 8, 21-32
99         Jones, D. 1976. Trinity Phoenix: a history of Caims and district. Caims & District Centenary Committee, Caims           101         Friend, J.A. & Thomas, N.D. 1990. W. Aust, Nat. 18, 92-93           102         Abbott, I. 1980. J. R. Soc. W. Aust, 63, 39-45           103         CALM file OrTA26/F3102 A.           104         Kinnear, J.E. 1991. In litt, to A.A. Burbidge           105         Robinson, A.C. & Dennis, T.E. 1988. The status and management of seal populations in South Australia In: Marine Mammals of Australia, pp 87-110. R.Zool.Soc.NSW           105         Robinson, A.C. & Dennis, T.E. 1988. The status and management of seal populations in South Australia In: Marine Mammals of Australia, pp 87-110. R.Zool.Soc.NSW           105         Robinson, A.C. & Dennis, T.E. 1988. The Status and management of seal populations in South Australia In: Marine Mammals of Australia, pp 87-110. R.Zool.Soc.NSW           106         Robinson, A.C. & Dennis, T.E. 1988. The Status and management Plan. National Parks Authority and Department of Conservation & Environment, Perth           108         Macgillury, W.D.K. & Rodway, F.A. 1931. Report of the Great Barrier Reef Committee 7, 58-63           110         Tiougain, P.M. 1998. S. Aust. Mammal, 6, 77-79           112         Longuan, N. 1993. S. Aust. Mammal, 6, 77-79           113         Finlayson, H.H. 1934. S. Aust. Omithologiel 13, 223-228           114         Wood Jones F. 1936. S. Aust. Omithologiel 13, 223-228           115	97	Begg, R.J. (Conservation Commission of the Northern Territory) 1979. in litt. to I. Abbott
100         Warneke, R.M. 1982. FAO Fisheries 4(5), 431-475.           117         Fried, J. & Thomas, ND. 1980. W. Aust. Nat. 18, 92-93           102         Abbott, I. 1980. J. R. Soc. W. Aust. Nat. 18, 92-93           103         CALM file 01742873102           104         Kinnear, J.E. 1981. In lit. to A.A. Burbidge           105         Robinson, A.C. & Dennis, T.E. 1988. The status and management of seal populations in South Australia In: Marine Mammals of Australia, pp 87-110. R.Zool.Soc.NSW           105         Shaughnessy, P.D. 1988. Report to Australia. Report to World Wildlife Service. CALM file 026257F3803           107         Copley, P. 1988. The Stick-nest rats of Australia. Report to World Wildlife Service. CALM file 026257F3803           108         Chape, S. 1984. Penguin Island Draft Management Planks Authority and Department Printer, Adelaide           108         RacQillivray, W.D.K. & Rodway, F.A. 1931. Report of the Great Barrier Reef Committee 7, 58-63           111         OLoughlin, P.M. 1989. Aquinas College 3rd and 4th expeditions to the Pelsart group of Houtman's Abrolhos. Aguinas College, Manning, W.A.           112         Limpus, C.J. et al. 1983. S. Aust. Omnihologist 14, 22-32           114         Wood Jones, F. 1986. S. Aust. Omnihologist 13, 22-32           115         Finlayson, H.H. 1948. S. Aust. Omnihologist 13, 22-32           116         Lothian, N. 1950. S. Aust. Nat. 33, 39-42           117         Maiden, J.H. 1908. Tr	98	
101       Friend, J.A. & Thomas, N.D. 1990. W. Aust. Nat. 18, 92-93         102       Abbott, 1.1980. J. R. Soc. W. Aust. 63, 39-45         103       CALM file 017428F3102         104       Kinnear, J.E. 1991. In litt. to A.A. Burbidge         105       Robinson, A.C. & Dennis, T.E. 1988. The status and management of seal populations in South Australia In: Marine Mammals of Australia, pp 87-110. R.Zool.Soc.NSW         105       Shaughnessy, P.D. 1988. Report to Australia. Report to World Wildlife Fund.Australia, Government Printer, Adelaide         106       Chape, S. 1984. Penguin Island Draft Management Plan. National Parks Authority and Department of Conservation & Environment, Perth         108       MacGillwray, W.D.K. & Kodway, F.A. 1931. Report of the Great Barrier Reef Committee 7, 58-63         110       Tingay, S.R. 1982. Corella 6, 59-60         111       Oloughlin, P.M. 1988. Aust. Marmal. 6, 77-79         112       Limpus, C.J. et al. 1983. Aust. Marmal. 6, 77-79         113       Finlayson, H.H. 1938. S. Aust. Omithologist 13, 22-328         114       Wood Jones, F. 1936. S. Aust. Omithologist 13, 22-328         115       Inlayson, H.H. 1948. S. Aust. Omithologist 18, 72-73         116       Lobtian, N. 1959. S. Aust. Nat. 33, 39-42         117       Maiden, J.H. 1948. S. Aust. Omithologist 18, 72-73         118       Lobtian, N. 1959. S. Aust. Nat. 30, 39-42         119       <	99	
<ul> <li>102 Abbott, 1.1980. J. R. Soc. W. Aust. 63, 39-45</li> <li>103 CALM file 01742873102</li> <li>104 Kinnear, J.E. 1991. In litt. to A.A. Burbidge</li> <li>105 Robinson, A.C. &amp; Dennis, T.E. 1988. The status and management of seal populations in South Australia In: Marine Mammals of Australia, pp 87-110. R.Zool.Soc.NSW</li> <li>105 Shauphnessy, P.D. 1988. Report to Australian National Parks and Wildlife Service. CALM file 02825775303</li> <li>107 Copley, P. 1988. The Stick-nest rats of Australian. Report to World Wildlife Service. CALM file 02825775303</li> <li>107 Copley, P. 1988. The Stick-nest rats of Australia. Report to World Wildlife Service. CALM file 02825775303</li> <li>107 Choughin, P.M. 1969. Auguinas College 37 and 4th expeditions to the Patart and Department of Conservation &amp; Environment, Perth</li> <li>108 MacGillivray, W.D.K. &amp; Rodway, F.A. 1931. Report of the Great Barrier Reef Committee 7, 58-63</li> <li>107 Tingay, A. &amp; Tingay, S.R. 1982. Corella 6, 59-60</li> <li>107 Cloughin, P.M. 1969. Auguinas College 37 and 4th expeditions to the Petart group of Houtman's Abrolhos, Aquinas College, Manning, W.A.</li> <li>112 Limpus, C.J. et al. 1983. Aust. Mammal. 6, 77-79</li> <li>113 Finlayson, H.H. 1938. S. Aust. Ornithologist 13, 223-228</li> <li>114 Finlayson, H.H. 1938. S. Aust. Ornithologist 18, 72-73</li> <li>115 Lothan, N. 1959. S. Aust. Aust. 33, 39-42</li> <li>116 Lothan, N. 1959. S. Aust. Nat. 33, 39-42</li> <li>117 Maiden, J.H. 1908. Trans. Proc. R. Soc. S. Aust. 32, 252-286</li> <li>118 Stirling, S.M. &amp; Shaughnessy, G. 1970. Touru 70, 189-192</li> <li>119 Warham, J. 1961. Emu 61, 77-93</li> <li>110 Norman, F.I. &amp; Brown, P.S. 1979. Vic. Nat. 96, 137-142.</li> <li>121 Napier, J.R. &amp; Singline, T.A. 1979. Aust. Bird Watcher 8, 35-40</li> <li>122 Norman, F.I. &amp; Brown, P.S. 1979. Vic. Nat. 96, 137-142.</li> <li>123 Mahony, D.J. 1937. Proc. R. Soc. Vict. 74, 37-46</li> <li>124 Gilham, M.E. &amp; Thomson, J.A. 1951. Apst. Dird Watcher 8, 35-40</li> <li>125 Turner, J.S. et al. 1960. The conservation</li></ul>	100	
103       CALM file 017428F3102         104       Kinnear, J.E. 1991. In litt. to A.A. burbidge         105       Robinson, A.C. & Dennis, T.E. 1988. The status and management of seal populations in South Australia. Marine Mammals of Australia. pp 87-110. R.Zool.Soc.NSW         105       Shaughnessy, P.D. 1988. Report to Australia. Report to World Wildlife Fund Australia. Government Printer, Adelaide         106       Copley, P. 1988. The Stüc-nset rats of Australia. Report to World Wildlife Fund Australia. Government Printer, Adelaide         107       Copley, P. 1988. The Stüc-nset rats of the Great Barrier Reef Committee 7, 58-63         108       Ingay, A. & Tingay, S.R. 1982. Corella 6, 59-60         111       DLoughlin, P.M. 1969. Aguinas College 3rd and 4th expeditions to the Pelsart group of Houtman's Abrolhos. Aquinas College, Manning, W.A.         112       Limpus, C.J. et al. 1983. Aust. Mammal. 6, 77-79         113       Finlayson, H.H. 1938. S. Aust. Omithologist 13, 223-228         114       Wood Jones, F. 1998. C. Aust. Naithologist 13, 223-228         115       Finlayson, H.H. 1948. S. Aust. Omithologist 13, 223-228         116       Lothian, N. 1995. S. Aust. Omithologist 13, 223-228         115       Inidawn, J. 1906. Trans. Proc. R. Soc. S. Aust. 22, 252-286         118       Stirling, S.M. & Shaughnessy, G. 1970. Emu 70, 189-192         119       Wardham, J. 1906. Trans. Proc. R. Soc. Vict. 40, 313-32         12	101	
<ul> <li>Kinnear, J.E. 1991. In litt. to A.A. Burbidge</li> <li>Robinson, A.C. &amp; Dennis, T.E. 1988. The status and management of seal populations in South Australia In: Marine Marmals of Australia, pp 87-110. R.Zool.Soc.NSW</li> <li>Shaughnessy, P.D. 1988. Report to Australian National Parks and Wildlife Service. CALM file 0262577303</li> <li>Copley, P. 1988. The Stick-nest rats of Australia, Report to World Wildlife Fund Australia, Covernment Printer, Adelaide</li> <li>Chape, S. 1984. Penguin Island Draft Management Plan. National Parks Authority and Department of Conservation &amp; Environment, Perth</li> <li>MacGillivray, W.D.K. &amp; Rodway, F.A. 1931. Report of the Great Barrier Reef Committee 7, 58-63</li> <li>Tingay, A. &amp; Tingay, S.R. 1982. Corella 6, 59-60</li> <li>Joughlin, P.M. 1969. Aquinas College 3rd and 4th expeditions to the Pelsart group of Houtman's Abrolhos. Aquinas College, Manning, W.A.</li> <li>Limpus, C.J. et al. 1983. Aust. Marmala, 6, 77-79</li> <li>Finalyson, H.H. 1938. S. Aust. Ornithologist 13, 223-228</li> <li>Finalyson, H.H. 1986. S. Aust. Ornithologist 13, 223-228</li> <li>Lothian, N. 1959. S. Aust. Nat. 33, 39-42</li> <li>Lothian, N. 1959. S. Aust. Nat. 33, 39-42</li> <li>Lothian, N. 1959. S. Aust. Nat. 33, 39-42</li> <li>Maiden, J.H. 1908. Trans. Proc. R. Soc. S. Aust. 2, 252-286</li> <li>Stirling, S.M. &amp; Shaughnessy, G. 1970. Emu 70, 198-192</li> <li>Varham, J. 1961. Emu 61, 77-93</li> <li>Norman, F.I. &amp; Brom, R.S. 1979. Vic. Nat. 96, 137-142.</li> <li>Norman, F.I. &amp; Brom, R.S. 1979. Vic. Nat. 96, 137-142.</li> <li>Norman, F.I. &amp; Brom, R.S. 1979. Vic. Nat. 97, 439-200</li> <li>Norman, F.I. &amp; Brom, S.S. 1974. Usi, Orna. 70, 198-200</li> <li>Norman, F.I. Stor, Nat. With Res. 4, 249-267</li> <li>Turner, J.S. et al. 1962. Proc. R. Soc. Vict. 80, 193-200</li> <li>Norman, F.I. Stor, Nat. With, Res. 4, 249-267</li> <li>Turner, J.S. et al. 1963. Proc. R. Soc. Vict. 74, 37-46</li> <li>Turner, J.S. et al. 1964. The conservation of Norfolk Island. Australian Conservation Foundation Special Publica</li></ul>		
105       Robinson, A.C. & Dennis, T.E. 1988. The status and management of seal populations in South Australia In: Marine Mammals of Australia, pp 87-110. R.Zool.Soc.NSW         106       Shaughnessy, P.D. 1988. Report to Australia. National Parks and Wildlife Service. CALM file 026257F3803         107       Copley, P. 1988. The Stick-nest rats of Australia. Report to World Wildlife Forvice. CALM file 026257F3803         108       Chape, S. 1984. Penguin Island Draft Management Plan. National Parks Authority and Department of Conservation & Environment, Perth         108       MacGillivray, W.D.K. & Rodway, F.A. 1931. Report of the Great Barrier Reef Committee 7, 58-63         101       DLoughlin, P.M. 1966. Aquinas College 3rd and 4th expeditions to the Pelsart group of Houtman's Abrolhos. Aquinas College, Manning, W.A.         112       Limpus, C.J. et al. 1983. Aust. Mamma 16, 77-79         113       Finlayson, H.H. 1938. S. Aust. Omithologist 13, 72-73         114       Wood Jones, F. 1936. S. Aust. Omithologist 13, 72-73         115       Finlayson, H.H. 1948. S. Aust. Momitologist 13, 72-73         116       Lothan, N. 1959. S. Aust. Natm. 23, 39-42         117       Maiden, J.H. 1908. Trans. Proc. R. Soc. Soc. S. Ast. 32, 252-286         118       Sitring, S.M. & Shaughnessy, G. 1970. Emu 70, 189-192         119       Warham, J. 1961. Emu 61, 77-93         120       Norman, F.I. & Brown, R.S. 1979. Vic. Nat. 96, 137-142.         121       Naport, J.R		
<ul> <li>Shaughnessy, P.D. 1988. Report to Australian National Parks and Wildlife Service. CALM file (28257F303)</li> <li>Copley, P. 1988. The Stick-nest rats of Australia. Report to World Wildlife Fund Australia, Government Printer, Adelaide</li> <li>Chape, S. 1984. Penguin Island Draft Management Plan. National Parks Authority and Department of Conservation &amp; Environment, Perth</li> <li>MacGillivray, W.D.K. &amp; Rodway, F.A. 1931. Report of the Great Barrier Reef Committee 7, 58-63</li> <li>Tingay, A. &amp; Tingay, S.R. 1982. Corella 6, 59-60</li> <li>O'Loughlin, P.M. 1969. Aguinas College 3rd and 4th expeditions to the Pelsart group of Houtman's Abrolhos. Aguinas College, Manning, W.A.</li> <li>Limpus, C.J. et al. 1983. Aust. Mammal 6, 77-79</li> <li>Finlayson, H.H. 1936. S. Aust. Ornithologist 13, 223-228</li> <li>Finlayson, H.H. 1948. S. Aust. Ornithologist 13, 72-73</li> <li>Lidnian, N. 1959. S. Aust. Nat. 33, 39-42</li> <li>Lothian, N. 1959. S. Aust. Nat. 33, 39-42</li> <li>Lothian, N. 1959. S. Aust. Nat. 33, 39-42</li> <li>Maiden, J.H. 1908. Trans. Proc. R. Soc. S. Aust. 32, 252-286</li> <li>Stirling, S.M. &amp; Shaughnessy, G. 1970. Emu 70, 189-192</li> <li>Warham, J. 1961. Emu 61, 77-33</li> <li>Norman, F.I. &amp; Brown, R.S. 1979. Vic. Nat. 96, 137-142.</li> <li>Norman, F.I. &amp; Brown, R.S. 1979. Vic. Nat. 96, 137-142.</li> <li>Norman, F.I. &amp; Brown, R.S. 1979. Vic. Nat. 96, 137-142.</li> <li>Norman, F.I. &amp; Brown, J.A. 1961. Proc. R. Soc. Vict. 49, 331-332</li> <li>Gilliham, M.E. &amp; Thomson, J.A. 1961. Proc. R. Soc. Vict. 74, 37-46</li> <li>Turner, J.S. et al. 1968. The conservation of Norfolk Island. Australian Conservation Foundation Special Publication No. 1</li> <li>Pickard, J. 1976. Aust. J. Edol. 1, 103-114</li> <li>Recher, H.F. &amp; Clark, S.S. 1974. Biol. Cons. 6, 263-273</li> <li>Law, P.E. &amp; Burstali, T. 1953. Aust. Nat. Antarctic Res. Expedit. Interim Rep. 7</li> <li>Matting P., A.E. 1974. Aust. J. Ecol. 1, 103-114</li> <li>Recher, H.F. &amp; Clark, S.S. 1974. Biol. Cons. 6, 263-273</li> <li>Law, P.E. &amp; Burstali, T.</li></ul>		
<ul> <li>107 Copley, P. 1988. The Stick-nest rats of Australia. Report to World Wildlife Fund Australia, Government Printer, Adelaide</li> <li>108 Chape, S. 1984. Penguin Island Draft Management Plan. National Parks Authority and Department of Conservation &amp; Environment, Perth</li> <li>108 MacGillivray, W.D.K. &amp; Rodway, F. A. 1931. Report of the Great Barrier Reel Committee 7, 58-63</li> <li>110 Tingay, A. &amp; Tingay, S.R. 1982. Corella 6, 59-60</li> <li>111 Cloughlin, P.M. 1969. Aquinas College 3rd and 4th expeditions to the Pelsart group of Houtman's Abrolhos. Aquinas College, Manning, W.A.</li> <li>112 Limpus, C.J. et al. 1983. Aust. Mammal. 6, 77-79</li> <li>113 Finlayson, H.H. 1938. S. Aust. Ornithologist 13, 223-228</li> <li>114 Wood Jones, F. 1936. S. Aust. Ornithologist 18, 72-73</li> <li>115 Finlayson, H.H. 1948. S. Aust. Natiohologist 13, 223-228</li> <li>116 Lothian, N. 1959. S. Aust. Ornithologist 18, 72-73</li> <li>117 Lothian, J. 1960. Trans. Proc. R. Soc. S. Aust. 32, 252-286</li> <li>118 Stirling, S.M. &amp; Shaughnessy, G. 1970. Emu 70, 189-192</li> <li>118 Warham, J. 1961. Emu 61, 77-39</li> <li>119 Warham, J. 1961. Emu 61, 77-39</li> <li>120 Norman, F.I. &amp; Brown, R.S. 1979. Vic. Nat. 96, 137-142.</li> <li>121 Napier, J.R. &amp; Singline, T.A. 1979. Aust. Bird Watcher 8, 35-40</li> <li>122 Norman, F.I. et al. 1980. Vic. Nat. 96, 231-232</li> <li>123 Mahony, D.J. 1937. Proc. R. Soc. Vict. 49, 331-332</li> <li>124 Gilliam, M.E. &amp; Thomson, J.A. 1981. Proc. R. Soc. Vict. 74, 37-46</li> <li>125 Turner, J.S. et al. 1962. Proc. R. Soc. Vict. 80, 193-200</li> <li>126 Norman, F.I. J. 1967. Proc. R. Soc. Vict. 80, 193-200</li> <li>127 Jornes, F. 1977. Just. Wildl. Res. 4, 249-262</li> <li>128 Turner, J.S. et al. 1968. The conservation of Norfolk Island. Australian Conservation Foundation Special Publication No. 1</li> <li>129 Pickard, J. 1976. Aust. J. Ecol. 1, 103-114</li> <li>130 Recher, H.F. &amp; Clark, S.S. 1974. Biol. Cons. 6, 263-273</li> <li>131 Law, P.E. &amp; Burstall, T. 1953. Aust. Nat. Antarctic Res. Expedit</li></ul>		
108       Chape, S. 1984. Penguin Island Draft Management Plan. National Parks Authority and Department of Conservation & Environment, Perth         109       MacGillivray, W.D.K. & Rodway, F.A. 1931. Report of the Great Barrier Reef Committee 7, 58-63         111       OtLoughlin, P.M. 1969. Aquinas College 3rd and 4th expeditions to the Pelsart group of Houtman's Abrolhos. Aquinas College, Manning, W.A.         112       Limpus, C.J. et al. 1983. Aust. Marmal. 6, 77-9         113       Finlayson, H.H. 1938. S. Aust. Omithologist 14, 141-146         114       Wood Jones, F. 1936. S. Aust. Omithologist 13, 223-228         115       Finlayson, H.H. 1938. S. Aust. Omithologist 13, 223-228         116       Lothian, N. 1959. S. Aust. Nat. 33, 39-42         117       Maiden, J.H. 1908. Trans. Proc. R. Soc. S. Aust. 32, 252-286         118       Striling, S.M. & Shaudynnessy, G. 1970. Eru 70, 199-192         119       Warham, J. 1961. Eru 61, 77-93         110       Norman, F.I. & Brown, R.S. 1979. Vic. Nat. 96, 137-142.         121       Napier, J.R. & Singline, T.A. 1979. Aust. Bird Watcher 8, 35-40         122       Norman, F.I. & Brown, R.S. 1979. Vic. Nat. 96, 137-142.         123       Mahony, D.J. 1937. Proc. R. Soc. Vict. 74, 37-46         124       Gilliam, M.E. & Thomson, J.A. 1961. Proc. R. Soc. Vict. 74, 37-46         125       Turner, J.S. et al. 1962. Proc. R. Soc. Vict. 80, 133-200         <		
109         MacGillivray, W.D.K. & Rodway, F.A. 1931. Report of the Great Barrier Reef Committee 7, 58-63           110         Tingay, A. & Tingay, S.R. 1982. Corella 6, 59-60           111         Cloughlin, P.M. 1969. Aquinas College 3rd and 4th expeditions to the Pelsart group of Houtman's Abrolhos. Aquinas College, Manning, W.A.           112         Limpus, C.J. et al. 1983. Aust. Mammal. 6, 77-79           113         Finlagson, H.H. 1983. S. Aust. Omithologist 13, 223-228           114         Wood Jones, F. 1936. S. Aust. Omithologist 18, 72-73           115         Enlagson, H.H. 1948. S. Aust. Omithologist 18, 72-73           116         Lothian, N. 1959. S. Aust. Not. 33, 39-42           117         Maiden, J.H. 1908. Trans. Proc. R. Soc. S. Aust. 32, 252-286           118         Stirling, S.M. & Shaughnessy, G. 1970. Emu 70, 189-192           119         Warham, J. 1961. Emu 61, 77-93           120         Norman, F.I. & Brown, R.S. 1979. Vic. Nat. 96, 137-142.           121         Napier, J.R. & Singline, T.A. 1979. Aust. Bird Watcher 8, 35-40           122         Norman, F.I. et al. 1980. Vic. Nat. 97, 249-257           123         Mahony, D.J. 1937. Proc. R. Soc. Vict. 49, 331-332           124         Gillam, M.E. & Thomson, J.A. 1961. Proc. R. Soc. Vict. 74, 37-46           125         Turner, J.S. et al. 1962. Proc. R. Soc. Vict. 74, 37-46           126         Norman, F.I.		
110       Tingay, A. & Tingay, S.R. 1982. Corella 6, 59-60         111       O'Loughlin, P.M. 1969. Aquinas College 3rd and 4th expeditions to the Pelsart group of Houtman's Abrolhos. Aquinas College, Manning, W.A.         111       Limpus, C.J. et al. 1983. Aust. Mammal. 6, 77-79         113       Finlayson, H.H. 1938. S. Aust. Ornithologist 13, 223-228         114       Wood Jones, F. 1936. S. Aust. Ornithologist 18, 72-73         116       Lothian, N. 1959. S. Aust. Ornithologist 18, 72-73         117       Maiden, J.H. 1908. Trans. Proc. R. Soc. S. Aust. 32, 252-286         118       String, S.M. & Shaughnessy, G. 1970. Ernu 70, 189-192         119       Warham, J. 1961. Ernu 61, 77-93         120       Norman, F.I. & Brown, R.S. 1979. Vic. Nat. 96, 137-142.         121       Napier, J.R. & Singline, T.A. 1979. Aust. Bird Watcher 8, 35-40         122       Norman, F.I. et al. 1980. Vic. Nat. 97, 249-257         123       Mahomy, D.J. 1937. Proc. R. Soc. Vict. 49, 331-332         124       Gillham, M.E. & Thomson, J.A. 1961. Proc. R. Soc. Vict. 74, 37-46         125       Turner, J.S. et al. 1962. Proc. R. Soc. Vict. 80, 193-200         126       Norman, F.I. 1967. Proc. R. Soc. Vict. 80, 193-200         127       Jones, E. 1977. Aust. Wildl. Res. 4, 249-262         128       Turner, J.S. et al. 1968. The conservation of Norfolk Island. Australian Conservation Foundation Special Public		
111       O'Loughlin, P.M. 1969. Aquinas College 3rd and 4th expeditions to the Pelsart group of Houtman's Abrolhos. Aquinas College, Manning, W.A.         112       Limpus, C.J. et al. 1983. Aust. Mammal. 6, 77-79         113       Finlayson, H.H. 1988. S. Aust. Omithologist 13, 223-228         114       Wood Jones, F. 1936. S. Aust. Omithologist 13, 223-228         115       Finlayson, H.H. 1948. S. Aust. Omithologist 18, 72-73         116       Lothian, N. 1959. S. Aust. Nat. 33, 39-42         117       Maiden, J.H. 1908. Trans. Proc. R. Soc. S. Aust. 32, 252-286         118       Stirling, S.M. & Shaughnessy, G. 1970. Emu 70, 189-192         119       Warham, J. 1961. Emu 61, 77-93         110       Warham, J. 1961. Fmu 61, 77-93         1111       Napier, J.R. & Singline, T.A. 1979. Aust. Bird Watcher 8, 35-40         112       Napier, J.R. & Singline, T.A. 1979. Aust. Bird Watcher 8, 35-40         113       Mahony, D.J. 1937. Proc. R. Soc. Vict. 49, 331-332         114       Gillham, M.E. & Thomson, J.A. 1961. Proc. R. Soc. Vict. 74, 37-46         112       Norman, F.I. et al. 1962. Proc. R. Soc. Vict. 80, 193-200         114       Jones, E. 1977. Aust. Wildl. Res. 4, 249-262         115       Turner, J.S. et al. 1968. The conservation of Norlok Island. Australian Conservation Foundation Special Publication No. 1         114       Pickard, J. 1976. Aust. J. Ecol. 1, 103-114		
112       Limpus, C.J. et al. 1983. Aust. Mammal. 6, 77-79         113       Finlayson, H.H. 1938. S. Aust. Ornithologist 14, 141-146         114       Wood Jones, F. 1936. S. Aust. Ornithologist 13, 223-228         115       Finlayson, H.H. 1948. S. Aust. Ornithologist 18, 72-73         116       Lothian, N. 1959. S. Aust. Nat. 33, 39-42         117       Maiden, J.H. 1908. Trans. Proc. R. Soc. S. Aust. 32, 252-286         118       Sirling, S.M. & Shaughnessy, G. 1970. Emu 70, 189-192         119       Warham, J. 1961. Emu 61, 77-93         110       Norman, F.I. & Brown, R.S. 1979. Vic. Nat. 96, 137-142.         112       Napine, T.A. 1979. Aust. Bird Watcher 8, 35-40         112       Norman, F.I. et al. 1980. Vic. Nat. 97, 249-257         113       Mahony, D.J. 1937. Proc. R. Soc. Vict. 49, 331-332         114       Gillham, M.E. & Thomson, J.A. 1961. Proc. R. Soc. Vict. 74, 37-46         117       Jones, F. 1967. Proc. R. Soc. Vict. 80, 193-200         117       Jones, F. 1967. Proc. R. Soc. Vict. 80, 193-200         118       Norman, F.I. 1967. Proc. R. Soc. Vict. 80, 193-200         119       Pickard, J. 1976. Aust. J. Ecol. 1, 103-114         119       Pickard, J. 1976. Aust. J. Ecol. 1, 103-114         119       Pickard, J. 1976. Aust. J. Sci. 6, 263-273         112       Pickard, J. 1974. Biol. Cons. 6, 263-2		
113       Finlayson, H.H. 1938. S. Aust. Ornithologist 13, 223-228         114       Wood Jones, F. 1936. S. Aust. Ornithologist 18, 72-73         115       Finlayson, H.H. 1948. S. Aust. Ornithologist 18, 72-73         116       Lothian, N. 1959. S. Aust. Nat. 33, 39-42         117       Maiden, J.H. 1908. Trans. Proc. R. Soc. S. Aust. 32, 252-286         118       Stirling, S.M. & Shaughnessy, G. 1970. Emu 70, 189-192         119       Warham, J. 1961. Emu 61, 77-93         120       Norman, F.I. & Brown, R.S. 1979. Vic. Nat. 96, 137-142.         121       Napier, J.R. & Singline, T.A. 1979. Aust. Bird Watcher 8, 35-40         122       Norman, F.I. et al. 1880. Vic. Nat. 97, 249-257         123       Mahony, D.J. 1937. Proc. R. Soc. Vict 49, 331-332         124       Gillham, M.E. & Thomson, J.A. 1961. Proc. R. Soc. Vict. 74, 37-46         125       Turner, J.S. et al. 1962. Proc. R. Soc. Vict 80, 193-200         126       Norman, F.I. 1967. Proc. R. Soc. Vict. 80, 193-200         127       Jones, E. 1977. Aust. Wildl. Res. 4, 249-262         128       Turner, J.S. et al. 1968. The conservation of Norfok Island. Australian Conservation Foundation Special Publication No. 1         129       Pickard, J. 1976. Aust. J. Ecol. 1, 103-114         120       Turner, J.S. et al. 1968. The conservation of Norfok Island. Australian Conservation Foundation Special Publication No. 1		Limous C. Leta 1 1983. Aust Mammal 6. 77-79
114       Wood Jones, F. 1936.       S. Aust. Ornithologist 13, 223-228         115       Finlayson, H.H. 1948.       S. Aust. Ornithologist 18, 72-73         116       Lothian, N. 1959.       S. Aust. Nat. 33, 39-42         117       Maiden, J.H. 1908. Trans. Proc. R. Soc. S. Aust. 32, 252-286         118       Stirling, S.M. & Shaughnessy, G. 1970. Emu 70, 189-192         119       Warham, J. 1961. Emu 61, 77-793         110       Norman, F.I. & Brown, R.S. 1979. Vic. Nat. 96, 137-142.         111       Napier, J.R. & Singline, T.A. 1979. Aust. Bird Watcher 8, 35-40         112       Norman, F.I. et al. 1980. Vic. Nat. 97, 249-257         113       Mahony, D.J. 1937. Proc. R. Soc. Vict. 49, 331-332         114       Gillham, M.E. & Thomson, J.A. 1961. Proc. R. Soc. Vict. 74, 37-46         117       Tumer, J.S. et al. 1962. Proc. R. Soc. Vict. 80, 193-200         116       Norman, F.I. 1967. Proc. R. Soc. Vict. 80, 193-200         117       Jones, E. 1977. Aust. Wildl. Res. 4, 249-262         118       Tumer, J.S. et al. 1968. The conservation of Norfolk Island. Australian Conservation Foundation Special Publication No. 1         117       Jones, E. 1977. Aust. Wildl. Res. 4, 249-262         118       Tumer, J.S. et al. 1968. The conservation of Norfolk Island. Australian Conservation Foundation Special Publication No. 1         117       Jones, F. 1977. Aust.		
115       Finlayson, H.H. 1948. S. Aust. Omithologist 18, 72-73         116       Lothian, N. 1959. S. Aust. Nat. 33, 39-42         117       Maiden, J.H. 1908. Trans. Proc. R. Soc. S. Aust. 32, 252-286         118       Stirling, S.M. & Shaughnessy, G. 1970. Emu 70, 189-192         119       Warham, J. 1961. Emu 61, 77-93         110       Norman, F.I. & Brown, R.S. 1979. Vic. Nat. 96, 137-142.         112       Napier, J.R. & Singline, T.A. 1979. Aust. Bird Watcher 8, 35-40         112       Norman, F.I. et al. 1980. Vic. Nat. 97, 249-257         113       Mahony, D.J. 1937. Proc. R. Soc. Vict. 49, 331-332         114       Gilham, M.E. & Thomson, J.A. 1961. Proc. R. Soc. Vict. 74, 37-46         115       Turner, J.S. et al. 1962. Proc. R. Soc. Vict. 80, 193-200         116       Norman, F.I. 1967. Proc. R. Soc. Vict. 80, 193-200         117       Jones, E. 1977. Aust. Wild. Res. 4, 249-262         118       Turner, J.S. et al. 1968. The conservation of Norfolk Island. Australian Conservation Foundation Special Publication No. 1         119       Pickard, J. 1976. Aust. J. Ecol. 1, 103-114         110       Recher, H.F. & Clark, S.S. 1974. Biol. Cons. 6, 263-273         112       Law, P.E. & Burstall, T. 1953. Aust. Nat. Antarctic Res. Expedit. Interim Rep. 7         118       Hope, J.H. et al. 1974. Pap. Proc. R. Soc. Tasm. 107, 65-71         119 <t< td=""><td></td><td></td></t<>		
116       Lothian, N. 1959. S. Aust. Nat. 33, 39-42         117       Maiden, J.H. 1908. Trans. Proc. R. Soc. S. Aust. 32, 252-286         118       Stirling, S.M. & Shaughnessy, G. 1970. Emu 70, 189-192         119       Warham, J. 1961. Emu 61, 77-93         120       Norman, F.I. & Brown, R.S. 1979. Vic. Nat. 96, 137-142.         121       Napier, J.R. & Singline, T.A. 1979. Aust. Bird Watcher 8, 35-40         122       Norman, F.I. et al. 1880. Vic. Nat. 97, 249-257         123       Mahony, D.J. 1937. Proc. R. Soc. Vict 49, 331-332         124       Gillham, M.E. & Thomson, J.A. 1961. Proc. R. Soc. Vict. 74, 37-46         125       Turner, J.S. et al. 1962. Proc. R. Soc. Vict 80, 193-200         126       Norman, F.I. 1967. Proc. R. Soc. Vict 80, 193-200         127       Jones, E. 1977. Aust. Wild. Res. 4, 249-262         128       Turner, J.S. et al. 1968. The conservation of Norfolk Island. Australian Conservation Foundation Special Publication No. 1         129       Pickard, J. 1976. Aust. J. Ecol. 1, 103-114         130       Recher, H.F. & Clark, S.S. 1974. Biol. Cons. 6, 263-273         131       Law, P.E. & Buristali, T. 1953. Just. Nat. Antarctic Res. Expedit. Interim Rep. 7         132       Mattingley, A.H.E. 1938. Emu 38, 7-11         133       Hope, J.H. et al. 1974. Pap. Proc. R. Soc. Tasm. 107, 65-71         134       Green, R.H. 1	115	
118       Stirling, S.M. & Shaughnessy, G. 1970. Emu 70, 189-192         119       Warham, J. 1961. Emu 61, 77-93         120       Norman, F.I. & Brown, R.S. 1979. Vic. Nat. 96, 137-142.         121       Napier, J.R. & Singline, T.A. 1973. Aust. Bird Watcher 8, 35-40         122       Norman, F.I. et al. 1980. Vic. Nat. 97, 249-257         123       Mahony, D.J. 1937. Proc. R. Soc. Vict. 49, 331-332         124       Gilham, M.E. & Thorson, J.A. 1961. Proc. R. Soc. Vict. 74, 37-46         125       Turner, J.S. et al. 1962. Proc. R. Soc. Vict. 80, 193-200         126       Norman, F.I. 1967. Proc. R. Soc. Vict. 80, 193-200         127       Jones, E. 1977. Aust. Wildl. Res. 4, 249-262         128       Turner, J.S. et al. 1968. The conservation of Norfolk Island. Australian Conservation Foundation Special Publication No. 1         129       Pickard, J. 1976. Aust. J. Ecol. 1, 103-114         130       Recher, H.F. & Clark, S.S. 1974. Biol. Cons. 6, 263-273         131       Law, P.E. & Burstall, T. 1953. Aust. Nat. Antarctic Res. Expedit. Interim Rep. 7         132       Mattingley, A.H.E. 1938. Emu 38, 7-11         133       Hope, J.H. et al. 1974. Pap. Proc. R. Soc. Tasm. 107, 65-71         134       Green, R.H. 1979. Rec. Queen Victoria Mus. Launceston No. 66.         135       Kirkpatrick, J.B. 1973. Vic. Nat. 90, 312-321	116	Lothian, N. 1959. S. Aust. Nat. 33, 39-42
119       Warham, J. 1961. Emu 61, 77-93         120       Norman, F.I. & Brown, R.S. 1979. Vic. Nat. 96, 137-142.         121       Napier, J.R. & Singline, T.A. 1979. Aust. Bird Watcher 8, 35-40         122       Norman, F.I. et al. 1980. Vic. Nat. 97, 249-257         123       Mahony, D.J. 1937. Proc. R. Soc. Vict. 49, 331-332         124       Gillham, M.E. & Thomson, J.A. 1961. Proc. R. Soc. Vict. 74, 37-46         125       Turner, J.S. et al. 1962. Proc. R. Soc. Vict. 80, 193-200         126       Norman, F.I. 1967. Proc. R. Soc. Vict. 80, 193-200         127       Jones, E. 1977. Aust. Wildl. Res. 4, 249-262         128       Turner, J.S. et al. 1968. The conservation of Norfolk Island. Australian Conservation Foundation Special Publication No. 1         129       Pickard, J. 1976. Aust. J. Ecol. 1, 103-114         130       Recher, H.F. & Clark, S.S. 1974. Biol. Cons. 6, 263-273         131       Law, P.E. & Burstall, T. 1953. Just. Nat. Antarctic Res. Expedit. Interim Rep. 7         132       Mattingley, A.H.E. 1938. Emu 38, 7-11         133       Hope, J.H. et al. 1974. Pap. Proc. R. Soc. Tasm. 107, 65-71         134       Green, R.H. 1979. Rec. Queen Victoria Mus. Launceston No. 66.         135       Kirkpatrick, J.B. 1973. Vic. Nat. 90, 312-321	117	
120         Norman, F.I. & Brown, R.S. 1979. Vic. Nat. 96, 137-142.           121         Napier, J.R. & Singline, T.A. 1979. Aust. Bird Watcher 8, 35-40           121         Norman, F.I. et al. 1980. Vic. Nat. 97, 249-257           123         Mahony, D.J. 1937. Proc. R. Soc. Vict. 49, 331-332           124         Gillham, M.E. & Thomson, J.A. 1961. Proc. R. Soc. Vict. 74, 37-46           125         Tumer, J.S. et al. 1962. Proc. R. Soc. Vict. 80, 193-200           126         Norman, F.I. 1967. Proc. R. Soc. Vict. 80, 193-200           127         Jones, E. 1977. Aust. Wildl. Res. 4, 249-262           128         Tumer, J.S. et al. 1968. The conservation of Norfolk Island. Australian Conservation Foundation Special Publication No. 1           129         Pickard, J. 1976. Aust. J. Ecol. 1, 103-114           120         Recher, H.F. & Clark, S.S. 1974. Biol. Cons. 6, 263-273           121         Law, P.E. & Burstall, T. 1953. Aust. Nat. Antarctic Res. Expedit. Interim Rep. 7           123         Law, P.E. & Burstall, T. 1953. Aust. Nat. Antarctic Res. Expedit. Interim Rep. 7           124         Matingley, A.H.E. 1938. Emu 38, 7-11           125         Matingley, A.H.E. 1974. Pop. Proc. R. Soc. Tasm. 107, 65-71           126         Green, R.H. 1979. Rec. Queen Victoria Mus. Launceston No. 66.           124         Kirkpatrick, J.B. 1973. Vic. Nat. 90, 312-321		
121       Napier, J.R. & Singline, T.A. 1979. Aust. Bird Watcher 8, 35-40         122       Norman, F.I. et al. 1980. Vic. Nat. 97, 249-257         123       Mahony, D.J. 1937. Proc. R. Soc. Vict. 49, 331-332         124       Gillham, M.E. & Thomson, J.A. 1961. Proc. R. Soc. Vict. 74, 37-46         125       Turner, J.S. et al. 1962. Proc. R. Soc. Vict. 80, 193-200         126       Norman, F.I. 1967. Proc. R. Soc. Vict. 80, 193-200         127       Jones, E. 1977. Aust. Wildl. Res. 4, 249-262         128       Turner, J.S. et al. 1968. The conservation of Norfolk Island. Australian Conservation Foundation Special Publication No. 1         129       Pickard, J. 1976. Aust. J. Ecol. 1, 103-114         120       Recher, H.F. & Clark, S.S. 1974. Biol. Cons. 6, 263-273         121       Law, P.E. & Burstall, T. 1953. Aust. Nat. Antarctic Res. Expedit. Interim Rep. 7         128       Mattingley, A.H.E. 1938. Emu 38, 7-11         129       Hope, J.H. et al. 1974. Pap. Proc. R. Soc. Tasm. 107, 65-71         129       Green, R.H. 1979. Rec. Queen Victoria Mus. Launceston No. 66.         136       Kirkpatrick, J.B. 1973. Vic. Nat. 90, 312-321		
122       Norman, F.I. et al. 1980. Vic. Nat. 97, 249-257         123       Mahony, D.J. 1937. Proc. R. Soc. Vict. 49, 331-332         124       Gillham, M.E. & Thomson, J.A. 1961. Proc. R. Soc. Vict. 74, 37-46         125       Turner, J.S. et al. 1962. Proc. R. Soc. Vict. 80, 193-200         126       Norman, F.I. 1967. Proc. R. Soc. Vict. 80, 193-200         127       Jones, E. 1977. Aust. Wildl. Res. 4, 249-262         128       Turner, J.S. et al. 1968. The conservation of Norfolk Island. Australian Conservation Foundation Special Publication No. 1         129       Pickard, J. 1976. Aust. J. Ecol. 1, 103-114         130       Recher, H.F. & Clark, S.S. 1974. Biol. Cons. 6, 263-273         131       Law, P.E. & Burstall, T. 1953. Aust. Nat. Antarctic Res. Expedit. Interim Rep. 7         132       Mattingley, A.H.E. 1938. Emu 38, 7-11         133       Hope, J.H. et al. 1974. Pap. Proc. R. Soc. Tasm. 107, 65-71         134       Green, R.H. 1979. Rec. Queen Victoria Mus. Launceston No. 66.         135       Kirkpatrick, J.B. 1973. Vic. Nat. 90, 312-321		
123       Mahony, D.J. 1937. Proc. R. Soc. Vict. 49, 331-332         124       Gillham, M.E. & Thomson, J.A. 1961. Proc. R. Soc. Vict. 74, 37-46         125       Turrer, J.S. et al. 1962. Proc. R. Soc. Vict. 80, 193-200         126       Norman, F.I. 1967. Proc. R. Soc. Vict. 80, 193-200         127       Jones, E. 1977. Aust. Wildl. Res. 4, 249-262         128       Turrer, J.S. et al. 1968. The conservation of Norfolk Island. Australian Conservation Foundation Special Publication No. 1         129       Pickard, J. 1976. Aust. J. Ecol. 1, 103-114         130       Recher, H.F. & Clark, S.S. 1974. Biol. Cons. 6, 263-273         131       Law, P.E. & Burstall, T. 1953. Aust. Nat. Antarctic Res. Expedit. Interim Rep. 7         132       Mattingley, A.H.E. 1938. Ernu 38, 7-11         133       Hope, J.H. et al. 1974. Pap. Proc. R. Soc. Tasm. 107, 65-71         134       Green, R.H. 1979. Rec. Queen Victoria Mus. Launceston No. 66.         135       Kirkpatrick, J.B. 1973. Vic. Nat. 90, 312-321		
124       Gillham, M.E. & Thomson, J.A. 1961. Proc. R. Soc. Vict. 74, 37-46         125       Turner, J.S. et al. 1962. Proc. R. Soc. Vict. 80, 193-200         126       Norman, F.I. 1967. Proc. R. Soc. Vict. 80, 193-200         127       Jones, E. 1977. Aust. Wildl. Res. 4, 249-262         128       Turner, J.S. et al. 1968. The conservation of Norlolk Island. Australian Conservation Foundation Special Publication No. 1         129       Pickard, J. 1976. Aust. J. Ecol. 1, 103-114         130       Recher, H.F. & Clark, S.S. 1974. Biol. Cons. 6, 263-273         131       Law, P.E. & Burstall, T. 1953. Aust. Nat. Antarctic Res. Expedit. Interim Rep. 7         132       Mattingley, A.H.E. 1938. Emu 38, 7-11         133       Hope, J.H. et al. 1974. Pap. Proc. R. Soc. Tasm. 107, 65-71         134       Green, R.H. 1978. Rec. Queen Victoria Mus. Launceston No. 66.         135       Kirkpatrick, J.B. 1973. Vic. Nat. 90, 312-321		
125       Turner, J.S. et al. 1962. Proc. R. Soc. Vict. 80, 193-200         126       Norman, F.I. 1967. Proc. R. Soc. Vict. 80, 193-200         127       Jones, E. 1977. Aust. Wildl. Res. 4, 249-262         128       Turner, J.S. et al. 1968. The conservation of Norfolk Island. Australian Conservation Foundation Special Publication No. 1         129       Pickard, J. 1976. Aust. J. Ecol. 1, 103-114         130       Recher, H.F. & Clark, S.S. 1974. Biol. Cons. 6, 263-273         131       Law, P.E. & Burstall, T. 1953. Aust. Nat. Antarctic Res. Expedit. Interim Rep. 7         132       Mattingley, A.H.E. 1938. Emu 38, 7-11         133       Hope, J.H. et al. 1974. Pap. Proc. R. Soc. Tasm. 107, 65-71         134       Green, R.H. 1979. Rec. Queen Victoria Mus. Launceston No. 66.         135       Kirkpatrick, J.B. 1973. Vic. Nat. 90, 312-321		
126         Norman, F.I. 1967. Proc. R. Soc. Vict. 80, 193-200           127         Jones, E. 1977. Aust. Wildl. Res. 4, 249-262           128         Turner, J.S. et al. 1968. The conservation of Norfolk Island. Australian Conservation Foundation Special Publication No. 1           129         Pickard, J. 1976. Aust. J. Ecol. 1, 103-114           130         Recher, H.F. & Clark, S.S. 1974. Biol. Cons. 6, 263-273           124         Law, P.E. & Burstall, T. 1953. Aust. Ant. Antarctic Res. Expedit. Interim Rep. 7           132         Mattingley, A.H.E. 1938. Ernu 38, 7-11           133         Hope, J.H. et al. 1974. Pap. Proc. R. Soc. Tasm. 107, 65-71           134         Green, R.H. 1979. Rec. Queen Victoria Mus. Launceston No. 66.           135         Kirkpatrick, J.B. 1973. Vic. Nat. 90, 312-321		
127       Jones, E. 1977. Aust. Wildl. Res. 4, 249-262         128       Turner, J.S. et al. 1968. The conservation of Norfolk Island. Australian Conservation Foundation Special Publication No. 1         129       Pickard, J. 1976. Aust. J. Ecol. 1, 103-114         129       Recher, H.F. & Clark, S.S. 1974. Biol. Cons. 6, 263-273         131       Law, P.E. & Burstall, T. 1953. Aust. Nat. Antarctic Res. Expedit. Interim Rep. 7         132       Mattingley, A.H.E. 1938. Emu 38, 7-11         133       Hope, J.H. et al. 1974. Pap. Proc. R. Soc. Tasm. 107, 65-71         134       Green, R.H. 1979. Rec. Queen Victoria Mus. Launceston No. 66.         135       Kirkpatrick, J.B. 1973. Vic. Nat. 90, 312-321		
<ul> <li>Turner, J.S. et al. 1968. The conservation of Norfolk Island. Australian Conservation Foundation Special Publication No. 1</li> <li>Pickard, J. 1976. Aust. J. Ecol. 1, 103-114</li> <li>Recher, H.F. &amp; Clark, S.S. 1974. Biol. Cons. 6, 263-273</li> <li>Law, P.E. &amp; Burstall, T. 1953. Aust. Nat. Antarctic Res. Expedit. Interim Rep. 7</li> <li>Mattingley, A.H.E. 1938. Emu 38, 7-11</li> <li>Hope, J.H. et al. 1974. Pap. Proc. R. Soc. Tasm. 107, 65-71</li> <li>Green, R.H. 1979. Rec. Queen Victoria Mus. Launceston No. 66.</li> <li>Kirkpatrick, J.B. 1973. Vic. Nat. 90, 312-321</li> </ul>		
129       Pickard, J. 1976. Aust. J. Ecol. 1, 103-114         130       Recher, H.F. & Clark, S.S. 1974. Biol. Cons. 6, 263-273         131       Law, P.E. & Burstall, T. 1953. Aust. Nat. Antarctic Res. Expedit. Interim Rep. 7         132       Mattingley, A.H.E. 1938. Emu 38, 7-11         133       Hope, J.H. et al. 1974. Pap. Proc. R. Soc. Tasm. 107, 65-71         134       Green, R.H. 1979. Rec. Queen Victoria Mus. Launceston No. 66.         135       Kirkpatrick, J.B. 1973. Vic. Nat. 90, 312-321		
130         Recher, H.F. & Clark, S.S. 1974. Biol. Cons. 6, 263-273           131         Law, P.E. & Burstall, T. 1953. Aust. Nat. Antarctic Res. Expedit. Interim Rep. 7           132         Mattingley, A.H.E. 1938. Emu 38, 7-11           133         Hope, J.H. et al. 1974. Pap. Proc. R. Soc. Tasm. 107, 65-71           134         Green, R.H. 1979. Rec. Queen Victoria Mus. Launceston No. 66.           135         Kirkpatrick, J.B. 1973. Vic. Nat. 90, 312-321		
131         Law, P.E. & Burstall, T. 1953. Aust. Nat. Antarctic Res. Expedit. Interim Rep. 7           132         Mattingley, A.H.E. 1938. Emu 38, 7-11           133         Hope, J.H. et al. 1974. Pap. Proc. R. Soc. Tasm. 107, 65-71           134         Green, R.H. 1979. Rec. Queen Victoria Mus. Launceston No. 66.           135         Kirkpatrick, J.B. 1973. Vic. Nat. 90, 312-321		
132         Mattingley, A.H.E. 1938. Emu 38, 7-11           133         Hope, J.H. et al. 1974. Pap. Proc. R. Soc. Tasm. 107, 65-71           134         Green, R.H. 1979. Rec. Queen Victoria Mus. Launceston No. 66.           135         Kirkpatrick, J.B. 1973. Vic. Nat. 90, 312-321		Teoring Time Colong Cicle 1975, Diol. Oolis, 0, 207210
133         Hope, J.H. et al. 1974. Pap. Proc. R. Soc. Tasm. 107, 65-71           134         Green, R.H. 1979. Rec. Queen Victoria Mus. Launceston No. 66.           135         Kirkpatrick, J.B. 1973. Vic. Nat. 90, 312-321		
134         Green, R.H. 1979. Rec. Queen Victoria Mus. Launceston No. 66.           135         Kirkpatrick, J.B. 1973. Vic. Nat. 90, 312-321		
135 Kirkpatrick, J.B. 1973. Vic. Nat. 90, 312-321		
		Kirkpatrick, J.B. 1973. Vic. Nat. 90, 312-321
	100	

137 Hope, E.S. & Thomson, G.K. 1971. Proc. R. Soc. Vict. 84, 121-127	
138 Pearse,R.J. 1979. Vic. Nat. 96, 48-53	
139 Le Souef, D. 1891. Vic. Nat. 8, 121-131	
140 Campbell, A.J. 1888. Vic. Nat. 4, 129-164	
141 Green, R.H. 1969. Rec. Queen Victoria Mus. Launceston No. 34	
142 Green, R.H. & McGarvie, A.M. 1971. Rec. Queen Victoria Mus. Launceston No. 40	
143 Hope, J.H & Hope, G.S. 1968. A field guide to the Kent Group, Bass Strait. unpubl. rept.	
144 Raines, J.A. 1982. Vict. Nat. 99, 142-143	
145 Raines, J. 1985. Rotamah I. Bird Observatory Report. RAOU, Melbourne	
146 ABC "Countrywide" television program, 17.2.1989	
147 Burbidge, A.A. pers. obs., February 1989	
148 Rounsevell, D. pers. comm. to A.A. Burbidge, February 1989	
149 Mitchell, P.J. et al. 1988. Aust. Wildl. Res. 15, 511-514	
150 Drysdale, I.& Durack, M. 1974. The end of dreaming. Rigby, Adelaide	
151 Wells, A.E. 1963. Milingimbi. Angus & Robertson, Sydney	
152 Fullagar, P.J. 1973. Aust. Bird Bander 11, 36-39	
153 Morris, A.K. 1974. Aust. Bird Bander 12, 62-64	
154 Lane, S.G. 1975. Aust. Bird Bander 13, 34-37	
155 Van Gessel, F.W.C. & Dorward, D.F. 1975. Aust. Bird Bander 13, 80-82	
156 Kikkawa, J. 1976. Aust. Bird Bander 14, 3-6	
157 Lane, S.G. 1976. Aust. Bird Bander 14, 10-13	
158 Lane, S.G. 1976. Aust. Bird Bander 14, 14-15	
159 Lane, S.G. 1976. Aust. Bird Bander 14, 24-26	
160 Pescott, T.W. 1976. Aust. Bird Bander 14, 29-31	
161 Milledge, D. 1976. Aust. Bird Bander 14, 32-34	
162 Storr, G.M. 1976. Aust. Bird Bander 14, 35-38	
163 Swanson, N.M. 1976. Aust. Bird Bander 14, 88-91	
164 Fullagar, P.J. 1976. Aust. Bird Bander 14, 94-97	
165 Gibson, J.D. 1976. Aust. Bird Bander 14, 100-103	
166 Norman, F.I. 1977. Corella 1, 58-59	
167 Serventy, D.L. 1977. Corella 1, 60-62	
168 Paton, J.B. & Paton, D.C. 1977. Corella 1, 65-67	
169 Paton, J.B. & Paton, D.C. 1977. Corella 1, 68-69	
170 Van Tets, G.F. & Marlow, B.J. 1977. Corella 1, 70-71171	
171 Fullager, P.J. 1978. Corella 2, 21-23	
172 Abbott, I. 1978. Corella 2, 24-25	
173 Abbott, I. 1978. Corella 2, 26-27	
174 Abbott, I. 1978. Corella 2, 32-33	
175 Napier, J.R. 1979. Corella 3, 50-51	
176 McManus, T.J. 1978. Corella 3, 52-54	
177 Brothers, N.P. 1979. Corella 3, 55-57	
178 Brothers, N.P. 1979. Corella 3, 58-60	
179 White, G. 1979. Corella 3, 66-67	
180 White, G. 1979. Corella 3, 63-65	
181 White, G. 1979. Corella 3, 66-67	
182 Norman, F.I. et al. 1980. Corella 4, 77-78	
183 Harris, P. & Deerson, D.M. 1980. Corella 4, 79-80	
184 Bowker, G.M. 1980. Corella 4, 104-106	
185 Robertson, H.I. 1981. Corella 5, 49-52	
186 White, G. 1981. Corella 5, 53-55	
187 Abbott, I. 1981. Corella 5, 60-61	
188 Abbott, I. 1981. Corella 5, 62-63	
189 Abbott, I. 1981. Corella 5, 64-65	
190 Dunlop, J.N & Storr, G.M. 1981. Corella 5, 71-74	
191 Tingay, A. & Tingay, S.R. 1982. Corella 6, 49-50	
192 Lane, S.G. 1982. Corella 6, 57-58	
193 Buckley, P. n.d. The legends of Hunter Island. Private publication, Launceston	
194 Lane, S.G. 1982. Corella 6, 69-70	
195 Brothers, N.P. & Skira, I.J. 1983. Corella 7, 80-82	
195         Brothers, N.P. & Skira, I.J. 1983. Corella 7, 80-82           196         Brothers, N.P. 1983. Corella 7, 83-84	
195         Brothers, N.P. & Skira, I.J. 1983. Corella 7, 80-82           196         Brothers, N.P. 1983. Corella 7, 83-84           197         Brothers, N.P. 1983. Corella 7, 85-86	
195         Brothers, N.P. & Skira, I.J. 1983. Corella 7, 80-82           196         Brothers, N.P. 1983. Corella 7, 83-84           197         Brothers, N.P. 1983. Corella 7, 85-86           198         Brothers, N.P. 1983. Corella 7, 89-90	
195         Brothers, N.P. & Skira, I.J. 1983. Corella 7, 80-82           196         Brothers, N.P. 1983. Corella 7, 83-84           197         Brothers, N.P. 1983. Corella 7, 85-86           198         Brothers, N.P. 1983. Corella 7, 85-90           199         Brothers, N.P. 1983. Corella 7, 91-92	
195         Brothers, N.P. & Skira, I.J. 1983. Corella 7, 80-82           196         Brothers, N.P. 1983. Corella 7, 83-84           197         Brothers, N.P. 1983. Corella 7, 85-86           198         Brothers, N.P. 1983. Corella 7, 89-90           199         Brothers, N.P. 1983. Corella 7, 91-92           200         Towney, G. & Skira, I.J. 1985. Corella 8, 103-104	
195         Brothers, N.P. & Skira, I.J. 1983. Corella 7, 80-82           196         Brothers, N.P. 1983. Corella 7, 83-84           197         Brothers, N.P. 1983. Corella 7, 85-86           198         Brothers, N.P. 1983. Corella 7, 89-90           199         Brothers, N.P. 1983. Corella 7, 91-92           200         Towney, G. & Skira, I.J. 1985. Corella 8, 103-104           201         Towney, G. & Skira, I.J. 1985. Corella 8, 111-112	
195         Brothers, N.P. & Skira, I.J. 1983. Corella 7, 80-82           196         Brothers, N.P. 1983. Corella 7, 83-84           197         Brothers, N.P. 1983. Corella 7, 85-86           198         Brothers, N.P. 1983. Corella 7, 89-90           199         Brothers, N.P. 1983. Corella 7, 91-92           200         Towney, G. & Skira, I.J. 1985. Corella 8, 103-104           201         Towney, G. & Skira, I.J. 1985. Corella 8, 111-112           202         Gill, C.L. 1985. Corella 8, 117-118	
195         Brothers, N.P. & Skira, I.J. 1983. Corella 7, 80-82           196         Brothers, N.P. 1983. Corella 7, 83-84           197         Brothers, N.P. 1983. Corella 7, 85-86           198         Brothers, N.P. 1983. Corella 7, 85-90           199         Brothers, N.P. 1983. Corella 7, 89-90           199         Brothers, N.P. 1983. Corella 7, 91-92           200         Towney, G. & Skira, I.J. 1985. Corella 8, 103-104           201         Towney, G. & Skira, I.J. 1985. Corella 8, 111-112           202         Gill, C.L. 1985. Corella 8, 117-118           203         Lane, S.G. & Daw, A.K. 1985. Corella 8, 119-120	
195         Brothers, N.P. & Skira, I.J. 1983. Corella 7, 80-82           196         Brothers, N.P. 1983. Corella 7, 83-84           197         Brothers, N.P. 1983. Corella 7, 85-86           198         Brothers, N.P. 1983. Corella 7, 89-90           199         Brothers, N.P. 1983. Corella 7, 91-92           200         Towney, G. & Skira, I.J. 1985. Corella 8, 103-104           201         Towney, G. & Skira, I.J. 1985. Corella 8, 111-112           202         Gill, C.L. 1985. Corella 8, 117-118	

205	Brothers, N.P. & Skira, I.J. 1987. Corella 11, 81-82
206	Johnstone, R.E. & Smith, L.A. 1987. Corella 11, 93-94
207	Garnett, S.T et al. 1988. Corella 12, 69-71
208	Menkhorst, P.W. et al. 1988. Corella 12, 72-77
209	Skira, I.J. & Brothers, N.P. 1988. Corella 12, 80-81
210	Skira, I.J. & Brothers, N.P. 1988. Corella 12, 82-84
211	Brothers, N.P. & Skira, I.J. 1988. Corella 12, 85-86
212	Dunlop, J.N. et al. 1988. Corella 12, 93-98
213	Heatwole, H. 1984. In: The Capricornia section of the Great Barrier Reef: past, present & future (W.T. Ward & P. Saenger, eds), p 25-44. R.Soc.Qld & ACRS, Brisbane
214	Hopley, D. 1988. Aust. Geographer 19, 26-45
215	Myroniuk, P. 1988. Aust. Zool. 25, 6-10
216	Morris, K.D. 1990. Dampier Archipelago Nature Reserves Management Plan 1990-2000. Management Plan No. 18, Department of Conservation & Land Management, Pert
217	Morris, K.D. 1983. Field Note Book, CALM Wildlife Research Centre, Woodvale
218	Morris, R.D. 1983, pers. comm. from W.H.Butler. Field Note Book, CALM Wildlife Research Centre, Woodvale
219	CALM file 01587673102
220	Tingay, A. & Tingay, S.R. n.d. South Pepper - North Herald oil field project, vertebrate fauna. Report to Maunsell & Partners Pty Ltd
221	Morris, K.D. 1987. Field Note Book, CALM Wildlife Research Centre, Woodvale
222	Mons, RD, 1907 THE WEDON, OKLW MILLINE RESEARCH CENTER, WOODVARE
223	Woodall, P.F. 1988, Qid, Nat. 29, 10-13
223	Woodall, F.F. 1980, QIA Nat. 29, 66-67
224	Woodail. F.F. 1999. Gut Natl. 23, 0007 Davies, S. 1984. The islands of Sydney Harbour. Hale & Ironmonger, Sydney
226 227	Macfarlane, D.A. & Stager, K.E. 1988. Macroderma 4, 72-76 Morris, K.D. 1989. Field Note Book, CALM Wildlife Research Centre, Woodvale, September 1989.
227	
	Cameron, E. et al. 1984. Torres St. a natural laboratory In: Vert. Zoogeog. & Evitn in Aust. (M. Archer & G. Clayton, eds), 1151-1155. Hesperian Press, Perth
229	Harris, S. & Kirkpatrick, J.B. 1982. Pap. Proc. R. Soc. Tasm. 116, 117-141
230	Domm, S.B. 1971. Atoli Res. Bull. No. 142
231	Hindwood, K.A. et al. 1963. CSIRO Div. Wildlife Res. Tech. Paper No. 3
232	Reid, G. 1988. From dusk to dawn. A history of Australian lighthouses. McMillan & Dept. Transport & Comminications, Melbourne
233	Hindwood, K.A. 1969. Proc. R. Zool. Soc. NSW 1967-8, 46-52
234	Reilly, P.N. et al. 1976. RAOU Newsletter 26
235	Cribb, A.B. 1986. Qld. Nat. 26, 119-126236 Garnett, S.T. & Jackes, B.R. 1983. Qld. Nat. 24, 40-63
236	Garnett, S.T. & Jackes, B.R. 1983. Qld. Nat. 19, 61-63
237	Hawken, M. 1968. Qld. Nat. 19, 61-63
238	Nebe, J. 1928. Qld. Nat. 6, 102-108
239	Booth, J. 1970. Sunbird 1, 85-92
240	Cooper, R.P. 1948. Emu 48, 107-126
241	Musgrave, A. 1926. Aust. Zool. 4, 199-209
242	Hayman,R.H. & Henty, E.E. 1939. Proc. R. Soc. Vict. 51, 149-152
	Opharma T.C.B. 1022 Trans Bros B. Sas S. Aust 46, 104 205
243	Osborne, T.G.B. 1922. Trans. Proc. R. Soc.S. Aust. 46, 194-205
243 244	Wood Jones, F. 1922. Trans. Proc. R. Soc. S. Aust. 46, 181-193
244 245	Wood Jones, F. 1922. Trans. Proc. R. Soc. S. Aust. 46, 181-193 Eckhert, J. 1971. Emu 71, 61-64
244	Wood Jones, F. 1922. Trans. Proc. R. Soc. S. Aust. 46, 181-193 Eckhert, J. 1971. Emu 71, 61-64
244 245	Wood Jones, F. 1922. Trans. Proc. R. Soc. S. Aust. 46, 181-193
244 245 246	Wood Jones, F. 1922. Trans. Proc. R. Soc. S. Aust. 46, 181-193 Eckhert, J. 1971. Emu 71, 61-64 Osborne, T.G.B. 1925. Trans. Proc. R. Soc.S. Aust. 49, 276-289.
244 245 246 247	Wood Jones, F. 1922. Trans. Proc. R. Soc. S. Aust. 46, 181-193           Eckhert, J. 1971. Emu 71, 61-64           Osborne, T.G.B. 1925. Trans. Proc. R. Soc. S. Aust. 49, 276-289.           Eckhert, J. 1970. S. Aust. Orn. 25, 201-205           Paton, D. 1973. S. Aust. Orn. 26, 77-84
244 245 246 247 248	Wood Jones, F. 1922. Trans. Proc. R. Soc. S. Aust. 46, 181-193           Eckhert, J. 1971. Emu 71, 61-64           Osborne, T.G.B. 1925. Trans. Proc. R. Soc. S. Aust. 49, 276-289.           Eckhert, J. 1970. S. Aust. Orn. 25, 201-205           Paton, D. 1973. S. Aust. Orn. 26, 77-84           Mitchell, F.J. & Behrndt, A.C. 1949. Rec. S. Aust. Mus. 9, 167-179
244 245 246 247 248 249 250	Wood Jones, F. 1922. Trans. Proc. R. Soc. S. Aust. 46, 181-193           Eckhert, J. 1971. Emu 71, 61-64           Osborne, T. G.B. 1925. Trans. Proc. R. Soc. S. Aust. 49, 276-289.           Eckhert, J. 1970. S. Aust. Orn. 25, 201-205           Paton, D. 1973. S. Aust. Orn. 26, 77-84           Mitchell, F.J. & Behrndt, A.C. 1949. Rec. S. Aust. Mus. 9, 167-179           Schmitt, L.H. 1975. Trans. R. Soc. S. Aust. 99, 35-38
244 245 246 247 248 249	Wood Jones, F. 1922. Trans. Proc. R. Soc. S. Aust. 46, 181-193           Eckhert, J. 1971. Emu 71, 61-64           Osborne, T.G.B. 1925. Trans. Proc. R. Soc. S. Aust. 49, 276-289.           Eckhert, J. 1970. S. Aust. Orn. 25, 201-205           Paton, D. 1973. S. Aust. Orn. 26, 77-84           Mitchell, F.J. & Behrndt, A.C. 1949. Rec. S. Aust. Mus. 9, 167-179
244 245 246 247 248 249 250 251	Wood Jones, F. 1922. Trans. Proc. R. Soc. S. Aust. 46, 181-193           Eckhert, J. 1971. Emu 71, 61-64           Osborne, T.G.B. 1925. Trans. Proc. R. Soc. S. Aust. 49, 276-289.           Eckhert, J. 1970. S. Aust. Orn. 25, 201-205           Paton, D. 1973. S. Aust. Orn. 26, 77-84           Mitchell, F.J. & Behrndt, A.C. 1949. Rec. S. Aust. Mus. 9, 167-179           Schmitt, L.H. 1975. Trans. R. Soc. S. Aust. 95, 143-145
244 245 246 247 248 249 250 251 252 253	Wood Jones, F. 1922. Trans. Proc. R. Soc. S. Aust. 46, 181-193           Eckhert, J. 1971. Emu 71, 61-64           Osborne, T. G.B. 1925. Trans. Proc. R. Soc. S. Aust. 49, 276-289.           Eckhert, J. 1970. S. Aust. Orn. 25, 201-205           Paton, D. 1973. S. Aust. Orn. 26, 77-84           Mitchell, F.J. & Behrndt, A.C. 1949. Rec. S. Aust. Mus. 9, 167-179           Schmitt, L.H. 1975. Trans. R. Soc. S. Aust. 99, 35-38           Thomas, I.M. & Delroy, L.B. 1969. Trans. R. Soc. S. Aust. 95, 143-145           Wood Jones, F. 1923. Trans. Proc. R. Soc. S. Aust. 47, 82-94           Bonnin, J.M. & Angove, R.C. 1980. S. Aust. 07, 28, 104-106
244 245 246 247 248 249 250 251 252 253 254	Wood Jones, F. 1922. Trans. Proc. R. Soc. S. Aust. 46, 181-193           Eckhert, J. 1971. Emu 71, 61-64           Osborne, T.G.B. 1925. Trans. Proc. R. Soc. S. Aust. 49, 276-289.           Eckhert, J. 1970. S. Aust. Orn. 25, 201-205           Paton, D. 1973. S. Aust. Orn. 26, 77-84           Mitchell, F.J. & Behrndt, A.C. 1949. Rec. S. Aust. Mus. 9, 167-179           Schmitt, L.H. 1975. Trans. R. Soc. S. Aust. 99, 35-38           Thomas, I.M. & Delroy, L.B. 1969. Trans. R. Soc. S. Aust. 95, 143-145           Wood Jones, F. 1923. Trans. Proc. R. Soc. S. Aust. 47, 82-94           Bonnin, J.M. & Angove, R.C. 1980. S. Aust. Orn. 28, 104-106           Andrews, C.W. 1909. Proc. Zool. Soc. London 1909, 101-103
244 245 246 247 248 249 250 251 252 253 254 255	Wood Jones, F. 1922. Trans. Proc. R. Soc. S. Aust. 46, 181-193           Eckhert, J. 1971. Emu 71, 61-64           Osborne, T. G.B. 1925. Trans. Proc. R. Soc. S. Aust. 49, 276-289.           Eckhert, J. 1970. S. Aust. Orn. 25, 201-205           Paton, D. 1973. S. Aust. Orn. 26, 77-84           Mitchell, F.J. & Behrndt, A.C. 1949. Rec. S. Aust. Mus. 9, 167-179           Schmitt, L.H. 1975. Trans. R. Soc. S. Aust. 93, 35-38           Thomas, I.M. & Delroy, L.B. 1969. Trans. R. Soc. S. Aust. 95, 143-145           Wood Jones, F. 1923. Trans. Proc. R. Soc. S. Aust. 47, 82-94           Bonnin, J.M. & Angove, R.C. 1980. S. Aust. Orn. 28, 104-106           Andrews, C.W. 1909. Proc. Zool. Soc. London 1909, 101-103           Wood Jones, F. 1910. Coral and atolis Lovell, Reeve & Co. London
244 245 246 247 248 250 251 252 253 254 255 256	Wood Jones, F. 1922. Trans. Proc. R. Soc. S. Aust. 46, 181-193           Eckhert, J. 1971. Emu 71, 61-64           Osborne, T. G.B. 1925. Trans. Proc. R. Soc. S. Aust. 49, 276-289.           Eckhert, J. 1970. S. Aust. Orn. 25, 201-205           Paton, D. 1973. S. Aust. Orn. 26, 77-84           Mitchell, F.J. & Behmdt, A.C. 1949. Rec. S. Aust. Mus. 9, 167-179           Schmitt, L.H. 1975. Trans. Proc. R. Soc. S. Aust. 99, 35-38           Thomas, I.M. & Delroy, L.B. 1969. Trans. R. Soc. S. Aust. 95, 143-145           Wood Jones, F. 1923. Trans. Proc. R. Soc. S. Aust. 47, 82-94           Bonnin, J.M. & Angove, R.C. 1980. S. Aust. 47, 82-94           Bonnin, J.M. & Angove, R.C. 1980. S. Aust. 400, 201-106           Andrews, C.W. 1909. Proc. Zool. Soc. London 1909, 101-103           Wood Jones, F. 1910. Coral and atolls Lovell, Reeve & Co, London           Fenner, T.L. 1989. (Dept. Primary Industries and Fisheries, Darwin). In litt. to I. Abbott, 11.10.89
244 245 246 247 250 251 252 253 254 255 256 257	Wood Jones, F. 1922. Trans. Proc. R. Soc. S. Aust. 46, 181-193           Eckhert, J. 1971. Emu 71, 61-64           Osborne, T. G.B. 1925. Trans. Proc. R. Soc. S. Aust. 49, 276-289.           Eckhert, J. 1970. S. Aust. Orn. 25, 201-205           Paton, D. 1973. S. Aust. Orn. 26, 77-84           Mitchell, F.J. & Behrndt, A.C. 1949. Rec. S. Aust. Mus. 9, 167-179           Schmitt, L.H. 1975. Trans. R. Soc. S. Aust. Mus. 9, 167-179           Schmitt, L.H. 1975. Trans. R. Soc. S. Aust. 99, 35-38           Thomas, I.M. & Delroy, L.B. 1969. Trans. R. Soc. S. Aust. 95, 143-145           Wood Jones, F. 1923. Trans. Proc. R. Soc. S. Aust. 47, 82-94           Bonnin, J.M. & Angove, R.C. 1980. S. Aust. Art, 82-94           Wood Jones, F. 1910. Coral and atolis Lovell, Reeve & Co, London           Fenner, T.L. 1989. (Dept. Primary Industries and Fisheries, Darwin). In lit. to I. Abbott, 11.10.89           Queensland Museum mammal database (S. Van Dyke, in lit. to A.A. Burbidge 1990)
244 245 246 247 248 250 251 252 253 254 255 256 257 258	Wood Jones, F. 1922. Trans. Proc. R. Soc. S. Aust. 46, 181-193           Eckhert, J. 1971. Emu 71, 61-64           Osborne, T. G.B. 1925. Trans. Proc. R. Soc. S. Aust. 49, 276-289.           Eckhert, J. 1970. S. Aust. Orn. 25, 201-205           Paton, D. 1973. S. Aust. Orn. 26, 77-84           Mitchell, F.J. & Behrndt, A.C. 1949. Rec. S. Aust. Mus. 9, 167-179           Schmitt, L.H. 1975. Trans. R. Soc. S. Aust. 99, 35-38           Thomas, I.M. & Delroy, L.B. 1969. Trans. R. Soc. S. Aust. 95, 143-145           Wood Jones, F. 1923. Trans. Proc. R. Soc. S. Aust. 47, 82-94           Bonnin, J.M. & Angove, R.C. 1980. S. Aust. Orn. 28, 104-106           Andrews, C.W. 1909. Proc. Zool. Soc. London 1909, 101-103           Wood Jones, F. 1910. Coral and atolls Lovell, Reeve & Co, London           Fenner, T.L. 1989. (Dept. Primary Industries and Fisheries, Darwin). In litt. to I. Abbott, 11.10.89           Queensland Museum mammal database (S. Van Dyke, in litt. to A.A. Burbidge 1990)           Roche, D. 1989. Geo 11, 68-77
244 245 246 247 248 250 251 252 253 254 255 256 257 258 259	Wood Jones, F. 1922. Trans. Proc. R. Soc. S. Aust. 46, 181-193           Eckhert, J. 1971. Emu 71, 61-64           Osborne, T. G.B. 1925. Trans. Proc. R. Soc. S. Aust. 49, 276-289.           Eckhert, J. 1970. S. Aust. Orn. 25, 201-205           Paton, D. 1973. S. Aust. Orn. 26, 77-84           Mitchell, F.J. & Behmdt, A.C. 1949. Rec. S. Aust. Mus. 9, 167-179           Schmitt, L.H. 1975. Trans. Proc. R. Soc. S. Aust. 99, 35-38           Thomas, I.M. & Delroy, L.B. 1969. Trans. R. Soc. S. Aust. 95, 143-145           Wood Jones, F. 1923. Trans. Proc. R. Soc. S. Aust. 47, 82-94           Bonnin, J.M. & Angove, R.C. 1980. S. Aust. Orn. 28, 104-106           Andrews, C.W. 1909. Proc. Zool. Soc. London 1909, 101-103           Wood Jones, F. 1910. Coral and atollsLovell, Reeve & Co, London           Fenner, T.L. 1989. (Dept. Primary Industries and Fisheries, Darwin). In litt. to I. Abbott, 11.10.89           Queensland Museum mammal database (S. Van Dyke, in litt. to A.A. Burbidge 1990)           Roche, D. 1989. Geo 11, 68-77           Elis, M. 1989. In litt. to A.A. Burbidge
244 245 246 247 248 250 251 252 253 254 255 256 257 258 259 260	Wood Jones, F. 1922. Trans. Proc. R. Soc. S. Aust. 46, 181-193           Eckhert, J. 1971. Emu 71, 61-64           Osborne, T. G.B. 1925. Trans. Proc. R. Soc. S. Aust. 49, 276-289.           Eckhert, J. 1970. S. Aust. Orn. 25, 201-205           Paton, D. 1973. S. Aust. Orn. 26, 77-84           Mitchell, F.J. & Behrndt, A.C. 1949. Rec. S. Aust. Mus. 9, 167-179           Schmitt, L.H. 1975. Trans. Proc. R. Soc. S. Aust. 99, 35-38           Thomas, I.M. & Delroy, L.B. 1969. Trans. R. Soc. S. Aust. 95, 143-145           Wood Jones, F. 1923. Trans. Proc. R. Soc. S. Aust. 47, 82-94           Bonnin, J.M. & Angove, R.C. 1980. S. Aust. 74, 82-94           Ponnin, J.M. & Angove, R.C. 1980. S. Aust. 47, 82-94           Ponnin, J.M. & Ingove, R.C. 1990. S. Aust. 47, 82-94           Queensland Museum mammal database (S. Van Dyle, in litt. to I. Abbott, 11.10.89           Queensland Museum mammal database (S. Van Dyle, in litt. to A.A. Burbidge 1990)           Roche, D. 1989. Geo 11, 68-77           Ellis, M. 1983. In litt. to A.A. Burbidge           Helms, R. 1902. J. Dep, Agr. W. Aust. 5(1), 33-55
244 245 246 247 248 250 251 252 253 254 255 255 256 257 258 259 260 261	Wood Jones, F. 1922. Trans. Proc. R. Soc. S. Aust. 46, 181-193           Eckhert, J. 1971. Emu 71, 61-64           Osborne, T.G.B. 1925. Trans. Proc. R. Soc. S. Aust. 49, 276-289.           Eckhert, J. 1970. S. Aust. Orn. 25, 201-205           Paton, D. 1973. S. Aust. Orn. 26, 77-84           Mitchell, F.J. & Behrndt, A.C. 1949. Rec. S. Aust. Mus. 9, 167-179           Schmitt, L.H. 1975. Trans. R. Soc. S. Aust. 99, 35-38           Thomas, I.M. & Delroy, L.B. 1969. Trans. R. Soc. S. Aust. 95, 143-145           Wood Jones, F. 1923. Trans. Proc. R. Soc. S. Aust. 47, 82-94           Bonnin, J.M. & Angove, R.C. 1980. S. Aust. Orn. 28, 104-106           Andrews, C.W. 1909. Proc. Zool. Soc. London 1909, 101-103           Wood Jones, F. 1989. (Dept. Primary Industries and Fisheries, Darwin). In litt to I. Abbott, 11.10.89           Queensland Museum mammal database (S. Van Dyke, in litt. to A.A. Burbidge 1990)           Roche, D. 1989. Geo 11, 68-77           Ellis, M. 1980. Init. tto A.A. Burbidge           Helms, R. 1902. J. Dep. Agr. W. Aust. 5(1), 33-55           Flannery, T. 1990. Aust. Nat. Hist. 23, 394-400
244 245 246 247 248 250 251 252 253 254 255 256 257 256 257 258 259 260 261 262	Wood Jones, F. 1922. Trans. Proc. R. Soc. S. Aust. 46, 181-193           Eckhert, J. 1971. Emu 71, 61-64           Osborne, T. G.B. 1925. Trans. Proc. R. Soc. S. Aust. 49, 276-289.           Eckhert, J. 1970. S. Aust. Orn. 25, 201-205           Paton, D. 1973. S. Aust. Orn. 26, 77-84           Mitchell, F.J. & Behmdt, A.C. 1949. Rev. S. Aust. Mus. 9, 167-179           Schmitt, L.H. 1975. Trans. Proc. R. Soc. S. Aust. 99, 35-38           Thomas, I.M. & Delroy, L.B. 1969. Trans. R. Soc. S. Aust. 95, 143-145           Wood Jones, F. 1923. Trans. Proc. R. Soc. S. Aust. 47, 82-94           Bonnin, J.M. & Angove, R.C. 1980. S. Aust. Orn. 28, 104-106           Andrews, C.W. 1909. Proc. Zool. Soc. London 1909, 101-103           Wood Jones, F. 1917. Trans. Proc. R. Soc. S. Aust. 47, 82-94           Bonnin, J.M. & Angove, R.C. 1980. S. Aust. Orn. 28, 104-106           Andrews, C.W. 1909. Proc. Zool. Soc. London 1909, 101-103           Wood Jones, F. 1910. Coral and atolisLovell, Reeve & Co, London           Fenner, T.L. 1989. (Dept. Primary Industries and Fisheries, Darwin). In litt. to I. Abbott, 11.10.89           Queensland Museum mammal database (S. Van Dyke, in litt. to A.A. Burbidge 1990)           Roche, D. 1989. Geo 11, 68-77           Elis, M. 1989. In litt. to A.A. Burbidge           Helms, R. 1902. J. Dep. Agr. W. Aust. 5(1), 33-55           Flannery, T. 1990. Aust. Nat. Hist. 23, 394-400           Sanders, A. & Harold, G. 1990. Shark Bay Mouse. Unp
244 245 246 247 248 249 250 251 252 253 254 255 256 257 258 259 260 261 262 263	Wood Jones, F. 1922. Trans. Proc. R. Soc. S. Aust. 46, 181-193           Eckhert, J. 1971. Emu 71, 61-64           Osborne, T. G.B. 1925. Trans. Proc. R. Soc. S. Aust. 49, 276-289.           Eckhert, J. 1970. S. Aust. Orn. 25, 201-205           Paton, D. 1973. S. Aust. Orn. 26, 77-84           Mitchell, F.J. & Behrndt, A.C. 1949. Rec. S. Aust. Mus. 9, 167-179           Schmitt, L.H. 1975. Trans. Proc. R. Soc. S. Aust. 99, 35-38           Thomas, I.M. & Delroy, L.B. 1969. Trans. R. Soc. S. Aust. 99, 35-34           Mod Jones, F. 1923. Trans. Proc. R. Soc. S. Aust. 92, 143-145           Wood Jones, F. 1923. Trans. Proc. R. Soc. S. Aust. 47, 82-94           Bonnin, J.M. & Angove, R.C. 1980. S. Aust. 70, 28, 104-106           Andrews, C.W. 1909. Proc. Zool. Soc. London 1909, 101-103           Wood Jones, F. 1910. Coral and atolis Lovell, Reeve & Co, London           Fenner, T.L. 1989. Dipt. Primary Industries and Fisheries, Darwin). In litt. to I. Abbott, 11.10.89           Queensland Museum marmal database (S. Van Dyke, in litt. to A.A. Burbidge 1990)           Roche, D. 1989. Geo 11, 68-77           Ellis, M. 1989. In litt. to A.A. Burbidge           Helms, R. 1902. J. Dep, Agr. W. Aust. 5(1), 33-55           Flannery, T. 1990. Aust. Nat. Hist. 23, 394-400           Sanders, A. & Harold, G. 1990. Shark Bay Mouse. Unpub. rept. to World Wide Fund for Nature Australia           Atkinson, I.A.E. 1985. The spread of commensal species of Rattus to oceanic islands and their effects on
244 245 246 247 248 250 251 252 253 254 255 256 257 258 259 260 261 262 263 264	Wood Jones, F. 1922. Trans. Proc. R. Soc. S. Aust. 46, 181-193           Eckhert, J. 1971. Emu 71, 61-64           Osborne, T. G.B. 1925. Trans. Proc. R. Soc. S. Aust. 49, 276-289.           Eckhert, J. 1970. S. Aust. Orn. 26, 77-84           Mitchell, F.J. & Behrndt, A.C. 1949. Rec. S. Aust. Mus. 9, 167-179           Schmitt, L.H. 1975. Trans. R. Soc. S. Aust. Mus. 9, 167-179           Schmitt, L.H. 1975. Trans. R. Soc. S. Aust. 95, 143-145           Wood Jones, F. 1923. Trans. Proc. R. Soc. S. Aust. 95, 143-145           Wood Jones, F. 1923. Trans. Proc. R. Soc. S. Aust. 47, 82-94           Bonnin, J.M. & Angove, R.C. 1980. S. Aust. 74, 82-94           Wood Jones, F. 1910. Coral and atolls Lovell, Reeve & Co, London           Fenner, T.L. 1989. (Dept. Primary Industries and Fisheries, Darwin). In litt. to I. Abbott, 11.10.89           Queensland Museum mammal database (S. Van Dyke, in litt. to A.A. Burbidge 1990)           Roche, D. 1989. Geo 11, 68-77           Ellis, M. 1980. In litt. to A.A. Burbidge           Helms, R. 1902. J. Dep, Agr. W. Aust. 5(1), 33-55           Flannery, T. 1990. Aust. Nat. Hist. 23, 394-400           Sanders, A. & Harold, G. 1990. Shark Bay Mouse. Unpub. rept. to World Wide Fund for Nature Australia           Atkinson, I.A.E. 1985. The spread of commensal species of Rattus to oceanic islands and their effects on island avifaunas. In: ICBP Tech. Pub. 3, 35-81
244 245 246 247 248 250 251 252 253 254 255 256 257 258 259 260 261 262 261 262 263 264 265	Wood Jones, F. 1922. Trans. Proc. R. Soc. S. Aust. 46, 181-193           Eckhert, J. 1971. Emu 71, 61-64           Osborne, T. G.B. 1925. Trans. Proc. R. Soc. S. Aust. 49, 276-289.           Eckhert, J. 1970. S. Aust. Orn. 25, 201-205           Paton, D. 1973. S. Aust. Orn. 26, 77-84           Mitchell, F.J. & Behrndt, A.C. 1949. Rec. S. Aust. Mus. 9, 167-179           Schmitt, L.H. 1975. Trans. Proc. R. Soc. S. Aust. 99, 35-38           Thomas, I.M. & Delroy, L.B. 1969. Trans. R. Soc. S. Aust. 99, 35-34           Mod Jones, F. 1923. Trans. Proc. R. Soc. S. Aust. 92, 143-145           Wood Jones, F. 1923. Trans. Proc. R. Soc. S. Aust. 47, 82-94           Bonnin, J.M. & Angove, R.C. 1980. S. Aust. 70, 28, 104-106           Andrews, C.W. 1909. Proc. Zool. Soc. London 1909, 101-103           Wood Jones, F. 1910. Coral and atolis Lovell, Reeve & Co, London           Fenner, T.L. 1989. Dipt. Primary Industries and Fisheries, Darwin). In litt. to I. Abbott, 11.10.89           Queensland Museum marmal database (S. Van Dyke, in litt. to A.A. Burbidge 1990)           Roche, D. 1989. Geo 11, 68-77           Ellis, M. 1989. In litt. to A.A. Burbidge           Helms, R. 1902. J. Dep, Agr. W. Aust. 5(1), 33-55           Flannery, T. 1990. Aust. Nat. Hist. 23, 394-400           Sanders, A. & Harold, G. 1990. Shark Bay Mouse. Unpub. rept. to World Wide Fund for Nature Australia           Atkinson, I.A.E. 1985. The spread of commensal species of Rattus to oceanic islands and their effects on
244 245 246 247 248 250 251 252 255 256 257 258 255 256 257 258 260 261 262 263 264 265 266	Wood Jones, F. 1922. Trans. Proc. R. Soc. S. Aust. 46, 181-193           Eckhert, J. 1971. Emu 71, 61-64           Osborne, T. G.B. 1925. Trans. Proc. R. Soc. S. Aust. 49, 276-289.           Eckhert, J. 1970. S. Aust. Orn. 25, 201-205           Paton, D. 1973. S. Aust. Orn. 26, 77-84           Mitchell, F.J. & Behrndt, A.C. 1949. Rec. S. Aust. Mus. 9, 167-179           Schmitt, L.H. 1975. Trans. Proc. R. Soc. S. Aust. 99, 35-38           Thomas, I.M. & Delroy, L.B. 1969. Trans. R. Soc. S. Aust. 95, 143-145           Wood Jones, F. 1923. Trans. Proc. R. Soc. S. Aust. 47, 82-94           Bonnin, J.M. & Angove, R.C. 1980. S. Aust. 47, 82-94           Bonnin, J.M. & Angove, R.C. 1980. S. Aust. 47, 82-94           Bonnin, J.M. & Ingue, Troc. R. Soc. S. Aust. 47, 82-94           Bonnin, J.M. & Ingue, Proc. Zool. Soc. London 1909, 101-103           Wood Jones, F. 1910. Coral and atolis Lovell, Reeve & Co, London           Fenner, T. L 1989. (Dept. Primary Industries and Fisheries, Darwin). In litt. to I. Abbott, 11.10.89           Queensland Museum marmal database (S. Van Dyke, in litt. to A.A. Burbidge 1990)           Roche, D. 1989. Geo 11, 68-77           Eliis, M. 1989. In litt. to A.A. Burbidge           Helms, R. 1902. J. Dep. Agr. W. Aust. 5(1), 33-55           Flannery, T. 1990. Aust. Nat. Hist. 23, 394-400           Sanders, A. & Harold, G. 1990. Shark Bay Mouse. Unpub. rept. to World Wide Fund for Nature Australia           Atkinson, I.A.E. 1985.
244 245 246 247 248 249 250 251 252 253 254 255 256 257 258 259 260 261 262 263 264 265 266 266 266	Wood Jones, F. 1922. Trans. Proc. R. Soc. S. Aust. 46, 181-193         Eckhert, J. 1971. Emu 71, 61-64         Osborne, T. G.B. 1925. Trans. Proc. R. Soc. S. Aust. 49, 276-289.         Eckhert, J. 1970. S. Aust. Orn. 25, 201-205         Paton, D. 1973. S. Aust. Orn. 26, 77-84         Mitchell, F.J. & Behmdt, A.C. 1949. Rec. S. Aust. Mus. 9, 167-179         Schmitt, L.H. 1975. Trans. R. Soc. S. Aust. 99, 35-38         Thomas, I.M. & Delroy, L.B. 1969. Trans. R. Soc. S. Aust. 45, 143-145         Wood Jones, F. 1923. Trans. Proc. R. Soc. S. Aust. 47, 82-94         Bonnin, J.M. & Angove, R.C. 1980. S. Aust. Orn. 28, 104-106         Andrews, C.W. 1909. Proc. 2001. Soc. London 1909, 101-103         Wood Jones, F. 1923. Trans. Proc. R. Soc. S. Aust. 47, 82-94         Bonnin, J.M. & Angove, R.C. 1980. S. Aust. Orn. 28, 104-106         Andrews, C.W. 1909. Proc. 2001. Soc. London 1909, 101-103         Wood Jones, F. 1910. Coral and atolisLovell, Reeve & C.O. London         Fenner, T.L. 1989. (Dept. Primary Industries and Fisheries, Darwin). In litt. to I. Abbott, 11.10.89         Queensland Museum mammal database (S. Van Dyke, in litt. to A.A. Burbidge 1990)         Roche, D. 1989. Geo II, 168-77         Ellis, M. 1989. In litt. to A.A. Burbidge         Helms, R. 1902. J. Dep, Agr. W. Aust. 5(1), 33-55         Flannery, T. 1990. Aust. Nett. 23, 394-400         Sanders, A. & Harold, G. 1990. Shark Bay Mouse. Unpub. rept. to World Wide Fund for Nature Au
244 245 246 247 248 249 250 251 252 253 254 255 256 255 256 257 258 259 260 261 262 263 262 263 264 265 266 265 266 267 268	Wood Jones, F. 1922. Trans. Proc. R. Soc. S. Aust. 46, 181-193           Eckhert, J. 1971. Emu 71, 61-64           Osborne, T. G.B. 1925. Trans. Proc. R. Soc. S. Aust. 49, 276-289.           Eckhert, J. 1970. S. Aust. Orn. 25, 201-205           Paton, D. 1973. S. Aust. Orn. 26, 77-84           Mitchell, F.J. & Behmdt, A.C. 1949. Rev. S. Aust. Mus. 9, 167-179           Schmitt, L.H. 1975. Trans. Roc. S. Aust. 99, 35-38           Thomas, I.M. & Delroy, L.B. 1969. Trans. R. Soc. S. Aust. 95, 143-145           Wood Jones, F. 1923. Trans. Proc. R. Soc. S. Aust. 47, 82-94           Bonnin, J.M. & Angove, R.C. 1980. S. Aust. Orn. 28, 104-106           Andrews, C.W. 1909. Proc. Zool. Soc. London 1909, 101-103           Wood Jones, F. 1912. Toral and atolisLovell, Reeve & Co, London           Fenner, T.L. 1989. (Dept. Primary Industries and Fisheries, Darwin). In litt. to I. Abbott, 11.10.89           Queensland Museum mammal database (S. Van Dyke, in litt. to A.A. Burbidge 1990)           Roche, D. 1989. Geo II, 168-77           Ellis, M. 1989. In litt. to A.A. Burbidge           Helms, R. 1902. J. Dep, Agr. W. Aust. 5(1), 33-55           Flannery, T. 1990. Aust. Nat. Hist. 23, 394-400           Sanders, A. & Haroid, G. 1990. Shark Bay Mouse. Unpub. rept. to World Wide Fund for Nature Australia           Atkinson, I.A.E. 1985. The spread of commensal species of Ratus to oceanic islands and their effects on island avifaunas. In: ICBP Tech. Pub. 3, 35-81           Oliver, G. 1990. CALL
244 245 246 247 247 252 252 252 253 254 255 256 257 258 259 260 261 262 263 264 265 266 265 266 265 266 265 268 269	Wood Jones, F. 1922. Trans. Proc. R. Soc. S. Aust. 46, 181-193           Eckhert, J. 1971. Emu 71, 61-64           Osborne, T. G.B. 1925. Trans. Proc. R. Soc. S. Aust. 49, 276-289.           Eckhert, J. 1970. S. Aust. Om. 25, 201-205           Paton, D. 1973. S. Aust. Om. 26, 77-84           Mitchell, F.J. & Behmdt, A.C. 1949. Rec. S. Aust. Mus. 9, 167-179           Schmitt, L.H. 1975. Trans. R. Soc. S. Aust. 99, 35-38           Thomas, I.M. & Delroy, L.B. 1969. Trans. R. Soc. S. Aust. 47, 82-94           Bonnin, J.M. & Angove, R.C. 1980. S. Aust. Om. 28, 104-106           Andrews, C.W. 1909. Proc. Zool. Soc. London 1909, 101-103           Wood Jones, F. 1912. Trans. Inco. R. Oc. C. London           Fenner, T.L. 1989. (Dept. Primary Industries and Fisheries, Darwin). In litt. to I. Abbott, 11.10.89           Queensland Museum mamal database (S. Van Dyke, in litt. to A.A. Burbidge 1990)           Roche, D. 1989. Geot 11, 68-77           Ellis, M. 1989. In litt. to A.A. Burbidge           Helms, R. 1902. J. Dep, Agr. W. Aust. 5(1), 33-55           Flannery, T. 1990. Aust. Nat. Hist. 23, 394-400           Sanders, A. & Harold, G. 1990. Shark Bay Mouse. Unpub. rept. to World Wide Fund for Nature Australia           Atkinson, I.A.E. 1985. The spread of commensal species of Rattus to oceanic islands and their effects on island avifaunas. In: ICBP Tech. Pub. 3, 35-81           Oliver, G. 1990. CALM File 026646F3102           Morris, K.D. 1990. CALM File 026646F3102      <
244 245 246 247 247 248 249 250 251 252 255 256 257 256 257 260 261 262 263 264 262 263 264 262 266 266 267 266 266 267 268 270	Wood Jones, F. 1922. Trans. Proc. R. Soc. S. Aust. 46, 181-193           Eckhert, J. 1971. Emu 71, 61-64           Osborne, T. G.B. 1925. Trans. Proc. R. Soc. S. Aust. 49, 276-289.           Eckhert, J. 1970. S. Aust. Orn. 25, 201-205           Paton, D. 1973. S. Aust. Orn. 25, 201-205           Paton, D. 1973. S. Aust. Orn. 26, 77-84           Mitchell, F.J. & Behmdi, A.C. 1949. Rec. S. Aust. Mus. 9, 167-179           Schmitt, L.H. 1975. Trans. R. Soc. S. Aust. 99, 35-38           Thomas, I.M. & Delroy, L.B. 1969. Trans. R. Soc. S. Aust. 99, 143-145           Wood Jones, F. 1923. Trans. Proc. R. Soc. S. Aust. 47, 82-94           Bonnin, J.M. & Angove, R.C. 1980. S. Aust. Orn. 28, 104-106           Andrews, C.W. 1909. Proc. Zool. Soc. London 1909, 101-103           Wood Jones, F. 1910. Coral and atolis. Lovell, Reve & Co, London           Fenner, T.L. 1989. (Dept. Primary Industries and Fisheries, Darwin). In litt. to I. Abbott, 11.10.89           Queensland Museum marmal database (S. Van Dyke, in litt. to A.A. Burbidge 1990)           Roche, D. 1989. Geo 11, 68-77           Ellis, M. 1989. In litt. to A.A. Burbidge           Helms, R. 1902. J. Dep. Agr. W. Aust. 5(1), 33-55           Flannery, T. 1990. Aust. Nat. Hist. 23, 394-400           Sanders, A. & Harold, G. 1990. Shark Bay Mouse. Unpub. rept. to World Wide Fund for Nature Australia           Atkinson, I.A.E. 1985. The spread of commensal species of Rattus to oceanic islands and their effects on island avifaunas. In: ICB
244 245 246 247 247 250 253 254 255 256 255 256 257 258 260 261 262 263 264 263 264 265 266 267 268 266 267 268 267 268 267 268 267 270 271	Wood Jones, F. 1922. Trans. Proc. R. Soc. S. Aust. 46, 181-193           Eckhert, J. 1971. Ermu 71, 61-64           Osborne, T. CB. 1925. Trans. Proc. R. Soc. S. Aust. 49, 276-289.           Eckhert, J. 1970. S. Aust. Orn. 26, 77-84           Mitchell, F.J. & Behmdt, A.C. 1949. Rec. S. Aust. Mus. 9, 167-179           Schmitt, L.H. 1975. Trans. R. Soc. S. Aust. Mus. 9, 167-179           Schmitt, L.M. 1975. Trans. R. Soc. S. Aust. 93, 35-38           Thomas, I.M. & Delroy, L.B. 1969. Trans. R. Soc. S. Aust. 95, 143-145           Wood Jones, F. 1923. Trans. Proc. R. Soc. S. Aust. 47, 82-94           Bonnin, J.M. & Angove, R.C. 1980. S. Aust. 70, 29, 104-106           Andrews, C.W. 1909. Proc. Zool. Soc. London 1909. 101-103           Wood Jones, F. 1910. Coral and atolls Lovell, Reeve & Co, London           Queensland Museum ammand database (S. Van Dyke, in litt. to 1. Abbott, 11.10.89           Queensland Museum ammand database (S. Van Dyke, in litt. to A.A. Burbidge 1990)           Roche, D. 1989. Geot 11, 68-77           Ellis, M. 1989. In litt. to A.A. Burbidge           Helms, R. 1902. J. Dep, Agr. W. Aust. 5(1), 33-55           Flannery, T. 1990. Aust. Nat. Hist. 23, 394-400           Sanders, A. & Harold, G. 1990. Shark Bay Mouse. Unpub. rept. to World Wide Fund for Nature Australia           Alkinson, I.A.E. 1985. The spread of commensal species of Raitus to oceanic islands and their effects on island avifaunas. In: ICBP Tech. Pub. 3, 35-81           Oliver, G. 1990. CAL
244 245 246 247 247 248 249 250 251 252 255 256 257 256 257 260 261 262 263 264 262 263 264 262 266 266 267 266 266 267 268 270	Wood Jones, F. 1922. Trans. Proc. R. Soc. S. Aust. 46, 181-193           Eckhert, J. 1971. Emu 71, 61-64           Osborne, T. G.B. 1925. Trans. Proc. R. Soc. S. Aust. 49, 276-289.           Eckhert, J. 1970. S. Aust. Orn. 25, 201-205           Paton, D. 1973. S. Aust. Orn. 25, 201-205           Paton, D. 1973. S. Aust. Orn. 26, 77-84           Mitchell, F.J. & Behmdi, A.C. 1949. Rec. S. Aust. Mus. 9, 167-179           Schmitt, L.H. 1975. Trans. R. Soc. S. Aust. 99, 35-38           Thomas, I.M. & Delroy, L.B. 1969. Trans. R. Soc. S. Aust. 99, 143-145           Wood Jones, F. 1923. Trans. Proc. R. Soc. S. Aust. 47, 82-94           Bonnin, J.M. & Angove, R.C. 1980. S. Aust. Orn. 28, 104-106           Andrews, C.W. 1909. Proc. Zool. Soc. London 1909, 101-103           Wood Jones, F. 1910. Coral and atolis. Lovell, Reve & Co, London           Fenner, T.L. 1989. (Dept. Primary Industries and Fisheries, Darwin). In litt. to I. Abbott, 11.10.89           Queensland Museum marmal database (S. Van Dyke, in litt. to A.A. Burbidge 1990)           Roche, D. 1989. Geo 11, 68-77           Ellis, M. 1989. In litt. to A.A. Burbidge           Helms, R. 1902. J. Dep. Agr. W. Aust. 5(1), 33-55           Flannery, T. 1990. Aust. Nat. Hist. 23, 394-400           Sanders, A. & Harold, G. 1990. Shark Bay Mouse. Unpub. rept. to World Wide Fund for Nature Australia           Atkinson, I.A.E. 1985. The spread of commensal species of Rattus to oceanic islands and their effects on island avifaunas. In: ICB

273 Brothers, N. & Pemberton, D. 1990. Aust. Wildl. Res. 17, 563-569 274 Kennedy, M. (ed) 1992. Action plan for Australian Marsupials & Monotremes. IUCN, Gland, Switzerland. 275 Johnson, K.A. et al. in press. Biological survey of the Sir Edward Pellew Islands in the Northern Territory. Technical Report, Conservation commission of the NT 276 Northern Territory Museum printout. K.A. Johnson, in litt. to A.A. Burbidge, 1990 277 Johnson, K.A. 1991. In litt. to A.A.Burbidge 278 Johnson, K.A. 1989. In litt. to A.A. Burbidge 279 Gates, J. & Hoyle, P. 1990. Aust. Nat. Hist. 23, 315-321 280 Shaughnessy, P.D. & Cheal, A.J. 1991. Survey report to CALM, February 1991 281 Gales, N.J. & Cheal, A.J. 1991. Survey Report to CALM, April 1991 282 Walsh, B. 1991, In litt, to K.A. Johnson, copied to A.A. Burbidge 283 Copley, P. 1991. Pers. comm. to A.A. Burbidge 284 Woinarski, J. 1991. In litt. to A.A. Burbidge 285 Gales, N.J. 1991. NZ Fur Seals and oil: an overview of assessment, treatment, toxic effects and survivorship. The 1991 Sanko Harvest oil spill. Report to CALM 286 Coughran, D.K. 1991. In litt. to A.A. Burbidge 287 Burbidge, A.A. 1991. CALM Houtman Abrolhos file Owens, R. Pers. comm. to A.A. Burbidge, 1991 289 Murray-Smith, S. (ed) 1987. Mission to the islands: the missionary voyages of Canon Marcus Brownrigg, 1872-1885. Foot & Playsted, Launceston 290 Stanley, K.M. 1991. Guiding lights: Tasmania's lighthouses and lighthousemen. St David's Park Publishing, Hobart 291 Plomley, N.J.B. (ed) 1966. Friendly mission: the Tasmanian journals and papers of George Augustus Robinson 1829-1834. Tasmanian Historical Research Ass., Hobart 292 Weidenhofer, M. 1977. Maria Island, a Tasmanian eden. Darlington Press, Hobart 293 Pye, T. 1991. The New Holland Mouse (Pseudomys novaehollandiae) (Rodentia: Muridae) in Tasmania: a field study. Wildl. Res. 18, 521-531 294 McDonald, K. 1991. In litt. to A.A. Burbidge Thorsborne, A. & Thorsborne, M. 1987. The land time forgot: Hinchinbrook Island. Weldons Pty Ltd, McMahons Point, NSW 296 Menkhorst, P. 1991. In litt. to A.A. Burbidge 297 Martin, R.W. 1989. Draft management plan for the conservation of the koala in Victoria. Arthur Rylah Institute Tech. Rept. Ser. No. 99. Dept Conservation, Forests & Lands 298 Nelson, L. et al. 1992. Recovery Plan for the Brush-tailed Bettong. Dept Env. & Plan., South Aust. 299 Burbidge, A.A. et al. 1982. The wildlife of Salisbury Island, Archipelago of the Recherche, Western Australia. Department of Fisheries and Wildlife, Perth. (unpublished repor 300 Morris, K. et al. 1991. Landscope 7, 28-33 301 Rounsevell, D.E. et al. 1991. Wildlife Research 18, 699-717 302 Parnaby, H.E. 1987. Proc. Linn. Soc. N.S.W. 109, 153-174 303 Holthouse, H. 1976. Ships in the coral. MacMillan, Melbourne 304 Haddon, A.C. 1912. Reports of the Cambridge Anthropological expedition to Torres Straits. Vol 4, Arts and crafts. University Press, Cambridge 305 Ramsay, E.P. 1878. Proc. Linn. Soc. NSW 2, 7-15 306 Heatwole, H. et al. 1981. Community ecology of a coral cay: a study of One-Tree Island, Great Barrier Reef. Junk, The Hague 307 West, M. 1986. Bathurst and Melville Islands. In: Dutton, G. (ed), The book of Australian islands. MacMillan, Melbourne. pp 135-142 308 Flinders, M. 1814. A voyage to Terra Australis. G. & W. Nichol, London 309 Hall, L. 1992. Hinchinbrook: wilderness island off the Queensland coast. Aust. Geogr. 25, 32-53 310 Rounsevell, D. 1992. In litt. to A.A. Burbidge 311 Chimimba, C.T. & Kitchener, D.J. (1991), Rec. W. Aust, Mus. 15, 203-265 312 Summers, S. 1991. Maria Island Management. Proc. 5th Australasian Seminar on National Parks and Wildlife Manage., Hobart 313 Hocking, G.J. 1991. To cull or not to cull - macropod management, Maria Island. Proc. 5th Australasian Seminar on National Parks and Wildlife Manage., Hobart 314 Vanderkamp, J. 1992. In litt. to I. Abbott 315 Coughran, D. 1992. CALM file 028534F3102 316 Steer, G. 1992. Brumby: horse on the run. Australian Geographic 26, 86-101 317 McDonald, K. 1992. In litt. to A.A. Burbidge 318 Fullagar, P.J. & van Tets, G.F. 1976. W.A. Nat. 13, 136-141 319 Whisson, L. & Morris, K.D. 1992. The status and conservation of the Western Mouse (Pseudomys occidentalis), April 1992. Progress Report No. 4 to WWF Australia 320 Whisson, L. 1992. Pers. comm. to I. Abbott 321 Tidemann, C.R. 1989. Survey of the terrestrial mammals on Christmas Island (Indian Ocean). Consultancy final report to ANPWS, Canberra 322 Fensham, R.J. & Woinarski, J.C.Z. 1992. Yawulama: the ecology of monsoon forest on the Tiwi Islands, Northern Territory. Rept to the Nat Rainforest Cons Prog 323 Rounsevell, D.E. 1992. In litt. to I. Abbott 324 Lempriere, T.J. 1827. Personal diary. The Allport Library and Museum of Fine Arts, Hobart Wakefield, N.A. 1962. Birds of Maria Island. Rept for the Animals and Birds Protection Board, Hobart 325 326 Temple-Smith, P. 1968. Avifauna. In: Report of the expedition to Maria Island. Tasmanian University Biological Society, Hobart 327 Green, R.H. 1969. Visit to Maria Island. Report for the Animals and Birds Protection Board, Hobart 328 Millege, D. 1970. Bird life on Maria Island. Tasmanian Tramp 19, 28-32 329 Binns, D. & Copson, G. 1992. Australian Ranger No. 24, 39-40 330 Kennedy, M. (compiler) 1992. Australasian marsupials and monotremes: An action plan for their conservation. IUCN, Gland, Switzerland 331 Dobbie, W.R. et al. 1992. Management of vertebrate pests: feral horses. DPIE, Canberra 332 Montague, P.D. 1914. Proc. Zool. Soc. London 2, 491-1077 333 Start, Tony & McKenzie, Norm. 1992. Landscope 334 335 Wilson, G., Dexter, N., O'Brien, P. and Bomford, M. 1992. Pest animals in Australia, A survey of introduced wild mammals. Bureau of Rural Resources & Kangaroo P 336 Lynam, A.J. 1987. Inbreeding and juvenile disperal in insular populations of two dasyurid marsupial; the dibbler, Parantechinus apicalis.... Hons thesis, UWA 337 338 Butler, W.H. 1987. Burrup Peninsula fauna survey. Woodside petroleum Pty Plt, unpublished report. 340 Baynes, A. 1990. The mammals of Shark Bay. In: Berry, P.F. et al. Research in Shark Bay. Rept of the France-Australe Bicentenary Expedition Committee. WA Museum

341 Northern Territory News 18 December 1993 342 Myroniuk, P., Grusovin, J. and Thompson, R. 1993. Mammal survey of Sunday Island, Victoria. Victorian Naturalist 110, 165-169 343 Norris, K.C., Gilmore, A.M. & Menkhorst, P.W. 1979, Vertebrate fauna of south Giopsland, Victoria, Memoirs of the National Museum of Victoria No. 40 344 McGregor, A. 1994. In litt. to A.A. Burbidge 345 ANCA 1994. Christmas Island National Park. Plan of management. Australian Nature Conservation Agency, Canberra. 346 McGregor, Alistair. 1994. Pers. comm. to AA Burbidge 347 Walker, J. 1892. Ibis 4, 254-261. 348 Ramsey, D.S.L. and Engeman, R.M. 1994. Wildlife Research 21, 107-14 349 Barker, R.D. and Caughley, G. 1994. Australian Mammalogy 17, 73-83 350 McKenzie, N.L., Fontanini, L., Lindus, N. & Williams, M.R. 1995. Biological inventory of Koolan Island, Western Australia. 2. Zoological Notes. Rec. West. Aust. Aust. 17, 249 351 CALM file 033210F3809, Recovery Team minutes 27 July 1994 352 Woinarski, J. in litt to ANCA 15 August 1994 (copied to AA Burbidge). Also in Northern Territory News 17 September 1994. 353 CALM Varanus Island file 354 CALM Barrow Island file 355 Burbidge, A.A., Blyth, J.D., Fuller, P.J., Kendrick, P.G., Stanley, F.J. and Smith, L.E. (2000). The terrestrial vertebrate fauna of the Montebello Islands, Western Australia. CA CALM Pilbara Region records 356 357 Shaughnessy, P.D., Gales, N.J., Dennis, T.E. & Goldsworthy, S.D. 1994. Wildl. Res. 21, 667-95. 358 Roberts, P.E. 1957. Emu 57, 303-10. 359 Burbidge, A.A. (in press). A review of Montebello Renewal. Conservation Science Western Australia 360 Catterall, C.P. 1993, Mem. Q. Mus. 33, 54 361 Palmer, C., Woinarski, J.C.Z., Fisher, A., Southgate, R. & Masters, P. 1996. In Wildlife of the Wessel Islands, ed Woinarski & Fisher, PWCNT Tech Rep No. 60. 362 Southgate, R. et al. 1996. Wildlife Research 23(6), 647-64. 363 Shaughnessy, P.D., Stirling, I and Dennis, T.E. 1996. Wildlife Research 23(6), 697-709. 364 Woinarski, J.C.Z., Woolley, P.A. & Van Dyck, S. 1996. Australian Mammalogy 19, 27-29. 365 Pickering, J. and Norris, C. 1996. Australian Mammalogy 19, 19-25 366 Brisbane Courier Mail, 20.3.97 367 Burbidge, A.A. and Morris, K.D. 2002. Introduced mammal eradications for nature conservation on Western Australian islands: a review. In: Veitch, C. R.; Clout, M. N. (eds) 368 Ripples, Issue 11, Autumn 1998, p. 2 (Australian Platypus Conservancy) 369 Earthwatch Institute Australian Bulletin June - July 1998 370 Stokes, J.L. 1846. Discoveries in Australia. Vol. 2, 213. T. & W. Boone, London 371 Moro, D. 2002. Translocation of captive-bred dibblers Parantechinus apicalis (Marsupialalia: Dasyuridae) to Escape Island, Western Australia. Biological Conservation 111, 5 372 The Augusta Margaret River Mail, 2 December 1998 373 Cooper, R. 1997. Shark Bay legends. Rawlhouse Publishing PL, West Perth 374 Williams, C. 1999. Email to AA Burbidge 375 Dixon, J.M. & Huxley, L. Eds. 1985. Donald Thomson's mammals and fishes of Northern Australia. Nelson, Melbourne 376 Steele, J.G. 1972. The explorers of the Moreton Bay District 1730-1880. University of Queensland Press, St Lucia. 377 Algar, D., Burbidge, A.A. and Angus, G.J. 2002. Cat Eradication on Hermite Island, Montebello Islands, Western Australia. In: Veitch, C. R.; Clout, M. N. (eds) Turning the tic 378 Moro, Dorian. in litt to AAB 22 May 2001, on CALM reserve file 379 Grant Watson, E.L. 1968, Journey under the southern stars, Abelard-Schuman, London, 380 Morris, K.D., Speldewinde, P. and Orell, P. 2000. Djoongari (Shark Bay mouse) recovery plan, 1992-2001 - 3rd edition 381 Morris, K.D. 2002. The eradication of the black rat (Rattus rattus) on Barrow and Adjacent islands off the north-west coast of Western Australia. In: Veitch, C. R.; Clout, M. N 382 Moro, D. 1997. Removal of a feral cat from Serrurier Island. The Western Australian Naturalist 18, 153-156 383 Kendrick, P. 1999. Thevenard Island Mouse Recovery Team : annual report, 1998. Department of Conservation and Land Management. Unpublished. 384 Start, T., Burbidge, A., McKenzie, N. and Palmer, C. (2007). The status of mammals in the north Kimberley, Western Australia. Australian Mammalogy 29, 1-16. 385 Cooper, N.K., Aplin, K.P. & Adams, M. 2000. A new species of false antechinus (Marsupialia: Dasyuromorphia: Dasyuridae) from the Pilbara region, Western Australia. Recc 386 McKenzie, N.L. Bat specimen and echolocation collection. CALM Wildlife Research Centre 387 Strahan, R. (ed) 1995. The mammals of Australia. Reed Books, Chatswood, NSW 388 Langford, D. and Burbidge, A.A. 2001. Translocation of mala from the Tanami Desert, Northern Territory to Trimouille Island, Western Australia. Australian Mammalogy 23, 3 389 Morris, K.D., Burbidge, A.A., Drew, M. and Kregor, K. 2002. Mammal monitoring Barrow Island Nature Reserve October 2002. Unpublished report. 390 Start, A.N. and McKenzie, N.L. 1992. Conservation values of islands in Exmouth Gulf. Unpublished report. 391 Sellick, D. (compiler) 1977. First impressions. Albany 1791-1901. Western Australian Museum, Perth. 392 de Tores, P., Hayward, M.W., Dillon, M.J. and Brazell, R.I. (submitted). Review of the distibution, causes for the decline and recommendations for management of the quokk CALM West Kimberley District records 393 394 Onus, M.L., Algar, D., Brazell, R.I., Withnell, G.B. and Hamilton, N. (2003). Assessment of feral cat status on Garden Island: a report to the Department of Defence (HMAS S 395 CALM Warren Region records

ISLAND	AREA De (ha) La		Decimal ARCHIPELAGO/GROUP	LAND STATUS	CALM Region	JOINED?	NATIVE MAMMAL	EXOTIC MAMMAL	REFERENCES	STATUS/COMMENTS
Beacon"			115.5694 Lowendal Islands	Nature Reserve 33902	Pilbara	no		Mus domesticus	356	spread from Varanus, eradicated 1994-97
Adele			123.1561	Nature Reserve A44675	Kimberley	no		Rattus exulans	20, 21, 347, 387	introduced via Indonesian fishing boats? CALM Broome office attempted eradication in November 2004. Failed: rats still present in 2006.
Ah Chong	22 -2	0.5239	115.5433 Montebello Islands	Conservation Park A42196	Pilbara	no		Rattus rattus	355, 359	eradicated 1996
Alpha			115.5225 Montebello Islands	Conservation Park A42196	Pilbara	no	Hydromys chrysogaster		355	extinct
Alpha			115.5225 Montebello Islands	Conservation Park A42196	Pilbara	no		Rattus rattus	355, 359	eradicated 1996, reinvaded from Hermite, eradicated again 2001
Angel			116.8064 Dampier Archipelago	Nature Reserve 36915	Pilbara	no	Rattus tunneyi		3, 216	
Angel			116.8064 Dampier Archipelago	Nature Reserve 36914	Pilbara	no		Felis catus	216	natural spread, eradicated
Angel			116.8064 Dampier Archipelago	Nature Reserve 36915	Pilbara	no		Vulpes vulpes	216, 356	natural spread, eradicated 1989/90
Bald	809 -3	4.9172	118.4642	Nature Reserve A25869	South Coas	t no	Rattus fuscipes		3	probably erronious, single specimen 1967, probably collected on adjacent mainland, not colleted on later surveys, eg, Tony Friend 2004
Bald	809 -3	4.9172	118.4642	Nature Reserve A25869	South Coas	t no	Setonix brachyurus		3, 189	
Bald	809 -3	4.9172	118.4642	Nature Reserve A25869	South Coas	t no		Ovis aries	189	now absent
Bald	809 -3	4.9172	118.4642	Nature Reserve A25869	South Coas	t no		Sus scrofa	3	WAM M6021, 20-30 ft above sea level, 14/12/1963, possibly food for sealers in 19th Century, now not present
Barrow			115.4000 "Barrow"	Nature Reserve A11648; Petroleum lease under Petroleum Act	Pilbara	no	Bettongia lesueur		3, 14, 25, 387	
Barrow			115.4000 "Barrow"	Nature Reserve A11648; Petroleum lease under Petroleum Act	Pilbara	no	Hydromys chrysogaster		3, 21, 25, 387	
Barrow			115.4000 "Barrow"	Nature Reserve A11648; Petroleum lease under Petroleum Act	Pilbara	no	Isoodon auratus		3, 25	
Barrow			115.4000 "Barrow"	Nature Reserve A11648; Petroleum lease under Petroleum Act	Pilbara	no	Lagorchestes conspicillatus		3, 14, 25, 387	subspecies conspicillatus
Barrow			115.4000 "Barrow"	Nature Reserve A11648; Petroleum lease under Petroleum Act	Pilbara	no	Macropus robustus		14, 25, 387	subspecies isabellinus
Barrow			115.4000 "Barrow"	Nature Reserve A11648; Petroleum lease under Petroleum Act	Pilbara	no	Petrogale lateralis		25, 387	subspecies lateralis
Barrow			115.4000 "Barrow"	Nature Reserve A11648; Petroleum lease under Petroleum Act	Pilbara	no	Planigale sp.		14	
Barrow			115.4000 "Barrow"	Nature Reserve A11648; Petroleum lease under Petroleum Act	Pilbara	no	Pseudantechinus roryi		3, 25, 385	
Barrow			115.4000 "Barrow"	Nature Reserve A11648; Petroleum lease under Petroleum Act	Pilbara	no	Pseudomys nanus		3, 21, 25, 387	subspecies ferculinus
Barrow			115.4000 "Barrow"	Nature Reserve A11648; Petroleum lease under Petroleum Act	Pilbara	no	Taphozous georgianus		3, 25	
Barrow			115.4000 "Barrow"	Nature Reserve A11648; Petroleum lease under Petroleum Act	Pilbara	no	Trichosurus arnhemensis		3, 25	
Barrow			115.4000 "Barrow"	Nature Reserve A11648; Petroleum lease under Petroleum Act	Pilbara	no	Vespadalus finlayson		5	
Barrow			115.4000 "Barrow"	Nature Reserve A11648; Petroleum lease under Petroleum Act	Pilbara	no	Zyzomys argurus		3, 21, 25, 387	at the set of feature development and the set of
Barrow			115.4000 "Barrow"	Nature Reserve A11648; Petroleum lease under Petroleum Act	Pilbara	no		Mus domesticus	3, 388	at least 4 introductions, eradicated
Barrow			115.4000 "Barrow" 119.0972	Nature Reserve A11648; Petroleum lease under Petroleum Act Nature Reserve 33811	Pilbara Pilbara	no		Rattus rattus	3, 381 3, 367	eradicated 1990/91, southern end of island only eradicated 1991
Bernier			113.1389 "Shark Bay"	Nature Reserve 33811 Nature Reserve A24869	Midwest	no	Dette a sie de see e	Rattus rattus	3, 367	eradicated 1991
Bernier			113.1389 "Shark Bay"	Nature Reserve A24869	Midwest	no	Bettongia lesueur		3, 27, 340, 397	
Bernier			113.1389 "Shark Bay"	Nature Reserve A24869	Midwest	no	Lagorchestes hirsutus Lagostrophus fasciatus		3, 27, 340, 387	
Bernier			113.1389 "Shark Bay"	Nature Reserve A24869	Midwest	no	Nyctophilus geoffroyi		27, 340, 387	
Bernier			113.1389 "Shark Bay"	Nature Reserve A24869	Midwest	no	Perameles bougainville		3, 27, 340	
Bernier			113.1389 "Shark Bay"	Nature Reserve A24869	Midwest	no	Pseudomys albocinereus		3, 21, 27, 340, 387	
Bernier	4267 -2	4.8481	113.1389 "Shark Bay"	Nature Reserve A24869	Midwest	no	Pseudomys desertor		27, 386	extinct
Bernier	4267 -2	4.8481	113.1389 "Shark Bay"	Nature Reserve A24869	Midwest	no	Pseudomys fieldi		3, 21, 27, 40, 340, 387	
Bernier	4267 -2	4.8481	113.1389 "Shark Bay"	Nature Reserve A24869	Midwest	no	Vespadalus finlayson		5, 27, 340	
Bernier	4267 -2	4.8481	113.1389 "Shark Bay"	Nature Reserve A24869	Midwest	no		Felis catus	27	? pet, now absent
Bernier			113.1389 "Shark Bay"	Nature Reserve A24869	Midwest	no		Ovis aries	27	now absent
Bernier			113.1389 "Shark Bay"	Nature Reserve A24869	Midwest	no		Equus caballus	27	now absent
Bernier			113.1389 "Shark Bay"	Nature Reserve A24869	Midwest	no		Capra hircus	3, 27, 388	eradicated 1984
Bloodwood			115.5289 Montebello Islands	Conservation Park A42196	Pilbara	no		Rattus rattus	355, 359	eradicated 1996
Bluebell			115.5206 Montebello Islands	Conservation Park A42196	Pilbara	no		Rattus rattus	355, 359	eradicated 1996, reinvaded by natural spread from Hermite Island, eradicated again 2001
Bluebell			115.5206 Montebello Islands	Conservation Park A42196	Pilbara	no		Felis catus	355	now absent
Boodie			115.3275 "Barrow"	Nature Reserve 38728; Petroleum lease under Petroleum Act	Pilbara	no	Bettongia lesueur		9, 381, 387	extinct 1988, reintroduced from Barrow Island in December 1993, now common
Boodie			115.3275 "Barrow"	Nature Reserve 38728; Petroleum lease under Petroleum Act	Pilbara	no		Rattus rattus	9, 61, 367	eradicated 1985
Boomerang			115.3261 "Barrow"	Nature Reserve 38728	Pilbara	to Barrow at low tide		Rattus rattus	61, 367	eradicated 1985
Boomerang			115.3261 "Barrow"	Nature Reserve 38728	Pilbara	to Barrow at low tide	Isoodon auratus		388	present in 1985, killed during rat eradication, reinvaded after rat eradication
Boomerang			115.3261 "Barrow"	Nature Reserve 38728	Pilbara	to Barrow at low tide	Trichosurus arnhemensis		388	present in 1985, killed during rat eradication, reinvaded after rat eradication
Boullanger			115.0044	Nature Reserve A29251	Midwest	to Whitlock Island at extreme low tide		Macropus fuliginosus	49	introduced ca 1980, single animal, dead by 2000
Boullanger			115.0044	Nature Reserve A29251	Midwest	to Whitlock Island at extreme low tide			3, 35, 356	
Boullanger			115.0044	Nature Reserve A29251	Midwest	to Whitlock Island at extreme low tide			3, 35, 336	subspecies boullangerensis invalid
Boullanger			115.0044	Nature Reserve A29251	Midwest	to Whitlock Island at extreme low tide		Mus domesticus	3, 35	
Boxer		0075	121.6769 Archipelago of the Recherche	Natura Recordo A22706	South Coas	t no		Rattus rattus	39	? species, no specimen in WAM, "dead specimen found 1950"

ISLAND		Decimal Long	ARCHIPELAGO/GROUP	LAND STATUS	CALM Region	JOINED?	NATIVE MAMMAL	EXOTIC MAMMAL	REFERENCES	STATUS/COMMENTS
Breaksea	104 -35.0631		1	Nature Reserve A27614	South Coast	no	Setonix brachyurus		3, 391, 392	two pick up skulls in WAM. Probably present in 1881 - two 'wallabies' shot (ref 391). May have been introduced for 'sport' or food by lighthouse keepers or early sealers.
Breaksea	104 -35.0631	118.0544		Nature Reserve A27614	South Coast	no		Oryctolagus cuniculus	3, 102, 172, 391	present in 1881
Breaksea	104 -35.0631			Nature Reserve A27614	South Coast			Canis lupus familiaris	172	pet dog ca 1900, now absent
Bridled	27 -20.6386	115.5578	Lowendal Islands	Nature Reserve 33902	Pilbara	no		Mus domesticus	356, 367	swam from Varanus, eradicated 1994-97
Brooke			Montebello Islands	Conservation Park A42196	Pilbara	no		Rattus rattus	355, 359	eradicated 1996
Browse	12 -14.1100			Nature Reserve 22697		no		Mus domesticus	3, 16, 393	still present September 2003
Burnside			"Exmouth Gulf"	Nature Reserve 42760	Pilbara	to mainland at low tide		Mus domesticus	390	
Burnside			Exmouth Gulf	Nature Reserve 42760	Pilbara	to mainland at low tide		Vulpes vulpes	390	
Burnside			Exmouth Gulf	Nature Reserve 42760	Pilbara	to mainland at low tide	Nyctophilus arnhemensis		390	
Burnside			"Exmouth Gulf"	Nature Reserve 42760 Conservation Park A42196	Pilbara	to mainland at low tide to Delta Island at low tide	Macropus robustus	Dellar anti-	390	
Campbell Carey	78 -20.9500		Montebello Islands	Nature Reserve 33831	Pilbara Pilbara	to Delta Island at low tide		Rattus rattus Mus domesticus	355, 359 356	eradicated 1999
Carey	78 -20.9500			Nature Reserve 33831	Pilbara	no		Vulpes vulpes	356	tracks
Carey	78 -20.9500			Nature Reserve 33831	Pilbara	no	Macropus robustus	vapes vapes	356	tracks
Carnac	19 -32.1242			Nature Reserve A26646	Swan	no	muoropuo robuoluo	Mus domesticus	3, 315	
Carnac	19 -32.1242	115.6644		Nature Reserve A26646	Swan	no		Oryctolagus cuniculus	3, 38	introduced 1820s (present 1827), introduced again in 1934, eradicated 1969
Charley				Nature Reserve A22796	South Coast		Rattus fuscipes		203	
Charley				Nature Reserve A22796	South Coast	no		Ovis aries	39, 203	prior to 1944, now absent
Chatham	80 -35.0289			Nature Reserve A31904	Warren	no	Rattus fuscipes		3, 75	
Clarke	35 -34.9431			National Park A36996	Warren	occasionally when inlet at low			395	an enclosed all solutions and a
Clarke	35 -34.9431			National Park A36996	Warren	occasionally when inlet at low			395	no specimen, diggings noted
Cohen			Dampier Archipelago Montebello Islands	Nature Reserve 36913 Conservation Park A42196	Pilbara Pilbara	no	Hydromys chrysogaster	Rattus rattus	216 355, 359	eradicated 1996
Crocus Cull				Nature Reserve A22796	South Coast	no		Capra hircus	194	introduced 1995
Cull			Archipelago of the Recherche	Nature Reserve A22796	South Coast			Ovis aries	92, 95, 194	removed 1967
Daw				Nature Reserve A22796	South Coast		Isoodon obesulus	Ovis aries	32, 55, 154	Temoved 1907
Daw				Nature Reserve A22796	South Coast		Rattus fuscipes		3	
Delta			Montebello Islands	Conservation Park A42196	Pilbara	to Campbell Island at low	Natios hasepes	Rattus rattus	355, 359	eradicated 1996
						tide				
Dolphin	3203 -20.5000	116.8494	Dampier Archipelago	Nature Reserve 34944	Pilbara	no, but narrow channel at low tide	Dasyurus hallucatus		3, 28, 216	
Dolphin			Dampier Archipelago	Nature Reserve 34944	Pilbara	no, but narrow channel at low tide	Macropus robustus		3, 28, 216	
Dolphin			Dampier Archipelago	Nature Reserve 34944	Pilbara	no, but narrow channel at low tide	Petrogale rothschildi		28, 216, 387	
Dolphin			Dampier Archipelago	Nature Reserve 34944	Pilbara	no, but narrow channel at low tide	Rattus tunneyi		3, 216	
Dolphin			Dampier Archipelago	Nature Reserve 34944 Nature Reserve 34944	Pilbara Pilbara	no, but narrow channel at low tide no, but narrow channel at	Taphozous georgianus		216	
Dolphin			Dampier Archipelago	Nature Reserve 34944	Pilbara	low tide no, but narrow channel at	Zyzomys argurus	Vulpes vulpes	28, 216	natural spread, eradicated 1980-85
Dolphin			Dampier Archipelago	Nature Reserve 34944	Pilbara	low tide no, but narrow channel at		Felis catus	216	natural spread, eradicated 1960-65
Dolphin			Dampier Archipelago	Nature Reserve 34944	Pilbara	low tide no, but narrow channel at	Planicale sp.		356	
Doole				Nature Reserve 42755	Pilbara	low tide	nangale sp.	Pseudomvs fieldi	382, 387, 397	conservation introduction, 224 introduced 1993-2001, absent in 2005
Dorre	5163 -25.1444			Nature Reserve A24869	Midwest	no	Bettongia lesueur		3, 27, 340, 387	
Dorre	5163 -25.1444			Nature Reserve A24869	Midwest	no	Hydromys chrysogaster		101, 387	
Dorre	5163 -25.1444	113.1033	Shark Bay	Nature Reserve A24869	Midwest	no	Lagorchestes hirsutus		3, 27, 340, 387	
Dorre	5163 -25.1444			Nature Reserve A24869	Midwest	no	Lagostrophus fasciatus		3, 27, 340, 387	
Dorre	5163 -25.1444			Nature Reserve A24869	Midwest	no	Nyctophilus geoffroyi		3, 27, 340	
Dorre	5163 -25.1444			Nature Reserve A24869	Midwest	no	Perameles bougainville		3, 27, 340	
Dorre	5163 -25.1444			Nature Reserve A24869	Midwest	no	Pseudomys albocinereus		3, 27, 340, 387	
Dorre	5163 -25.1444			Nature Reserve A24869	Midwest	no		Capra hircus	98	single skeleton located 1969
Double Islands (north)	12 -20.7372			Nature Reserve 38728 Nature Reserve 38728	Pilbara	no		Rattus rattus Rattus rattus	367	eradicated 1983 eradicated 1983
Double Islands (south) East Lewis	23 -20.7461		Barrow" Dampier Archipelago	Nature Reserve 38728 Reserve 36907	Pilbara Pilbara	no to West Lewis at low tide	Rattus tunneyi	reauus rattus	367 216	elanicaten 1902
East Lewis			Dampier Archipelago	Reserve 36907 Reserve 36907	Pilbara	to West Lewis at low tide	natus turineyi	Ovis aries	216	no longer present
East Lewis			Dampier Archipelago	Reserve 36907	Pilbara	to West Lewis at low tide		Macropus robustus	216, 356	introduced by shack owners, did not survive
East Lewis			2 Dampier Archipelago	Reserve 36908	Pilbara	to West Lewis at low tide		Petrogale rothschild	356	natural spread from introduction to West Lewis
Eclipse	99 -35.1825			Nature Reserve A44686	South Coast			Oryctolagus cuniculus	51, 102	
			Dampier Archipelago	Nature Reserve A36915	Pilbara	no	Nyctophilus geoffroyi		216	
Enderby	3190 -20.6069									
				Nature Reserve A36915	Pilbara	no	Petrogale rothschild		3, 28, 216, 387	

ISLAND		Decimal Long	ARCHIPELAGO/GROUP	LAND STATUS	CALM Region	JOINED?	NATIVE MAMMAL	EXOTIC MAMMAL	REFERENCES	STATUS/COMMENTS
Inderby			Dampier Archipelago	Nature Reserve A36915	Pilbara	no	Rattus tunneyi		3, 216	
inderby			Dampier Archipelago	Nature Reserve A36915	Pilbara		Zyzomys argurus		3, 216	
inderby			Dampier Archipelago	Nature Reserve A36915	Pilbara	no	Vespadelus finlayson		216	
scape	27 -30.3333			Nature Reserve A44683	Midwest	no	vespadelus innaysoni	Parantechinus apicalis	371	Conservation introduction, 1997, 1998, 1999. Now common.
Figure of Eight			Archipelago of the Recherche		South Coast			Ovis aries	39	used for sheep grazing by Dempster Brothers, Esperance, until ?1950
Figure of Eight			Archipelago of the Recherche		South Coast			Mus domesticus	39	species uncertain, introduced with sheep fodder?
ortescue	38 -20.9069			Nature Reserve 33831	Pilbara	no	Rattus tunneyi		356	?species, not trapped
Gidley	845 -20.4486	116.8211	Dampier Archipelago	Nature Reserve 36913	Pilbara	no	Rattus tunneyi		216	? Species
Gidley	845 -20.4486	116.8211	Dampier Archipelago	Nature Reserve 36913	Pilbara	no		Vulpes vulpes	28, 216, 356	natural spread, eradicated 1980, reinvaded? baited 1989, now absent
Gidley	845 -20.4486	116.8211	Dampier Archipelago	Nature Reserve 36913	Pilbara	no		Felis catus	28	natural spread, eradicated, absent since early 1990s
Gidley	845 -20.4486	116.8211	Dampier Archipelago	Nature Reserve 36913	Pilbara	no		Rattus rattus	3	
Goose			Archipelago of the Recherche		South Coast			Oryctolagus cuniculus	3, 39	present in 1889
Green Islet, North	2 -34.6833			Nature Reserve A29252	Midwest	no		Oryctolagus cuniculus	38, 49	eradicated 1974
Green Islet, South	8 -34.6833			Nature Reserve A29252	Midwest	no		Oryctolagus cuniculus	49, 103	eradicated 1974
							<b>B</b>	Oryciolagus cuniculus		eradicated 1974
Hauy			Dampier Archipelago	Nature Reserve 36913	Pilbara	no	Rattus tunneyi		3, 216	
Hauý			Dampier Archipelago	Nature Reserve 36913	Pilbara	no		Vulpes vulpes	216, 356	eradicated 1980s
Hermite	1022 -20.5011	115.5225	Montebello Islands	Conservation Park A42196	Pilbara	to Renewal Island at low tide	Hydromys chrysogaster		355	extinct
lermite	1022 -20.5011	115.5225	Montebello Islands	Conservation Park A42196	Pilbara	to Renewal Island at low tide	Isoodon auratus		26, 332, 355	extinct
Hermite	1022 -20.5011	115.5225	Montebello Islands	Conservation Park A42196	Pilbara	to Renewal Island at low tide	Lagorchestes conspicillatus		26, 332, 355	extinct
Hermite	1022 -20.5011	115.5225	Montebello Islands	Conservation Park A42196	Pilbara	to Renewal Island at low tide	Vespadalus finlaysoni		26, 332, 355	
Hermite	1022 -20.5011	115.5225	Montebello Islands	Conservation Park A42196	Pilbara	to Renewal Island at low tide		Rattus rattus	3, 26, 332, 355	? eradicated 2001, confirmation pending
Hermite	1022 -20.5011	115.5225	Montebello Islands	Conservation Park A42196	Pilbara	to Renewal Island at low tide		Felis catus	26, 332, 355, 378	eradicated 1999
Hood	96 -34,1417	122.0497	Archipelago of the Recherche	Nature Reserve A22796	South Coast	no	Rattus fuscipes		110	
w				Conservation Park A42196	Pilbara	no		Rattus rattus	355	eradicated 1996
Keast				Nature Reserve 36913	Pilbara	no	Rattus tunneyi	Natios Tatios	3, 216	
							Ratius tunneyi	Mada a sur da a s		notivel enreed eventionted
Keast				Nature Reserve 36913	Pilbara	no		Vulpes vulpes	216, 356	natural spread, eradicated
Kendrew				Nature Reserve 36913	Pilbara	no	Zyzomys argurus		3, 216	
Malus Islands	325 -20.5178	116.6750	Dampier Archipelago	Nature Reserves 36910 & 36913	Pilbara	two major islands separated only at very high spring tides	Rattus tunneyi		3, 216	
Malus Islands	325 -20.5178	116.6750	Dampier Archipelago	Nature Reserves 36910 & 36914	Pilbara	two major islands separated only at very high spring tides	Vespadelus finlaysoni		216	
Michaelmas	92 -35.0433	118 0379		Nature Reserve 30049	South Coast	<b>PO</b>	Antechinus flavipes		396	
Michaelmas				Nature Reserve 30049					3. 173	
	92 -35.0433				South Coast		Rattus fuscipes			
Michaelmas	92 -35.0433			Nature Reserve 30049	South Coast			Oryctolagus cuniculus	102, 173	? current status
Middle	350 -20.9075			Nature Reserve 38728; Petroleum lease under Petroleum Act	Pilbara	no	Isoodon auratus		3	
Viddle	350 -20.9075			Nature Reserve 38728; Petroleum lease under Petroleum Act	Pilbara	no		Rattus rattus	381	eradicated 1991
Viddle	1036 -34.1000	123.1906	Archipelago of the Recherche	Nature Reserve A22796	South Coast	no	Macropus eugenii		3, 191	
Viddle	1036 -34,1000	123,1906	Archipelago of the Recherche	Nature Reserve A22796	South Coast	no	Rattus fuscipes		3	
Viddle			Lacepede Islands	Nature Reserve 7279		no		Rattus rattus	3. 367	eradicated 1986
Vistaken	10 -35.0628			Nature Reserve A144		sometimes, to mainland		Oryctolagus cuniculus	102, 174	poisoned 1977, 1980, reinvaded
Vistaken	10 -35.0628			Nature Reserve A144		sometimes, to mainland		Rattus rattus	38	
Vistaken									174	present on 1011, now shoot
	10 -35.0628			Nature Reserve A144		sometimes, to mainland		Capra hircus		present ca 1841, now absent
Vondrain			Archipelago of the Recherche		South Coast		Petrogale lateralis		3, 187, 387	subspecies hacketti
Mondrain			Archipelago of the Recherche		South Coast	no	Rattus fuscipes		3, 20, 187	
Vewdegate	4 -35.0078	116.7108	"Nornalup Inlet"	National Park A19175	Warren	no	Rattus fuscipes		395	
North Twin Peak			Archipelago of the Recherche	Nature Reserve A22796	South Coast	no	Macropus eugenii		3, 39	
North Twin Peak			Archipelago of the Recherche		South Coast		Rattus fuscipes		3	
North Twin Peak			Archipelago of the Recherche		South Coast		Setonix brachyurus		392	Reported on 'Twin Peak Island' by Shortridge (1909), but not located in more recent surveys. Report may be incorrect.
North Twin Peak	272 -34,9953	122,8333	Archipelago of the Recherche	Nature Reserve A22796	South Coast	no		Rattus rattus	39	? species, no specimen in WAM, "dead specimen found 1950"
North West			Montebello Islands	Conservation Park A42196	Pilbara	no		Pseudomys fieldi	359	conservation introduction 1999 and 2000, now common
										eradicated 1995
North West Observatory			Montebello Islands Archipelago of the Recherche	Conservation Park A42196 Nature Reserve A22796	Pilbara South Coast	no		Rattus rattus Ovis aries	355, 359 39	used for sheep grazing by dempster Brothers, Esperance, until ?1950
,	2 -20.9614			Nature Reserve 38728	Pilbara	no		Rattus rattus	61, 381	eradicated 1985
Pasco				Reserve A17070	Swan	no		Mus domesticus	108, 212	intro ca 1920s
asco	12 -32.3056									
				Reserve A17070	Swan	no		Oryctolagus cuniculus	108	date of introduction not known
Pasco Penguin	12 -32.3056	115.6906			Swan Pilbara	no	Dasvkaluta rosamondae	Oryctolagus cuniculus	108 356	date of introduction not known
Pasco Penguin Penguin	12 -32.3056 12 -32.3056	115.6906 116.1519		Reserve A17070			Dasykaluta rosamondae Macropus robustus	Oryctolagus cuniculus		date of introduction not known single animal 2000

ISLAND	AREA Decima		LAND STATUS	CALM	JOINED?	NATIVE MAMMAL	EXOTIC MAMMAL	REFERENCES	STATUS/COMMENTS
Primrose	(ha) Lat	Long 08 115.5161 Montebello Islands	Conservation Park A42196	Region Pilbara		_	Rattus rattus	355, 359, 368	eradicated 1996
Prince		39 115.5161 Montebello Islands 39 115.4767 "Barrow"	Nature Reserve 38728	Pilbara	no			355, 359, 368	eradicated 1996
Renewal			Conservation Park A42196	Pilbara	no to Hermite at low tide		Rattus rattus		eradicated 1983
		72 115.5489 Montebello Islands	Nature Reserve 42755	Pilbara	2. shallow water to Roberts		Rattus rattus	359, 368 390, 397	eradicated 1996
Roberts		31 114.1853 "Exmouth Gulf"				Rattus tunneyi			
Rosemary		7 116.5936 Dampier Archipelago	Nature Reserve A36915	Pilbara	no	Hydromys chrysogaster		216	
Rosemary		17 116.5936 Dampier Archipelago	Nature Reserve A36915	Pilbara	no	Petrogale rothschild		3, 28, 216, 387	
Rosemary	1152 -20.48	17 116.5936 Dampier Archipelago	Nature Reserve A36915	Pilbara	no	Pseudomys hermannsburgensis		28, 216, 387	
Rosemary	1152 20.49	7 116.5936 Dampier Archipelago	Nature Reserve A36915	Pilbara	no			3, 28, 216	
Rosemary		17 116.5936 Dampier Archipelago	Nature Reserve A36915	Pilbara	no	Zyzomys argurus	Felis catus	216	single animal introduced July 1989, now absent
Salisbury		7 123.5519 Archipelago of the Recherche		South Coast		Petrogale lateralis	Fells catus	3. 299. 387	subspecies lateralis
									subspecies lateralis
Salisbury Salutation		7 123.5519 Archipelago of the Recherche	Nature Reserve A22796 Nature Reserve 26004	South Coast		Rattus fuscipes	1	3, 299 300, 387	and a second
		33 113.7672 "Shark Bay"		Midwest	no		Leporillus conditor		conservation introduction
Sandy		33 122.0167 Lacepede Islands	Nature Reserve 7279		no		Rattus rattus	43, 367	eradicated 1986
Serrurier		31 114.6808	Nature Reserve 33834	Pilbara	no		Leggadina lakedownensis	384	conservation introduction 1996
Serrurier		31 114.6808	Nature Reserve 33834	Pilbara	no		Felis catus	219, 382	single animal present for at least 6 years, killed April 1996
Shannon		58 116.4194 "Broke Inlet"	National Park A36996	Warren	no	Rattus fuscipes		395	no specimen, sight record
Shelter	8 -35.05	17 117.6944	Nature Reserve A31908	South Coast	no, but very close to		Rattus rattus	396	eradication attempted 2003, requires monitoring
0h - II	000 00 01	7 445 0000 Decesso Islands	Notice Description 00004	Dillerer	mainland	Description of the second seco		050	
Sholl		17 115.8903 Passage Islands	Nature Reserve 33831	Pilbara	no	Pseudomys nanus		356	
Simpson		78 114.4861	Nature Reserve 42760	Pilbara	no, but narrow channel	Macropus robustus		3, 374, 390	
Simpson		78 114.4861	Nature Reserve 42760	Pilbara	no, but narrow channel	Rattus tunneyi		390	
South East		31 115.5903 Montebello Islands	Conservation Park A42196	Pilbara	no		Rattus rattus	355, 359	poison laid 1996, but apparently absent at that time, no sign since
South West Regnard	70 38.00	0 116.2439 Regnard Islands	Nature Reserve 33831	Pilbara	no	Rattus tunneyi		356	
Sugarloaf Rock	1 -33.56	0 115.0050	Nature Reserve A31634	South West	no		Mus domesticus	3	
Tent	2015 -21.99	75 114.5161	Nature Reserve 42758	Pilbara	to mainland at low tide		Vulpes vulpes	390	
Tent	2015 -21.99	75 114.5161	Nature Reserve 42758	Pilbara	to mainland at low tide		Mus domesticus	390	
Tent	2015 -21.99		Nature Reserve 42758	Pilbara	to mainland at low tide	Macropus robustus		390	large macropod scats and tracks, probably euro
Thomas		56 121.9853 Archipelago of the Recherche		South Coast		inderopue resultate	Ovis aries	39, 92	used for sheep grazing by dempster Brothers, Esperance, until ?1950
Tozer		58 116.8406 Dampier Archipelago	Nature Reserve 36913	Pilbara	to Dolphin Island at low tide	Macropus robustus		216	connected to Dolphin Island at low tide
Trimouille		115.5639 Montebello Islands	Conservation Park A42196	Pilbara	no	Hydromys chrysogaster		355	extinct
Trimouille	522 -20.39	17 115.5639 Montebello Islands	Conservation Park A42196	Pilbara	no	Lagorchestes conspicillatus		355	extinct before 1912
Trimouille	522 -20.39	17 115.5639 Montebello Islands	Conservation Park A42196	Pilbara	no	Vespadalus finlayson		3, 5, 26, 355	
Trimouille	522 -20.39	17 115.5639 Montebello Islands	Conservation Park A42196	Pilbara	no		Rattus rattus	3, 26, 355, 359	eradicated 1996
Trimouille	522 -20.39	17 115.5639 Montebello Islands	Conservation Park A42196	Pilbara	no		Felis catus	26, 355	observed 1971, now no longer present
Trimouille	522 -20.39	17 115.5639 Montebello Islands	Conservation Park A42196	Pilbara	no		Lagorchestes hirsutus	355, 388	conservation introduction, 1998
Unnamed (Doubtful		14 119.6106 Doubtful Islands	Nature Reserve A23516	South Coast	no	Antechinus flavipes	Eugoronootoo niioutuo	?396	
Islands, middle island)	00 01.07			oodar oodar	10	r incominae navipee		.000	
Unnamed (Doubtful	60 -34.37	14 119.6106 Doubtful Islands	Nature Reserve A23516	South Coast	no		Oryctolagus cuniculus	3	no sign of rabbits during recent visits by CALM staff
Islands, middle island)									
unnamed (north of Gidley	259 -20.42	31 116.8222 Dampier Archipelago	Nature Reserve 36913	Pilbara	no		Vulpes vulpes	216	natural spread, eradicated ca 1989, now absent
Island)									
Varanus	83 -20.64	97 115.5758 Lowendal Islands	Nature Reserve 33902; part leased to Apache Energy	Pilbara	no		Mus domesticus	353	eradicated 1994-97
Wedge	2 -30.82	36 115.1883	Nature Reserve A29254	Midwest	sometimes, by tombolo		Vulpes vulpes	103	natural spread
Weld		64 115.5428	Nature Reserve 42753	Pilbara	no	Rattus tunnevi		3	
West		31 122.1094 Lacepede Islands	Nature Reserve 7279		no	,	Rattus rattus	367	eradicated 1986
West Lewis		0 116.6269 Dampier Archipelago	Reserve 36909	Pilbara	to East Lewis at low tide	L	Petrogale rothschild	104	15 (8m, 7f) introduced 1982, widespread in 1991
West Lewis		0 116.6269 Dampier Archipelago	Reserve 36909	Pilbara	to East Lewis at low tide		Macropus robustus	216, 356	introduced by shack owners, did not survive
West Lewis		00 116.6269 Dampier Archipelago	Reserve 36909	Pilbara	to East Lewis at low tide	Rattus tunneyi	macropus robusius	3, 20, 28	Introduced by Stidek OWHEIS, UN HOLSUIVIVE
West Lewis			Reserve 36909	Pilbara	to East Lewis at low tide	naws whiteyi	Ovis aries		prior to 1000 new abaant
		00 116.6269 Dampier Archipelago				Deter male lateralle	Ovis aries	3, 28	prior to 1900, now absent
Westall		34 122.9672 Archipelago of the Recherche 111.0002			no	Petrogale lateralis		1, 3, 39, 387	subspecies hacketti
Whitlock	7 -30.31	92 114.9939	Nature Reserve A29251	Midwest	to Boullanger Island at extreme low tide	Parantechinus apicalis		35, 336	
Whitlock	7 -30.31	02 114.9939	Nature Reserve A29251	Midwest	to Boullanger Island at		Mus domesticus	35	
					extreme low tide				
Wilson		59 122.0036 Archipelago of the Recherche		South Coast		Petrogale lateralis		1, 3, 39	subspecies hacketti
Woody	195 -33.96	08 122.0128 Archipelago of the Recherche	Nature Reserve 39435; leased for tourism	South Coast	no	Pseudomys albocinereus		21, 33, 319	? species, no specimen, extinct, tourist accommodation
Woody	195 -33.96	08 122.0128 Archipelago of the Recherche	Nature Reserve 39435; leased for tourism	South Coast	no	Rattus fuscipes		20, 33	extinct, extinction caused by Rattus rattus?
Woody			Nature Reserve 39435; leased for tourism	South Coast		Macropus fuliginosus		71, 188	introduced ca 1980?
Woody			Nature Reserve 39435; leased for tourism	South Coast			Ovis aries	92, 95	formerly used for grazing, now removed
Woody	195 -33.96	08 122.0128 Archipelago of the Recherche	Nature Reserve 39435; leased for tourism	South Coast	no		Rattus rattus	33, 39, 118, 319	present in 1939

Arctocephalus forsteri		
	280	
Arctocephalus forsteri	357	
Neophoca cinerea	281	3 pups 4-5 months old, February 91
Neophoca cinerea	281	1 pup 4-5 months old, February 1991
Neophoca cinerea	49	
Arctocephalus forsteri	280	
Arctocephalus forsteri	357	
	280	
Arctocephalus forsteri	357	
Arctocephalus forsteri	52	
Arctocephalus forsteri	280	
Arctocephalus forsteri	357	
Neophoca cinerea	34	
Neophoca cinerea	50	
Neophoca cinerea	100	
	100	
	357	
Neophoca cinerea	281	3 pups 4-5 months old, February 1991
	49	
1		
•		
•		
•		
•		
Neophoca cinerea		
	192	
-		
•		
		2 pups 4-5 months old, February 1991
Neophoca cinerea	49	, , , , , , , , , , , , , , , , , , ,
	50	
Neophoca cinerea	50	
Neophoca cinerea Neophoca cinerea	281	pups 4-5 months old, February 1991
	Neophoca cinerea Neophoca cinerea Arctocephalus forsteri Arctocephalus forsteri Arctocephalus forsteri Arctocephalus forsteri Arctocephalus forsteri Arctocephalus forsteri Arctocephalus forsteri Neophoca cinerea Neophoca cinerea Neophoca cinerea Neophoca cinerea Neophoca cinerea Neophoca cinerea Arctocephalus forsteri Arctocephalus forsteri	Neophoca cinerea281Neophoca cinerea281Neophoca cinerea49Arctocephalus forsteri357Arctocephalus forsteri357Arctocephalus forsteri357Arctocephalus forsteri52Arctocephalus forsteri357Arctocephalus forsteri357Arctocephalus forsteri357Arctocephalus forsteri357Neophoca cinerea34Neophoca cinerea100Neophoca cinerea100Arctocephalus forsteri357Neophoca cinerea281Neophoca cinerea281Neophoca cinerea281Neophoca cinerea280Arctocephalus forsteri357Neophoca cinerea280Arctocephalus forsteri357Arctocephalus forsteri106Arctocephalus forsteri357Arctocephalus forsteri100Arctocephalus forsteri357Neophoca cinerea138Arctocephalus forsteri357Neophoca cinerea100Arctocephalus forsteri357Neophoca cinerea100Arctocephalus forsteri357Arctocephalus forsteri357Arctocephalus forsteri357Neophoca cinerea100Arctocephalus forsteri357Neophoca cinerea100Arctocephalus forsteri357Neophoca cinerea100Arctocephalus forsteri357Neophoca cinerea100Arctoceph

ISLAND	SPECIES	REFNO	COMMENTS
Rocky	Arctocephalus forsteri	357	
Round (not MacKenzie)	Neophoca cinerea	100	
Salisbury	Arctocephalus forsteri	34	
Salisbury	Arctocephalus forsteri	50	
Salisbury	Arctocephalus forsteri	280	
Salisbury	Arctocephalus forsteri	357	
Salisbury	Neophoca cinerea	34	
Sandland	Neophoca cinerea	100	
Seal Rock	Arctocephalus forsteri	50	
Seal Rock	Arctocephalus forsteri	106	
Seal Rock	Arctocephalus forsteri	280	
Seal Rock	Arctocephalus forsteri	285	
Seal Rock	Arctocephalus forsteri	357	
Six Mile (Pt Dempster)	Arctocephalus forsteri	206	? breeding
Six Mile (Pt Dempster)	Neophoca cinerea	281	
South Cervantes	Neophoca cinerea	49	
South Cervantes	Neophoca cinerea	50	
Stick (=Jubilee)	Neophoca cinerea	50	"calves", ? breeding status
Stick (=Jubilee)	Neophoca cinerea	111	"calves", ? breeding status
Taylor	Neophoca cinerea	281	6 pups 4-5 months old, February 1991
Termination	Neophoca cinerea	100	
West	Arctocephalus forsteri	280	
West	Arctocephalus forsteri	357	
West	Neophoca cinerea	281	
Wickham (=Stanley)	Neophoca cinerea	281	5 pups 4-5 months old, February 91

ISLAND	GROUP	BIRD_NAME	ESTIMATE	NUMBER	REFTXT
(Montebellos)	Montebello Islands	Bridled Tern	no estimate		Storr, G.M. 1984. Birds of the Pilbara region. Rec. West. Aust. Mus. Suppl. No. 16
(Montebellos)	Montebello Islands	Silver Gull	no estimate		Storr, G.M. 1984. Birds of the Pilbara region. Rec. West. Aust. Mus. Suppl. No. 16
(Montebellos)	Montebello Islands	Silver Gull	no estimate		Serventy, D.L., Serventy, V.N & Warham, J. 1971. "Handbook of Australian Seabirds". A.H. and A.W. Reed, Adelaide
(Montebellos)	Montebello Islands	White-bellied Sea-Eagle	no estimate		Storr, G.M. 1984. Birds of the Pilbara region. Rec. West. Aust. Mus. Suppl. No. 16
(Tern (Pilbara))	Dampier Archipelago	Fairy Tern		32	Oliver, G. July 1991
Abutilon	Lowendal Islands	Bridled Tern		ca 20	Morris, K.D. 1983-1991, collated field notes
Abutilon	Lowendal Islands	Silver Gull		ca 50	Morris, K.D. 1983-1991, collated field notes
Abutilon	Lowendal Islands	Silver Gull	no estimate		Robinson, T. 1989.
Adele	Kimberley	Australian Pelican	11-100		Coate, K. In litt. to P.J. Fuller 5 July 1992
Adele	Kimberley	Australian Pelican	2-10		Coate, K. May 1993
Adele	Kimberley	Brown Booby	501-1,000		Abbott. I. 1979. Corella 3. 93-102
Adele	Kimberley	Brown Booby	no estimate		Coate, K. May/June 1990.
Adele	Kimberley	Brown Booby	no estimate		Coate, K. 1989.
Adele	Kimberley	Brown Booby	1,000-10,000		Smith, L.A. et al. 1978. Wildl. Res. Bull. W.A. No. 7
Adele	Kimberley	Brown Booby	1,000-10,000		Coate, K. May 1993
Adele	Kimberley	Brown Booby	no estimate		Fuller, P.J. August / September 1982, FNB 50
Adele	Kimberley	Brown Booby		7500	Burbidge, A.A., Fuller, P.J., Lane, J.A.K. & Moore, S.A. 1987. Emu 87, 128-9
Adele	Kimberley	Brown Booby	no estimate		Serventy, D.L., Serventy, V.N. & Warham, J. 1971. "Handbook of Australian Seabirds". A.H. and A.W. Reed, Adelaide
Adele	Kimberley	Brown Booby	no estimate		Coate, K. In litt, to P.J. Fuller 5 July 1992
Adele	Kimberley	Brown Booby	no estimate		Fuller, P.J. June 1982, FNB 48a
Adele	Kimberley	Caspian Tern	no countato	140	Coate, NavJune 190.
Adele	Kimberley	Caspian Tern	no estimate	140	Moore, Sue 1982. CALM file 021122F3103
Adele	Kimberley	Caspian Tern	no estimate		Abott, I. 1979. Corella 3, 93-102
Adele	Kimberley	Caspian Tern	11-100		Coate, K. In litt, to P.J. Fuller 5 July 1992
Adele	Kimberley	Caspian Tern	no estimate		Coate, K. May 1993
Adele	Kimberley	Caspian Tern	no estimate		Coate, K. May 1993
Adele	Kimberley	Eastern Reef Egret	no estimate	1	Coate, K. May 1995
Adele	Kimberley	Eastern Reef Egret		1	Coate, K. In litt. to P.J. Fuller 5 July 1992
Adele	Kimberley	Great Frigatebird			Coate, K. May 1993
Adele		Great Frigatebird	no estimate	10+	Coate, K. May/June 1990.
Adele	Kimberley Kimberley	Great Frigatebird	2-10		Coate, K. In litt. to P.J. Fuller 5 July 1992
		Least Frigatebird			
Adele	Kimberley	Least Frigatebird	no estimate		Fuller, P.J. August / September 1982, FNB 50 Coate, K. May/June 1990.
Adele Adele	Kimberley		no estimate		
	Kimberley	Least Frigatebird	no estimate		Coate, K. In litt. to P.J. Fuller 5 July 1992
Adele	Kimberley	Least Frigatebird	1,000-10,000		Smith, L.A. et al. 1978. Wildl. Res. Bull. W.A. No. 7
Adele	Kimberley	Least Frigatebird	1,000-10,000		Abbott, I. 1979. Corella 3, 93-102
Adele	Kimberley	Least Frigatebird	1,000-10,000	5700	Coate, K. May 1993
Adele	Kimberley	Least Frigatebird		5700	Burbidge, A.A., Fuller, P.J., Lane, J.A.K. & Moore, S.A. 1987. Emu 87, 128-9
Adele	Kimberley	Least Frigatebird	no estimate		Serventy, D.L., Serventy, V.N & Warham, J. 1971. "Handbook of Australian Seabirds". A.H. and A.W. Reed, Adelaide
Adele	Kimberley	Least Frigatebird	no estimate		Coate, K. 1989.
Adele	Kimberley	Lesser Crested Tern	no estimate	477	Serventy, D.L., Serventy, V.N & Warham, J. 1971. "Handbook of Australian Seabirds". A.H. and A.W. Reed, Adelaide
Adele	Kimberley	Masked Booby		177	Abbott, I. 1979. Corella 3, 93-102
Adele	Kimberley	Masked Booby	no estimate		Coate, K. May/June 1990.
Adele	Kimberley	Masked Booby	no estimate		Coate, K. 1989.
Adele	Kimberley	Masked Booby		320	Burbidge, A.A., Fuller, P.J., Lane, J.A.K. & Moore, S.A. 1987. Emu 87, 128-9
Adele	Kimberley	Masked Booby			Coate, K. May 1993
Adele	Kimberley	Masked Booby		100	Smith, L.A. et al. 1978. Wildl. Res. Bull. W.A. No. 7
Adele	Kimberley	Masked Booby	no estimate		Serventy, D.L., Serventy, V.N & Warham, J. 1971. "Handbook of Australian Seabirds". A.H. and A.W. Reed, Adelaide
Adele	Kimberley	Masked Booby	no estimate		Fuller, P.J. June 1982, FNB 48a
Adele	Kimberley	Masked Booby		263+	Coate, K. In litt. to P.J. Fuller 5 July 1992

ISLAND	GROUP	BIRD_NAME	ESTIMATE	NUMBER	REFTXT
Adele	Kimberley	Masked Booby	no estimate		Fuller, P.J. August / September 1982, FNB 50
Adele	Kimberley	Pied Cormorant	no estimate		Serventy, D.L., Serventy, V.N & Warham, J. 1971. "Handbook of Australian Seabirds". A.H. and A.W. Reed, Adelaide
Adele	Kimberley	Pied Cormorant	101-500		Coate, K. In litt. to P.J. Fuller 5 July 1992
Adele	Kimberley	Pied Cormorant	1	400	Abbott, I. 1979. Corella 3, 93-102
Adele	Kimberley	Pied Cormorant		ca 200	Coate, K. May 1993
Adele	Kimberley	Red-footed Booby		13	Coate, K. May/June 1990.
Adele	Kimberley	Red-footed Booby		11	Coate, K. In litt. to P.J. Fuller 5 July 1992
Ah Chong	Montebello Islands	Caspian Tern		1	Fuller, P.J. and Burbidge, A.A. May-June 1999
Ah Chong	Montebello Islands	Caspian Tern		1	Montebello Renewal seabird data
Ah Chong	Montebello Islands	Caspian Tern		1	Fuller, P.J., Burbidge, A.A. & Lanford, D.G. June 1997
Ah Chong	Montebello Islands	Caspian Tern			Montebello Renewal seabird data
Ah Chong	Montebello Islands	Osprey		1	Montebello Renewal seabird data
Ah Chong	Montebello Islands	Osprey		3	Fuller, P.J., Burbidge, A.A. & Lanford, D.G. June 1997
Ah Chong	Montebello Islands	Osprey	1	-	Montebello Renewal seabild data
Ah Chong	Montebello Islands	Osprey			Fuller, P.J., Burbidge, A.A., Stanley, F.J. & Sermon, M. July 1997
Ah Chong	Montebello Islands	Osprey			Richardson, J., Watson, G., Burbidge, A.A., & Kregor, G. August 2000.
Ah Chong	Montebello Islands	Wedge-tailed Shearwater	501-1 000		Fuller, P.J., Burbidge, A.A. & Blyth, J.D. May-June 1994
Ah Chong	Montebello Islands	Wedge-tailed Shearwater			Oliver, G. August & September 1990
Ah Chong	Montebello Islands	Wedge-tailed Shearwater			Bichardson,J., Watson,G., Burbidge,A.A., & Kregor,G. August 2000.
Ah Chong	Montebello Islands	Wedge-tailed Shearwater			Fuller, P.J., Burbidge, A.A., Stanley, F.J. & Sermon, M. July 1997
Ah Chong	Montebello Islands	Wedge-tailed Shearwater			Fuller, P.J., Burbidge, A.A. & Lanford, D.G. June 1997
Airlie	Pilbara	Silver Gull	no countate	3	Morris, K.D. & Edgecombe, W. March 1988
Airlie	Pilbara	Silver Gull	101-500		Morris, K.D. June 1987
Airlie	Pilbara		1,000-10,000		Morris, K.D. March 1985 & September 1987
Airlie	Pilbara	Wedge-tailed Shearwater	1,000 10,000	2720	Western Mining Corp. Ltd. Environmental Review, December 1990
Airlie	Pilbara	Wedge-tailed Shearwater	no ostimato	2120	Serventy, D.L., Serventy, V.N & Warham, J. 1971. "Handbook of Australian Seabirds". A.H. and A.W. Reed, Adelaide
Airlie	Pilbara	Wedge-tailed Shearwater	1		Storr, G.M. 1984. Birds of the Pilbara region. Rec. West. Aust. Mus. Suppl. No. 16
Airlie	Pilbara	Wedge-tailed Shearwater			Abbott, I. 1979. Corella 3, 93-102
Airlie	Pilbara	Wedge-tailed Shearwater			Wesminco Oil Pty Ltd 1987. Wedge-tailed Shearwater on Airlie Island, Progress Report
Airlie	Pilbara	White-bellied Sea-Eagle	1,000-10,000	1	Morris, K.D. June 1987
Airlie	Pilbara	White-bellied Sea-Eagle	no estimate	1	Storr, G.M. 1984. Birds of the Pilbara region. Rec. West. Aust. Mus. Suppl. No. 16
Alpha	Montebello Islands	Caspian Tern	no estimate	1	Montebello Renewal seabird data
Alpha	Montebello Islands	Caspian Tern			Fuller, P.J., Burbidge, A.A. & Lanford, D.G. June 1997
Alpha	Montebello Islands			· ·	Montebello Renewal seabird data
Alpha	Montebello Islands	Osprey			Kimber, P. 1985. CALM file 030072F4130
		Osprey		1	,
Alpha Alpha	Montebello Islands	Osprey Pied Oystercatcher			Fuller, P.J., Burbidge, A.A. & Blyth, J.D. May-June 1994 Morris, K.D. February 1983, March 1983, May 1983, August 1983
	Montebello Islands				
Alpha	Montebello Islands	Wedge-tailed Shearwater		10	Morris, K.D. February 1983, March 1983, May 1983, August 1983
Anchor	Pilbara	Crested Tern	no estimate		Morris, K.D. June 1987
Anchor	Pilbara	Crested Tern	no estimate	4	Serventy, D.L., Serventy, V.N & Warham, J. 1971. "Handbook of Australian Seabirds". A.H. and A.W. Reed, Adelaide
Anchor	Pilbara	Osprey			Abbott, I. 1982. Corella 6, 119-122
Anchor	Pilbara	Osprey			Morris, K.D. June 1987
Anchor	Pilbara	Wedge-tailed Shearwater			Serventy, D.L., Serventy, V.N & Warham, J. 1971. "Handbook of Australian Seabirds". A.H. and A.W. Reed, Adelaide
Anchor	Pilbara	Wedge-tailed Shearwater			Morris, K.D. June 1987
Anchor	Pilbara	Wedge-tailed Shearwater			Abbott, I. 1979. Corella 3, 93-102
Anchor	Pilbara	Wedge-tailed Shearwater	1,000-10,000		Western Mining Corp. Ltd. Environmental Review, December 1990
Anchor	Pilbara	White-bellied Sea-Eagle			Morris, K.D. June 1987
Angel	Dampier Archipelago	Osprey			RAOU-NRS Perry, K.D. 1977-81
Angle	Passage	Caspian Tern		1	Pendoley.K.L & Fitzpatrick.J. July 2000
Angle	Passage	Osprey		1	Pendoley.K.L & Fitzpatrick.J. July 2000

ISLAND	GROUP	BIRD NAME	ESTIMATE	NUMBER	REFTXT
Angle	Passage	White-bellied Sea-Eagle		1	Pendoley.K.L & Fitzpatrick.J. July 2000
Anvil	Archipelago of the Recherche	Cape Barren Goose		4	Haberley, B. February and June 1992
Ashburton	Pilbara	Bridled Tern	no estimate		Fuller, P.J. January/February 1988, FNB 82
Ashburton	Pilbara	Silver Gull	no estimate		Fuller, P.J. January/February 1988, FNB 82
Bald		Great-winged Petrel	no estimate		Serventy, D.L., Serventy, V.N & Warham, J. 1971. "Handbook of Australian Seabirds". A.H. and A.W. Reed, Adelaide
Bald		Great-winged Petrel	no estimate		Smith, G.T. 1977. West. Aust. Nat. 14, 17-18
Bald		Great-winged Petrel	no estimate		Start, A.N. June 1976
Bald		Great-winged Petrel	no estimate		Abbott, I. 1981. Corella 5, 64-65
Bald		Great-winged Petrel	no estimate		Smith, G.T. 1977. West. Aust. Nat. 14, 17-18
Bald		Little Penguin	no estimate		Abbott, I. 1981. Corella 5, 64-65
Bald		Little Penguin	no estimate		Smith, G.T. 1977. West. Aust. Nat. 14, 17-18
Bald		Little Penguin	no estimate		Serventy, D.L., Serventy, V.N & Warham, J. 1971. "Handbook of Australian Seabirds". A.H. and A.W. Reed, Adelaide
Bald		Little Penguin	no estimate		Smith, G.T. 1977. West. Aust. Nat. 14, 17-18
Bald		White-faced Storm-Petrel	no estimate		Abbott, I. 1981. Corella 5, 64-65
Bald Rock		Pied Oystercatcher		2	Coate, K. May 1995 - Dec 1997
Barely	Archipelago of the Recherche	Caspian Tern		2	Haberley, B. February and June 1992
Barrier	Archipelago of the Recherche	Cape Barren Goose		1	Haberley, B. June 1990
Barrow	Barrow	Brahminy Kite		1	RAOU-NRS Butler, W.H. 1976
Barrow	Barrow	Brahminy Kite	1		Burbidge, A.A. & Stanley, F.J. September 1997
Barrow	Barrow	Brahminy Kite		1	RAOU-NRS Sedgwick, E.H. & Butler, W.H. 1976
Barrow	Barrow	Brahminy Kite	no estimate		Sedgewick, E.H. 1978. West. Aust. Nat. 14, 85-108
Barrow	Barrow	Brahminy Kite		1	Morris, K.D. 1983-1991, collated field notes
Barrow	Barrow	Eastern Reef Egret	no estimate		Sedgewick, E.H. 1978. West. Aust. Nat. 14, 85-108
Barrow	Barrow	Eastern Reef Egret		1	Butler, W.H. 1975. West. Aust. Nat. 13, 78-80
Barrow	Barrow	Osprey		1	Morris, K.D. 1983-1991, collated field notes
Barrow	Barrow	Osprey		9	Butler, W.H. 1975. West. Aust. Nat. 13, 78-80
Barrow	Barrow	Osprey		1	Morris, K.D. 1983
Barrow	Barrow	Osprey		1	Morris, K.D. 1983-1991, collated field notes
Barrow	Barrow	Osprey		4	RAOU-NRS Sedgwick, E.H. & Butler, W.H. 1976
Barrow	Barrow	Osprey		1	Morris, K.D. 1983-1991, collated field notes
Barrow	Barrow	Osprey	no estimate		Storr, G.M. 1984. Birds of the Pilbara region. Rec. West. Aust. Mus. Suppl. No. 16
Barrow	Barrow	Osprey	no estimate		Sedgewick, E.H. 1978. West. Aust. Nat. 14, 85-108
Barrow	Barrow	Pied Oystercatcher		4	Butler, W.H. 1975. West. Aust. Nat. 13, 78-80
Barrow	Barrow	Pied Oystercatcher		1	Morris, K.D. 1983-1991, collated field notes
Barrow	Barrow	Pied Oystercatcher		2	RAOU-NRS Sedgwick, E.H. & Butler, W.H. 1976
Barrow	Barrow	Pied Oystercatcher	no estimate		Sedgewick, E.H. 1978. West. Aust. Nat. 14, 85-108
Barrow	Barrow	White-bellied Sea-Eagle	no estimate		Sedgewick, E.H. 1978. West. Aust. Nat. 14, 85-108
Baudin	Shark Bay	Caspian Tern		1	Burbidge, A.A. & Fuller, P.J. September 1997
Baudin	Shark Bay	Caspian Tern		1	Morris, K.D. September 1989
Baudin	Shark Bay	Crested Tern	no estimate		Morris, K.D. September 1989
Baudin	Shark Bay	Osprey	no estimate		Morris, K.D. 1983-1991, collated field notes
Baudin	Shark Bay	Osprey		1	Burbidge, A.A. & Fuller, P.J. September 1997
Baudin	Shark Bay	Osprey		1	Morris, K.D. September 1989
Baudin	Shark Bay	Silver Gull	no estimate		Morris, K.D. September 1989
Baudin	Shark Bay	Silver Gull		ca 15	Fuller, P.J. and Burbidge, A.A., May 1997
Baudin	Shark Bay	Wedge-tailed Shearwater	11-100		Serventy, D.L. 1972. Emu 72, 175-177
Beacon (Lowendal Is)	Lowendal Islands	Crested Tern		ca 4500	Nicholson, C. Records of the Western Australian Musuem 19, 241
Beacon (Lowendal Is)	Lowendal Islands	Crested Tern		ca 850	Nicholson, C. Records of the Western Australian Musuem 19, 241
Beacon (Lowendal Is)	Lowendal Islands	Lesser Crested Tern			Nicholson, C. Records of the Western Australian Musuem 19, 241
Beacon (Lowendal Is)	Lowendal Islands	Lesser Crested Tern	1	ca 700	Nicholson, C. Records of the Western Australian Musuem 19. 241

Bandle (Esta)         Lancelin - Dongan         Bridder Term         1000         Fuller /P. Longeline - Lancelin - Dongan         Bridder Term         1000           Beagle (Esta)         Lancelin - Dongan         Bridder Term         1000         Fuller /P. Longeline - Lancelin - Dongan         Bridder Term           Beagle (Esta)         Lancelin - Dongan         Bridder Term         1000         1000         Fuller /P. Longeline - Lancelin - Dongan         Bridder Term           Beagle (Esta)         Lancelin - Dongan         Bridder Term         1000         1000         Fuller /P. Longeline - Lancelin - Dongan at Bridder Term         10000         10000         10000         10000         10000         10000         10000         10000         10000         10000         10000         10000         10000         10000         10000         10000         10000         10000         100000         100000         10000	ISLAND	GROUP	BIRD_NAME	ESTIMATE	NUMBER	REFTXT
Besige (East)         Lancelin - Dongram         Binder Term         101-500         Fuller, P.J. January-Persang-Persang 1991           Bergle (East)         Lancelin - Dongram         Captor Term         N         1         Fuller, P.J. January-Persang-Persang 1991           Bergle (East)         Lancelin - Dongram         Captor Term         N         1         Fuller, P.J. January-Persang-Persang 18005 survey)           Bergle (East)         Lancelin - Dongram         Operative         1         Fuller, P.J. January-Persang 18005 survey)           Bergle (East)         Lancelin - Dongram         Ned Cormonant         10         Fuller, P.J. January-Persang 18005 survey)           Bergle (East)         Lancelin - Dongram         Ned Cormonant         10         Fuller, P.J. January-Persang 18005 survey)           Bergle (East)         Lancelin - Dongram         Wedge-tailed Sharawater         10         Fuller, P.J. January-Persang 1901           Bergle (East)         Lancelin - Dongram         Wedge-tailed Sharawater         10         Fuller, P.J. January-Persang 1901           Bergle (East)         Lancelin - Dongram         Wedge-tailed Sharawater         10         Fuller, P.J. January-Persang 1901           Bergle (East)         Lancelin - Dongram         Wedge-tailed Sharawater         10         Fuller, P.J. January-Persang 1901           Bergle (Cast)	Beacon (Lowendal Is)	Lowendal Islands	Silver Gull	no estimate		Robinson, T. 1989.
Besige (Esta)         Lanceln - Dorgan         Bindle Ten         no estimate         Fird, J.R. Error (J.S. 251, 45, 183-203           Besige (Esta)         Lanceln - Dorgan         Caspin Ten         1         Fird, J.R. Error (J.S. 251, 45, 251, 44, 181-203           Besige (Esta)         Lanceln - Dorgan         Caspin Ten         1         Fird, J.R. Error (J.S. 251, 451, 451, 451, 451, 451, 451, 451, 4	Beagle (East)	Lancelin - Dongara	Bridled Tern	501-1,000		Fuller,P.J. (unpublished - Lancelin-Dongara islands survey)
Besign E (Est)         Lancelin - Dorganu         Caspin Term         Fuller P.J. (unpublished - Lancelin - Dorganu Borger)         Fuller P.J. (unpublished - Lancelin - Dorganu Bridde Term no estimate PL (P.J. 4) (PJ - J. 4) (P	Beagle (East)	Lancelin - Dongara	Bridled Tern	101-500		Fuller, P.J. January/February 1991
Besige (East)         Lancelin - Dongara         Congara         Ford, JR. Ernic 64, 129-144, 818-303           Besige (East)         Lancelin - Dongara         Peed Cornorati         no estimate         Fuller PJ. (unpublished - Lancelin- Dongara Bialnds survey)           Besige (East)         Lancelin - Dongara         Peed Cornorati         no estimate         Fuller PJ. (unpublished - Lancelin- Dongara Bialnds survey)           Besige (East)         Lancelin - Dongara         Sever Gul         Peed Cornorati         No         Sever Gul         Peed Cornorati         No         Sever Gul         PL         Ford, JR. Ernic 64, 201-444, 811-303         Severy)         Severy         Sev	Beagle (East)	Lancelin - Dongara	Bridled Tern	no estimate		Ford, J.R. Emu 64, 129-144 & 181-203
Bangia (Esta)         Luncelin - Dongram         Oprige         I         Fuller P.J. (unpublished - Lancelin-Dongram islands survey)           Bedgia (Esta)         Luncelin - Dongram         Ped Corroront         101:500         Ford J. R. Funcel, J. Luncelin - Dongram islands survey)           Bedgia (Esta)         Luncelin - Dongram         Share Cull         Pord J. R. Funcel, J. Luncelin - Dongram islands survey)           Bedgia (Esta)         Luncelin - Dongram         Share Cull         Pord J. R. Funcel, J. Luncelin - Dongram islands survey)           Bedgia (Esta)         Luncelin - Dongram         Wedge-tailed Sharemeter no estimate         Ford J. R. Funcel, J. Luncelin - Dongram islands survey)           Bedgia (Esta)         Luncelin - Dongram         Welfe-factad Sharemeter no estimate         Ford J. R. Funcel, J. Luncelin - Dongram islands survey)           Bedgia (Esta)         Luncelin - Dongram         Welfe-factad Sharemeter no estimate         Ford J. R. Funcel, J. Luncelin - Luncelin - Dongram islands survey)           Bedgia (Gram)         Luncelin - Dongram         Bidiad Term         no estimate         Ford J. R. Funcel, J. Luncelin A to J. Stare J. Luncelin - Dongram islands survey)           Bedgia (Gram)         Luncelin - Dongram         Bidiad Term         no estimate         Ford J. R. Funcel, J. Luncelin - Dongram islands survey)           Bedgia (North-west)         Luncelin - Dongram         Bidiad Term         no estimate	Beagle (East)	Lancelin - Dongara	Caspian Tern		1	Fuller,P.J. (unpublished - Lancelin-Dongara islands survey)
Bangle (Edst)         Lancelin - Dorgan         Pied Cormont         10         Full - F.V. (unpublished - Lancelin-Dorgan is survey)           Bergle (Edst)         Lancelin - Dorgan         Siker Gul         2         Ford, J.R. Erms 64, 124-44, 8 181-303           Bergle (Edst)         Lancelin - Dorgan         Siker Gul         Ford, J.R. Erms 64, 124-44, 8 181-303           Bergle (Edst)         Lancelin - Dorgan         Wedge-sailed Shearwater         Ford, J.R. Erms 64, 126, 126, 143, 151-303           Bergle (Edst)         Lancelin - Dorgan         Wedge-sailed Shearwater         ro estimate         Ford, J.R. Erms 64, 126, 126, 144, 518-303           Bergle (Edst)         Lancelin - Dorgan         Wedge-sailed Shearwater         ro estimate         Ford, J.R. Erms 64, 126, 126, 144, 518-303           Bergle (Edst)         Lancelin - Dorgan         Romeats Stom-Prefit         ro estimate         Ford, J.R. Erms 64, 126, 126, 444, 518-303           Bergle (Grun)         Lancelin - Dorgan         Brode Time         ro estimate         Ford, J.R. Erms 64, 126, 444, 518-303           Bergle (North-West)         Lancelin - Dorgan         Brode Time         ro estimate         Ford, J.R. Erms 64, 126, 446, 518-303           Bergle (North-West)         Lancelin - Dorgan         Brode Cormont         10, 500         Full - P.J. (unpublished - Lancelin - Dorgan is kinds survey)           Bergle (Nor	Beagle (East)	Lancelin - Dongara	Caspian Tern		1	Ford, J.R. Emu 64, 129-144 & 181-203
Bangle (Edst)         Lancelin - Dorgan         Pied Cormont         10         Full - F.V. (unpublished - Lancelin-Dorgan is survey)           Bergle (Edst)         Lancelin - Dorgan         Siker Gul         2         Ford, J.R. Erms 64, 124-44, 8 181-303           Bergle (Edst)         Lancelin - Dorgan         Siker Gul         Ford, J.R. Erms 64, 124-44, 8 181-303           Bergle (Edst)         Lancelin - Dorgan         Wedge-sailed Shearwater         Ford, J.R. Erms 64, 126, 126, 143, 151-303           Bergle (Edst)         Lancelin - Dorgan         Wedge-sailed Shearwater         ro estimate         Ford, J.R. Erms 64, 126, 126, 144, 518-303           Bergle (Edst)         Lancelin - Dorgan         Wedge-sailed Shearwater         ro estimate         Ford, J.R. Erms 64, 126, 126, 144, 518-303           Bergle (Edst)         Lancelin - Dorgan         Romeats Stom-Prefit         ro estimate         Ford, J.R. Erms 64, 126, 126, 444, 518-303           Bergle (Grun)         Lancelin - Dorgan         Brode Time         ro estimate         Ford, J.R. Erms 64, 126, 444, 518-303           Bergle (North-West)         Lancelin - Dorgan         Brode Time         ro estimate         Ford, J.R. Erms 64, 126, 446, 518-303           Bergle (North-West)         Lancelin - Dorgan         Brode Cormont         10, 500         Full - P.J. (unpublished - Lancelin - Dorgan is kinds survey)           Bergle (Nor	Beagle (East)	Lancelin - Dongara	Osprey		1	Fuller,P.J. (unpublished - Lancelin-Dongara islands survey)
Bangin (sam)         Luncelin - Dongana         Silver Cuit         2-10         Full regular (sam)         Full regular (sam) <t< td=""><td>Beagle (East)</td><td>Lancelin - Dongara</td><td>Pied Cormorant</td><td>no estimate</td><td></td><td></td></t<>	Beagle (East)	Lancelin - Dongara	Pied Cormorant	no estimate		
Boogie (East)         Lancelin - Dongara         Witer Guil         12         Food, 12:e Find, 42:e Find, 44: 181-203           Beagle (East)         Lancelin - Dongara         Wedge-tailed Shearwater in estimate         Fuller, P.J. January/February 1931           Beagle (East)         Lancelin - Dongara         Wedge-tailed Shearwater in estimate         Fuller, P.J. January/February 1931           Beagle (East)         Lancelin - Dongara         Wedge-tailed Shearwater in estimate         Fuller, P.J. January/February 1931           Beagle (East)         Lancelin - Dongara         White-faced Stimm-Feteri         no estimate         Fuller, P.J. January/February 1931           Beagle (Gorub)         Lancelin - Dongara         Bioled Term         no estimate         Dining. J.N. & Woeller, R.D. 1980. Cerelin 41, 107-112           Beagle (North-west)         Lancelin - Dongara         Bioled Term         no estimate         Policy P.J. (unpublished - Lancelin Dongara islands survey)           Beagle (North-west)         Lancelin - Dongara         Bioled Term         no estimate         Fuller, P.J. (unpublished - Lancelin Dongara islands survey)           Beagle (North-west)         Lancelin - Dongara         Roseare Term         no estimate         Fuller, P.J. (unpublished - Lancelin Dongara islands survey)           Beagle (North-west)         Lancelin - Dongara         Roseare Term         11:100         Fuller, P.J. January/F	Beagle (East)	Lancelin - Dongara	Pied Cormorant	101-500		Ford, J.R. Emu 64, 129-144 & 181-203
Bangle (East)         Luncelin - Dongara         Niker Gul         12         Ford, 126-144 & 161-203           Bedge (East)         Lancelin - Dongara         Wedge-talled Shearwattr         no estimate         Fuller, P.J. January/February 1901           Bedge (East)         Lancelin - Dongara         Wedge-talled Shearwattr         no estimate         Fuller, P.J. January/February 1901           Bedge (East)         Lancelin - Dongara         Withe-faced Shorm-Petrel         no estimate         Fuller, P.J. January/February 1901           Bedge (East)         Lancelin - Dongara         Withe-faced Shorm-Petrel         no estimate         Ford, J.P. Et al. (J.P. 14, J.P. 14,	Beagle (East)	Lancelin - Dongara	Silver Gull	2-10		Fuller,P.J. (unpublished - Lancelin-Dongara islands survey)
Bengie (Eas)         Lancelin - Dongran         Wedge-tailed Sharawater in cestimate         FUER PJ. (impublished - Lancelin-Dongran islands survery)           Beagle (Eas)         Lancelin - Dongran         Wither-faced Storm-Petrel in cestimate         FUER J. (inpublished - Lancelin-Dongran islands survery)           Beagle (Eas)         Lancelin - Dongran         Wither-faced Storm-Petrel in cestimate         FUER J. (inpublished - Lancelin-Dongran islands survery)           Beagle (Confu-west)         Lancelin - Dongran         Brode Sterm         no estimate         FUER J. (inpublished - Lancelin-Dongran islands survery)           Beagle (Norm-west)         Lancelin - Dongran         Brode Term         no estimate         FUER P.J. (inpublished - Lancelin-Dongran islands survery)           Beagle (Norm-west)         Lancelin - Dongran         Brode Term         no estimate         FuER P.J. (inpublished - Lancelin-Dongran islands survery)           Beagle (Norm-west)         Lancelin - Dongran         Brode Term         no estimate         FuER P.J. (inpublished - Lancelin-Dongran islands survery)           Beagle (Norm-west)         Lancelin - Dongran         Roseate Term         no estimate         FuER P.J. (inpublished - Lancelin-Dongran islands survery)           Beagle (Norm-west)         Lancelin - Dongran         Roseate Term         no estimate         FuER P.J. (inpublished - Lancelin-Dongran islands survery)           Beagle (Norm-west)	Beagle (East)	Lancelin - Dongara	Silver Gull		12	Ford, J.R. Emu 64, 129-144 & 181-203
Benge (Ensit)         Lancelin - Dongara         Wedge-balled Shearvater         In estimate         Ford, J.R. Emi 64, 129-144.8 161-203           Beagle (East)         Lancelin - Dongara         White-faced Storm-Peter         no estimate         Fuller, P.J. (nopublished - Lancelin-Dongara islands survey)           Beagle (East)         Lancelin - Dongara         Bridled Term         no estimate         Dunlop, J.N. & Wooller, R.D. 1990. Corelia 14, 107-112           Beagle (North-west)         Lancelin - Dongara         Bridled Term         no estimate         Ford, J.R. Emi 64, 129-144.8 161-203           Beagle (North-west)         Lancelin - Dongara         Bridled Term         no estimate         Ford, J.R. Emi 64, 129-144.8 161-203           Beagle (North-west)         Lancelin - Dongara         Bridled Term         no estimate         Ford, J.R. Emi 64, 129-144.8 161-203           Beagle (North-west)         Lancelin - Dongara         Bridle Term         no estimate         Ford, J.R. Emi 64, 129-144.8 161-203           Beagle (North-west)         Lancelin - Dongara         Rescale Term         no estimate         Ford, J.R. Emi 64, 129-144.8 161-203           Beagle (North-west)         Lancelin - Dongara         Rescale Term         no estimate         Ford, J.R. Emi 64, 129-144.8 161-203           Beagle (North-west)         Lancelin - Dongara         Sinter Guill         110         Fuller, P	Beagle (East)	Lancelin - Dongara	Wedge-tailed Shearwater	101-500		Fuller, P.J. January/February 1991
Benge (Ensit)         Lancelin - Dongara         Wedge-balled Shearvater         In estimate         Ford, J.R. Emi 64, 129-144.8 161-203           Beagle (East)         Lancelin - Dongara         White-faced Storm-Peter         no estimate         Fuller, P.J. (nopublished - Lancelin-Dongara islands survey)           Beagle (East)         Lancelin - Dongara         Bridled Term         no estimate         Dunlop, J.N. & Wooller, R.D. 1990. Corelia 14, 107-112           Beagle (North-west)         Lancelin - Dongara         Bridled Term         no estimate         Ford, J.R. Emi 64, 129-144.8 161-203           Beagle (North-west)         Lancelin - Dongara         Bridled Term         no estimate         Ford, J.R. Emi 64, 129-144.8 161-203           Beagle (North-west)         Lancelin - Dongara         Bridled Term         no estimate         Ford, J.R. Emi 64, 129-144.8 161-203           Beagle (North-west)         Lancelin - Dongara         Bridle Term         no estimate         Ford, J.R. Emi 64, 129-144.8 161-203           Beagle (North-west)         Lancelin - Dongara         Rescale Term         no estimate         Ford, J.R. Emi 64, 129-144.8 161-203           Beagle (North-west)         Lancelin - Dongara         Rescale Term         no estimate         Ford, J.R. Emi 64, 129-144.8 161-203           Beagle (North-west)         Lancelin - Dongara         Sinter Guill         110         Fuller, P	Beagle (East)	Lancelin - Dongara	Wedge-tailed Shearwater	no estimate		Fuller, P.J. (unpublished - Lancelin-Dongara islands survey)
Bengie (Eait)         Lancelin - Dongara Mithe faced Storm-Petre In o estimate         Fieldre, P.J. (unpublished - Lancelin - Dongara lisands survey)           Beagie (Gran)         Lancelin - Dongara         Röseste Tern         no estimate         Ford. J.R. Ern 64, 129-144 & 161-203           Beagie (North-west)         Lancelin - Dongara         Brided Tern         no estimate         Fuller, P.J. (unpublished - Lancelin - Dongara lisands survey)           Beagie (North-west)         Lancelin - Dongara         Brided Tern         no estimate         Fuller, P.J. (unpublished - Lancelin - Dongara lisands Survey)           Beagie (North-west)         Lancelin - Dongara         Brided Tern         no estimate         270         Fuller, P.J. (unpublished - Lancelin - Dongara lisands survey)           Beagie (North-west)         Lancelin - Dongara         Röseste Tern         no estimate         1100         Ford. J.R. Ern 64, 129-144 & 161-203           Beagie (North-west)         Lancelin - Dongara         Röseste Tern         no estimate         1100         Ford. J.R. Ern 64, 129-144 & 161-203           Beagie (North-west)         Lancelin - Dongara         Röseste Tern         no estimate         1100         Ford. J.R. Ern 64, 129-144 & 161-203           Beagie (North-west)         Lancelin - Dongara         Röseste Tern         no estimate         1100         Ford. J.R. Ern 64, 129-144 & 161-203	Beagle (East)					
Beage         Converging         Researe Tem         no estimate         Dunlop, J.N. & Wooller, R.D. 1990. Corella 14, 107-112           Beagle (North-west)         Lancelin - Dongran         Bridde Tem         no estimate         Fold, J.R. Emu 64, 129-144 & 181-203           Beagle (North-west)         Lancelin - Dongran         Bridde Tem         no estimate         Fold, J.R. Emu 64, 129-144 & 181-203           Beagle (North-west)         Lancelin - Dongran         Pied Cornorant         101-500         Fuller, P.J. January/Foburary 1991           Beagle (North-west)         Lancelin - Dongran         Roscato Tem         no estimate         Fuller, P.J. January/Foburary 1991           Beagle (North-west)         Lancelin - Dongran         Roscato Tem         no estimate         Fuller, P.J. January/Foburary 1991           Beagle (North-west)         Lancelin - Dongran         Wedge-failed Shearwater         no estimate         Fold, P.J. January/Foburary 1991           Beagle (North-west)         Lancelin - Dongran         Wedge-failed Shearwater         no estimate         Fold, P.J. January/Foburary 1991           Beagle (South-west)         Lancelin - Dongran         Bridde Tem         no estimate         Fold, P.J. January/Foburary 1991           Beagle (South-west)         Lancelin - Dongran         Bridde Tem         no estimate         Fold, P.J. January/Foburary 1991	Beagle (East)					Fuller,P.J. (unpublished - Lancelin-Dongara islands survey)
Beagie (group)         Lancelin - Dongara         Roseate Term         no estimate         Dunlop, J.N.8 Wooller, R.D. 1990. Corella 14, 107-112           Beagie (North-west)         Lancelin - Dongara         Bridled Term         no estimate         Fold, J.R. Emu 64, 129-144 & 181-203           Beagie (North-west)         Lancelin - Dongara         Bridled Term         101-500         Fuller, P.J. anuary/Fobruary 1991           Beagie (North-west)         Lancelin - Dongara         Piel Corrorant         101         FOI         Fuller, P.J. anuary/Fobruary 1991           Beagie (North-west)         Lancelin - Dongara         Roseate Term         no estimate         Fuller, P.J. anuary/Fobruary 1991           Beagie (North-west)         Lancelin - Dongara         Roseate Term         no estimate         Fuller, P.J. anuary/Fobruary 1991           Beagie (North-west)         Lancelin - Dongara         Silver Gull         2-10         Fuller, P.J. anuary/Fobruary 1991           Beagie (North-west)         Lancelin - Dongara         Silver Gull         2-10         Fuller, P.J. anuary/Fobruary 1991           Beagie (North-west)         Lancelin - Dongara         Wedge-laidel Sharwater         no estimate         Fuller, P.J. anuary/Fobruary 1991           Beagie (South-west)         Lancelin - Dongara         Bridel Term         no estimate         Fuller, P.J. anuary/Fobruary 1991	Beagle (East)	Lancelin - Dongara	White-faced Storm-Petrel	no estimate		Ford, J.R. Emu 64, 129-144 & 181-203
Beage (North-west)         Lancelin - Dongara         Bridled Term         no estimate         Fuller, P.J. (unpublished - Lancelin-Dongara islands survey)           Beage (North-west)         Lancelin - Dongara         Bridled Term         101-500         Folder, P.J. anuary/February 1991           Beage (North-west)         Lancelin - Dongara         Pied Cormorant         101-500         Fuller, P.J. anuary/February 1991           Beage (North-west)         Lancelin - Dongara         Red Cormorant         101-500         Fuller, P.J. anuary/February 1991           Beage (North-west)         Lancelin - Dongara         Roseate Term         10-500         Fuller, P.J. anuary/February 1991           Beage (North-west)         Lancelin - Dongara         Roseate Term         11-100         Fuller, P.J. anuary/February 1991           Beage (North-west)         Lancelin - Dongara         Roseate Term         11-100         Fuller, P.J. anuary/February 1991           Beage (North-west)         Lancelin - Dongara         Wedge-laide Sharawiter         no estimate         Fuller, P.J. anuary/February 1991           Beage (North-west)         Lancelin - Dongara         Bridel Term         no estimate         Fuller, P.J. anuary/February 1991           Beage (North-west)         Lancelin - Dongara         Bridel Term         no estimate         Fuller, P.J. anuary/February 1991           Be	Beagle (group)					
Beage         Ford, JR. Emu 64, 129-144 & 181-203           Beage (North-west)         Lancelin - Dongara         Bridled Tem         101         600         Fuller, P.J. January/February 1991           Beage (North-west)         Lancelin - Dongara         Pied Cormorant         101         600         Fuller, P.J. January/February 1991           Beage (North-west)         Lancelin - Dongara         Roseate Tern         no estimate         Fuller, P.J. January/February 1991           Beage (North-west)         Lancelin - Dongara         Roseate Tern         11-100         Fuller, P.J. January/February 1991           Beage (North-west)         Lancelin - Dongara         Roseate Tern         11-100         Fuller, P.J. January/February 1991           Beage (North-west)         Lancelin - Dongara         Silver Guil         2-10         Fuller, P.J. January/February 1991           Beage (North-west)         Lancelin - Dongara         Wedge-failed Shearwater         no estimate         Fuller, P.J. (unpublished - Lancelin - Dongara islands survey)           Beage (South-west)         Lancelin - Dongara         Bridled Tern         no estimate         Fuller, P.J. (unpublished - Lancelin - Dongara islands survey)           Beage (South-west)         Lancelin - Dongara         Bridled Tern         no estimate         Fuller, P.J. (unpublished - Lancelin - Dongara islands survey)           Beage	Beagle (North-west)					
Bangle (North-west)Lancelin - DongaraBridled Tom101-500Fuller, P.J. January/February 1991Beagle (North-west)Lancelin - DongaraPied Cormorant101-500Fuller, P.J. January/February 1991Beagle (North-west)Lancelin - DongaraRoseate Termno estimateFuller, P.J. January/February 1991Beagle (North-west)Lancelin - DongaraRoseate Termno estimateFuller, P.J. January/February 1991Beagle (North-west)Lancelin - DongaraRoseate Term11-100Ford, J.R. Ernu 64, 129-144 & 181-203Beagle (North-west)Lancelin - DongaraWedge-tailed Shearwaterno estimateFuller, P.J. January/February 1991Beagle (South-west)Lancelin - DongaraBridled Termno estimateFuller, P.J. January/February 1991Beagle (South-west)Lancelin - DongaraBridled Termno estimateFord, J.R. Ernu 64, 129-144 & 181-203Beagle (South-west)Lancelin - DongaraBridled Termno estimateFord, J.R. Ernu 64, 129-144 & 181-203Beagle (South-west)Lancelin - DongaraBridled Termno estimateFord, J.R. Ernu 64, 129-144 & 181-203Beagle (South-west)Lancelin - DongaraBridled	Beagle (North-west)	Lancelin - Dongara	Bridled Tern	no estimate		
Beagle (North-west)Lancelin - DongaraPied CormorantPied SourbackPieller, P.J. January/February 1991Beagle (North-west)Lancelin - DongaraRoseate Ternno estimateFuller, P.J. January/February 1991Beagle (North-west)Lancelin - DongaraRoseate Tern11.00Fuller, P.J. January/February 1991Beagle (North-west)Lancelin - DongaraRoseate Tern11.00Fuller, P.J. January/February 1991Beagle (North-west)Lancelin - DongaraWedge-tailed ShearwaterIn estimateFuller, P.J. January/February 1991Beagle (North-west)Lancelin - DongaraWedge-tailed ShearwaterIn estimateFuller, P.J. January/February 1991Beagle (North-west)Lancelin - DongaraWedge-tailed ShearwaterIn estimateFuller, P.J. January/February 1991Beagle (North-west)Lancelin - DongaraBridled TernIn estimateFuller, P.J. January/February 1991Beagle (South-west)Lancelin - DongaraBridled TernIn estimateFuller, P.J. Junuary/February 1991Beagle (South-west)Lancelin - DongaraBridled TernIn estimateFuller, P.J. Junuary/February 1991Beagle (South-west)Lancelin - DongaraBridled TernIn estimateFuller, P.J. Junuary/February 1991Beagle (South-west)Lancelin - DongaraBridled TernIn estimateFord, J.R. Ern 64, 129-144 & 181-203Beagle (South-west)Lancelin - DongaraWhite-belled Sae-EagleIFord, J.R. Ern 64, 129-144 & 181-203Beagle South-west)Lancelin - DongaraBrown BoodyIn	Beagle (North-west)		Bridled Tern	101-500		
BeagleIncelin - DongaraRoseate Temno estimateFuller, P.J. (unpublished - Lancelin-Dongara Islands survery)BeagleNorth-west)Lancelin - DongaraSiver Gull2-10Fuller, P.J. (unpublished - Lancelin-Dongara Islands survery)BeagleNorth-west)Lancelin - DongaraWedge-tailed ShearwaterNo estimateFuller, P.J. (unpublished - Lancelin-Dongara Islands survery)Beagle(North-west)Lancelin - DongaraWedge-tailed ShearwaterNo estimateFuller, P.J. (unpublished - Lancelin - Dongara Islands survery)Beagle(North-west)Lancelin - DongaraWedge-tailed ShearwaterNo estimateFuller, P.J. (unpublished - Lancelin - Dongara Islands survery)Beagle(North-west)Lancelin - DongaraBrided Temno estimateFuller, P.J. (unpublished - Lancelin-Dongara Islands survery)BeagleSouth-west)Lancelin - DongaraBrided Temno estimateFuller, P.J. (unpublished - Lancelin-Dongara Islands survery)BeagleSouth-west)Lancelin - DongaraBrided Temno estimateFord, J.R. Ernu 64, 129-144 & 181-203BeagleSouth-west)Lancelin - DongaraBrided Temno estimateFord, J.R. Ernu 64, 129-144 & 181-203BeagleSouth-west)Lancelin - DongaraBrided Temno estimateFord, J.R. Ernu 64, 129-144 & 181-203BeagleSouth-west)Lancelin - DongaraBrided Temno estimateFord, J.R. Ernu 64, 129-144 & 181-203BeagleSouth-west)Lancelin - DongaraWhite-belied Sea-Eagle1Fuller, P.J. (unpublishe	Beagle (North-west)		Pied Cormorant			
BeagleIncelin - DongaraRoseate Temno estimateFuller, P.J. (unpublished - Lancelin-Dongara Islands survery)BeagleNorth-west)Lancelin - DongaraSiver Gull2-10Fuller, P.J. (unpublished - Lancelin-Dongara Islands survery)BeagleNorth-west)Lancelin - DongaraWedge-tailed ShearwaterNo estimateFuller, P.J. (unpublished - Lancelin-Dongara Islands survery)Beagle(North-west)Lancelin - DongaraWedge-tailed ShearwaterNo estimateFuller, P.J. (unpublished - Lancelin - Dongara Islands survery)Beagle(North-west)Lancelin - DongaraWedge-tailed ShearwaterNo estimateFuller, P.J. (unpublished - Lancelin - Dongara Islands survery)Beagle(North-west)Lancelin - DongaraBrided Temno estimateFuller, P.J. (unpublished - Lancelin-Dongara Islands survery)BeagleSouth-west)Lancelin - DongaraBrided Temno estimateFuller, P.J. (unpublished - Lancelin-Dongara Islands survery)BeagleSouth-west)Lancelin - DongaraBrided Temno estimateFord, J.R. Ernu 64, 129-144 & 181-203BeagleSouth-west)Lancelin - DongaraBrided Temno estimateFord, J.R. Ernu 64, 129-144 & 181-203BeagleSouth-west)Lancelin - DongaraBrided Temno estimateFord, J.R. Ernu 64, 129-144 & 181-203BeagleSouth-west)Lancelin - DongaraBrided Temno estimateFord, J.R. Ernu 64, 129-144 & 181-203BeagleSouth-west)Lancelin - DongaraWhite-belied Sea-Eagle1Fuller, P.J. (unpublishe	Beagle (North-west)	Lancelin - Dongara	Pied Cormorant	101-500		Fuller, P.J. January/February 1991
Beagle (North-west)Lancelin - DongaraRoseate Tem11-100Ford, J.R. Ému 64, 129-144 & 181-203Beagle (North-west)Lancelin - DongaraWedge-tailed Shearwater11.100Fuller, P.J. January/February 1991Beagle (North-west)Lancelin - DongaraWedge-tailed Shearwaterno estimateFuller, P.J. January/February 1991Beagle (North-west)Lancelin - DongaraWedge-tailed Shearwaterno estimateFord, J.R. Emu 64, 122-144 & 181-203Beagle (North-west)Lancelin - DongaraWedge-tailed Shearwaterno estimateFord, J.R. Emu 64, 122-144 & 181-203Beagle (South-west)Lancelin - DongaraBridled Temno estimateFold, J.R. Emu 64, 122-144 & 181-203Beagle (South-west)Lancelin - DongaraBridled Temno estimateFuller, P.J. January/February 1991Beagle (South-west)Lancelin - DongaraBridled Temno estimateFord, J.R. Emu 64, 122-144 & 181-203Beagle (South-west)Lancelin - DongaraBridled Temno estimateFord, J.R. Emu 64, 122-144 & 181-203Beagle (South-west)Lancelin - DongaraOsprey1Fuller, P.J. January/February 1991Beagle (South-west)Lancelin - DongaraWhite-belled Sea-Eagle1Ford, J.R. Emu 64, 122-144 & 181-203Beagle (South-west)Lancelin - DongaraWhite-belled Sea-Eagle1Ford, J.R. Emu 64, 122-144 & 181-203Beagle (South-west)Lancelin - DongaraWhite-belled Sea-Eagle1Ford, J.R. Emu 64, 122-144 & 181-203Beagle (South-west)Lancelin - DongaraWhite-belled Sea-Eag			Roseate Tern	no estimate		
Beagle         (North-west)         Lancelin - Dongara         Wedge-tailed Shearwater         11:00         Fuller, P.J. (January/February 1991         ////////////////////////////////////	Beagle (North-west)		Roseate Tern	11-100		
Beagle[North-west]Lancelin - DongaraWedge-tailed Sheanwater11.00Fuller, P.J. January/February 1991Beagle(North-west)Lancelin - DongaraWedge-tailed Sheanwaterno estimateFuller, P.J. (unpublished - Lancelin-Dongara islands survey)Beagle(North-west)Lancelin - DongaraWedge-tailed Sheanwaterno estimateFold, J.R. Ernu 64, 129-144 & 181-203Beagle(Pilbara)PilbaraWedge-tailed Sheanwaterno estimateAbbott, I. 1979. Corella 3, 93-102BeagleSouth-west)Lancelin - DongaraBridled Ternno estimateFuller, P.J. January/February 1991BeagleSouth-west)Lancelin - DongaraBridled Ternno estimateFuller, P.J. January/February 1991BeagleSouth-west)Lancelin - DongaraBridled Ternno estimateFold, P.J. January/February 1991BeagleSouth-west)Lancelin - DongaraBridled Ternno estimateFold, P.J. January/February 1991BeagleSouth-west)Lancelin - DongaraWhite-belied Sea-Eagle1Fuller, P.J. (unpublished - Lancelin-Dongara Islands survey)BeagleSouth-west)Lancelin - DongaraWhite-belied Sea-Eagle1Ford, J.R. Ernu 64, 129-144 & 181-203BeagleSouth-west)Lancelin - DongaraBrown Booby501-1,000Kolichis, N. 1977. West. Aust. Nat. 13, 191-194BedoutPilbaraBrown Booby501-1,000Kolichis, N. 1977. West. Aust. Nat. 13, 191-194BedoutPilbaraBrown Boobyno estimateServenty, D.L., Serventy, V.	Beagle (North-west)	Lancelin - Dongara	Silver Gull	2-10		Fuller, P.J. (unpublished - Lancelin-Dongara islands survey)
Beagle (North-west)Lancelin - DongaraWedge-tailed Shearwaterno estimateFuller, P.J. (unpublished - Lancelin-Dongara islands survey)Beagle (North-west)Lancelin - DongaraWedge-tailed Shearwaterno estimateFord, J.R. Emu 6A, 129-144 & 181-203Beagle (South-west)Lancelin - DongaraBridled Ternno estimateFuller, P.J. (unpublished - Lancelin-Dongara islands survey)Beagle (South-west)Lancelin - DongaraBridled Ternno estimateFord, J.R. Emu 6A, 129-144 & 181-203Beagle (South-west)Lancelin - DongaraBridled Ternno estimateFord, J.R. Emu 6A, 129-144 & 181-203Beagle (South-west)Lancelin - DongaraWhite-belied Sea-Eagle1Ford, J.R. Emu 6A, 129-144 & 181-203Beagle (South-west)Lancelin - DongaraWhite-belied Sea-Eagle1Ford, J.R. Emu 6A, 129-144 & 181-203Beagle (South-west)Lancelin - DongaraWhite-belied Sea-Eagle1Ford, J.R. Emu 6A, 129-144 & 181-203Beagle (South-west)Lancelin - DongaraWhite-belied Sea-Eagle1Ford, J.R. Emu 6A, 129-144 & 181-203Beagle (South-west)Lancelin - DongaraWhite-belied Sea-Eagle1Ford, J.R. Emu 6A, 129-144 & 181-203Beagle (South-west)Lancelin - DongaraWhite-belied Sea-Eagle1Ford, J.R. Emu 6A, 129-144 & 181-203Beagle (South-west)Lancelin - DongaraWhite-belied Sea-Eagle1Ford, J.R. Emu 6A, 129-144 & 181-203Beagle (South-west)Lancelin - DongaraWhite-belied Sea-Eagle1Ford, J.R. Emu 6A, 129-144 & 181-203Beagle (So			Wedge-tailed Shearwater	11-100		
Beagle (Pilbara)         Pilbara         Wedge-tailed Shearwater         no estimate         Abbott, I. 1979. Corella 3, 93-102           Beagle (South-west)         Lancelin - Dongara         Bridled Tern         no estimate         Fuller, P.J. (unpublished - Lancelin-Dongara islands survey)           Beagle (South-west)         Lancelin - Dongara         Bridled Tern         no estimate         Folder, P.J. January/February 1991           Beagle (South-west)         Lancelin - Dongara         Bridled Tern         no estimate         Ford, J.R. Emu 64, 129-144 & 181-203           Beagle (South-west)         Lancelin - Dongara         White-bellied Sea-Eagle         1         Ford, J.R. Emu 64, 129-144 & 181-203           Beagle (South-west)         Lancelin - Dongara         White-bellied Sea-Eagle         1         Ford, J.R. Emu 64, 129-144 & 181-203           Beague (South-west)         Lancelin - Dongara         White-bellied Sea-Eagle         1         Fuller, P.J. (unpublished - Lancelin-Dongara islands survey)           Beadut         Pilbara         Brown Booby         1000         Kolichis, N. 1977. West. Aust. Nat. 13, 191-194           Bedout         Pilbara         Brown Booby         1,000-10,000         Boggs, W. & Watson, G. April 1999           Bedout         Pilbara         Brown Booby         no estimate         Abbott, I. 1972. Corella 3, 93-102           Bedo	Beagle (North-west)	•	Wedge-tailed Shearwater	no estimate		Fuller, P.J. (unpublished - Lancelin-Dongara islands survey)
Beagle (Pilbara)         Pilbara         Wedge-tailed Shearwater         no estimate         Abbott, I. 1979. Corella 3, 93-102           Beagle (South-west)         Lancelin - Dongara         Bridled Tern         no estimate         Fuller, P.J. (unpublished - Lancelin-Dongara islands survey)           Beagle (South-west)         Lancelin - Dongara         Bridled Tern         no estimate         Folder, P.J. January/February 1991           Beagle (South-west)         Lancelin - Dongara         Bridled Tern         no estimate         Ford, J.R. Emu 64, 129-144 & 181-203           Beagle (South-west)         Lancelin - Dongara         White-bellied Sea-Eagle         1         Ford, J.R. Emu 64, 129-144 & 181-203           Beagle (South-west)         Lancelin - Dongara         White-bellied Sea-Eagle         1         Ford, J.R. Emu 64, 129-144 & 181-203           Beague (South-west)         Lancelin - Dongara         White-bellied Sea-Eagle         1         Fuller, P.J. (unpublished - Lancelin-Dongara islands survey)           Beadut         Pilbara         Brown Booby         1000         Kolichis, N. 1977. West. Aust. Nat. 13, 191-194           Bedout         Pilbara         Brown Booby         1,000-10,000         Boggs, W. & Watson, G. April 1999           Bedout         Pilbara         Brown Booby         no estimate         Abbott, I. 1972. Corella 3, 93-102           Bedo	Beagle (North-west)	Lancelin - Dongara	Wedge-tailed Shearwater	no estimate		Ford, J.R. Emu 64, 129-144 & 181-203
Beagle (South-west)Lancelin - DongaraBridled Tern11-100Fuller, P.J. January/February 1991Beagle (South-west)Lancelin - DongaraBridled Ternno estimateFord, J.R. Emu 64, 129-144 & 181-203Beagle (South-west)Lancelin - DongaraOspreyIFuller, P.J. (unpublished - Lancelin-Dongara islands survey)Beagle (South-west)Lancelin - DongaraWhite-bellied Sea-Eagle1Ford, J.R. Emu 64, 129-144 & 181-203Beagle (South-west)Lancelin - DongaraWhite-bellied Sea-Eagle1Fuller, P.J. (unpublished - Lancelin-Dongara islands survey)Beagle (South-west)Lancelin - DongaraWhite-bellied Sea-Eagle1Fuller, P.J. (unpublished - Lancelin-Dongara islands survey)Beagle (South-west)Lancelin - DongaraWhite-bellied Sea-Eagle1Fuller, P.J. (unpublished - Lancelin-Dongara islands survey)Beagle (South-west)Lancelin - DongaraWhite-bellied Sea-Eagle1Fuller, P.J. (unpublished - Lancelin-Dongara islands survey)Beagle (South-west)Lancelin - DongaraWhite-bellied Sea-Eagle1Fuller, P.J. (unpublished - Lancelin-Dongara islands survey)Beagle (South-west)Lancelin - DongaraWhite-bellied Sea-Eagle1Haberley, S. June 1990BedoutPilbaraBrown Booby501-1,000Kolichis, N. 1977. West. Aust. Nat. 13, 191-194BedoutPilbaraBrown Boobyno estimateAbbott, I. 1979. Corella 3, 93-102BedoutPilbaraBrown Boobyno estimateAbbott, I. 1977. West. Aust. Aust. Nat. 18, 189-190BedoutPilb	Beagle (Pilbara)					Abbott, I. 1979. Corella 3, 93-102
Beagle (South-west)Lancelin - DongaraBridled Ternno estimateFord, J.R. Emu 64, 129-144 & 181-203Beagle (South-west)Lancelin - DongaraOsprey1Fuller, P.J. (unpublished - Lancelin-Dongara islands survey)Beagle (South-west)Lancelin - DongaraWhite-bellied Sea-Eagle1Ford, J.R. Emu 64, 129-144 & 181-203Beagle (South-west)Lancelin - DongaraWhite-bellied Sea-Eagle1Fuller, P.J. (unpublished - Lancelin-Dongara islands survey)Beadue (South-west)Lancelin - DongaraWhite-bellied Sea-Eagle1Haberley, B. June 1990BeaduntPilbaraBrown Booby501-1,000Kolichis, N. 1977. West. Aust. Nat. 13, 191-194BedoutPilbaraBrown Booby11200Fuller, P.J. & Morris, K.D. 1984, FNB 61BedoutPilbaraBrown Boobyno estimateServenty, D.L., Serventy, V.N & Watson, G. April 1999BedoutPilbaraBrown Boobyno estimateAbbott, 1 1979. Corella 3, 93-102BedoutPilbaraBrown Boobyno estimateAbbott, 1 1979. Corella 3, 93-102BedoutPilbaraBrown Boobyno estimateTunney, J.T. 1901. Emu 1, 73BedoutPilbaraBrown Boobyno estimateFuller, P.J. September 1981, FNB 44BedoutPilbaraBrown Boobyno estimateFuller, P.J. September 1981, FNB 44BedoutPilbaraBrown Boobyno estimateFuller, P.J. September 1981, FNB 44BedoutPilbaraBrown Booby1,000-10,000Storr, G.M. 1984. Birds of the Pilbara region. Rec. We	Beagle (South-west)	Lancelin - Dongara				
Beagle (South-west)Lancelin - DongaraOsprey1Fuller, P.J. (unpublished - Lancelin-Dongara islands survey)Beagle (South-west)Lancelin - DongaraWhite-bellied Sea-Eagle1Ford, J.R. Emu 64, 129-144 & 181-203Beagle (South-west)Lancelin - DongaraWhite-bellied Sea-Eagle1Fuller, P.J. (unpublished - Lancelin-Dongara islands survey)Beagle (South-west)Lancelin - DongaraWhite-bellied Sea-Eagle1Fuller, P.J. (unpublished - Lancelin-Dongara islands survey)BeaumontArchipelago of the RechercheCape Barren Goose1Haberley, B. June 1990BedoutPilbaraBrown Booby501-1,000Kolichis, N. 1977. West. Aust. Nat. 13, 191-194BedoutPilbaraBrown Booby11200Fuller, P.J. & Morris, K.D. 1984, FNB 61BedoutPilbaraBrown Boobyno estimateServenty, D.L., Serventy, V.N. & Warham, J. 1971. "Handbook of Australian Seabirds". A.H. and A.W. Reed, AdelaideBedoutPilbaraBrown Boobyno estimateAbbott, I. 1979. Corella 3, 93-102BedoutPilbaraBrown Boobyno estimateTunney, J.T. 1901. Emu 1, 73BedoutPilbaraBrown Boobyno estimateFuller, P.J. June 1982, FNB 44BedoutPilbaraBrown Boobyno estimateFuller, P.J. June 1982, FNB 44BedoutPilbaraBrown Boobyno estimateFuller, P.J. June 1982, FNB 44BedoutPilbaraBrown Booby1,000-10,000Storr, G.M. 1984. Birds of the Pilbara region. Rec. West. Aust. Mus. Suppl. No. 16Bedout <t< td=""><td>Beagle (South-west)</td><td>Lancelin - Dongara</td><td>Bridled Tern</td><td>11-100</td><td></td><td>Fuller, P.J. January/February 1991</td></t<>	Beagle (South-west)	Lancelin - Dongara	Bridled Tern	11-100		Fuller, P.J. January/February 1991
Beagle (South-west)Lancelin - DongaraWhite-bellied Sea-Eagle1Ford, J.R. Emu 64, 129-144 & 181-203Beagle (South-west)Lancelin - DongaraWhite-bellied Sea-Eagle1Fuller, P.J. (unpublished - Lancelin-Dongara islands survey)BeaumontArchipelago of the RechercheCape Barren Goose1Haberley, B. June 1990BedoutPilbaraBrown Booby501-1,000Kolichis, N. 1977. West. Aust. Nat. 13, 191-194BedoutPilbaraBrown Booby11200Fuller, P.J. & Morris, K.D. 1984, FNB 61BedoutPilbaraBrown Booby1,000-10,000Boggs, W. & Watson, G. April 1999BedoutPilbaraBrown Boobyno estimateServenty, D.L., Serventy, V.N & Warham, J. 1971. "Handbook of Australian Seabirds". A.H. and A.W. Reed, AdelaideBedoutPilbaraBrown Boobyno estimateAbbott, I. 1979. Corella 3, 93-102BedoutPilbaraBrown Boobyno estimateTunney, J.T. 1901. Emu 1, 73BedoutPilbaraBrown Boobyno estimateFuller, P.J. September 1981, FNB 44BedoutPilbaraBrown Booby1,000-10,000Storr, G.M. 1984, Birds of the Pilbara region. Rec. West. Aust. Mus. Suppl. No. 16BedoutPilbaraBrown Booby1,000-10,000Storr, G.M. 1984, Birds of the Pilbara region. Rec. West. Aust. Mus. Suppl. No. 16BedoutPilbaraBrown Booby1,000-10,000Storr, G.M. 1984, Birds of the Pilbara region. Rec. West. Aust. Mus. Suppl. No. 16BedoutPilbaraGrown Booby1,000-10,000Storr, G.M. 1984, Birds of the Pilbara re	Beagle (South-west)		Bridled Tern	no estimate		
Beagle (South-west)Lancelin - DongaraWhite-bellied Sea-Eagle1Ford, J.R. Emu 64, 129-144 & 181-203Beagle (South-west)Lancelin - DongaraWhite-bellied Sea-Eagle1Fuller, P.J. (unpublished - Lancelin-Dongara islands survey)BeaumontArchipelago of the RechercheCape Barren Goose1Haberley, B. June 1990BedoutPilbaraBrown Booby501-1,000Kolichis, N. 1977. West. Aust. Nat. 13, 191-194BedoutPilbaraBrown Booby11200Fuller, P.J. & Morris, K.D. 1984, FNB 61BedoutPilbaraBrown Booby1,000-10,000Boggs, W. & Watson, G. April 1999BedoutPilbaraBrown Boobyno estimateServenty, D.L., Serventy, V.N & Warham, J. 1971. "Handbook of Australian Seabirds". A.H. and A.W. Reed, AdelaideBedoutPilbaraBrown Boobyno estimateAbbott, I. 1979. Corella 3, 93-102BedoutPilbaraBrown Boobyno estimateTunney, J.T. 1901. Emu 1, 73BedoutPilbaraBrown Boobyno estimateFuller, P.J. September 1981, FNB 44BedoutPilbaraBrown Booby1,000-10,000Storr, G.M. 1984, Birds of the Pilbara region. Rec. West. Aust. Mus. Suppl. No. 16BedoutPilbaraBrown Booby1,000-10,000Storr, G.M. 1984, Birds of the Pilbara region. Rec. West. Aust. Mus. Suppl. No. 16BedoutPilbaraBrown Booby1,000-10,000Storr, G.M. 1984, Birds of the Pilbara region. Rec. West. Aust. Mus. Suppl. No. 16BedoutPilbaraGrown Booby1,000-10,000Storr, G.M. 1984, Birds of the Pilbara re		ů – – – – – – – – – – – – – – – – – – –	Osprey			
Beagle (South-west)Lancelin - DongaraWhite-bellied Sea-Eagle1Fuller, P.J. (unpublished - Lancelin-Dongara islands survey)BeaumontArchipelago of the RechercheCape Barren Goose1Haberley, B. June 1990BedoutPilbaraBrown Booby501-1,000Kolichis, N. 1977. West. Aust. Nat. 13, 191-194BedoutPilbaraBrown Booby11200Fuller, P.J. & Morris, K.D. 1984, FNB 61BedoutPilbaraBrown Booby1,000-10,000Boggs, W. & Watson, G. April 1999BedoutPilbaraBrown Boobyno estimateAbbott, I. 1979. Corella 3, 93-102BedoutPilbaraBrown Boobyno estimateAbbott, I. 1979. Corella 3, 93-102BedoutPilbaraBrown Boobyno estimateAbbott, I. 1979. Corella 3, 93-102BedoutPilbaraBrown Boobyno estimateTunney, J.T. 1901. Emu 1, 73BedoutPilbaraBrown Boobyno estimateFuller, P.J. September 1981, FNB 44BedoutPilbaraBrown Boobyno estimateFuller, P.J. June 1982, FNB 48aBedoutPilbaraBrown Booby1,000-10,000Storr, G.M. 1984. Birds of the Pilbara region. Rec. West. Aust. Mus. Suppl. No. 16BedoutPilbaraBrown Booby1,000-10,000Storr, G.M. 1984. Birds of the Pilbara region. Rec. West. Aust. Mus. Suppl. No. 16BedoutPilbaraCommon Noddyno estimateStorr, G.M. 1984. Birds of the Pilbara region. Rec. West. Aust. Mus. Suppl. No. 16BedoutPilbaraCommon Noddyno estimateServenty, D.L. 1952. Emu 52						
BeaumontArchipelago of the RechercheCape Barren Goose1Haberley, B. June 1990BedoutPilbaraBrown Booby501-1,000Kolichis, N. 1977. West. Aust. Nat. 13, 191-194BedoutPilbaraBrown Booby11200Fuller, P.J. & Morris, K.D. 1984, FNB 61BedoutPilbaraBrown Booby1,000-10,000Boggs, W. & Watson, G. April 1999BedoutPilbaraBrown Boobyno estimateServenty, D.L., Serventy, V.N & Warham, J. 1971. "Handbook of Australian Seabirds". A.H. and A.W. Reed, AdelaideBedoutPilbaraBrown Boobyno estimateAbbott, I. 1979. Corella 3, 93-102BedoutPilbaraBrown Boobyno estimateAbbott, I. 1979. Corella 3, 93-102BedoutPilbaraBrown Boobyno estimateTunney, J.T. 1901. Emu 1, 73BedoutPilbaraBrown Boobyno estimateTunney, J.T. 1901. Emu 1, 73BedoutPilbaraBrown Boobyno estimateFuller, P.J. September 1981, FNB 44BedoutPilbaraBrown Booby1,000-10,000Storr, G.M. 1984. Birds of the Pilbara region. Rec. West. Aust. Mus. Suppl. No. 16BedoutPilbaraBrown Booby1,000-10,000Storr, G.M. 1984. Birds of the Pilbara region. Rec. West. Aust. Mus. Suppl. No. 16BedoutPilbaraGormon Noddyno estimateStorr, G.M. 1984. Birds of the Pilbara region. Rec. West. Aust. Mus. Suppl. No. 16BedoutPilbaraCommon Noddyno estimateServenty, D.L., Serventy, V.N & Warham, J. 1971. "Handbook of Australian Seabirds". A.H. and A.W. Reed, Adelaide<	Beagle (South-west)				1	Fuller, P.J. (unpublished - Lancelin-Dongara islands survey)
BedoutPilbaraBrown Booby501-1,000Kolichis, N. 1977. West. Aust. Nat. 13, 191-194BedoutPilbaraBrown Booby11200Fuller, P. J. & Morris, K.D. 1984, FNB 61BedoutPilbaraBrown Booby1,000-10,000Boggs, W. & Watson, G. April 1999BedoutPilbaraBrown Boobyno estimateServenty, D.L., Serventy, V.N & Warham, J. 1971. "Handbook of Australian Seabirds". A.H. and A.W. Reed, AdelaideBedoutPilbaraBrown Boobyno estimateAbbott, I. 1979. Corella 3, 93-102BedoutPilbaraBrown Boobyno estimateTunney, J.T. 1901. Emu 1, 73BedoutPilbaraBrown Boobyno estimateTunney, J.T. 1901. Emu 1, 73BedoutPilbaraBrown Boobyno estimateFuller, P.J. September 1981, FNB 44BedoutPilbaraBrown Booby1,000-10,000Storr, G.M. 1984. Birds of the Pilbara region. Rec. West. Aust. Mus. Suppl. No. 16BedoutPilbaraBrown Booby1,000-10,000Storr, G.M. 1984. Birds of the Pilbara region. Rec. West. Aust. Mus. Suppl. No. 16BedoutPilbaraCommon Noddy1,000-10,000Storr, G.M. 1984. Birds of the Pilbara region. Rec. West. Aust. Mus. Suppl. No. 16BedoutPilbaraCommon Noddyno estimateServenty, D.L. 1952. Emu 52, 33-59BedoutPilbaraCommon Noddyno estimateServenty, D.L. 1952. Emu 52, 33-59BedoutPilbaraCommon Noddyno estimateServenty, D.L. 1952. Emu 52, 33-59BedoutPilbaraCommon Noddyno estimateServen	Beaumont	Archipelago of the Recherche	Cape Barren Goose		1	Haberley, B. June 1990
BedoutPilbaraBrown Booby1,000-10,000Boggs, W. & Watson, G. April 1999BedoutPilbaraBrown Boobyno estimateServenty, D.L., Serventy, V.N & Warham, J. 1971. "Handbook of Australian Seabirds". A.H. and A.W. Reed, AdelaideBedoutPilbaraBrown Boobyno estimateAbbott, I. 1979. Corella 3, 93-102BedoutPilbaraBrown Boobyno estimateAbbott, I. 1979. Corella 3, 93-102BedoutPilbaraBrown Boobyno estimateTunney, J.T. 1901. Emu 1, 73BedoutPilbaraBrown Boobyno estimateTunney, J.T. 1901. Emu 1, 73BedoutPilbaraBrown Boobyno estimateFuller, P.J. September 1981, FNB 44BedoutPilbaraBrown Booby1,000-10,000Storr, G.M. 1984. Birds of the Pilbara region. Rec. West. Aust. Mus. Suppl. No. 16BedoutPilbaraCommon Noddy1,000-10,000Storr, G.M. 1984. Birds of the Pilbara region. Rec. West. Aust. Mus. Suppl. No. 16BedoutPilbaraCommon Noddyno estimateServenty, D.L. 1952. Emu 52, 33-59BedoutPilbaraCommon Noddyno estimateServenty, D.L., Serventy, V.N & Warham, J. 1971. "Handbook of Australian Seabirds". A.H. and A.W. Reed, Adelaide	Bedout			501-1,000		
BedoutPilbaraBrown Boobyno estimateServenty, D.L., Serventy, V.N & Warham, J. 1971. "Handbook of Australian Seabirds". A.H. and A.W. Reed, AdelaideBedoutPilbaraBrown Boobyno estimateAbbott, I. 1979. Corella 3, 93-102BedoutPilbaraBrown Booby1,000-10,000Bush, T.E. & Lodge, G.A. 1977. West. Aust. Nat. 13, 189-190BedoutPilbaraBrown Boobyno estimateTunney, J.T. 1901. Emu 1, 73BedoutPilbaraBrown Boobyno estimateFuller, P.J. September 1981, FNB 44BedoutPilbaraBrown Booby1,000-10,000Storr, G.M. 1982, FNB 48aBedoutPilbaraBrown Booby1,000-10,000Storr, G.M. 1984. Birds of the Pilbara region. Rec. West. Aust. Mus. Suppl. No. 16BedoutPilbaraCommon Noddy1,000-10,000Storr, G.M. 1984. Birds of the Pilbara region. Rec. West. Aust. Mus. Suppl. No. 16BedoutPilbaraCommon Noddyno estimateServenty, D.L. 1952. Emu 52, 33-59BedoutPilbaraCommon Noddyno estimateServenty, D.L., Serventy, V.N & Warham, J. 1971. "Handbook of Australian Seabirds". A.H. and A.W. Reed, Adelaide	Bedout	Pilbara	Brown Booby		11200	Fuller, P.J. & Morris, K.D. 1984, FNB 61
BedoutPilbaraBrown Boobyno estimateServenty, D.L., Serventy, V.N & Warham, J. 1971. "Handbook of Australian Seabirds". A.H. and A.W. Reed, AdelaideBedoutPilbaraBrown Boobyno estimateAbbott, I. 1979. Corella 3, 93-102BedoutPilbaraBrown Booby1,000-10,000Bush, T.E. & Lodge, G.A. 1977. West. Aust. Nat. 13, 189-190BedoutPilbaraBrown Boobyno estimateTunney, J.T. 1901. Emu 1, 73BedoutPilbaraBrown Boobyno estimateFuller, P.J. September 1981, FNB 44BedoutPilbaraBrown Booby1,000-10,000Storr, G.M. 1982, FNB 48aBedoutPilbaraBrown Booby1,000-10,000Storr, G.M. 1984. Birds of the Pilbara region. Rec. West. Aust. Mus. Suppl. No. 16BedoutPilbaraCommon Noddy1,000-10,000Storr, G.M. 1984. Birds of the Pilbara region. Rec. West. Aust. Mus. Suppl. No. 16BedoutPilbaraCommon Noddyno estimateServenty, D.L. 1952. Emu 52, 33-59BedoutPilbaraCommon Noddyno estimateServenty, D.L., Serventy, V.N & Warham, J. 1971. "Handbook of Australian Seabirds". A.H. and A.W. Reed, Adelaide	Bedout	Pilbara	Brown Booby	1,000-10,000		Boggs, W. & Watson, G. April 1999
BedoutPilbaraBrown Boobyno estimateAbbott, I. 1979. Corella 3, 93-102BedoutPilbaraBrown Booby1,000-10,000Bush, T.E. & Lodge, G.A. 1977. West. Aust. Nat. 13, 189-190BedoutPilbaraBrown Boobyno estimateTunney, J.T. 1901. Emu 1, 73BedoutPilbaraBrown Boobyno estimateFuller, P.J. September 1981, FNB 44BedoutPilbaraBrown Booby1,000-10,000Storr, G.M. 1984. Birds of the Pilbara region. Rec. West. Aust. Mus. Suppl. No. 16BedoutPilbaraBrown Booby1,000-10,000Storr, G.M. 1984. Birds of the Pilbara region. Rec. West. Aust. Mus. Suppl. No. 16BedoutPilbaraCommon Noddy1,000-10,000Storr, G.M. 1984. Birds of the Pilbara region. Rec. West. Aust. Mus. Suppl. No. 16BedoutPilbaraCommon Noddyno estimateServenty, D.L. 1952. Emu 52, 33-59BedoutPilbaraCommon Noddyno estimateServenty, D.L., Serventy, V.N & Warham, J. 1971. "Handbook of Australian Seabirds". A.H. and A.W. Reed, Adelaide	Bedout					
BedoutPilbaraBrown Booby1,000-10,000Bush, T.E. & Lodge, G.A. 1977. West. Aust. Nat. 13, 189-190BedoutPilbaraBrown Boobyno estimateTunney, J.T. 1901. Emu 1, 73BedoutPilbaraBrown Boobyno estimateFuller, P.J. September 1981, FNB 44BedoutPilbaraBrown Boobyno estimate5500BedoutPilbaraBrown Booby1,000-10,000Storr, G.M. 1984. Birds of the Pilbara region. Rec. West. Aust. Mus. Suppl. No. 16BedoutPilbaraCommon Noddy1,000-10,000Storr, G.M. 1984. Birds of the Pilbara region. Rec. West. Aust. Mus. Suppl. No. 16BedoutPilbaraCommon Noddyno estimateServenty, D.L. 1952. Emu 52, 33-59BedoutPilbaraCommon Noddyno estimateServenty, D.L., Serventy, V.N & Warham, J. 1971. "Handbook of Australian Seabirds". A.H. and A.W. Reed, Adelaide	Bedout					
Bedout         Pilbara         Brown Booby         no estimate         Tunney, J.T. 1901. Emu 1, 73           Bedout         Pilbara         Brown Booby         no estimate         Fuller, P.J. September 1981, FNB 44           Bedout         Pilbara         Brown Booby         5500         Fuller, P.J. June 1982, FNB 48a           Bedout         Pilbara         Brown Booby         1,000-10,000         Storr, G.M. 1984. Birds of the Pilbara region. Rec. West. Aust. Mus. Suppl. No. 16           Bedout         Pilbara         Common Noddy         1,000-10,000         Storr, G.M. 1984. Birds of the Pilbara region. Rec. West. Aust. Mus. Suppl. No. 16           Bedout         Pilbara         Common Noddy         no estimate         Serventy, D.L. 1952. Emu 52, 33-59           Bedout         Pilbara         Common Noddy         no estimate         Serventy, D.L., Serventy, V.N & Warham, J. 1971. "Handbook of Australian Seabirds". A.H. and A.W. Reed, Adelaide	Bedout			1,000-10,000		Bush, T.E. & Lodge, G.A. 1977. West. Aust. Nat. 13, 189-190
Bedout         Pilbara         Brown Boobý         no estimate         Fuller, P.J. September 1981, FNB 44           Bedout         Pilbara         Brown Booby         5500         Fuller, P.J. June 1982, FNB 48a           Bedout         Pilbara         Brown Booby         1,000-10,000         Storr, G.M. 1984. Birds of the Pilbara region. Rec. West. Aust. Mus. Suppl. No. 16           Bedout         Pilbara         Common Noddy         1,000-10,000         Storr, G.M. 1984. Birds of the Pilbara region. Rec. West. Aust. Mus. Suppl. No. 16           Bedout         Pilbara         Common Noddy         no estimate         Serventy, D.L. 1952. Emu 52, 33-59           Bedout         Pilbara         Common Noddy         no estimate         Serventy, D.L., Serventy, V.N & Warham, J. 1971. "Handbook of Australian Seabirds". A.H. and A.W. Reed, Adelaide	Bedout					
BedoutPilbaraBrown Booby5500Fuller, P.J. June 1982, FNB 48aBedoutPilbaraBrown Booby1,000-10,000Storr, G.M. 1984. Birds of the Pilbara region. Rec. West. Aust. Mus. Suppl. No. 16BedoutPilbaraCommon Noddy1,000-10,000Storr, G.M. 1984. Birds of the Pilbara region. Rec. West. Aust. Mus. Suppl. No. 16BedoutPilbaraCommon Noddyno estimateServenty, D.L. 1952. Emu 52, 33-59BedoutPilbaraCommon Noddyno estimateServenty, D.L., Serventy, V.N & Warham, J. 1971. "Handbook of Australian Seabirds". A.H. and A.W. Reed, Adelaide	Bedout					
BedoutPilbaraBrown Booby1,000-10,000Storr, G.M. 1984. Birds of the Pilbara region. Rec. West. Aust. Mus. Suppl. No. 16BedoutPilbaraCommon Noddy1,000-10,000Storr, G.M. 1984. Birds of the Pilbara region. Rec. West. Aust. Mus. Suppl. No. 16BedoutPilbaraCommon Noddyno estimateServenty, D.L. 1952. Emu 52, 33-59BedoutPilbaraCommon Noddyno estimateServenty, D.L., Serventy, V.N & Warham, J. 1971. "Handbook of Australian Seabirds". A.H. and A.W. Reed, Adelaide	Bedout	Pilbara			5500	
Bedout         Pilbara         Common Noddy         1,000-10,000         Storr, G.M. 1984. Birds of the Pilbara region. Rec. West. Aust. Mus. Suppl. No. 16           Bedout         Pilbara         Common Noddy         no estimate         Serventy, D.L. 1952. Emu 52, 33-59           Bedout         Pilbara         Common Noddy         no estimate         Serventy, D.L., Serventy, V.N & Warham, J. 1971. "Handbook of Australian Seabirds". A.H. and A.W. Reed, Adelaide	Bedout			1,000-10,000		
Bedout         Pilbara         Common Noddy         no estimate         Serventy, D.L. 1952. Emu 52, 33-59           Bedout         Pilbara         Common Noddy         no estimate         Serventy, D.L., Serventy, V.N & Warham, J. 1971. "Handbook of Australian Seabirds". A.H. and A.W. Reed, Adelaide	Bedout	Pilbara				
Bedout Pilbara Common Noddy no estimate Serventy, D.L., Serventy, V.N & Warham, J. 1971. "Handbook of Australian Seabirds". A.H. and A.W. Reed, Adelaide	Bedout					<b>o</b> 11
	Bedout					
Jeuoui Filipara Ulesteu Ferri III III Estimate Duniop, J.N. & Wooner, K.D. 1990. Gorena 14, 107-112	Bedout	Pilbara		no estimate		Dunlop, J.N. & Wooller, R.D. 1990. Corella 14, 107-112

	ISLAND	GROUP	BIRD NAME	ESTIMATE	NUMBER	REFTXT
Bedout		Pilbara	Crested Tern			Fuller, P.J. & Morris, K.D. 1984, FNB 61
Bedout		Pilbara	Crested Tern		ca 250	Storr, G.M. 1984. Birds of the Pilbara region. Rec. West. Aust. Mus. Suppl. No. 16
Bedout		Pilbara	Crested Tern	101-500		Boggs, W. & Watson, G. April 1999
Bedout		Pilbara	Crested Tern		300	Bush, T.E. & Lodge, G.A. 1977. West. Aust. Nat. 13, 189-190
Bedout		Pilbara	Crested Tern	no estimate		Serventy, D.L., Serventy, V.N & Warham, J. 1971. "Handbook of Australian Seabirds". A.H. and A.W. Reed, Adelaide
Bedout		Pilbara	Crested Tern	no estimate		Fuller, P.J. June 1982, FNB 48a
Bedout		Pilbara	Crested Tern		200	Kolichis, N. 1977. West. Aust. Nat. 13, 191-194
Bedout		Pilbara	Crested Tern	no estimate		Tunney, J.T. 1901. Emu 1, 73
Bedout		Pilbara	Least Frigatebird		2000	Bush, T.E. & Lodge, G.A. 1977. West. Aust. Nat. 13, 189-190
Bedout		Pilbara	Least Frigatebird		2289	Fuller, P.J. June 1982, FNB 48a
Bedout		Pilbara	Least Frigatebird		700	Boggs, W. & Watson, G. April 1999
Bedout		Pilbara	Least Frigatebird		1113	Fuller, P.J. & Morris, K.D. 1984, FNB 61
Bedout		Pilbara	Least Frigatebird	no estimate		Tunney, J.T. 1901. Emu 1, 73
Bedout		Pilbara	Least Frigatebird	501-1,000		Fuller, P.J. September 1981, FNB 44
Bedout		Pilbara	Least Frigatebird		300	Abbott, I. 1979. Corella 3, 93-102
Bedout		Pilbara	Least Frigatebird	no estimate		Serventy, D.L., Serventy, V.N & Warham, J. 1971. "Handbook of Australian Seabirds". A.H. and A.W. Reed, Adelaide
Bedout		Pilbara	Least Frigatebird	no estimate		Storr, G.M. 1984. Birds of the Pilbara region. Rec. West. Aust. Mus. Suppl. No. 16
Bedout		Pilbara	Least Frigatebird		900	Kolichis, N. 1977. West. Aust. Nat. 13, 191-194
Bedout		Pilbara	Lesser Crested Tern		1	Bush, T.E. & Lodge, G.A. 1977. West. Aust. Nat. 13, 189-190
Bedout		Pilbara	Lesser Crested Tern	no estimate		Serventy, D.L., Serventy, V.N & Warham, J. 1971. "Handbook of Australian Seabirds". A.H. and A.W. Reed, Adelaide
Bedout		Pilbara	Lesser Crested Tern		2	Kolichis, N. 1977. West. Aust. Nat. 13, 191-194
Bedout		Pilbara	Lesser Crested Tern	2-10		Storr, G.M. 1984. Birds of the Pilbara region. Rec. West. Aust. Mus. Suppl. No. 16
Bedout		Pilbara	Masked Booby	no estimate		Serventy, D.L., Serventy, V.N & Warham, J. 1971. "Handbook of Australian Seabirds". A.H. and A.W. Reed, Adelaide
Bedout		Pilbara	Masked Booby		178	Fuller, P.J. & Morris, K.D. 1984, FNB 61
Bedout		Pilbara	Masked Booby	no estimate		Abbott, I. 1979. Corella 3, 93-102
Bedout		Pilbara	Masked Booby	101-500		Bush, T.E. & Lodge, G.A. 1977. West. Aust. Nat. 13, 189-190
Bedout		Pilbara	Masked Booby	no estimate		Tunney, J.T. 1901. Emu 1, 73
Bedout		Pilbara	Masked Booby		270	Kolichis, N. 1977. West. Aust. Nat. 13, 191-194
Bedout		Pilbara	Masked Booby		120	Fuller, P.J. June 1982, FNB 48a
Bedout		Pilbara	Masked Booby		50	Fuller, P.J. September 1981, FNB 44
Bedout		Pilbara	Masked Booby	101-500		Storr, G.M. 1984. Birds of the Pilbara region. Rec. West. Aust. Mus. Suppl. No. 16
Bedout		Pilbara	Roseate Tern	no estimate		Serventy, D.L., Serventy, V.N & Warham, J. 1971. "Handbook of Australian Seabirds". A.H. and A.W. Reed, Adelaide
Bedout		Pilbara	Silver Gull	no estimate		Fuller, P.J. September 1981, FNB 44
Bedout		Pilbara	Silver Gull	no estimate		Fuller, P.J. June 1982, FNB 48a
Bedout		Pilbara	Sooty Tern	no estimate		Serventy, D.L., Serventy, V.N & Warham, J. 1971. "Handbook of Australian Seabirds". A.H. and A.W. Reed, Adelaide
Bedout		Pilbara	Sooty Tern	no estimate		Tunney, J.T. 1901. Emu 1, 73
Bedout		Pilbara	Sooty Tern	2-10		Storr, G.M. 1984. Birds of the Pilbara region. Rec. West. Aust. Mus. Suppl. No. 16
Bedout		Pilbara	White-bellied Sea-Eagle		1	Boggs, W. & Watson, G. April 1999
Bedout		Pilbara	White-bellied Sea-Eagle		1	Fuller, P.J. June 1982, FNB 48a
Bedwell (Re	owley Shoals)		Red-tailed Tropicbird		17	Lapwood, Mike. 18-20 October 2004
Bedwell (Re	owley Shoals)		Red-tailed Tropicbird		18	Lapwood, M. January 2003.
	owley Shoals)		Red-tailed Tropicbird			Berry, P. 1986. Rec. West. Aust. Mus. Suppl No. 25
Bedwell (Re	owley Shoals)		Red-tailed Tropicbird		20	Lapwood, Mike. September 2003
	owley Shoals)		Red-tailed Tropicbird			Ross Newton, Anna Scotney for Mike Lapwood, 26 April 2005
	owley Shoals)		Red-tailed Tropicbird			Prince, R.I.T. October-November 1991
Bedwell (Re	owley Shoals)		Red-tailed Tropicbird		21	Lapwood, M. January 2003.
Bedwell (Re	owley Shoals)		Red-tailed Tropicbird		12	Lapwood, M. January 2003.
Bedwell (Re	owley Shoals)		Red-tailed Tropicbird		9	Lapwood, M. January 2003.
Bedwell (Re	owley Shoals)		Red-tailed Tropicbird		4	Lapwood, M. January 2003.
Bedwell (Re	owley Shoals)		Red-tailed Tropicbird		20	Lapwood, M. January 2003.

ISLAND	GROUP	BIRD NAME	ESTIMATE	NUMBER	REFTXT
Bedwell (Rowley Shoals)		Red-tailed Tropicbird			Leaman, G. 21 September 1992
Bedwell (Rowley Shoals)		Red-tailed Tropicbird			Gueho, R. & Pike, D. November 1994
Bedwell (Rowley Shoals)		White-tailed Tropicbird			Lapwood, Mike. September 2003
Bellinger	Archipelago of the Recherche	Black-faced Cormorant			Smith, L.A. & Johnstone, R.E. 1987. Corella 11, 95-96
Bellinger	Archipelago of the Recherche	Cape Barren Goose			Haberley, B. June 1990
Ben	Archipelago of the Recherche	Great-winged Petrel	no estimate		Serventy, D.L., Serventy, V.N & Warham, J. 1971. "Handbook of Australian Seabirds". A.H. and A.W. Reed, Adelaide
Ben		Little Penguin	11-100		Johnstone, R.E. & Smith, L.A. Corella 12, 89-90
Ben		Short-tailed Shearwater	1,000-10,000		Johnstone, R.E. & Smith, L.A. Corella 12, 89-90
Ben	Archipelago of the Recherche	Short-tailed Shearwater	1,000-10,000		Johnstone, R.E & Smith, L.A. 1987. West. Aust. Nat. 16, 188-189
Bernier	Shark Bay	Osprey	,	2	Howard, M. 1977. West. Aust. Nat. 14, 50-51
Bernier	Shark Bay	Osprey		1	Morris, K.D. August-September 1987
Bernier	Shark Bay	Osprey			RAOU-NRS Howard, M. 1977 & 1982
Bernier	Shark Bay	Pacific Gull		2	Morris, K.D. August-September 1987
Bernier	Shark Bay	Pacific Gull	no estimate		Serventy, D.L., Serventy, V.N & Warham, J. 1971. "Handbook of Australian Seabirds". A.H. and A.W. Reed, Adelaide
Bernier	Shark Bay	Pied Oystercatcher			Howard, M. 1977. West. Aust. Nat. 14, 50-51
Bernier	Shark Bay	Pied Oystercatcher		1	RAOU-NRS Howard, M. 1977 & 1982
Bernier	Shark Bay	Silver Gull			Abbott, I. 1977. West. Aust. Nat. 14, 21-22
Bernier	Shark Bay	Silver Gull	no estimate		Serventy, D.L., Serventy, V.N & Warham, J. 1971. "Handbook of Australian Seabirds". A.H. and A.W. Reed, Adelaide
Bernier	Shark Bay	White-bellied Sea-Eagle			Howard, M. 1977. West, Aust. Nat. 14, 50-51
Bessieres	Pilbara	Osprey	no estimate		Storr, G.M. 1984. Birds of the Pilbara region. Rec. West. Aust. Mus. Suppl. No. 16
Bessieres	Pilbara	Wedge-tailed Shearwater			Storr, G.M. 1984. Birds of the Pilbara region. Rec. West. Aust. Mus. Suppl. No. 16
Bezout	Pilbara	Osprey		1	Morris, K.D. February 1988
Bezout	Pilbara	Osprey	no estimate		Storr, G.M. 1984. Birds of the Pilbara region. Rec. West. Aust. Mus. Suppl. No. 16
Bezout	Pilbara	Silver Gull	101-500		Morris, K.D. February 1988
Bezout	Pilbara	Wedge-tailed Shearwater	no estimate		Storr, G.M. 1984. Birds of the Pilbara region. Rec. West. Aust. Mus. Suppl. No. 16
Bezout	Pilbara	Wedge-tailed Shearwater			Morris, K.D. February 1988
Bird	Shoalwater Bay	Bridled Tern	no estimate		RAOU-NRS Sedgwick, E.H. 1939-47
Bird	Shoalwater Bay	Bridled Tern	no estimate		Storr, G.M. & Johnstone, R.E. 1988. Birds of the Swan Coastal Plain. Rec.West. Aust. Mus. Suppl. No. 28
Bird	Shoalwater Bay	Bridled Tern	no estimate		Serventy, D.L., Serventy, V.N & Warham, J. 1971. "Handbook of Australian Seabirds". A.H. and A.W. Reed, Adelaide
Bird	Shoalwater Bay	Caspian Tern	no estimate		Storr, G.M. & Johnstone, R.E. 1988. Birds of the Swan Coastal Plain. Rec. West. Aust. Mus. Suppl. No. 28
Bird	Shoalwater Bay	Little Penguin	no estimate		Storr, G.M. & Johnstone, R.E. 1988. Birds of the Swan Coastal Plain. Rec.West. Aust. Mus. Suppl. No. 28
Bird	Shoalwater Bay	Little Penguin	no estimate		Serventy, D.L., Serventy, V.N & Warham, J. 1971. "Handbook of Australian Seabirds". A.H. and A.W. Reed, Adelaide
Bird	Shoalwater Bay	Pied Cormorant	no estimate		Serventy, D.L., Serventy, V.N & Warham, J. 1971. "Handbook of Australian Seabirds". A.H. and A.W. Reed, Adelaide
Bird	Shoalwater Bay	Pied Cormorant	no estimate		Abbott, I. 1977. West. Aust. Nat. 13, 196-198
Bird	Shoalwater Bay	Silver Gull	no estimate		Serventy, D.L., Serventy, V.N & Warham, J. 1971. "Handbook of Australian Seabirds". A.H. and A.W. Reed, Adelaide
Bird	Shoalwater Bay	Silver Gull	no estimate		Storr, G.M. & Johnstone, R.E. 1988. Birds of the Swan Coastal Plain. Rec.West. Aust. Mus. Suppl. No. 28
Bird	Shoalwater Bay	Silver Gull	no estimate		Abbott, I. 1977. West. Aust. Nat. 13, 196-198
Bird	Shoalwater Bay	White-faced Storm-Petrel	no estimate		Storr, G.M. & Johnstone, R.E. 1988. Birds of the Swan Coastal Plain. Rec.West. Aust. Mus. Suppl. No. 28
Bird	Shoalwater Bay	White-faced Storm-Petrel			Abbott, I. 1977. West. Aust. Nat. 13, 196-198
Bird	Shoalwater Bay		no estimate		Serventy, D.L., Serventy, V.N & Warham, J. 1971. "Handbook of Australian Seabirds". A.H. and A.W. Reed, Adelaide
Bird	Shoalwater Bay	White-faced Storm-Petrel			RAOU-NRS Sedgwick, E.H. 1939-47
Birthday	Montebello Islands	Wedge-tailed Shearwater			Fuller, P.J., Burbidge, A.A., Stanley, F.J. & Sermon, M. July 1997
Bloodwood	Montebello Islands	Eastern Reef Egret			Montebello Renewal seabird data
Bloodwood	Montebello Islands	Osprey			Montebello Renewal seabird data
Bloodwood	Montebello Islands	Osprey			Fuller, P.J., Burbidge, A.A., Stanley, F.J. & Sermon, M. July 1997
Bloodwood	Montebello Islands	Roseate Tern	501-1,000		Montebello Renewal seabird data
Bloodwood (islet adj)	Montebello Islands	Caspian Tern	,		Montebello Renewal seabird data
Bluebell	Montebello Islands	Caspian Tern			Fuller, P.J., Burbidge, A.A. & Blyth, J.D. May-June 1994
Bluebell	Montebello Islands	Caspian Tern			Fuller, P.J., Burbidge, A.A., Stanley, F.J., Kendrick, P. & Grenfell, S. August 1995
Bluebell	Montebello Islands	Osprey			Kimber, P. 1985. CALM file 030072F4130
		1 1 7	1		

ISLAND	GROUP	BIRD NAME	ESTIMATE	NUMBER	REFTXT
Bluebell	Montebello Islands	Sooty Oystercatcher		1	Montebello Renewal seabird data
Bluebell (2nd islet to North)	Montebello Islands	Caspian Tern		1	Burbidge, A.A. & Fuller, P.J. September 1997
Bluebell (2nd islet to North)	Montebello Islands	Crested Tern		ca 2000	Fuller, P.J. and Burbidge, A.A. May-June 1999
Bluebell (2nd islet to North)	Montebello Islands	Osprey		1	Montebello Renewal seabird data
Bluebell (4th islet to North)	Montebello Islands	Beach Stone-curlew		1	Montebello Renewal seabird data
Bluebell (islet to North)	Montebello Islands	Caspian Tern		1	Fuller, P.J., Burbidge, A.A. & Blyth, J.D. May-June 1994
Bluebell (islet to North)	Montebello Islands	Osprey		1	Fuller, P.J., Burbidge, A.A. & Blyth, J.D. May-June 1994
Bluebell (islet to South)	Montebello Islands	Caspian Tern		1	Fuller, P.J., Burbidge, A.A. & Blyth, J.D. May-June 1994
Bluebell (islet to South)	Montebello Islands	Wedge-tailed Shearwater	2-10		Montebello Renewal seabird data
Bluebell (islet to West)	Montebello Islands	Osprey		1	Montebello Renewal seabird data
Bluebell (islet to North West)	Montebello Islands	Crested Tern	no estimate		Dunlop, J.N. & Wooller, R.D. 1990. Corella 14, 107-112
Bluebell (islet to North West)	Montebello Islands	Crested Tern		30	Storr, G.M. 1984. Birds of the Pilbara region. Rec. West. Aust. Mus. Suppl. No. 16
Booby	Bonaparte	Brown Booby			Coate, K.H. 2004. Corella 28, 110-111.
Booby	Bonaparte	Brown Booby		1750	Coate, K.H. 2004. Corella 28, 110-111.
Booby	Bonaparte	Brown Booby		1750	Coate, K.H. 2004. Corella 28, 110-111.
Booby	Bonaparte	Brown Booby	1,000-10,000		Burbidge, A.A. & Fuller, P.J. Aug 86, FNB 76
Booby	Bonaparte	Caspian Tern	no estimate		Saunders, D. & de Rebeira, P. 1985. "The birdlife of Rottnest Island". DAS and CPdeR, Guildford.
Boodalan	Peel Inlet	Australian Pelican		41	RAOU-NRS W.A.Naturalists Club. 1974
Boodalan	Peel Inlet	Australian Pelican		12-15	Love, Murray & Dutton, Steve. December 2002
Boodalan	Peel Inlet	Australian Pelican	no estimate		Storr, G.M. & Johnstone, R.E. 1988. Birds of the Swan Coastal Plain. Rec.West. Aust. Mus. Suppl. No. 28
Boodie	Barrow	Caspian Tern		7	Morris, K.D. 1983-1991, collated field notes
Boodie	Barrow	Eastern Reef Egret		1	Fuller, P.J. & Morris, K.D. May 1985, FNB 69
Boodie	Barrow	Eastern Reef Egret		1	Morris, K.D. 1983
Boodie	Barrow	Osprey		1	Morris, K.D. 1983
Boodie	Barrow	Osprey	no estimate		Storr, G.M. 1984. Birds of the Pilbara region. Rec. West. Aust. Mus. Suppl. No. 16
Boodie	Barrow	Osprey		1	Morris, K.D. 1983-1991, collated field notes
Boodie	Barrow	Silver Gull	no estimate		Storr, G.M. 1984. Birds of the Pilbara region. Rec. West. Aust. Mus. Suppl. No. 16
Boodie	Barrow	Wedge-tailed Shearwater	no estimate		Tingay, A. & Tingay, S.R. n.d. South Pepper - North Herald Oil Field Project
Boodie	Barrow	Wedge-tailed Shearwater		ca 30	Morris, K.D. 1983-1991, collated field notes
Boodie	Barrow	Wedge-tailed Shearwater	no estimate		Morris, K.D. 1983
Boodie	Barrow	Wedge-tailed Shearwater	no estimate		Morris, K.D. 1983-1991, collated field notes
Boodie	Barrow	Wedge-tailed Shearwater	no estimate		Storr, G.M. 1984. Birds of the Pilbara region. Rec. West. Aust. Mus. Suppl. No. 16
Boodie	Barrow	White-bellied Sea-Eagle	no estimate		Storr, G.M. 1984. Birds of the Pilbara region. Rec. West. Aust. Mus. Suppl. No. 16
Boomerang	Barrow	Osprey		1	Morris, K.D. 1983-1991, collated field notes
Boomerang	Barrow	Osprey	1	1	Morris, K.D. 1983
Boomerang	Barrow	Sooty Oystercatcher	1	1	Morris, K.D. 1983-1991, collated field notes
Borda	Bonaparte	Osprey	no estimate		Smith, L.A. et al. 1978. Wildl. Res. Bull. W.A. No. 7
Boullanger	Lancelin - Dongara	Caspian Tern		1	Fuller,P.J. (unpublished - Lancelin-Dongara islands survey)
Boullanger	Lancelin - Dongara	Caspian Tern		1	Fuller, P.J. July 1991
Boullanger	Lancelin - Dongara	Caspian Tern		1	Ford, J.R. Emu 64, 129-144 & 181-203
Boullanger	Lancelin - Dongara	Caspian Tern	1	1	RAOU-NRS Bush, T.E. 1970
Boullanger	Lancelin - Dongara	Fairy Tern		13	Fuller,P.J. (unpublished - Lancelin-Dongara islands survey)
Boullanger	Lancelin - Dongara	Fairy Tern		62	Ford, J.R. 1977. West. Aust. Nat. 14, 53
Boullanger	Lancelin - Dongara	Osprey		1	Ford, J.R. Emu 64, 129-144 & 181-203
Boullanger	Lancelin - Dongara	Osprey		1	Fuller,P.J. (unpublished - Lancelin-Dongara islands survey)
Boullanger	Lancelin - Dongara	Osprey		1	RAOU-NRS Bush, T.E. 1970
Boullanger	Lancelin - Dongara	Pacific Gull		1	Fuller,P.J. (unpublished - Lancelin-Dongara islands survey)
Boullanger	Lancelin - Dongara	Pacific Gull		1	Ford, J.R. Emu 64, 129-144 & 181-203
Boullanger	Lancelin - Dongara	Pied Cormorant		53	Fuller, P.J. July 1991
Boullanger	Lancelin - Dongara	Pied Oystercatcher		1	Ford, J.R. Emu 64, 129-144 & 181-203

ISLAND	GROUP	BIRD_NAME	ESTIMATE	NUMBER	REFTXT
Boullanger	Lancelin - Dongara	Pied Oystercatcher		1	Fuller,P.J. (unpublished - Lancelin-Dongara islands survey)
Boullanger	Lancelin - Dongara	Silver Gull	no estimate		Fuller, P.J. July 1991
Boullanger	Lancelin - Dongara	Silver Gull	no estimate		Fuller,P.J. (unpublished - Lancelin-Dongara islands survey)
Boullanger	Lancelin - Dongara	Wedge-tailed Shearwater	no estimate		Ford, J.R. Emu 64, 129-144 & 181-203
Boullanger	Lancelin - Dongara	Wedge-tailed Shearwater	no estimate		Fuller,P.J. (unpublished - Lancelin-Dongara islands survey)
Boullanger	Lancelin - Dongara	White-faced Storm-Petrel	no estimate		Ford, J.R. Emu 64, 129-144 & 181-203
Boullanger	Lancelin - Dongara	White-faced Storm-Petrel	no estimate		Fuller,P.J. (unpublished - Lancelin-Dongara islands survey)
Boxer	Archipelago of the Recherche	Flesh-footed Shearwater	no estimate		Serventy, D.L., Serventy, V.N & Warham, J. 1971. "Handbook of Australian Seabirds". A.H. and A.W. Reed, Adelaide
Boxer	Archipelago of the Recherche	Great-winged Petrel	no estimate		Serventy, D.L., Serventy, V.N & Warham, J. 1971. "Handbook of Australian Seabirds". A.H. and A.W. Reed, Adelaide
Boxer	Archipelago of the Recherche	Little Penguin	no estimate		Serventy, D.L., Serventy, V.N & Warham, J. 1971. "Handbook of Australian Seabirds". A.H. and A.W. Reed, Adelaide
Boxer	Archipelago of the Recherche	Little Shearwater	no estimate		Serventy, D.L., Serventy, V.N & Warham, J. 1971. "Handbook of Australian Seabirds". A.H. and A.W. Reed, Adelaide
Breaksea	Albany	Flesh-footed Shearwater	1,000-10,000		Abbott, I. 1978. Corella 2, 38-39
Breaksea	Albany	Flesh-footed Shearwater	no estimate		Serventy, D.L., Serventy, V.N & Warham, J. 1971. "Handbook of Australian Seabirds". A.H. and A.W. Reed, Adelaide
Breaksea	Albany	Great-winged Petrel	no estimate		Abbott, I. 1978. Corella 2, 38-39
Breaksea	Albany	Great-winged Petrel	no estimate		Serventy, D.L., Serventy, V.N & Warham, J. 1971. "Handbook of Australian Seabirds". A.H. and A.W. Reed, Adelaide
Breaksea	Albany	Little Penguin	501-1,000		Abbott, I. 1978. Corella 2, 38-39
Breaksea	Albany	Little Penguin		6	Collins, P.J. September & October 1990
Breaksea	Albany	Little Penguin	no estimate		Serventy, D.L., Serventy, V.N & Warham, J. 1971. "Handbook of Australian Seabirds". A.H. and A.W. Reed, Adelaide
Breaksea	Albany	Silver Gull	no estimate		Serventy, D.L., Serventy, V.N & Warham, J. 1971. "Handbook of Australian Seabirds". A.H. and A.W. Reed, Adelaide
Breaksea	Albany	Silver Gull		2	Abbott, I. 1978. Corella 2, 38-39
Bridled	Lowendal Islands	Bridled Tern	no estimate		Burbidge, A.A. February 1985, FNB AAB 5
Bridled	Lowendal Islands	Bridled Tern		ca 250	Morris, K.D. 1983-1991, collated field notes
Bridled	Lowendal Islands	Bridled Tern		ca 1000	Morris, K.D. 1983-1991, collated field notes
Bridled	Lowendal Islands	Pied Cormorant	501-1,000		Cullen, P. June 2002 (provided over phone to F. Stanley)
Bridled	Lowendal Islands	Pied Cormorant		ca 70	Morris, K.D. 1983-1991, collated field notes
Bridled	Lowendal Islands	Silver Gull		6	Morris, K.D. 1983-1991, collated field notes
Bridled	Lowendal Islands	Silver Gull		ca 500	Morris, K.D. 1983-1991, collated field notes
Bridled		Silver Gull	no estimate		Robinson, T. 1989.
Bridled	Lowendal Islands	Wedge-tailed Shearwater	no estimate		Morris, K.D. 1983-1991, collated field notes
Bridled	Lowendal Islands	Wedge-tailed Shearwater	101-500		Morris, K.D. July 1987
Bridled (2 islands North East)		Pied Cormorant		ca 500	Morris, K.D. July 1987
Brigadier	Dampier Archipelago	Bridled Tern		15	Oliver, G. January 1991
Brigadier	Dampier Archipelago	Wedge-tailed Shearwater	no estimate		Oliver, G. January 1991
Brigadier	Dampier Archipelago	White-bellied Sea-Eagle		1	Morris, K.D. February 1983, March 1983, May 1983, August 1983
Brooke		Silver Gull	no estimate		Fuller, P.J., Burbidge, A.A. & Blyth, J.D. May-June 1994
Brooke		Silver Gull			Stanley, F. & Taylor, R. March 1997
Brooke		Wedge-tailed Shearwater			Fuller, P.J., Burbidge, A.A. & Blyth, J.D. May-June 1994
Brooke	1	Wedge-tailed Shearwater			Fuller, P.J., Burbidge, A.A., Stanley, F.J. & Sermon, M. July 1997
		White-bellied Sea-Eagle			Fuller, P.J., Burbidge, A.A., Stanley, F.J. & Sermon, M. July 1997
Brooke	1	White-bellied Sea-Eagle			Fuller, P.J. and Burbidge, A.A. May-June 1999
Broughton	Archipelago of the Recherche				Haberley, B. February and June 1992
Broughton	Archipelago of the Recherche	Fairy Tern			Haberley, B. February and June 1992
Browse		Crested Tern		300	Abbott, I. 1979. Corella 3, 93-102
Browse		Eastern Reef Egret	2-10		Smith, L.A. et al. 1978. Wildl. Res. Bull. W.A. No. 7
Buller		Bridled Tern	101-500		Ford, J.R. Emu 64, 129-144 & 181-203
Buller		Bridled Tern	no estimate		Fuller,P.J. (unpublished - Lancelin-Dongara islands survey)
		Little Shearwater	no estimate		Fuller, P.J. (unpublished - Lancelin-Dongara islands survey)
		Little Shearwater	no estimate		Ford, J.R. Emu 64, 129-144 & 181-203
	•	Osprey			Ford, J.R. Emu 64, 129-144 & 181-203
Buller	Lancelin - Dongara	Osprey		1	Fuller,P.J. (unpublished - Lancelin-Dongara islands survey)

ISLAND	GROUP	BIRD NAME	ESTIMATE	NUMBER	REFTXT
Buller	Lancelin - Dongara	Pacific Gull	no estimate	-	Fuller,P.J. (unpublished - Lancelin-Dongara islands survey)
	Lancelin - Dongara	Pacific Gull		1	Ford, J.R. Emu 64, 129-144 & 181-203
	Lancelin - Dongara	Pied Cormorant	no estimate		Fuller,P.J. (unpublished - Lancelin-Dongara islands survey)
Buller	Lancelin - Dongara	Pied Cormorant	11-100		Ford, J.R. Emu 64, 129-144 & 181-203
Buller	Lancelin - Dongara	Pied Oystercatcher	no estimate		Fuller,P.J. (unpublished - Lancelin-Dongara islands survey)
Buller	Lancelin - Dongara	Pied Oystercatcher			Ford, J.R. Èmu 64, 129-144 & 181-203
Buller	Lancelin - Dongara	Roseate Tern	no estimate		Dunlop, J.N. & Wooller, R.D. 1990. Corella 14, 107-112
Buller	Lancelin - Dongara	Roseate Tern	no estimate		Fuller,P.J. (unpublished - Lancelin-Dongara islands survey)
Buller	Lancelin - Dongara	Roseate Tern		54	Ford, J.R. Emu 64, 129-144 & 181-203
Buller	Lancelin - Dongara	Silver Gull	no estimate		Fuller,P.J. (unpublished - Lancelin-Dongara islands survey)
Buller	Lancelin - Dongara	Silver Gull	2-10		Ford, J.R. Emu 64, 129-144 & 181-203
Buller	Lancelin - Dongara	Wedge-tailed Shearwater	no estimate		Ford, J.R. Emu 64, 129-144 & 181-203
Buller	Lancelin - Dongara	Wedge-tailed Shearwater	no estimate		Fuller,P.J. (unpublished - Lancelin-Dongara islands survey)
Buller	Lancelin - Dongara	White-faced Storm-Petrel	no estimate		Ford, J.R. Èmu 64, 129-144 & 181-203
Buller	Lancelin - Dongara	White-faced Storm-Petrel	no estimate		Fuller,P.J. (unpublished - Lancelin-Dongara islands survey)
Buttercup	Montebello Islands	Eastern Reef Egret		1	Richardson, J., Watson, G., Burbidge, A.A., & Kregor, G. August 2000.
Buttercup	Montebello Islands	Eastern Reef Egret		1	Fuller, P.J., Burbidge, A.A. & Blyth, J.D. May-June 1994
Buttercup	Montebello Islands	Osprey			Montebello Renewal seabird data
Buttercup	Montebello Islands	Osprey		1	Fuller, P.J., Burbidge, A.A. & Blyth, J.D. May-June 1994
Buttercup	Montebello Islands	Osprey			Richardson, J., Watson, G., Burbidge, A.A., & Kregor, G. August 2000.
	Montebello Islands	Osprey			Fuller, P.J., Burbidge, A.A., Stanley, F.J., Kendrick, P. & Grenfell, S. August 1995
Buttercup	Montebello Islands	Osprey		1	Montebello Renewal seabird data
· ·	Bonaparte	Osprey		1	Smith, L.A. et al. 1978. Wildl. Res. Bull. W.A. No. 7
	Montebello Islands	Caspian Tern			Burbidge,A.A. July 1999
Campbell (Montebellos)	Montebello Islands	Osprey		1	Burbidge,A.A. July 1999
	Montebello Islands	Osprey		1	Montebello Renewal seabird data
Canning	Archipelago of the Recherche	Caspian Tern		1	Daw, A.K. 1982. West. Aust. Nat 15, 75
	Archipelago of the Recherche				Daw, A.K. 1982. Corella 6, 73-74
	Archipelago of the Recherche		no estimate		Daw, A.K. 1982, West, Aust, Nat 15, 75
	Archipelago of the Recherche		11-100		Daw, A.K. 1982. Corella 6, 73-74
	Archipelago of the Recherche			3	Daw, A.K. 1982. West. Aust. Nat 15, 75
Canning	Archipelago of the Recherche	White-faced Storm-Petrel	1.000-10.000		Daw, A.K. 1982. Corella 6, 73-74
	Archipelago of the Recherche				Daw, A.K. 1982. West. Aust. Nat 15, 75
Cape Bouvard Reefs		Bridled Tern	no estimate		Serventy, D.L., Serventy, V.N & Warham, J. 1971. "Handbook of Australian Seabirds". A.H. and A.W. Reed, Adelaide
Cape Hamelin (islet)		Flesh-footed Shearwater	no estimate		Serventy, D.L., Serventy, V.N & Warham, J. 1971. "Handbook of Australian Seabirds". A.H. and A.W. Reed, Adelaide
Cape Hamelin (islet)		White-faced Storm-Petrel			Serventy, D.L., Serventy, V.N & Warham, J. 1971. "Handbook of Australian Seabirds". A.H. and A.W. Reed, Adelaide
, ,	Perth	Bridled Tern	101-500		Dunlop, J.N. & Storr, G.L. 1981. Corella 5, 71-74
	Perth	Bridled Tern	no estimate	1	Serventy, D.L., Serventy, V.N & Warham, J. 1971. "Handbook of Australian Seabirds". A.H. and A.W. Reed, Adelaide
	Perth		no estimate		Abbott, I. 1977. West. Aust. Nat. 13, 196-198
	Perth	Bridled Tern	no estimate		Storr, G.M. & Johnstone, R.E. 1988. Birds of the Swan Coastal Plain. Rec.West. Aust. Mus. Suppl. No. 28
Carnac	Perth	Caspian Tern	2-10		Dunlop, J.N. & Storr, G.L. 1981. Corella 5, 71-74
	Perth	Caspian Tern			RAOU-NRS Lindgren, E. 1964
	Perth	Caspian Tern	no estimate		Storr, G.M. & Johnstone, R.E. 1988. Birds of the Swan Coastal Plain. Rec. West, Aust. Mus. Suppl. No. 28
	Perth	Crested Tern	no estimate		Serventy, D.L., Serventy, V.N & Warham, J. 1971. "Handbook of Australian Seabirds", A.H. and A.W. Reed, Adelaide
	Perth	Crested Tern	no estimate	1	Storr, G.M. & Johnstone, R.E. 1988. Birds of the Swan Coastal Plain. Rec.West. Aust. Mus. Suppl. No. 28
	Perth	Crested Tern	no estimate		Dunlog, J.N. 1985. Aust. Wildl. Res. 12, 95-102
	Perth	Crested Tern	no estimate		Dunlog, J.N. 1985. Aust. Wildl. Res. 12, 487-494
	Perth	Fairy Tern	no estimate		Storr, G.M. & Johnstone, R.E. 1988. Birds of the Swan Coastal Plain. Rec.West. Aust. Mus. Suppl. No. 28
	Perth	Fairy Tern		ca 30	Edwards, J. January 1997
	Perth	Little Penguin			RAOU-NRS Linderen, E. 1964
	I. =		1	· ·	······································

ISLAND	GROUP	BIRD_NAME	ESTIMATE	NUMBER	REFTXT
Carnac	Perth	Little Penguin	no estimate		Serventy, D.L., Serventy, V.N & Warham, J. 1971. "Handbook of Australian Seabirds". A.H. and A.W. Reed, Adelaide
Carnac	Perth	Little Penguin	no estimate		Abbott, I. 1977. West. Aust. Nat. 13, 196-198
Carnac	Perth	Little Penguin	11-100		Dunlop, J.N. & Storr, G.L. 1981. Corella 5, 71-74
Carnac	Perth	Little Penguin	no estimate		Lane, S.G. 1979. West. Aust. Nat. 14, 134-135
Carnac	Perth	Little Penguin	101-500		Storr, G.M. & Johnstone, R.E. 1988. Birds of the Swan Coastal Plain. Rec.West. Aust. Mus. Suppl. No. 28
Carnac	Perth	Pied Cormorant		500	Wooller R.D. & Dunlop, J.N. 1981. Corella 5, 97
Carnac	Perth	Pied Cormorant	no estimate		Storr, G.M. & Johnstone, R.E. 1988. Birds of the Swan Coastal Plain. Rec.West. Aust. Mus. Suppl. No. 28
Carnac	Perth	Pied Cormorant	101-500		Dunlop, J.N. & Storr, G.L. 1981. Corella 5, 71-74
Carnac	Perth	Pied Cormorant	no estimate		Serventy, D.L., Serventy, V.N & Warham, J. 1971. "Handbook of Australian Seabirds". A.H. and A.W. Reed, Adelaide
Carnac	Perth	Pied Cormorant	1	500	Lane, S.G. 1979. West. Aust. Nat. 14, 134-135
Carnac	Perth	Pied Oystercatcher	no estimate		Storr, G.M. & Johnstone, R.E. 1988. Birds of the Swan Coastal Plain. Rec.West. Aust. Mus. Suppl. No. 28
Carnac	Perth	Silver Gull	no estimate		Serventy, D.L., Serventy, V.N & Warham, J. 1971. "Handbook of Australian Seabirds". A.H. and A.W. Reed, Adelaide
Carnac	Perth	Silver Gull	1,000-10,000		Dunlop, J.N. & Storr, G.L. 1981. Corella 5, 71-74
Carnac	Perth	Silver Gull	no estimate		Lane, S.G. 1979. West. Aust. Nat. 14, 134-135
Carnac	Perth	Silver Gull	no estimate		Abbott, I. 1977. West. Aust. Nat. 13, 196-198
Carnac	Perth	Silver Gull	no estimate		Storr, G.M. & Johnstone, R.E. 1988. Birds of the Swan Coastal Plain. Rec.West. Aust. Mus. Suppl. No. 28
Carnac	Perth	Wedge-tailed Shearwater	101-500		Storr, G.M. & Johnstone, R.E. 1988. Birds of the Swan Coastal Plain. Rec.West. Aust. Mus. Suppl. No. 28
Carnac	Perth	Wedge-tailed Shearwater	no estimate		Abbott, I. 1977. West. Aust. Nat. 13, 196-198
Carnac	Perth	Wedge-tailed Shearwater	no estimate		Lane, S.G. 1979. West. Aust. Nat. 14, 134-135
Carnac	Perth	Wedge-tailed Shearwater	101-500		Dunlop, J.N. & Storr, G.L. 1981. Corella 5, 71-74
Carnac	Perth	Wedge-tailed Shearwater	no estimate		Serventy, D.L., Serventy, V.N & Warham, J. 1971. "Handbook of Australian Seabirds". A.H. and A.W. Reed, Adelaide
Carnation (islet to South)	Montebello Islands	Osprey		1	Montebello Renewal seabird data
Carnation (islet to West)	Montebello Islands	Pied Cormorant		10-20	Montebello Renewal seabird data
Carnation (island to SW)	Montebello Islands	Crested Tern		70	Fuller, P.J., Burbidge, A.A. & Blyth, J.D. May-June 1994
Carnation (island to SW)	Montebello Islands	Osprey		1	Fuller, P.J., Burbidge, A.A. & Blyth, J.D. May-June 1994
Carnation (island to SW)	Montebello Islands	Silver Gull	no estimate		Fuller, P.J., Burbidge, A.A. & Blyth, J.D. May-June 1994
Cave	Archipelago of the Recherche	Pacific Gull	no estimate		Serventy, D.L., Serventy, V.N & Warham, J. 1971. "Handbook of Australian Seabirds". A.H. and A.W. Reed, Adelaide
Cervantes (Middle)	Lancelin - Dongara	Bridled Tern	no estimate		Fuller,P.J. (unpublished - Lancelin-Dongara islands survey)
Cervantes (Middle)	Lancelin - Dongara	Bridled Tern	no estimate		Ford, J.R. Emu 64, 129-144 & 181-203
Cervantes (Middle)	Lancelin - Dongara	Caspian Tern		1	RAOU-NRS Bush, T.E. 1970
Cervantes (Middle)	Lancelin - Dongara	Crested Tern	no estimate		Fuller,P.J. (unpublished - Lancelin-Dongara islands survey)
Cervantes (Middle)	Lancelin - Dongara	Crested Tern		241	Ford, J.R. Emu 64, 129-144 & 181-203
Cervantes (Middle)	Lancelin - Dongara	Little Shearwater	no estimate		Fuller,P.J. (unpublished - Lancelin-Dongara islands survey)
Cervantes (Middle)	Lancelin - Dongara	Little Shearwater	no estimate		Ford, J.R. Emu 64, 129-144 & 181-203
Cervantes (Middle)	Lancelin - Dongara	Osprey		1	RAOU-NRS Bush, T.E. 1970
Cervantes (Middle)	Lancelin - Dongara	Osprey		1	Ford, J.R. Emu 64, 129-144 & 181-203
	Lancelin - Dongara	Osprey	no estimate		Fuller,P.J. (unpublished - Lancelin-Dongara islands survey)
· · · · · · · · · · · · · · · · · · ·	Lancelin - Dongara	Pacific Gull	no estimate		Fuller,P.J. (unpublished - Lancelin-Dongara islands survey)
	Lancelin - Dongara	Pacific Gull		1	Ford, J.R. Emu 64, 129-144 & 181-203
Cervantes (Middle)	Lancelin - Dongara	Pied Cormorant	no estimate		Ford, J.R. Emu 64, 129-144 & 181-203
	Lancelin - Dongara	Pied Cormorant	no estimate		Fuller,P.J. (unpublished - Lancelin-Dongara islands survey)
	Lancelin - Dongara	Roseate Tern		4	Ford, J.R. Emu 64, 129-144 & 181-203
	Lancelin - Dongara	Roseate Tern	no estimate		Fuller,P.J. (unpublished - Lancelin-Dongara islands survey)
	Lancelin - Dongara	Roseate Tern	no estimate		Dunlop, J.N. & Wooller, R.D. 1990. Corella 14, 107-112
	Lancelin - Dongara	Silver Gull	no estimate		Fuller,P.J. (unpublished - Lancelin-Dongara islands survey)
	Lancelin - Dongara	Silver Gull		2	Ford, J.R. Emu 64, 129-144 & 181-203
	Lancelin - Dongara	Wedge-tailed Shearwater			Ford, J.R. Emu 64, 129-144 & 181-203
	Lancelin - Dongara	Wedge-tailed Shearwater			Fuller,P.J. (unpublished - Lancelin-Dongara islands survey)
. ,	Lancelin - Dongara	Bridled Tern	no estimate		Fuller,P.J. (unpublished - Lancelin-Dongara islands survey)
Cervantes (North)	Lancelin - Dongara	Bridled Tern	no estimate		Ford, J.R. Emu 64, 129-144 & 181-203

	ISLAND	GROUP	BIRD_NAME	ESTIMATE	NUMBER	REFTXT
Cervantes (	(North)	Lancelin - Dongara	Caspian Tern		1	Ford, J.R. Emu 64, 129-144 & 181-203
Cervantes (	(North)	Lancelin - Dongara	Caspian Tern		1	Fuller,P.J. (unpublished - Lancelin-Dongara islands survey)
Cervantes (	(North)	Lancelin - Dongara	Crested Tern		5	Ford, J.R. Emu 64, 129-144 & 181-203
Cervantes (	(North)	Lancelin - Dongara	Crested Tern	no estimate		Fuller,P.J. (unpublished - Lancelin-Dongara islands survey)
Cervantes (	(North)	Lancelin - Dongara	Little Pied Cormorant		2	Fuller,P.J. (unpublished - Lancelin-Dongara islands survey)
Cervantes (	(North)	Lancelin - Dongara	Little Shearwater	no estimate		Ford, J.R. Emu 64, 129-144 & 181-203
Cervantes (	(North)	Lancelin - Dongara	Little Shearwater	no estimate		Fuller,P.J. (unpublished - Lancelin-Dongara islands survey)
Cervantes (	(North)	Lancelin - Dongara	Osprey		1	Fuller,P.J. (unpublished - Lancelin-Dongara islands survey)
Cervantes (	(North)	Lancelin - Dongara	Osprey		1	Ford, J.R. Emu 64, 129-144 & 181-203
Cervantes (	(North)	Lancelin - Dongara	Pacific Gull		1	Fuller,P.J. (unpublished - Lancelin-Dongara islands survey)
Cervantes (	(North)	Lancelin - Dongara	Pied Cormorant		220	Ford, J.R. Emu 64, 129-144 & 181-203
Cervantes (	(North)	Lancelin - Dongara	Pied Cormorant	no estimate		Fuller,P.J. (unpublished - Lancelin-Dongara islands survey)
Cervantes (	(North)	Lancelin - Dongara	Pied Oystercatcher		1	RAOU-NRS Bush, T.E. 1970
Cervantes (	(North)	Lancelin - Dongara	Roseate Tern	no estimate		Dunlop, J.N. & Wooller, R.D. 1990. Corella 14, 107-112
Cervantes (		Lancelin - Dongara	Silver Gull			Ford, J.R. Emu 64, 129-144 & 181-203
Cervantes (	(North)	Lancelin - Dongara	Silver Gull		1	Fuller,P.J. (unpublished - Lancelin-Dongara islands survey)
Cervantes (	(North)	Lancelin - Dongara	Wedge-tailed Shearwater	no estimate		Ford, J.R. Emu 64, 129-144 & 181-203
Cervantes (	(North)	Lancelin - Dongara	Wedge-tailed Shearwater	no estimate		Fuller,P.J. (unpublished - Lancelin-Dongara islands survey)
Cervantes (		Lancelin - Dongara	Bridled Tern	no estimate		Ford, J.R. Emu 64, 129-144 & 181-203
Cervantes (	· /	Lancelin - Dongara	Bridled Tern	no estimate		Fuller,P.J. (unpublished - Lancelin-Dongara islands survey)
Cervantes (		Lancelin - Dongara	Caspian Tern			Ford, J.R. Emu 64, 129-144 & 181-203
Cervantes (		Lancelin - Dongara	Caspian Tern			Fuller, P.J. (unpublished - Lancelin-Dongara islands survey)
Cervantes (		Lancelin - Dongara	Crested Tern			Ford, J.R. Emu 64, 129-144 & 181-203
Cervantes (		Lancelin - Dongara	Crested Tern	no estimate		Fuller,P.J. (unpublished - Lancelin-Dongara islands survey)
Cervantes (		Lancelin - Dongara	Little Shearwater	no estimate		Ford. J.R. Emu 64, 129-144 & 181-203
Cervantes (		Lancelin - Dongara	Little Shearwater	no estimate		Fuller,P.J. (unpublished - Lancelin-Dongara islands survey)
Cervantes (		Lancelin - Dongara	Osprey			Fuller,P.J. (unpublished - Lancelin-Dongara islands survey)
Cervantes (	· /	Lancelin - Dongara	Osprey			Ford, J.R. Emu 64, 129-144 & 181-203
Cervantes (	· /	Lancelin - Dongara	Pacific Gull	no estimate		Fuller,P.J. (unpublished - Lancelin-Dongara islands survey)
Cervantes (		Lancelin - Dongara	Pied Cormorant	no estimate		Fuller,P.J. (unpublished - Lancelin-Dongara islands survey)
Cervantes (		Lancelin - Dongara	Pied Cormorant	11-100		Ford, J.R. Emu 64, 129-144 & 181-203
Cervantes (	· /	Lancelin - Dongara	Roseate Tern	no estimate		Dunlop, J.N. & Wooller, R.D. 1990. Corella 14, 107-112
Cervantes (		Lancelin - Dongara	Roseate Tern	no estimate		Fuller, P.J. (unpublished - Lancelin-Dongara islands survey)
Cervantes		Lancelin - Dongara	Roseate Tern			Ford, J.R. Emu 64, 129-144 & 181-203
Cervantes (	· /	Lancelin - Dongara	Silver Gull	no estimate		Fuller,P.J. (unpublished - Lancelin-Dongara islands survey)
Cervantes	· /	Lancelin - Dongara	Wedge-tailed Shearwater			Fuller,P.J. (unpublished - Lancelin-Dongara islands survey)
Cervantes (		Lancelin - Dongara	Wedge-tailed Shearwater			Ford, J.R. Emu 64, 129-144 & 181-203
Champagny	· /	Bonaparte	Osprey			Smith, L.A. et al. 1978. Wildl. Res. Bull. W.A. No. 7
Charley		Archipelago of the Recherche	Cape Barren Goose			Lane, S.G. 1984. Corella 8, 64-66
Charley		Archipelago of the Recherche	Cape Barren Goose			Lane, S.G. 1985. Corella 8, 119-120
Charley			Caspian Tern		-	Lane, S.G. 1984. Corella 8, 64-66
Charley			Caspian Tern	no estimate		Lane, S.G. 1985. Corella 8, 119-120
Charley		Archipelago of the Recherche		501-1,000		Lane, S.G. 1985. Corella 8, 119-120
Charley			Flesh-footed Shearwater			Lane, S.G. 1984. Corella 8, 64-66
Charley			Flesh-footed Shearwater	no estimate		Serventy, D.L., Serventy, V.N & Warham, J. 1971. "Handbook of Australian Seabirds". A.H. and A.W. Reed, Adelaide
Charley				no estimate		Serventy, D.L., Serventy, V.N & Warham, J. 1971. "Handbook of Australian Seabirds". A.H. and A.W. Reed, Adelaide
Charley		Archipelago of the Recherche	Little Penguin	bounded		Lane, S.G. 1984. Corolla 8, 64-66
Charley		Archipelago of the Recherche	0	2-10		Lane, S.G. 1985. Corella 8, 119-120
Charley		Archipelago of the Recherche		no estimate		Serventy, U.L., Serventy, V.N & Warham, J. 1971. "Handbook of Australian Seabirds". A.H. and A.W. Reed, Adelaide
Charley		Archipelago of the Recherche				Lane, S.G. 1984. Corella 8, 64-66
Chancy		,	001 0.01	1	1 14	

ISLAND	GROUP	BIRD_NAME	ESTIMATE	NUMBER	REFTXT
Charley	Archipelago of the Recherche	Silver Gull	11-100		Lane, S.G. 1985. Corella 8, 119-120
Charley	Archipelago of the Recherche	Sooty Oystercatcher		1	Lane, S.G. 1984. Corella 8, 64-66
Charley	Archipelago of the Recherche	Sooty Oystercatcher		1	Lane, S.G. 1985. Corella 8, 119-120
Charlie	Shark Bay	Caspian Tern		1	Burbidge, A.A. & Fuller, P.J. September 1997
Charlie	Shark Bay	Caspian Tern		1	Morris, K.D. September 1989
Charlie	Shark Bay	Osprey		1	Fuller, P.J. and Burbidge, A.A., May 1997
Charlie	Shark Bay	Osprey		1	Morris, K.D. September 1989
Charlie	Shark Bay	Pacific Gull	no estimate		Serventy, D.L., Serventy, V.N & Warham, J. 1971. "Handbook of Australian Seabirds". A.H. and A.W. Reed, Adelaide
Charlie	Shark Bay	Pacific Gull	no estimate		Morris, K.D. 1983-1991, collated field notes
Charlie	Shark Bay	Silver Gull	2-10		Burbidge, A.A. & Fuller, P.J. September 1997
Charlie	Shark Bay	Silver Gull		6	Fuller, P.J. and Burbidge, A.A., May 1997
Charlie (islet 2 km Sth West)	Shark Bay	Pied Cormorant		30	Morris, K.D. September 1989
Charlie (islet 2 km Sth West)	Shark Bay	Silver Gull	2-10		Burbidge, A.A. & Fuller, P.J. September 1997
Chatham		Flesh-footed Shearwater	no estimate		Abbott, I. 1978. J. Roy. Soc. West. Aust. 60, 65-70
Chatham		Flesh-footed Shearwater	no estimate		Serventy, D.L., Serventy, V.N & Warham, J. 1971. "Handbook of Australian Seabirds". A.H. and A.W. Reed, Adelaide
Chatham		Little Shearwater	no estimate		Abbott, I. 1978. J. Roy. Soc. West. Aust. 60, 65-70
Cheyne		Little Penguin	no estimate		Serventy, D.L., Serventy, V.N & Warham, J. 1971. "Handbook of Australian Seabirds". A.H. and A.W. Reed, Adelaide
Cliff	Archipelago of the Recherche	Flesh-footed Shearwater	no estimate		Serventy, D.L., Serventy, V.N & Warham, J. 1971. "Handbook of Australian Seabirds". A.H. and A.W. Reed, Adelaide
Coffin	Albany	Caspian Tern		2	Lane, S.G. 1984. Corella 8, 64-66
Coffin	Albany	Flesh-footed Shearwater	no estimate		Sokolowski, R. 1976. Swans 6, 35
Coffin	Albany	Flesh-footed Shearwater	11-100		Smith, G. & Kolichis, N. 1980. West. Aust. Nat. 14, 225-228
Coffin	Albany	Flesh-footed Shearwater	no estimate		Smith, G. & Kolichis, N. 1981. Corella 5, 66-68
Coffin	Albany	Flesh-footed Shearwater		12	Lane, S.G. 1984. Corella 8, 64-66
Coffin	Albany	Great-winged Petrel	1,000-10,000		Smith, G. & Kolichis, N. 1981. Corella 5, 66-68
Coffin	Albany	Great-winged Petrel		41	Lane, S.G. 1984. Corella 8, 64-66
Coffin	Albany	Great-winged Petrel	1,000-10,000		Smith, G. & Kolichis, N. 1980. West. Aust. Nat. 14, 225-228
Coffin	Albany	Little Penguin		1	Smith, G. & Kolichis, N. 1980. West. Aust. Nat. 14, 225-228
Coffin	Albany	Little Penguin		8	Lane, S.G. 1984. Corella 8, 64-66
Coffin	Albany	Little Penguin		1	Smith, G. & Kolichis, N. 1981. Corella 5, 66-68
Coffin	Albany	Little Shearwater		1	Lane, S.G. 1984. Corella 8, 64-66
Coffin	Albany	Pacific Gull		1	Smith, G. & Kolichis, N. 1981. Corella 5, 66-68
Coffin	Albany	Pacific Gull		2	Lane, S.G. 1984. Corella 8, 64-66
Coffin	Albany	Pacific Gull		1	Smith, G. & Kolichis, N. 1980. West. Aust. Nat. 14, 225-228
Coffin	Albany	Silver Gull		4	Smith, G. & Kolichis, N. 1981. Corella 5, 66-68
Coffin	Albany	Silver Gull	no estimate		Lane, S.G. 1984. Corella 8, 64-66
Coffin	Albany	Silver Gull		5	Smith, G. & Kolichis, N. 1980. West. Aust. Nat. 14, 225-228
Coffin	Albany	Sooty Oystercatcher		2	Smith, G. & Kolichis, N. 1980. West. Aust. Nat. 14, 225-228
Coffin	Albany	Sooty Oystercatcher		1	Lane, S.G. 1984. Corella 8, 64-66
Coffin	Albany	Sooty Oystercatcher		2	Smith, G. & Kolichis, N. 1981. Corella 5, 66-68
Coffin	Albany	White-faced Storm-Petrel		3	Smith, G. & Kolichis, N. 1980. West. Aust. Nat. 14, 225-228
Coffin	Albany	White-faced Storm-Petrel	no estimate		Smith, G. & Kolichis, N. 1981. Corella 5, 66-68
Cohen	Dampier Archipelago	Australian Pelican	no estimate		Oliver, G. August 1989.
Cohen	Dampier Archipelago	Caspian Tern	no estimate		Morris, K.D. 1983-1991, collated field notes
Cohen	Dampier Archipelago	Eastern Reef Egret	no estimate		Morris, K.D. 1983-1991, collated field notes
Cohen	Dampier Archipelago	Fairy Tern	no estimate		Morris, K.D. 1983-1991, collated field notes
Cohen	Dampier Archipelago	Fairy Tern		150	Morris, K.D. 1983
Cohen	Dampier Archipelago	Silver Gull	no estimate		Morris, K.D. 1983-1991, collated field notes
Cohen	Dampier Archipelago	Sooty Oystercatcher		1	Oliver, G. August 1989.
Cohen	Dampier Archipelago	Wedge-tailed Shearwater		25	Morris, K.D. 1983
Commerson	Bonaparte	Eastern Reef Egret	no estimate		Smith, L.A. et al. 1978. Wildl. Res. Bull. W.A. No. 7

ISLAND	GROUP	BIRD_NAME	ESTIMATE	NUMBER	REFTXT
Conzinc	Dampier Archipelago	Caspian Tern	no estimate		Morris, K.D. 1983-1991, collated field notes
Conzinc	Dampier Archipelago	Caspian Tern		40	Morris, K.D. October-November 1982
Conzinc	Dampier Archipelago	Eastern Reef Egret	no estimate		Morris, K.D. 1983-1991, collated field notes
Conzinc	Dampier Archipelago	Eastern Reef Egret		10	Morris, K.D. October-November 1982
Conzinc	Dampier Archipelago	Eastern Reef Egret		2	Oliver, G. July 1991
Conzinc	Dampier Archipelago	Eastern Reef Egret		4	Oliver, G. August 1989.
Conzinc	Dampier Archipelago	Osprey		2	Morris, K.D. October-November 1982
Conzinc	Dampier Archipelago	Wedge-tailed Shearwater		30	Morris, K.D. October-November 1982
Conzinc	Dampier Archipelago	Wedge-tailed Shearwater	no estimate		Morris, K.D. 1983-1991, collated field notes
Corbett	Archipelago of the Recherche		no estimate		Serventy, D.L., Serventy, V.N & Warham, J. 1971. "Handbook of Australian Seabirds". A.H. and A.W. Reed, Adelaide
Corbett		White-bellied Sea-Eagle	no estimate		Start, A.N. June 1976
Cormorant	Barrow	Caspian Tern	no estimate		Storr, G.M. 1984. Birds of the Pilbara region. Rec. West. Aust. Mus. Suppl. No. 16
Cormorant	Barrow	Caspian Tern	no estimate		Serventy, D.L., Serventy, V.N & Warham, J. 1971. "Handbook of Australian Seabirds". A.H. and A.W. Reed, Adelaide
Creery	Peel Inlet	Australian Pelican	no estimate		Storr, G.M. & Johnstone, R.E. 1988. Birds of the Swan Coastal Plain. Rec.West. Aust. Mus. Suppl. No. 28
Creery	Peel Inlet	Australian Pelican	no estimate		Serventy, D.L., Serventy, V.N & Warham, J. 1971. "Handbook of Australian Seabirds". A.H. and A.W. Reed, Adelaide
Creery	Peel Inlet	Australian Pelican	11-100		Clarke, A. April 1995
Crocus	Montebello Islands	Brahminy Kite		1	Fuller, P.J., Burbidge, A.A. & Blyth, J.D. May-June 1994
Crocus (islet to East)	Montebello Islands	Caspian Tern		1	Fuller, P.J., Burbidge, A.A., Stanley, F.J., Kendrick, P. & Grenfell, S. August 1995
Crocus (islet to East)	Montebello Islands	Caspian Tern		1	Fuller, P.J., Burbidge, A.A. & Blyth, J.D. May-June 1994
Cull	Archipelago of the Recherche		2-10		Lane, S.G. 1982. Corella 6, 69-70
Cull	Archipelago of the Recherche			16	Haberley, B. September 1993
Cull	Archipelago of the Recherche		11-100		Lane, S.G. 1982. Corella 6, 69-70
Cull	Archipelago of the Recherche		no estimate		Serventy, D.L., Serventy, V.N & Warham, J. 1971. "Handbook of Australian Seabirds". A.H. and A.W. Reed, Adelaide
Cull	Archipelago of the Recherche		1		Haberley, B. September 1993
Cull	Archipelago of the Recherche	0	no estimate		Serventy, D.L., Serventy, V.N & Warham, J. 1971. "Handbook of Australian Seabirds". A.H. and A.W. Reed, Adelaide
Cull	Archipelago of the Recherche			2	Lane, S.G. 1982. Corella 6, 69-70
Dahlia	Montebello Islands	Bridled Tern	no estimate		Fuller, P.J., Burbidge, A.A. & Blyth, J.D. May-June 1994
Dahlia	Montebello Islands	Roseate Tern		17	Fuller, P.J., Burbidge, A.A. & Blyth, J.D. May-June 1994
Dahlia (islet to West)	Montebello Islands	Roseate Tern		65	Fuller, P.J., Burbidge, A.A. & Blyth, J.D. May-June 1994
Daisy	Montebello Islands	Crested Tern		5-6000	Fuller, P.J., Burbidge, A.A. & Blyth, J.D. May-June 1994
Daisy	Montebello Islands	Osprey		1	Montebello Renewal seabild data
Daisy	Montebello Islands	Osprey		1	Morris, K.D. February 1983, March 1983, May 1983, August 1983
Dandelion	Montebello Islands	Caspian Tern		1	Montebello Renewal seabilid data
Dandelion	Montebello Islands	Roseate Tern		6	Fuller, P.J., Burbidae, A.A. & Blyth, J.D. May-June 1994
Daw	Archipelago of the Recherche			1	Haberley, B. February and June 1992
Daw	Archipelago of the Recherche		no estimate		CALM, unpublished, Salisbury Island Report, CALM file 015057F3102
Daw	Archipelago of the Recherche		no estimate		Serventy, D.L., Serventy, V.N & Warham, J. 1971. "Handbook of Australian Seabirds". A.H. and A.W. Reed, Adelaide
Daw	Archipelago of the Recherche		no estimate		Serventy, D.L., Serventy, V.N & Warham, J. 1971. "Handbook of Australian Seabirds". A.H. and A.W. Reed, Adelaide
Daw	Archipelago of the Recherche		no estimate		Serventy, D.L., Serventy, V.N & Warham, J. 1971. "Handbook of Australian Seabirds". A.H. and A.W. Reed, Adelaide
Daw	Archipelago of the Recherche		no estimate		Serventy, D.L., Serventy, V.N & Warham, J. 1971. "Handbook of Australian Seabirds". A.H. and A.W. Reed, Adelaide
Daw	Archipelago of the Recherche				Serventy, D.L., Serventy, V.N & Warham, J. 1971. "Handbook of Australian Seabirds". A.H. and A.W. Reed, Adelaide
Degerando	Bonaparte	Osprey		1	Abbott, 1982. Corella 6, 119-122
Delambre	Dampier Archipelago	Osprey	no estimate		Storr, G.M. 1984. Birds of the Pilbara region. Rec. West. Aust. Mus. Suppl. No. 16
Direction	Pilbara	Osprey	no estimate		Storr, G.M. 1964. Birds of the Pilbara region. Rec. West. Aust. Mus. Suppl. No. 16
Dirk Hartog	Shark Bay	Bridled Tern	no estimate		Morris, K.D. 1983-1991, collated field notes
Dirk Hartog	Shark Bay	Bridled Tern	no estimate		Serventy, D.L., Serventy, V.N & Warham, J. 1971. "Handbook of Australian Seabirds". A.H. and A.W. Reed, Adelaide
Dirk Hartog	Shark Bay	Caspian Tern	no estimate		Morris, K.D. 1983-1991, collated field notes
Dirk Hartog	Shark Bay	Caspian Tern		1	Burbidge, A.A. & George, A.S. 1978. J. Roy. Soc. West. Aust. 60, 71-90
Dirk Hartog	Shark Bay	Caspian Tern	no estimate	-	Serventy, D.L., Serventy, V.N & Warham, J. 1971. "Handbook of Australian Seabirds". A.H. and A.W. Reed, Adelaide
Dirk Hartog	Shark Bay	Fairy Tern	no estimate		Serventy, D.L., Serventy, V.N & Warham, J. 1971. "Handbook of Australian Seabirds". A.H. and A.W. Reed, Adelaide
Dirk Halloy	Shark Day		no estimate	1	Derventy, D.E., Gerventy, V.N.& Watham, J. 1971. Handbook of Australian Geablics . A.H. and A.W. Reed, Adelaide

ISLAND	GROUP	BIRD_NAME	ESTIMATE	NUMBER	REFTXT
Dirk Hartog	Shark Bay	Fairy Tern	no estimate		Morris, K.D. 1983-1991, collated field notes
Dirk Hartog	Shark Bay	Osprey		4	Burbidge, A.A. & George, A.S. 1978. J. Roy. Soc. West. Aust. 60, 71-90
Dirk Hartog	Shark Bay	Osprey		4	Wells, B.A. & Wells, A.G. 1974. West. Aust. Nat. 13, 19-23
Dirk Hartog	Shark Bay	Osprey	2-10		Burbidge, A.A. & Fuller, P.J. September 1997
Dirk Hartog	Shark Bay	Pied Cormorant	no estimate		Serventy, D.L., Serventy, V.N & Warham, J. 1971. "Handbook of Australian Seabirds". A.H. and A.W. Reed, Adelaide
Dirk Hartog	Shark Bay	Pied Cormorant		ca 600	Burbidge, A.A. & Fuller, P.J. September 1997
Dirk Hartog	Shark Bay	Pied Cormorant	no estimate		Morris, K.D. 1983-1991, collated field notes
Dirk Hartog	Shark Bay	Pied Cormorant	1,000-10,000		Wells, B.A. & Wells, A.G. 1974. West. Aust. Nat. 13, 19-23
Dirk Hartog	Shark Bay	Pied Cormorant		ca 2500	Burbidge, A.A. & George, A.S. 1978. J. Roy. Soc. West. Aust. 60, 71-90
Dirk Hartog	Shark Bay	Pied Cormorant	1,000-10,000		Fuller, P.J. December 1976, FNB 5
Dirk Hartog	Shark Bay	Pied Oystercatcher		1	Wells, B.A. & Wells, A.G. 1974. West. Aust. Nat. 13, 19-23
Dirk Hartog	Shark Bay	Silver Gull	no estimate		Morris, K.D. 1983-1991, collated field notes
Dirk Hartog	Shark Bay	Silver Gull	no estimate		Wells, B.A. & Wells, A.G. 1974. West. Aust. Nat. 13, 19-23
Dirk Hartog	Shark Bay	Silver Gull	no estimate		Serventy, D.L., Serventy, V.N & Warham, J. 1971. "Handbook of Australian Seabirds". A.H. and A.W. Reed, Adelaide
Dirk Hartog	Shark Bay	White-bellied Sea-Eagle		1	Fuller, P.J. December 1976, FNB 5
Dirk Hartog	Shark Bay	White-bellied Sea-Eagle	no estimate		Morris, K.D. 1983-1991, collated field notes
Dirk Hartog	Shark Bay	White-bellied Sea-Eagle		1	Burbidge, A.A. & Fuller, P.J. September 1997
Dirk Hartog	Shark Bay	White-bellied Sea-Eagle		1	Burbidge, A.A. & George, A.S. 1978. J. Roy. Soc. West. Aust. 60, 71-90
Dirk Hartog	Shark Bay	White-bellied Sea-Eagle		1	Wells, B.A. & Wells, A.G. 1974. West. Aust. Nat. 13, 19-23
Dolphin	Dampier Archipelago	Brahminy Kite		1	RAOU-NRS Perry, K.D. 1977-81
Dolphin	Dampier Archipelago	Osprey		1	Fuller, P.J. May 1980, FNB 33
Dolphin	Dampier Archipelago	White-bellied Sea-Eagle	no estimate		Storr, G.M. 1984. Birds of the Pilbara region. Rec. West. Aust. Mus. Suppl. No. 16
Doole	Exmouth Gulf	Osprey		1	Speldewinde, P. July 1993
Doole	Exmouth Gulf	Osprey		<4	Start, A.N. and Fuller, P.J. 1989, 1990 and 1993
Doole	Exmouth Gulf	Pied Oystercatcher		2	Start, A.N. and Fuller, P.J. 1989, 1990 and 1993
Doole (island to West)	Exmouth Gulf	Caspian Tern		1	Fuller, P.J. & Start, A.N. November 1989
Doole (island to West)	Exmouth Gulf	Pied Oystercatcher		2	Fuller, P.J. & Start, A.N. November 1989
Doole (islet to South West)	Exmouth Gulf	Pied Oystercatcher		1	Fuller, P.J. & Start, A.N. November 1989
Dorre	Shark Bay	Caspian Tern	no estimate		Serventy, D.L., Serventy, V.N & Warham, J. 1971. "Handbook of Australian Seabirds". A.H. and A.W. Reed, Adelaide
Dorre	Shark Bay	Caspian Tern	no estimate		Morris, K.D. 1983-1991, collated field notes
Dorre	Shark Bay	Eastern Reef Egret	no estimate		Prince, R.I.T. August 1978
Dorre	Shark Bay	Fairy Tern	no estimate		Morris, K.D. 1983-1991, collated field notes
Dorre	Shark Bay	Fairy Tern	no estimate		Serventy, D.L., Serventy, V.N & Warham, J. 1971. "Handbook of Australian Seabirds". A.H. and A.W. Reed, Adelaide
Dorre	Shark Bay	Osprey	no estimate		Morris, K.D. 1983-1991, collated field notes
Dorre	Shark Bay	Osprey	no estimate		Prince, R.I.T. August 1977
Dorre	Shark Bay	Osprey	no estimate		Prince, R.I.T. October 1975
Dorre	Shark Bay	Osprey		1	Scanlon, M. August 1997
Dorre	Shark Bay	Osprey		2	Cale, P.G. 1992. West. Aust. Nat. 19, 43-48
Dorre	Shark Bay	Pacific Gull	no estimate		Morris, K.D. 1983-1991, collated field notes
Dorre	Shark Bay	Pacific Gull	no estimate		Serventy, D.L., Serventy, V.N & Warham, J. 1971. "Handbook of Australian Seabirds". A.H. and A.W. Reed, Adelaide
Dorre	Shark Bay	Pacific Gull		1	Cale, P.G. 1992. West. Aust. Nat. 19, 43-48
Dorre	Shark Bay	Pacific Gull	no estimate		Prince, R.I.T. October 1975
Dorre	Shark Bay	Pied Cormorant	no estimate		Prince, R.I.T. August 1977
Dorre	Shark Bay	Pied Cormorant	no estimate		Morris, K.D. 1983-1991, collated field notes
Dorre	Shark Bay	Pied Cormorant	no estimate		Serventy, D.L., Serventy, V.N & Warham, J. 1971. "Handbook of Australian Seabirds". A.H. and A.W. Reed, Adelaide
Dorre	Shark Bay	Pied Oystercatcher		1	Scanlon, M. August 1997
Dorre	Shark Bay	Pied Oystercatcher		1	Cale, P.G. 1992. West, Aust. Nat. 19, 43-48
Dorre	Shark Bay	Silver Gull	no estimate		Morris, K.D. 1983-1991, collated field notes
Dorre	Shark Bay	Silver Gull	no estimate		Serventy, D.L., Serventy, V.N & Warham, J. 1971. "Handbook of Australian Seabirds". A.H. and A.W. Reed, Adelaide
Dorre	Shark Bay	Sooty Oystercatcher	countato	1	Scanlon, M. August 1997
20110	Shan buy	cooly cyclorodionol	1		estation, in registrice.

ISLAND	GROUP	BIRD_NAME	ESTIMATE	NUMBER	REFTXT
Dorre	Shark Bay	White-bellied Sea-Eagle	no estimate		Morris, K.D. 1983-1991, collated field notes
Dorre	Shark Bay	White-bellied Sea-Eagle	no estimate		Prince, R.I.T. December 1973
Dorre	Shark Bay	White-bellied Sea-Eagle	no estimate		Prince, R.I.T. August 1978
Dorre	Shark Bay	White-bellied Sea-Eagle		1	Scanlon, M. August 1997
Double (? which one)	Barrow	Eastern Reef Egret		2	Morris, K.D. 1983-1991, collated field notes
Double (? which one)	Barrow	Osprey			Morris, K.D. 1983-1991, collated field notes
Double (? which one)	Barrow	Osprey	no estimate		Storr, G.M. 1984. Birds of the Pilbara region. Rec. West. Aust. Mus. Suppl. No. 16
Double (? which one)	Barrow	Osprey			Morris, K.D. 1983-1991, collated field notes
Double (? which one)	Barrow	Pied Oystercatcher			Morris, K.D. 1983-1991, collated field notes
Double (? which one)	Barrow	Sooty Oystercatcher			Morris, K.D. 1983-1991, collated field notes
Double (? which one)	Barrow	Wedge-tailed Shearwater	no estimate		Storr, G.M. 1984. Birds of the Pilbara region. Rec. West. Aust. Mus. Suppl. No. 16
Double (? which one)	Barrow		no estimate		Storr, G.M. 1984. Birds of the Pilbara region. Rec. West. Aust. Mus. Suppl. No. 16
Double (Shark Bay)	Shark Bay		no estimate		Morris, K.D. 1983-1991, collated field notes
Double (Shark Bay)	Shark Bay		no estimate		Serventy, D.L., Serventy, V.N & Warham, J. 1971. "Handbook of Australian Seabirds". A.H. and A.W. Reed, Adelaide
Double (Shark Bay)	Shark Bay		no estimate		Morris, K.D. 1983-1991, collated field notes
Double (Shark Bay)	Shark Bay	Wedge-tailed Shearwater			Morris, K.D. September 1989
Double (Shark Bay)	Shark Bay	Wedge-tailed Shearwater			Morris, K.D. 1983-1991, collated field notes
Double (Shark Bay)	Shark Bay	Wedge-tailed Shearwater			Serventy, D.L. 1972. Emu 72, 175-177
Double (Shark Bay)	Shark Bay	Wedge-tailed Shearwater			Burbidge, A.A. & Fuller, P.J. September 1997
Double (Shark Bay)	Shark Bay		no estimate		Morris, K.D. 1983-1991, collated field notes
Double, North (Barrow)	Barrow	Eastern Reef Egret			Morris, K.D. 1983
Double, North (Barrow)	Barrow	Osprey	no estimate		RAOU-NRS Sedgwick, E.H. & Butler, W.H. 1976
Double, North (Barrow)	Barrow	Osprey			Morris, K.D. 1983-1991, collated field notes
Double, North (Barrow)	Barrow	Wedge-tailed Shearwater	no estimate		Sedgewick, E.H. 1978. West. Aust. Nat. 14, 85-108
Double, North (Barrow)	Barrow	Wedge-tailed Shearwater			Serventy, D.L., Serventy, V.N & Warham, J. 1971. "Handbook of Australian Seabirds". A.H. and A.W. Reed, Adelaide
Double, South (Barrow)	Barrow	Beach Stone-curlew	no countato		Fuller, P.J. October 1983
Double, South (Barrow)	Barrow	Beach Stone-curlew			Morris, K.D. 1983
Double, South (Barrow)	Barrow	Eastern Reef Egret			Fuller, P.J. October 1983
Double, South (Barrow)	Barrow	Eastern Reef Egret			Morris, K.D. 1983
Double, South (Barrow)	Barrow	Osprey		-	RAOU-NRS Sedgwick, E.H. & Butler, W.H. 1976
Double, South (Barrow)	Barrow	Osprey			Morris, K.D. 1983
Double, South (Barrow)	Barrow	Wedge-tailed Shearwater	no estimate		Serventy, D.L., Serventy, V.N & Warham, J. 1971. "Handbook of Australian Seabirds". A.H. and A.W. Reed, Adelaide
Double, South (Barrow)	Barrow	Wedge-tailed Shearwater			Sedgewick, E.H. 1978. West. Aust. Nat. 14, 85-108
Double, South (Barrow)	Barrow	Wedge-tailed Shearwater	no countato		Worris, K.D. February 1983, March 1983, May 1983, August 1983
Double, South (Barrow)	Barrow	White-bellied Sea-Eagle			Morris, K.D. 1983
Doubtful Islands			no estimate		Serventy, D.L., Serventy, V.N & Warham, J. 1971. "Handbook of Australian Seabirds". A.H. and A.W. Reed, Adelaide
Doubtful Islands			no estimate		Serventy, D.L., Serventy, V.N & Warham, J. 1971. "Handbook of Australian Seabirds". A.H. and A.W. Reed, Adelaide
Douglas	Archipelago of the Recherche		no estimate		Serventy, D.L., Serventy, V.N & Warham, J. 1971. "Handbook of Australian Seabirds". A.H. and A.W. Reed, Adelaide
Douglas	1 0		no estimate		Serventy, D.L., Serventy, V.N & Warham, J. 1971. "Handbook of Australian Seabirds". A.H. and A.W. Reed, Adelaide
Douglas	Archipelago of the Recherche		no estimate		Serventy, D.L., Serventy, V.N & Warham, J. 1971. "Handbook of Australian Seabirds". A.H. and A.W. Reed, Adelaide
Drummond Rock	Lancelin - Dongara	Caspian Tern	no estimate		Fuller, P.J. (unpublished - Lancelin-Dongara islands survey)
Drummond Rock	Lancelin - Dongara	Caspian Tern			Ford, J.R. Emu 64, 129-144 & 181-203
Drummond Rock	Lancelin - Dongara	Little Pied Cormorant			Ford, J.R. Emu 64, 129-144 & 181-203
Drummond Rock	Lancelin - Dongara		no estimate		Fuller,P.J. (unpublished - Lancelin-Dongara islands survey)
Drummond Rock	Lancelin - Dongara	Osprey			Ford, J.R. Emu 64, 129-144 & 181-203
Drummond Rock	Lancelin - Dongara	Osprey			Fuller,P.J. (unpublished - Lancelin-Dongara islands survey)
Drummond Rock	Lancelin - Dongara	Silver Gull			Ford, J.R. Emu 64, 129-144 & 181-203
Drummond Rock	Lancelin - Dongara	Silver Gull	no estimate		Fuller, P.J. (unpublished - Lancelin-Dongara islands survey)
Eagle	Shark Bay	Caspian Tern			Burbidge, A.A. & Fuller, P.J. September 1997
Eagle	Shark Bay	Caspian Tern			Morris, K.D. September 1989
Lagio	Chain Day		1		

ISLAND	GROUP	BIRD_NAME	ESTIMATE	NUMBER	REFTXT
Eagle	Shark Bay	Caspian Tern	no estimate	1	Morris, K.D. 1983-1991, collated field notes
Eagle	Shark Bay	Osprey	no estimate		Morris, K.D. 1983-1991, collated field notes
Eagle	Shark Bay	Osprey		1	Morris, K.D. September 1989
Eagle	Shark Bay	Pied Oystercatcher	no estimate		Morris, K.D. 1983-1991, collated field notes
Eagle	Shark Bay	Silver Gull		ca 70	Fuller, P.J. and Burbidge, A.A., May 1997
Eagle	Shark Bay	Silver Gull	no estimate		Morris, K.D. 1983-1991, collated field notes
Eagle	Shark Bay	Silver Gull	11-100		Morris, K.D. September 1989
Eagle	Shark Bay	Silver Gull	2-10		Burbidge, A.A. & Fuller, P.J. September 1997
Eaglehawk	Dampier Archipelago	Caspian Tern		1	Morris, K.D. 1983
Eaglehawk	Dampier Archipelago	Caspian Tern	no estimate		Morris, K.D. 1983-1991, collated field notes
Eaglehawk	Dampier Archipelago	Osprey		1	Morris, K.D. 1983
Eaglehawk	Dampier Archipelago	Osprey		1	Morris, K.D. August-September 1987
Eaglehawk	Dampier Archipelago	Wedge-tailed Shearwater	no estimate		Morris, K.D. 1983-1991, collated field notes
Eaglehawk	Dampier Archipelago	White-bellied Sea-Eagle		1	Morris, K.D. 1983
East	Mary Anne	Caspian Tern		1	Pendolev.K.L & Fitzpatrick.J. July 2000
East	Mary Anne	Wedge-tailed Shearwater	1	1147	Western Mining Corp. Ltd. Environmental Review, December 1990
East	Mary Anne	Wedge-tailed Shearwater	1,000-10,000		Stanley, F. & Shields, A. October 1995
East	Mary Anne	Wedge-tailed Shearwater			Pendoley.K.L & Fitzpatrick.J. July 2000
East	Mary Anne	White-bellied Sea-Eagle	no estimate		Tingay, A. & Tingay, S.R. n.d. South Pepper - North Herald Oil Field Project
East	Mary Anne	White-bellied Sea-Eagle		1	Stanley, F. & Shields, A. October 1995
East Goodwyn	Dampier Archipelago	Osprey		1	Abbott, I. 1982. Corella 6, 119-122
East Goodwyn	Dampier Archipelago	Wedge-tailed Shearwater	no estimate		Abbott, I. 1979. Corella 3, 93-102
Eclipse	Albany	0	no estimate		Fullagar, P.J. 1976. West. Aust. Nat. 13, 136-144
Eclipse	Albany		1,000-10,000		Fullagar, P.J. 1978. Corella 2, 21-23
Eclipse	Albany		no estimate		Serventy, D.L., Serventy, V.N & Warham, J. 1971. "Handbook of Australian Seabirds". A.H. and A.W. Reed, Adelaide
Eclipse	Albany	Great-winged Petrel	10,000-100,000		Fullagar, P.J. 1976. West. Aust. Nat. 13, 136-144
Eclipse	Albany	Great-winged Petrel	10.000-100.000		Fullagar, P.J. 1978. Corella 2, 21-23
Eclipse	Albany	Great-winged Petrel	no estimate		Serventy, D.L., Serventy, V.N & Warham, J. 1971. "Handbook of Australian Seabirds". A.H. and A.W. Reed, Adelaide
Eclipse	Albany	Little Penguin	no estimate		Fullagar, P.J. 1976. West. Aust. Nat. 13, 136-144
Eclipse	Albany	Little Penguin	no estimate		Serventy, D.L., Serventy, V.N & Warham, J. 1971. "Handbook of Australian Seabirds". A.H. and A.W. Reed, Adelaide
Eclipse	Albany	Little Penguin	11-100		Fullagar, P.J. 1978. Corella 2, 21-23
Eclipse	Albany	Little Shearwater	no estimate		Serventy, D.L., Serventy, V.N & Warham, J. 1971. "Handbook of Australian Seabirds". A.H. and A.W. Reed, Adelaide
Eclipse	Albany	Little Shearwater	1,000-10,000		Fullagar, P.J. 1978. Corella 2, 21-23
Eclipse	Albany	Little Shearwater	1.000-10.000		Fullagar, P.J. 1976. West. Aust. Nat. 13, 136-144
Eclipse	Albany	Silver Gull	.,	25	Fullagar, P.J. 1978. Corella 2, 21-23
Eclipse	Albany	Silver Gull	no estimate		Serventy, D.L., Serventy, V.N & Warham, J. 1971. "Handbook of Australian Seabirds". A.H. and A.W. Reed, Adelaide
Edwards	Lancelin - Dongara	Bridled Tern	11-100		Abbott, 1 1981. Corella 5, 75-76
Edwards	Lancelin - Dongara	Bridled Tern	no estimate		Ford, J.R. Emu 64, 129-144 & 181-203
Edwards	Lancelin - Dongara	Bridled Tern	no estimate		Fuller, P.J. (unpublished - Lancelin-Dongara islands survey)
Edwards	Lancelin - Dongara	Bridled Tern	no estimate		Storr, G.M. & Johnstone, R.E. 1988. Birds of the Swan Coastal Plain. Rec.West. Aust. Mus. Suppl. No. 28
Edwards	Lancelin - Dongara	Caspian Tern	no estimate		Storr, G.M. & Johnstone, R.E. 1988. Birds of the Swan Coastal Plain. Rec.West. Aust. Mus. Suppl. No. 28
Edwards	Lancelin - Dongara	Caspian Tern	bounded	1	Ford, J.R. Emu 64, 129-144 & 181-203
Edwards	Lancelin - Dongara	Caspian Tern	no estimate		Fuller, P.J. (unpublished - Lancelin-Dongara islands survey)
Edwards	Lancelin - Dongara	Caspian Tern	bounded	1	Abbott, 1. 1981. Corella 5, 75-76
Edwards	Lancelin - Dongara	Crested Tern	no estimate	· ·	Storr, G.N. & Johnstone, R.E. 1988. Birds of the Swan Coastal Plain. Rec.West. Aust. Mus. Suppl. No. 28
Edwards	Lancelin - Dongara	Crested Tern	bounded	12	Abbott, 1.1981. Corrella 5, 75-76
Edwards	Lancelin - Dongara	Crested Tern	no estimate		Fuller,P.J. (unpublished - Lancelin-Dongara islands survey)
Edwards	Lancelin - Dongara	Crested Tern	bounded	12	Ford, J.R. Emu 64, 129-144 & 181-203
Edwards	Lancelin - Dongara	Osprey		1	Storr, G.M. & Johnstone, R.E. 1988. Birds of the Swan Coastal Plain. Rec.West. Aust. Mus. Suppl. No. 28
Edwards	Lancelin - Dongara	Osprey		1	Fuller, P.J. (unpublished - Lancelin-Dongara islands survey)
	Lancollin Dongara		1		

ISLAND	GROUP	BIRD_NAME	ESTIMATE	NUMBER	REFTXT
Edwards	Lancelin - Dongara	Osprey		1	Ford, J.R. Emu 64, 129-144 & 181-203
Edwards	Lancelin - Dongara	Pacific Gull	no estimate		Abbott, I. 1981. Corella 5, 75-76
Edwards	Lancelin - Dongara	Pacific Gull		1	Fuller,P.J. (unpublished - Lancelin-Dongara islands survey)
Edwards	Lancelin - Dongara	Silver Gull	2-10		Ford, J.R. Emu 64, 129-144 & 181-203
Edwards	Lancelin - Dongara	Silver Gull	no estimate		Storr, G.M. & Johnstone, R.E. 1988. Birds of the Swan Coastal Plain. Rec.West. Aust. Mus. Suppl. No. 28
Edwards	Lancelin - Dongara	Silver Gull		1	Abbott, I. 1981. Corella 5, 75-76
Edwards	Lancelin - Dongara	Silver Gull	2-10		Fuller,P.J. (unpublished - Lancelin-Dongara islands survey)
Edwards	Lancelin - Dongara	Wedge-tailed Shearwater	no estimate		Fuller,P.J. (unpublished - Lancelin-Dongara islands survey)
Edwards	Lancelin - Dongara	Wedge-tailed Shearwater	no estimate		Abbott, I. 1981. Corella 5, 75-76
Edwards	Lancelin - Dongara	Wedge-tailed Shearwater	2-10		Ford, J.R. Emu 64, 129-144 & 181-203
Edwards	Lancelin - Dongara	Wedge-tailed Shearwater	no estimate		Storr, G.M. & Johnstone, R.E. 1988. Birds of the Swan Coastal Plain. Rec.West. Aust. Mus. Suppl. No. 28
Egg (= Tetrodon)	Shark Bay	Bridled Tern	no estimate		Morris, K.D. 1983-1991, collated field notes
Egg (= Tetrodon)	Shark Bay	Bridled Tern	no estimate		Serventy, D.L., Serventy, V.N & Warham, J. 1971. "Handbook of Australian Seabirds". A.H. and A.W. Reed, Adelaide
Egg (= Tetrodon)	Shark Bay	Caspian Tern	no estimate		Serventy, D.L., Serventy, V.N & Warham, J. 1971. "Handbook of Australian Seabirds". A.H. and A.W. Reed, Adelaide
Egg (= Tetrodon)	Shark Bay	Caspian Tern	no estimate		Morris, K.D. 1983-1991, collated field notes
Egg (= Tetrodon)	Shark Bay	Crested Tern	no estimate		Fuller, P.J. and Burbidge, A.A., May 1997
Egg (= Tetrodon)	Shark Bay	Silver Gull	no estimate		Morris, K.D. 1983-1991, collated field notes
Egg (= Tetrodon)	Shark Bay	Silver Gull		ca 80	Fuller, P.J. and Burbidge, A.A., May 1997
Egg (= Tetrodon)	Shark Bay	Silver Gull	11-100		Burbidge, A.A. & Fuller, P.J. September 1997
Egg (= Tetrodon)	Shark Bay	Silver Gull		ca 40	Johnstone, R.E., Kolichis, N. and Stone, P. August 1998
Egg (= Tetrodon)	Shark Bay	Silver Gull	no estimate		Serventy, D.L., Serventy, V.N & Warham, J. 1971. "Handbook of Australian Seabirds". A.H. and A.W. Reed, Adelaide
Egret	Dampier Archipelago	Crested Tern	no estimate		Morris, K.D. 1983-1991, collated field notes
Egret	Dampier Archipelago	Fairy Tern		22	Oliver, G. July 1991
Elphick Nob	Dampier Archipelago	Bridled Tern	no estimate		Storr, G.M. 1984. Birds of the Pilbara region. Rec. West. Aust. Mus. Suppl. No. 16
Elphick Nob	Dampier Archipelago	Bridled Tern		ca 150	Dunlop, J.N., Oliver, G. & van Leeuwen, S. 1994. Corella 18(4), 120-121
Elphick Nob	Dampier Archipelago	Bridled Tern		6	Oliver, G. November 1990
Elphick Nob	Dampier Archipelago	Eastern Reef Egret		1	Dunlop, J.N., Oliver, G. & van Leeuwen, S. 1994. Corella 18(4), 120-121
Elphick Nob	Dampier Archipelago	Silver Gull	no estimate		Storr, G.M. 1984. Birds of the Pilbara region. Rec. West. Aust. Mus. Suppl. No. 16
Elphick Nob	Dampier Archipelago	Silver Gull	no estimate		Morris, K.D. February 1983
Elphick Nob	Dampier Archipelago	Wedge-tailed Shearwater	11-100		Oliver, G. November 1990
Elphick Nob	Dampier Archipelago	Wedge-tailed Shearwater		50	Morris, K.D. February 1983
Elphick Nob	Dampier Archipelago	Wedge-tailed Shearwater		100-200	Dunlop, J.N., Oliver, G. & van Leeuwen, S. 1994. Corella 18(4), 120-121
Elphick Nob	Dampier Archipelago	Wedge-tailed Shearwater	no estimate		Storr, G.M. 1984. Birds of the Pilbara region. Rec. West. Aust. Mus. Suppl. No. 16
Elphick Nob	Dampier Archipelago	White-bellied Sea-Eagle		1	Morris, K.D. February 1983, March 1983, May 1983, August 1983
Enderby	Dampier Archipelago	Beach Stone-curlew	no estimate		Storr, G.M. 1984. Birds of the Pilbara region. Rec. West. Aust. Mus. Suppl. No. 16
Enderby	Dampier Archipelago	Caspian Tern	no estimate		Storr, G.M. 1984. Birds of the Pilbara region. Rec. West. Aust. Mus. Suppl. No. 16
Enderby	Dampier Archipelago	Caspian Tern	no estimate		Serventy, D.L., Serventy, V.N & Warham, J. 1971. "Handbook of Australian Seabirds". A.H. and A.W. Reed, Adelaide
Enderby	Dampier Archipelago	Caspian Tern		1	Morris, K.D. February 1983, March 1983, May 1983, August 1983
Enderby	Dampier Archipelago	Eastern Reef Egret	no estimate		Morris, K.D. 1983-1991, collated field notes
Enderby	Dampier Archipelago	Eastern Reef Egret		1	Morris, K.D. August-September 1987
Enderby	Dampier Archipelago	Eastern Reef Egret		1	Morris, K.D. 1983
Enderby	Dampier Archipelago	Osprey		2	RAOU-NRS Perry, K.D. 1977-81
Enderby	Dampier Archipelago	Osprey		1	Morris, K.D. August-September 1987
Enderby	Dampier Archipelago	Osprey	no estimate		Storr, G.M. 1984. Birds of the Pilbara region. Rec. West. Aust. Mus. Suppl. No. 16
Enderby	Dampier Archipelago	Osprey		1	Morris, K.D. February 1983, March 1983, May 1983, August 1983
Enderby	Dampier Archipelago	Pied Oystercatcher		1	Morris, K.D. 1983
Enderby	Dampier Archipelago	Pied Oystercatcher	no estimate		Morris, K.D. 1983-1991, collated field notes
Epsilon	Montebello Islands	Crested Tern		ca 3500	Fuller, P.J., Burbidge, A.A. & Blyth, J.D. May-June 1994
Eremophila	Montebello Islands	Osprey			Montebello Renewal seabird data
Escape	Lancelin - Dongara	Caspian Tern		1	Fuller,P.J. (unpublished - Lancelin-Dongara islands survey)

ISLAND		GROUP	BIRD NAME	ESTIMATE	NUMBER	REFTXT
Escape	Lancelin - D	Dongara	Crested Tern	no estimate		Fuller, P.J., Burbidge, A.A. & Start, A.N. April 1998
Escape	Lancelin - D		Little Shearwater	no estimate		Ford, J.R. Emu 64, 129-144 & 181-203
Escape	Lancelin - D	0	Little Shearwater	no estimate		Fuller,P.J. (unpublished - Lancelin-Dongara islands survey)
Escape	Lancelin - D	Dongara	Osprey		1	Ford, J.R. Emu 64, 129-144 & 181-203
Escape	Lancelin - D		Osprey		1	Fuller, P.J. (unpublished - Lancelin-Dongara islands survey)
Escape	Lancelin - D	Dongara	Pacific Gull	no estimate		Fuller, P.J. (unpublished - Lancelin-Dongara islands survey)
Escape	Lancelin - D	Dongara	Wedge-tailed Shearwater	no estimate		Fuller, P.J. (unpublished - Lancelin-Dongara islands survey)
Escape	Lancelin - D		Wedge-tailed Shearwater	no estimate		Ford, J.R. Emu 64, 129-144 & 181-203
Escape	Lancelin - D	Dongara	Wedge-tailed Shearwater	501-1,000		Fuller, P.J., Burbidge, A.A. & Start, A.N. April 1998
Escape	Lancelin - D		White-faced Storm-Petrel	no estimate		Fuller, P.J. (unpublished - Lancelin-Dongara islands survey)
Essex Rocks (Middle)	Lancelin - D	Dongara	Bridled Tern	101-500		Fuller, P.J. (unpublished - Lancelin-Dongara islands survey)
Essex Rocks (Middle)	Lancelin - D		Caspian Tern	no estimate		Fuller, P.J. (unpublished - Lancelin-Dongara islands survey)
Essex Rocks (Middle)	Lancelin - D	Dongara	Caspian Tern		1	Ford, J.R. Emu 64, 129-144 & 181-203
Essex Rocks (Middle)	Lancelin - D	Dongara	Crested Tern	no estimate		Fuller, P.J. (unpublished - Lancelin-Dongara islands survey)
Essex Rocks (Middle)	Lancelin - D	Dongara	Eastern Reef Egret		1	Fuller, P.J. (unpublished - Lancelin-Dongara islands survey)
Essex Rocks (Middle)	Lancelin - D	Dongara	Little Shearwater	no estimate		Fuller, P.J. (unpublished - Lancelin-Dongara islands survey)
Essex Rocks (Middle)	Lancelin - D	Dongara	Little Shearwater	11-100		Ford, J.R. Emu 64, 129-144 & 181-203
Essex Rocks (Middle)	Lancelin - D	Dongara	Pacific Gull		1	Fuller, P.J. (unpublished - Lancelin-Dongara islands survey)
Essex Rocks (Middle)	Lancelin - D	Dongara	Pacific Gull		1	Ford, J.R. Emu 64, 129-144 & 181-203
Essex Rocks (Middle)	Lancelin - D	Dongara	Pied Cormorant	no estimate		Fuller, P.J. (unpublished - Lancelin-Dongara islands survey)
Essex Rocks (Middle)	Lancelin - D	Dongara	Pied Cormorant		150	Ford, J.R. Emu 64, 129-144 & 181-203
Essex Rocks (Middle)	Lancelin - D	Dongara	Pied Oystercatcher	no estimate		Fuller, P.J. (unpublished - Lancelin-Dongara islands survey)
Essex Rocks (Middle)	Lancelin - D	Dongara	Silver Gull	no estimate		Fuller, P.J. (unpublished - Lancelin-Dongara islands survey)
Essex Rocks (Middle)	Lancelin - D	Dongara	Silver Gull	no estimate		Ford, J.R. Emu 64, 129-144 & 181-203
Essex Rocks (Middle)	Lancelin - D	Dongara	Wedge-tailed Shearwater	no estimate		Fuller, P.J. (unpublished - Lancelin-Dongara islands survey)
Essex Rocks (Middle)	Lancelin - D	Dongara	Wedge-tailed Shearwater	no estimate		Ford, J.R. Emu 64, 129-144 & 181-203
Essex Rocks (North)	Lancelin - D	Dongara	Bridled Tern	101-500		Fuller, P.J. (unpublished - Lancelin-Dongara islands survey)
Essex Rocks (North)	Lancelin - D	Dongara	Caspian Tern		1	Fuller, P.J. (unpublished - Lancelin-Dongara islands survey)
Essex Rocks (North)	Lancelin - D	Dongara	Osprey		1	Ford, J.R. Emu 64, 129-144 & 181-203
Essex Rocks (North)	Lancelin - D	Dongara	Osprey		1	Fuller, P.J. (unpublished - Lancelin-Dongara islands survey)
Essex Rocks (North)	Lancelin - D	Dongara	Pacific Gull		1	Fuller,P.J. (unpublished - Lancelin-Dongara islands survey)
Essex Rocks (North)	Lancelin - D	Dongara	Pacific Gull		1	Ford, J.R. Emu 64, 129-144 & 181-203
Essex Rocks (North)	Lancelin - D	Dongara	Pied Cormorant		38	Ford, J.R. Emu 64, 129-144 & 181-203
Essex Rocks (North)	Lancelin - D	Dongara	Pied Cormorant		86	Fuller, P.J. July 1991
Essex Rocks (North)	Lancelin - D	Dongara	Pied Cormorant	no estimate		Fuller,P.J. (unpublished - Lancelin-Dongara islands survey)
Essex Rocks (North)	Lancelin - D	Dongara	Silver Gull		1	Ford, J.R. Emu 64, 129-144 & 181-203
Essex Rocks (North)	Lancelin - D	Dongara	Silver Gull	no estimate		Fuller,P.J. (unpublished - Lancelin-Dongara islands survey)
Essex Rocks (North)	Lancelin - D		Wedge-tailed Shearwater			Fuller,P.J. (unpublished - Lancelin-Dongara islands survey)
Essex Rocks (North)	Lancelin - D	Dongara	Wedge-tailed Shearwater	no estimate		Ford, J.R. Emu 64, 129-144 & 181-203
Essex Rocks (North)	Lancelin - D			no estimate		Fuller,P.J. (unpublished - Lancelin-Dongara islands survey)
Essex Rocks (South)	Lancelin - D	· ·	Bridled Tern	11-100		Fuller,P.J. (unpublished - Lancelin-Dongara islands survey)
Essex Rocks (South)	Lancelin - D	Dongara	Caspian Tern	no estimate		Fuller,P.J. (unpublished - Lancelin-Dongara islands survey)
Essex Rocks (South)	Lancelin - D	Dongara	Crested Tern	no estimate		Fuller, P.J. (unpublished - Lancelin-Dongara islands survey)
Essex Rocks (South)	Lancelin - D	Dongara	Crested Tern		78	Ford, J.R. Emu 64, 129-144 & 181-203
Essex Rocks (South)	Lancelin - D		Osprey		1	Ford, J.R. Emu 64, 129-144 & 181-203
Essex Rocks (South)	Lancelin - D		Osprey			Fuller,P.J. (unpublished - Lancelin-Dongara islands survey)
Essex Rocks (South)	Lancelin - D		Pied Cormorant			Ford, J.R. Emu 64, 129-144 & 181-203
Essex Rocks (South)	Lancelin - D		Pied Cormorant	no estimate		Fuller,P.J. (unpublished - Lancelin-Dongara islands survey)
Essex Rocks (South)	Lancelin - D		Silver Gull	2-10		Fuller,P.J. (unpublished - Lancelin-Dongara islands survey)
Essex Rocks (South)	Lancelin - D	•	Silver Gull			Ford, J.R. Emu 64, 129-144 & 181-203

ISLAND	GROUP	BIRD_NAME	ESTIMATE	NUMBER	REFTXT
Essex Rocks (South)	Lancelin - Dongara	Wedge-tailed Shearwater	no estimate		Fuller,P.J. (unpublished - Lancelin-Dongara islands survey)
Fairy Tern (Montebellos)	Montebello Islands	Caspian Tern		1	Fuller, P.J., Burbidge, A.A. & Lanford, D.G. June 1997
Fairy Tern (Montebellos)	Montebello Islands	Fairy Tern		ca 7	Fuller, P.J., Burbidge, A.A., Stanley, F.J. & Sermon, M. July 1997
Fairy Tern (Montebellos)	Montebello Islands	Fairy Tern		315	Montebello Renewal seabird data
Fairy Tern (Montebellos)	Montebello Islands	Fairy Tern		ca 50	Fuller, P.J., Burbidge, A.A. & Lanford, D.G. June 1997
Fairy Tern (Montebellos)	Montebello Islands	Osprey		1	Fuller, P.J., Burbidge, A.A. & Lanford, D.G. June 1997
Fairy Tern (Montebellos)	Montebello Islands	Osprey		1	Fuller, P.J., Burbidge, A.A. & Blyth, J.D. May-June 1994
Favorite	Lancelin - Dongara	Caspian Tern		1	Ford, J.R. Emu 64, 129-144 & 181-203
Favorite	Lancelin - Dongara	Caspian Tern		1	Fuller,P.J. (unpublished - Lancelin-Dongara islands survey)
Favorite	Lancelin - Dongara	Caspian Tern		1	Fuller, P.J. July 1991
Favorite	Lancelin - Dongara	Little Shearwater	no estimate		Fuller,P.J. (unpublished - Lancelin-Dongara islands survey)
Favorite	Lancelin - Dongara	Little Shearwater	no estimate		Ford, J.R. Emu 64, 129-144 & 181-203
Favorite	Lancelin - Dongara	Little Shearwater	101-500		Fuller, P.J. July 1991
Favorite	Lancelin - Dongara	Osprey		1	Fuller, P.J. July 1991
Favorite	Lancelin - Dongara	Osprey		1	Fuller,P.J. (unpublished - Lancelin-Dongara islands survey)
Favorite	Lancelin - Dongara	Osprey		1	Ford, J.R. Emu 64, 129-144 & 181-203
Favorite	Lancelin - Dongara	Pacific Gull		1	Fuller,P.J. (unpublished - Lancelin-Dongara islands survey)
Favorite	Lancelin - Dongara	Pacific Gull		1	Ford, J.R. Emu 64, 129-144 & 181-203
Favorite	Lancelin - Dongara	Pied Cormorant		17	Fuller, P.J. July 1991
Favorite	Lancelin - Dongara	Pied Oystercatcher		1	Fuller,P.J. (unpublished - Lancelin-Dongara islands survey)
Favorite	Lancelin - Dongara	Silver Gull	no estimate		Fuller,P.J. (unpublished - Lancelin-Dongara islands survey)
Favorite	Lancelin - Dongara	Silver Gull	no estimate		Fuller, P.J. July 1991
Favorite	Lancelin - Dongara	Silver Gull		1	Ford, J.R. Emu 64, 129-144 & 181-203
Favorite	Lancelin - Dongara	Wedge-tailed Shearwater	no estimate		Ford, J.R. Emu 64, 129-144 & 181-203
Favorite	Lancelin - Dongara	Wedge-tailed Shearwater	no estimate		Fuller,P.J. (unpublished - Lancelin-Dongara islands survey)
Favorite	Lancelin - Dongara	White-faced Storm-Petrel	no estimate		Ford, J.R. Emu 64, 129-144 & 181-203
Favorite	Lancelin - Dongara	White-faced Storm-Petrel	no estimate		Fuller,P.J. (unpublished - Lancelin-Dongara islands survey)
Figure of Eight	Archipelago of the Recherche	Cape Barren Goose		1	Lane, S.G. 1982. Corella 6, 75-76
Figure of Eight	Archipelago of the Recherche	Flesh-footed Shearwater	no estimate		Serventy, D.L., Serventy, V.N & Warham, J. 1971. "Handbook of Australian Seabirds". A.H. and A.W. Reed, Adelaide
Figure of Eight	Archipelago of the Recherche	Flesh-footed Shearwater	no estimate		Lane, S.G. 1982. Corella 6, 75-76
Figure of Eight	Archipelago of the Recherche	Great-winged Petrel	no estimate		Serventy, D.L., Serventy, V.N & Warham, J. 1971. "Handbook of Australian Seabirds". A.H. and A.W. Reed, Adelaide
Figure of Eight	Archipelago of the Recherche	Great-winged Petrel	no estimate		Lane, S.G. 1982. Corella 6, 75-76
Figure of Eight	Archipelago of the Recherche	Little Penguin	2-10		Lane, S.G. 1982. Corella 6, 75-76
Figure of Eight	Archipelago of the Recherche	Pacific Gull	no estimate		Lane, S.G. 1982. Corella 6, 75-76
Figure of Eight	Archipelago of the Recherche	Short-tailed Shearwater	101-500		Lane, S.G. 1982. Corella 6, 75-76
Figure of Eight	Archipelago of the Recherche	Silver Gull	2-10		Lane, S.G. 1982. Corella 6, 75-76
Fisherman (North)	Lancelin - Dongara		no estimate		Fuller,P.J. (unpublished - Lancelin-Dongara islands survey)
Fisherman (North)	Lancelin - Dongara	Bridled Tern	1,000-10,000		Johnstone, R.E. 1978. Corella 2, 43-45
Fisherman (North)	Lancelin - Dongara	Bridled Tern	101-500		Ford, J.R. Emu 64, 129-144 & 181-203
Fisherman (North)	Lancelin - Dongara	Bridled Tern	no estimate		Dunlop, J.N. & Johnstone, R.E. 1994. Corella 18(4), 125-129
Fisherman (North)	Lancelin - Dongara	Caspian Tern			Johnstone, R.E. 1978. Corella 2, 43-45
Fisherman (North)	Lancelin - Dongara	Caspian Tern			Fuller,P.J. (unpublished - Lancelin-Dongara islands survey)
Fisherman (North)	Lancelin - Dongara	Crested Tern			Johnstone, R.E. 1978. Corella 2, 43-45
Fisherman (North)	Lancelin - Dongara	Crested Tern			Fuller,P.J. (unpublished - Lancelin-Dongara islands survey)
Fisherman (North)	Lancelin - Dongara	Eastern Reef Egret			Johnstone, R.E. 1978. Corella 2, 43-45
Fisherman (North)	Lancelin - Dongara	Little Shearwater	101-500		Fuller, P.J. July 1991
Fisherman (North)	Lancelin - Dongara	Osprey			Fuller,P.J. (unpublished - Lancelin-Dongara islands survey)
Fisherman (North)	Lancelin - Dongara	Osprey			Ford, J.R. Emu 64, 129-144 & 181-203
Fisherman (North)	Lancelin - Dongara	Osprey			Fuller, P.J. July 1991
Fisherman (North)	Lancelin - Dongara	Pied Cormorant		250	Fuller, P.J. July 1991

	ISLAND	GROUP	BIRD NAME	ESTIMATE	NUMBER	REFTXT
Fisherman	(North)	Lancelin - Dongara	Pied Cormorant	no estimate		Johnstone, R.E. 1978. Corella 2, 43-45
Fisherman			Pied Cormorant	no estimate		Fuller, P.J. (unpublished - Lancelin-Dongara islands survey)
Fisherman	(North)	Lancelin - Dongara	Roseate Tern		62	Johnstone, R.E. 1978. Corella 2, 43-45
Fisherman	(North)	Lancelin - Dongara	Roseate Tern		11	Fuller, P.J. (unpublished - Lancelin-Dongara islands survey)
Fisherman		Lancelin - Dongara	Roseate Tern	no estimate		Dunlop, J.N. & Wooller, R.D. 1990. Corella 14, 107-112
Fisherman	(North)	Lancelin - Dongara	Silver Gull	no estimate		Johnstone, R.E. 1978. Corella 2, 43-45
Fisherman	(North)	Lancelin - Dongara	Silver Gull	no estimate		Ford, J.R. Emu 64, 129-144 & 181-203
Fisherman	(North)	Lancelin - Dongara	Wedge-tailed Shearwater	no estimate		Ford, J.R. Emu 64, 129-144 & 181-203
Fisherman	(North)	Lancelin - Dongara	Wedge-tailed Shearwater	11-100		Johnstone, R.E. 1978. Corella 2, 43-45
Fisherman	(North)	Lancelin - Dongara	Wedge-tailed Shearwater	no estimate		Fuller,P.J. (unpublished - Lancelin-Dongara islands survey)
Fisherman	(North)	Lancelin - Dongara	White-faced Storm-Petrel	no estimate		Ford, J.R. Emu 64, 129-144 & 181-203
Fisherman	(North)	Lancelin - Dongara	White-faced Storm-Petrel	101-500		Johnstone, R.E. 1978. Corella 2, 43-45
Fisherman	(North)	Lancelin - Dongara	White-faced Storm-Petrel	no estimate		Fuller,P.J. (unpublished - Lancelin-Dongara islands survey)
Fisherman	(South)	Lancelin - Dongara	Bridled Tern	no estimate		Johnstone, R.E. 1978. Corella 2, 43-45
Fisherman	(South)	Lancelin - Dongara	Bridled Tern	no estimate		Fuller,P.J. (unpublished - Lancelin-Dongara islands survey)
Fisherman	(South)	Lancelin - Dongara	Bridled Tern	101-500		Ford, J.R. Emu 64, 129-144 & 181-203
Fisherman	(South)	Lancelin - Dongara	Caspian Tern	no estimate		Fuller,P.J. (unpublished - Lancelin-Dongara islands survey)
Fisherman	(South)	Lancelin - Dongara	Crested Tern	no estimate		Fuller,P.J. (unpublished - Lancelin-Dongara islands survey)
Fisherman	(South)	Lancelin - Dongara	Crested Tern		40	Johnstone, R.E. 1978. Corella 2, 43-45
Fisherman	(South)	Lancelin - Dongara	Little Shearwater	no estimate		Fuller,P.J. (unpublished - Lancelin-Dongara islands survey)
Fisherman		Lancelin - Dongara	Little Shearwater	no estimate		Johnstone, R.E. 1978. Corella 2, 43-45
Fisherman	(South)	Lancelin - Dongara	Little Shearwater	no estimate		Ford, J.R. Emu 64, 129-144 & 181-203
Fisherman		Lancelin - Dongara	Osprey			Fuller,P.J. (unpublished - Lancelin-Dongara islands survey)
Fisherman		Lancelin - Dongara	Osprey		1	Ford, J.R. Emu 64, 129-144 & 181-203
Fisherman		······································	Pied Cormorant		70	Fuller,P.J. (unpublished - Lancelin-Dongara islands survey)
Fisherman	(South)	Lancelin - Dongara	Pied Cormorant	101-500		Johnstone, R.E. 1978. Corella 2, 43-45
Fisherman	(South)	Lancelin - Dongara	Roseate Tern		24	Johnstone, R.E. 1978. Corella 2, 43-45
Fisherman	(South)	Lancelin - Dongara		no estimate		Dunlop, J.N. & Wooller, R.D. 1990. Corella 14, 107-112
Fisherman			Silver Gull			Ford, J.R. Emu 64, 129-144 & 181-203
Fisherman		Lancelin - Dongara		2-10		Johnstone, R.E. 1978. Corella 2, 43-45
Fisherman			Wedge-tailed Shearwater			Fuller,P.J. (unpublished - Lancelin-Dongara islands survey)
Fisherman			Wedge-tailed Shearwater			Ford, J.R. Emu 64, 129-144 & 181-203
Fisherman			Wedge-tailed Shearwater			Johnstone, R.E. 1978. Corella 2, 43-45
Fisherman			White-faced Storm-Petrel			Ford, J.R. Emu 64, 129-144 & 181-203
Fisherman	· /	Lancelin - Dongara		no estimate		Fuller,P.J. (unpublished - Lancelin-Dongara islands survey)
Fisherman	· /		White-faced Storm-Petrel	11-100		Johnstone, R.E. 1978. Corella 2, 43-45
Flag		Montebello Islands	Caspian Tern			Fuller, P.J., Burbidge, A.A., Stanley, F.J., Kendrick, P. & Grenfell, S. August 1995
Flag		Montebello Islands	Caspian Tern			Fuller, P.J., Burbidge, A.A. & Blyth, J.D. May-June 1994
Flag		Montebello Islands	Crested Tern			Fuller, P.J., Burbidge, A.A., Stanley, F.J., Kendrick, P. & Grenfell, S. August 1995
Flag		Montebello Islands	Sooty Oystercatcher			Montebello Renewal seabird data
Flag			Wedge-tailed Shearwater			Fuller, P.J., Burbidge, A.A., Stanley, F.J., Kendrick, P. & Grenfell, S. August 1995
Flag		Montebello Islands	Wedge-tailed Shearwater			Fuller, P.J., Burbidge, A.A. & Blyth, J.D. May-June 1994
Flag (islets	to South)		Roseate Tern			Fuller, P.J., Burbidge, A.A. & Blyth, J.D. May-June 1994
Flat		Pilbara	Crested Tern	4 000 40 00-		Stanley, F. April 1997
Flat			Wedge-tailed Shearwater			Western Mining Corp. Ltd. Environmental Review, December 1990
Flat	<b>2</b>		Wedge-tailed Shearwater			Kendrick, P. & Stanley, F. August 1995
Flat Rock (0	/	1		no estimate		Halse, S.A. & Pearson, G.B. October 1987
Flat Rock (0				no estimate		Storr, G.M. & Johnstone, R.E. 1988. Birds of the Swan Coastal Plain. Rec.West. Aust. Mus. Suppl. No. 28
Flat Rock (0	/			no estimate		Storr, G.M. & Johnstone, R.E. 1988. Birds of the Swan Coastal Plain. Rec.West. Aust. Mus. Suppl. No. 28
Flat Rock (0	Jarnac)	Perth	Pied Cormorant	no estimate		Abbott, I. 1977. West. Aust. Nat. 13, 196-198

Flat Rock (Carnac)		BIRD_NAME	ESTIMATE	NUMBER	REFTXT
· ····································	Perth	Silver Gull	no estimate		Storr, G.M. & Johnstone, R.E. 1988. Birds of the Swan Coastal Plain. Rec.West. Aust. Mus. Suppl. No. 28
Flat Rock (Carnac)	Perth	Wedge-tailed Shearwater	no estimate		Storr, G.M. & Johnstone, R.E. 1988. Birds of the Swan Coastal Plain. Rec.West. Aust. Mus. Suppl. No. 28
Flat Rock (Carnac)	Perth	Wedge-tailed Shearwater	no estimate		Abbott, I. 1977. West. Aust. Nat. 13, 196-198
Ford	Archipelago of the Recherche	Caspian Tern		1	Haberley, B. February and June 1992
Forrest	Archipelago of the Recherche	Flesh-footed Shearwater	101-500		Smith, L.A. & Johnstone, R.E. Corella 12, 91-92
Forrest	Archipelago of the Recherche	Little Penguin		2	Smith, L.A. & Johnstone, R.E. Corella 12, 91-92
Forrest	Archipelago of the Recherche	White-bellied Sea-Eagle		1	Haberley, B. February and June 1992
Fortescue	Pilbara	Osprey	no estimate		Storr, G.M. 1984. Birds of the Pilbara region. Rec. West. Aust. Mus. Suppl. No. 16
Fortescue	Pilbara	Wedge-tailed Shearwater	no estimate		Serventy, D.L., Serventy, V.N & Warham, J. 1971. "Handbook of Australian Seabirds". A.H. and A.W. Reed, Adelaide
Fortescue	Pilbara	Wedge-tailed Shearwater			Storr, G.M. 1984. Birds of the Pilbara region. Rec. West. Aust. Mus. Suppl. No. 16
Foxglove	Montebello Islands	Caspian Tern			Fuller, P.J., Burbidge, A.A., Stanley, F.J. & Sermon, M. July 1997
Foxglove	Montebello Islands	Osprey			Fuller, P.J., Burbidge, A.A. & Lanford, D.G. June 1997
Foxglove	Montebello Islands	Osprey			Fuller, P.J., Burbidge, A.A., Stanley, F.J. & Sermon, M. July 1997
Foxglove	Montebello Islands	Osprey			Montebello Renewal seabird data
Frazer		Caspian Tern	no estimate		Serventy, D.L., Serventy, V.N & Warham, J. 1971. "Handbook of Australian Seabirds". A.H. and A.W. Reed, Adelaide
Frazer		Caspian Tern	no estimate		Storr, G.M. 1984. Birds of the Pilbara region. Rec. West. Aust. Mus. Suppl. No. 16
Frazer		Crested Tern	no estimate		Serventy, D.L., Serventy, V.N & Warham, J. 1971. "Handbook of Australian Seabirds". A.H. and A.W. Reed, Adelaide
Frazer		Crested Tern			Storr, G.M. 1984. Birds of the Pilbara region. Rec. West. Aust. Mus. Suppl. No. 16
Frazer		Crested Tern	no estimate		Dunlop, J.N. & Wooller, R.D. 1990. Corella 14, 107-112
Frazer		Osprey	no estimate		Storr, G.M. 1984. Birds of the Pilbara region. Rec. West. Aust. Mus. Suppl. No. 16
Frazer		Pied Cormorant	no estimate		Serventy, D.L., Serventy, V.N & Warham, J. 1971. "Handbook of Australian Seabirds". A.H. and A.W. Reed, Adelaide
Frazer		Pied Cormorant	no estimate		Storr, G.M. 1984. Birds of the Pilbara region. Rec. West. Aust. Mus. Suppl. No. 16
Frazer		Roseate Tern	no estimate		Serventy, D.L., Serventy, V.N & Warham, J. 1971. "Handbook of Australian Seabirds". A.H. and A.W. Reed, Adelaide
Frazer			2-10		Storr, G.M. 1984. Birds of the Pilbara region. Rec. West. Aust. Mus. Suppl. No. 16
Frederick	Archipelago of the Recherche	Cape Barren Goose			Lane, S.G. 1982. Corella 6, 61-62
Frederick	Archipelago of the Recherche		501-1.000		Lane, S.G. 1982. Corella 6, 61-62
Frederick	Archipelago of the Recherche				Lane, S.G. 1982. Corella 6, 61-62
Frederick	Archipelago of the Recherche	Silver Gull			Lane, S.G. 1982. Corella 6, 61-62
Frederick	Archipelago of the Recherche	White-faced Storm-Petrel	1 000-10 000		Lane, S.G. 1982. Corella 6, 61-62
Free	Archipelago of the Recherche	Caspian Tern	1,000 10,000		Haberley, S. February and June 1992
Freycinet	Shark Bay	Bridled Tern	no estimate		Morris, K.D. September 1989
Freycinet	Shark Bay	Bridled Tern	no estimate		Morris, K.D. 1983-1991, collated field notes
Freycinet	Shark Bay	Bridled Tern	no estimate		Serventy, D.L., Serventy, V.N & Warham, J. 1971. "Handbook of Australian Seabirds". A.H. and A.W. Reed, Adelaide
Freycinet	Shark Bay	Caspian Tern			Morris, K.D. September 1989
Freycinet	Shark Bay	Eastern Reef Egret			Morris, K.D. September 1989
Freycinet	Shark Bay	Pied Cormorant			Fuller, P.J. and Burbidge, A.A., May 1997
Freycinet	Shark Bay	Pied Cormorant	501-1.000		Morris, K.D. September 1989
Freycinet	Shark Bay	Pied Cormorant	no estimate		Morris, K.D. 1983-1991, collated field notes
Freycinet	Shark Bay	Pied Cormorant	no estimate		Serventy, D.L., Serventy, V.N & Warham, J. 1971. "Handbook of Australian Seabirds". A.H. and A.W. Reed, Adelaide
Freycinet	Shark Bay	Silver Gull			Morris, D. September 1989
Freycinet	Shark Bay	Silver Gull			Fuller, P.J. and Burbidge, A.A., May 1997
Freycinet	Shark Bay	Wedge-tailed Shearwater			Burbidge, A.A. & Fuller, P.J. September 1997
Freycinet	Shark Bay	Wedge-tailed Shearwater	101-500		Serventy, D.L. 1972. Emu 72, 175-177
Freycinet	Shark Bay	Wedge-tailed Shearwater			Morris, D.D. 1983-1991, collated field notes
Freycinet	Shark Bay	Wedge-tailed Shearwater			Serventy, D.L., Serventy, V.N & Warham, J. 1971. "Handbook of Australian Seabirds". A.H. and A.W. Reed, Adelaide
Friday	Shark Bay	Bridled Tern	no estimate		Serventy, D.L., Serventy, V.N.& Warham, J. 1971. "Handbook of Australian Seabirds". A.H. and A.W. Reed, Adelaide
Friday	Shark Bay	Bridled Tern	no estimate		Morris, D.D. 1983-1991, collated field notes
	Shark Bay	Caspian Tern	no estimate		Serventy, D.L., Serventy, V.N & Warham, J. 1971. "Handbook of Australian Seabirds". A.H. and A.W. Reed, Adelaide
Friday			no countato	1	converte, bit, converte, vire a mariani, e. 1971. Handbook of Australian ocabiles . A.H. and A.W. Keeu, Aucialuc
Friday Friday	Shark Bay	Caspian Tern	no estimate		Morris, K.D. 1983-1991, collated field notes

ISLAND	GROUP	BIRD NAME	ESTIMATE	NUMBER	REFIXT
Friday	Shark Bay	Pied Cormorant	101-500	-	Morris, K.D. September 1989
Friday	Shark Bay	Pied Cormorant		88	Burbidge, A.A. & Fuller, P.J. September 1997
Friday	Shark Bay	Pied Cormorant	no estimate		Morris, K.D. 1983-1991, collated field notes
Friday	Shark Bay	Silver Gull	11-100		Burbidge, A.A. & Fuller, P.J. September 1997
Friday	Shark Bay	Silver Gull	11-100		Morris, K.D. September 1989
Friday	Shark Bay	Silver Gull	no estimate		Morris, K.D. 1983-1991, collated field notes
Friday	Shark Bay	Wedge-tailed Shearwater		50	Serventy, D.L. 1972. Emu 72, 175-177
Friday	Shark Bay	Wedge-tailed Shearwater	no estimate		Beeck, N. September 1972
Friday	Shark Bay	Wedge-tailed Shearwater	no estimate		Morris, K.D. 1983-1991, collated field notes
Friday	Shark Bay	Wedge-tailed Shearwater		ca 65	Burbidge, A.A. & Fuller, P.J. September 1997
Gannet	Montebello Islands	Roseate Tern		ca 2000	Fuller, P.J., Burbidge, A.A. & Blyth, J.D. May-June 1994
Gannet (islet to North)	Montebello Islands	Roseate Tern		ca 300	Fuller, P.J., Burbidge, A.A. & Blyth, J.D. May-June 1994
Gardenia	Montebello Islands	Caspian Tern		1	Fuller, P.J., Burbidge, A.A., Stanley, F.J. & Sermon, M. July 1997
Gardenia	Montebello Islands	Osprey		1	Fuller, P.J., Burbidge, A.A., Stanley, F.J. & Sermon, M. July 1997
Gardenia	Montebello Islands	Silver Gull	2-10		Fuller, P.J., Burbidge, A.A. & Blyth, J.D. May-June 1994
Gardenia	Montebello Islands	Wedge-tailed Shearwater	no estimate		Fuller, P.J., Burbidge, A.A., Stanley, F.J. & Sermon, M. July 1997
Gardenia	Montebello Islands	Wedge-tailed Shearwater	501-1,000		Montebello Renewal seabird data
Gardenia	Montebello Islands	Wedge-tailed Shearwater	no estimate		Richardson, J., Watson, G., Burbidge, A.A., & Kregor, G. August 2000.
Gardenia	Montebello Islands	Wedge-tailed Shearwater		ca 300	Fuller, P.J., Burbidge, A.A. & Blyth, J.D. May-June 1994
George	Archipelago of the Recherche	Flesh-footed Shearwater	no estimate		Serventy, D.L., Serventy, V.N & Warham, J. 1971. "Handbook of Australian Seabirds". A.H. and A.W. Reed, Adelaide
Glasse		Crested Tern	no estimate		Serventy, D.L., Serventy, V.N & Warham, J. 1971. "Handbook of Australian Seabirds". A.H. and A.W. Reed, Adelaide
Glasse		Crested Tern	101-500		RAOU-NRS Garstone, R. 21 December 1972
Glennie	Archipelago of the Recherche	Cape Barren Goose		1	Haberley, B. June 1990
Gnandaroo	Exmouth Gulf	Australian Pelican	no estimate		Serventy, D.L., Serventy, V.N & Warham, J. 1971. "Handbook of Australian Seabirds". A.H. and A.W. Reed, Adelaide
Gnandaroo	Exmouth Gulf	Australian Pelican		100	Start, A.N. and Fuller, P.J. 1989, 1990 and 1993
Goodwyn	Dampier Archipelago	Bridled Tern		25	Morris, K.D. October-November 1982
Goodwyn	Dampier Archipelago	Bridled Tern		70	Dunlop, J.N. Oliver, G. & van Leeuwen, S. 1994. Corella 18(4), 118-119
Goodwyn	Dampier Archipelago	Roseate Tern		1	Dunlop, J.N. Oliver, G. & van Leeuwen, S. 1994. Corella 18(4), 118-119
Goodwyn	Dampier Archipelago	Silver Gull	no estimate		Morris, K.D. February 1983
Goodwyn	Dampier Archipelago	Wedge-tailed Shearwater	no estimate		Morris, K.D. 1983-1991, collated field notes
Goodwyn	Dampier Archipelago	Wedge-tailed Shearwater	101-500		Dunlop, J.N. Oliver, G. & van Leeuwen, S. 1994. Corella 18(4), 118-119
Goodwyn	Dampier Archipelago	Wedge-tailed Shearwater	no estimate		Morris, K.D. February 1983
Goodwyn	Dampier Archipelago	Wedge-tailed Shearwater	no estimate		Storr, G.M. 1984. Birds of the Pilbara region. Rec. West. Aust. Mus. Suppl. No. 16
Goodwyn (islet to South West)	Dampier Archipelago	Wedge-tailed Shearwater		20	Morris, K.D. February 1983
Goose	Archipelago of the Recherche	Caspian Tern	no estimate		Serventy, D.L., Serventy, V.N & Warham, J. 1971. "Handbook of Australian Seabirds". A.H. and A.W. Reed, Adelaide
Goose	Archipelago of the Recherche	Great-winged Petrel	no estimate		Serventy, D.L., Serventy, V.N & Warham, J. 1971. "Handbook of Australian Seabirds". A.H. and A.W. Reed, Adelaide
Goose	Archipelago of the Recherche	Little Penguin	no estimate		Serventy, D.L., Serventy, V.N & Warham, J. 1971. "Handbook of Australian Seabirds". A.H. and A.W. Reed, Adelaide
Goose	Archipelago of the Recherche		no estimate		Serventy, D.L., Serventy, V.N & Warham, J. 1971. "Handbook of Australian Seabirds". A.H. and A.W. Reed, Adelaide
Goose	Archipelago of the Recherche		no estimate		Serventy, D.L., Serventy, V.N & Warham, J. 1971. "Handbook of Australian Seabirds". A.H. and A.W. Reed, Adelaide
Gossypium	Montebello Islands	Bridled Tern	no estimate		Montebello Renewal seabird data
Gossypium	Montebello Islands	Osprey		1	Fuller, P.J., Burbidge, A.A. & Lanford, D.G. June 1997
Gossypium	Montebello Islands	Osprey		1	Montebello Renewal seabird data
Gossypium	Montebello Islands	Osprey		1	Fuller, P.J., Burbidge, A.A., Stanley, F.J. & Sermon, M. July 1997
Gossypium	Montebello Islands	Wedge-tailed Shearwater		100-150	Montebello Renewal seabird data
Gossypium	Montebello Islands	Wedge-tailed Shearwater	101-500		Fuller, P.J., Burbidge, A.A., Stanley, F.J. & Sermon, M. July 1997
Gossypium	Montebello Islands	Wedge-tailed Shearwater		150-200	Fuller, P.J., Burbidge, A.A. & Lanford, D.G. June 1997
Great Sandy	Passage	Beach Stone-curlew	no estimate		Storr, G.M. 1984. Birds of the Pilbara region. Rec. West. Aust. Mus. Suppl. No. 16
Great Sandy	Passage	Caspian Tern		1	Pendoley.K.L & Fitzpatrick.J. July 2000
Great Sandy	Passage	Caspian Tern	no estimate		Storr, G.M. 1984. Birds of the Pilbara region. Rec. West. Aust. Mus. Suppl. No. 16
Great Sandy	Passage	Crested Tern		86	Pendoley.K.L & Fitzpatrick.J. July 2000

ISLAND	GROUP	BIRD_NAME	ESTIMATE	NUMBER	REFTXT
Great Sandy	Passage	Osprey		2	Pendoley.K.L & Fitzpatrick.J. July 2000
Great Sandy	Passage	Osprey		1	Stanley, F. & Shields, A. October 1995
Great Sandy	Passage	Osprey	no estimate		Tingay, A. & Tingay, S.R. n.d. South Pepper - North Herald Oil Field Project
Great Sandy	Passage	Sooty Oystercatcher	1	1	Stanley, F. & Shields, A. October 1995
Great Sandy	Passage	Wedge-tailed Shearwater		324	Western Mining Corp. Ltd. Environmental Review, December 1990
Great Sandy	Passage	Wedge-tailed Shearwater	no estimate		Storr, G.M. 1984. Birds of the Pilbara region. Rec. West. Aust. Mus. Suppl. No. 16
Great Sandy	Passage	White-bellied Sea-Eagle		1	Pendoley.K.L & Fitzpatrick.J. July 2000
Great Sandy	Passage	White-bellied Sea-Eagle	no estimate		Storr, G.M. 1984. Birds of the Pilbara region. Rec. West. Aust. Mus. Suppl. No. 16
Great Sandy	Passage	White-bellied Sea-Eagle		1	Stanley, F. & Shields, A. October 1995
Great Sandy (=Beagle)	Pilbara	Osprey		1	Abbott, I. 1982. Corella 6, 119-122
Great Sandy (=Beagle)	Pilbara	Osprey	no estimate		Abbott, I. 1979. Corella 3, 93-102
Great Sandy (=Beagle)	Pilbara	White-bellied Sea-Eagle		1	Abbott, I. 1982. Corella 6, 119-122
Great Sandy (=Beagle)	Pilbara	White-bellied Sea-Eagle	no estimate		Abbott, I. 1979. Corella 3, 93-102
Green (Oyster Harbour)	Albany	Australian Pelican	11-100		"The West Australian" 24 January 1987
Green (Oyster Harbour)	Albany	Caspian Tern		2	Abbott, I. 1978. Corella 2, 38-39
Green (Oyster Harbour)	Albany	Caspian Tern	no estimate		Serventy, D.L., Serventy, V.N & Warham, J. 1971. "Handbook of Australian Seabirds". A.H. and A.W. Reed, Adelaide
Green (Oyster Harbour)	Albany	Pied Oystercatcher		1	Abbott, I. 1978. Corella 2, 38-39
Green (Oyster Harbour)	Albany	Silver Gull		300	Lane, S.G. 1984. Corella 8, 64-66
Green (Oyster Harbour)	Albany	Silver Gull	no estimate		Serventy, D.L., Serventy, V.N & Warham, J. 1971. "Handbook of Australian Seabirds". A.H. and A.W. Reed, Adelaide
Green (Oyster Harbour)	Albany	Silver Gull	1,000-10,000		Abbott, I. 1978. Corella 2, 38-39
Green Islets (North)	Lancelin - Dongara	Bridled Tern	101-500		Ford, J.R. Emu 64, 129-144 & 181-203
Green Islets (North)	Lancelin - Dongara	Bridled Tern	no estimate		Fuller,P.J. (unpublished - Lancelin-Dongara islands survey)
Green Islets (North)	Lancelin - Dongara	Caspian Tern			Ford, J.R. Emu 64, 129-144 & 181-203
Green Islets (North)	Lancelin - Dongara	Caspian Tern			Fuller,P.J. (unpublished - Lancelin-Dongara islands survey)
Green Islets (North)	Lancelin - Dongara	Little Shearwater	no estimate		Ford, J.R. Emu 64, 129-144 & 181-203
Green Islets (North)	Lancelin - Dongara	Little Shearwater	no estimate		Fuller,P.J. (unpublished - Lancelin-Dongara islands survey)
Green Islets (North)	Lancelin - Dongara	Osprey	no estimate		Fuller, P.J. (unpublished - Lancelin-Dongara islands survey)
Green Islets (North)	Lancelin - Dongara	Roseate Tern	no estimate		Dunlop, J.N. & Wooller, R.D. 1990. Corella 14, 107-112
Green Islets (North)	Lancelin - Dongara	Roseate Tern	no estimate		Fuller,P.J. (unpublished - Lancelin-Dongara islands survey)
Green Islets (North)	Lancelin - Dongara	Wedge-tailed Shearwater			Fuller, P.J. (unpublished - Lancelin-Dongara islands survey)
Green Islets (North)	Lancelin - Dongara	Wedge-tailed Shearwater			Ford, J.R. Emu 64, 129-144 & 181-203
Green Islets (North)	Lancelin - Dongara		no estimate		Fuller,P.J. (unpublished - Lancelin-Dongara islands survey)
Green Islets (South)	Lancelin - Dongara	Bridled Tern	101-500		Ford, J.R. Emu 64, 129-144 & 181-203
Green Islets (South)	Lancelin - Dongara	Bridled Tern	no estimate		Fuller,P.J. (unpublished - Lancelin-Dongara islands survey)
Green Islets (South)	Lancelin - Dongara	Crested Tern	no estimate		Fuller,P.J. (unpublished - Lancelin-Dongara islands survey)
Green Islets (South)	Lancelin - Dongara	Little Shearwater	11-100		Fuller,P.J. (unpublished - Lancelin-Dongara islands survey)
Green Islets (South)	Lancelin - Dongara	Little Shearwater			Ford, J.R. Emu 64, 129-144 & 181-203
Green Islets (South)	Lancelin - Dongara	Osprey			Ford, J.R. Emu 64, 129-144 & 181-203
Green Islets (South)	Lancelin - Dongara	Pied Oystercatcher		1	Fuller,P.J. (unpublished - Lancelin-Dongara islands survey)
Green Islets (South)	Lancelin - Dongara	Pied Oystercatcher			Ford, J.R. Emu 64, 129-144 & 181-203
Green Islets (South)	Lancelin - Dongara	Roseate Tern	101-500		Fuller,P.J. (unpublished - Lancelin-Dongara islands survey)
Green Islets (South)	Lancelin - Dongara	Roseate Tern	no estimate		Dunlop, J.N. & Wooller, R.D. 1990. Corella 14, 107-112
Green Islets (South)	Lancelin - Dongara	Roseate Tern			Ford, J.R. Emu 64, 129-144 & 181-203
Green Islets (South)	Lancelin - Dongara	Wedge-tailed Shearwater	no estimate		Fuller, P.J. (unpublished - Lancelin-Dongara islands survey)
Green Islets (South)	Lancelin - Dongara	Wedge-tailed Shearwater			Ford. J.R. Emu 64, 129-144 & 181-203
Green Islets (South)	Lancelin - Dongara	White-faced Storm-Petrel			Fuller, P.J. (unpublished - Lancelin-Dongara islands survey)
Grevillea	Montebello Islands	Caspian Tern			Fuller, P.J., Burbidge, A.A. & Lanford, D.G. June 1997
Gulch	Archipelago of the Recherche		no estimate		Serventy, D.L., Serventy, V.N & Warham, J. 1971. "Handbook of Australian Seabirds". A.H. and A.W. Reed, Adelaide
Gull Rock (King George Sound)	Albany	Caspian Tern			Kolichis, N.& Abbott, J. 1978. Corella 2, 28-29
Gull Rock (King George Sound)	Albany	Caspian Tern	no estimate		Lane, S.G. 1984. Corella 8, 64-66
can rest (rung coorge bound)		easp.an rom	oouniato		

ISLAND	GROUP	BIRD_NAME	ESTIMATE	NUMBER	REFTXT
Gull Rock (King George Sound)	Albany	Crested Tern	501-1,000		Kolichis, N & Abbott, I. 1978. Corella 2, 28-29
Gull Rock (King George Sound)	Albany	Great-winged Petrel	11-100		Kolichis, N & Abbott, I. 1978. Corella 2, 28-29
Gull Rock (King George Sound)	Albany	Great-winged Petrel	no estimate		Lane, S.G. 1982. Corella 6, 55-56
Gull Rock (King George Sound)	Albany	Great-winged Petrel	no estimate		Serventy, D.L., Serventy, V.N & Warham, J. 1971. "Handbook of Australian Seabirds". A.H. and A.W. Reed, Adelaide
Gull Rock (King George Sound)	Albany	Pied Oystercatcher			Kolichis, N & Abbott, I. 1978. Corella 2, 28-29
Gull Rock (King George Sound)	Albany	Pied Oystercatcher		1	Lane, S.G. 1984. Corella 8, 64-66
Gull Rock (King George Sound)	Albany	Silver Gull	11-100		Kolichis, N & Abbott, I. 1978. Corella 2, 28-29
Gull Rock (King George Sound)	Albany	Silver Gull	no estimate		Lane, S.G. 1984. Corella 8, 64-66
Gull Rock (King George Sound)	Albany	Sooty Oystercatcher		2	Kolichis, N & Abbott, I. 1978. Corella 2, 28-29
Gull Rock (Nornalup Inlet)		Crested Tern	no estimate		Serventy, D.L., Serventy, V.N & Warham, J. 1971. "Handbook of Australian Seabirds". A.H. and A.W. Reed, Adelaide
Gull Rock (Shoalwater Bay)	Perth	Silver Gull	no estimate		Storr, G.M. & Johnstone, R.E. 1988. Birds of the Swan Coastal Plain. Rec. West. Aust. Mus. Suppl. No. 28
Gunton	Archipelago of the Recherche	Flesh-footed Shearwater	no estimate		Serventy, D.L., Serventy, V.N & Warham, J. 1971. "Handbook of Australian Seabirds". A.H. and A.W. Reed, Adelaide
Hamelin	Dampier Archipelago	Bridled Tern	no estimate		Abbott, I, 1978, Corella 2, 38-39
Hamelin	Dampier Archipelago	Crested Tern	no estimate		Serventy, D.L., Serventy, V.N & Warham, J. 1971. "Handbook of Australian Seabirds". A.H. and A.W. Reed, Adelaide
Hamelin	Dampier Archipelago	Little Shearwater	2-10		Abbott, I. 1978. Corella 2, 38-39
Hamelin	Dampier Archipelago	Silver Gull	11-100		Abbott, I. 1978. Corella 2, 38-39
Hauy	Dampier Archipelago	Osprey			Morris, K.D. 1983
Hauy	Dampier Archipelago	Wedge-tailed Shearwater	101-500		Morris, K.D. February 1983
Haycock	Dampier Archipelago	Bridled Tern			Dunlop, J.N., Oliver, G. and van Leeuwen, S. 1994. Corella 18(4), 115-116
Haycock	Dampier Archipelago	Bridled Tern	no estimate		Morris, K.D. February 1988
Hermite	Montebello Islands	Osprey			Fuller, P.J., Burbidge, A.A., Stanley, F.J. & Sermon, M. July 1997
Hermite	Montebello Islands	Osprey	1		Burbidge, A.A. and Stanley, F. June 2001.
Hermite	Montebello Islands	Osprey	no estimate		Storr, G.M. 1984. Birds of the Pilbara region. Rec. West. Aust. Mus. Suppl. No. 16
Hermite	Montebello Islands	Osprey			Burbidge, A.A. July 1999
Hermite	Montebello Islands	Osprey			Richardson, J., Watson, G., Burbidge, A.A., & Kregor, G. August 2000.
Hermite	Montebello Islands	Osprey			Kimber, P. 1985. CALM file 030072F4130
Hermite	Montebello Islands	White-bellied Sea-Eagle	no estimate		Storr, G.M. 1984. Birds of the Pilbara region. Rec. West. Aust. Mus. Suppl. No. 16
Hermite (islet to South)	Montebello Islands	Caspian Tern			Fuller, P.J., Burbidge, A.A. & Blyth, J.D. May-June 1994
Hibbertia	Montebello Islands	Caspian Tern			Fuller, P.J., Burbidge, A.A., Stanley, F.J. & Sermon, M. July 1997
Hibbertia	Montebello Islands	Fairy Tern			Fuller, P.J., Burbidge, A.A., Stanley, F.J. & Sermon, M. July 1997
Hollyhock	Montebello Islands	Osprey			Fuller, P.J., Burbidge, A.A., Stanley, F.J., Kendrick, P. & Grenfell, S. August 1995
Hollyhock	Montebello Islands	Pied Oystercatcher			Fuller, P.J., Burbidge, A.A., Stanley, F.J., Kendrick, P. & Grenfell, S. August 1995
Hood		Cape Barren Goose	no estimate		Tingay, A. & Tingay, S.R. 1982. Corella 6, 59-60
Hood		Cape Barren Goose			Lane, S.G. 1984. Corella 8, 64-66
Hood	Archipelago of the Recherche				Lane, S.G. 1984. Corella 8, 64-66
Hood	Archipelago of the Recherche	0	no estimate		Tingay, A. & Tingay, S.R. 1982. Corella 6, 59-60
Hood	Archipelago of the Recherche				Lane, S.G. 1984. Corella 8, 64-66
Hood	Archipelago of the Recherche		no estimate		Tingay, A. & Tingay, S.R. 1982. Corella 6, 59-60
Hood	Archipelago of the Recherche				Lane, S.G. 1984. Corella 8, 64-66
Hood	Archipelago of the Recherche		no estimate		Tingay, A. & Tingay, S.R. 1982. Corella 6, 59-60
Inshore	Archipelago of the Recherche		2-10		Smith, LA. & Johnstone, R.E. Corella 12, 87-88
Inshore	Archipelago of the Recherche		11-100		Smith, LA: & Johnstone, R.E. Corella 12, 87-88
Inshore	Archipelago of the Recherche		101-500		Johnstone, R.E & Smith, L.A. 1987. West, Aust, Nat. 16, 188-189
Inshore	Archipelago of the Recherche	Short-tailed Shearwater	101-500		Smith, LA. & Johnstone, R.E. Corella 12, 87-88
lvy	Montebello Islands	Bridled Tern	no estimate		Fuller, P.J. and Burbidge, A.A. May-June 1999
lvy	Montebello Islands	Caspian Tern			Fuller, P.J., Burbidge, A.A. & Lanford, D.G. June 1997
lvy	Montebello Islands	Caspian Tern			Fuller, P.J., Burbidge, A.A., Stanley, F.J. & Sermon, M. July 1997
lvy	Montebello Islands	Caspian Tern			Montebello Renewal seabird data
lvy	Montebello Islands	Caspian Tern			Foller, P.J. and Burbidge, A.A. May-June 1999
lvy	Montebello Islands	Caspian Tern			Montebello Renewal seabird data
14 9	montobello Islanus				

Ivy Montebello Islands Osprey			REFTXT
		1	Fuller, P.J., Burbidge, A.A., Stanley, F.J. & Sermon, M. July 1997
Ivy Montebello Islands Osprey		1	Montebello Renewal seabird data
Ivy (islet to ESE) Montebello Islands Roseate Tern		54	Fuller, P.J., Burbidge, A.A. & Blyth, J.D. May-June 1994
Kangaroo Shark Bay Caspian Tern		1	Morris, K.D. September 1989
Kangaroo Shark Bay Osprey		1	Morris, K.D. September 1989
Kangaroo Shark Bay Osprey		1	Fuller, P.J. and Burbidge, A.A., May 1997
Kangaroo Shark Bay Pacific Gull		9	Burbidge, A.A. & Fuller, P.J. September 1997
Kangaroo Shark Bay Pacific Gull		4	Morris, K.D. September 1989
Kangaroo Shark Bay Pacific Gull		1	Fuller, P.J. and Burbidge, A.A., May 1997
Kangaroo Shark Bay Silver Gull 11-1	-100		Morris, K.D. September 1989
Kangaroo Shark Bay Silver Gull			Fuller, P.J. and Burbidge, A.A., May 1997
Kangaroo (islet to South) Shark Bay Caspian Tern		1	Burbidge, A.A. & Fuller, P.J. September 1997
Kangaroo (islet to South) Shark Bay Osprey		1	Burbidge, A.A. & Fuller, P.J. September 1997
Kangaroo (islet to South) Shark Bay Pied Cormorant		23	Burbidge, A.A. & Fuller, P.J. September 1997
Kangaroo (islet to South) Shark Bay Pied Cormorant		63	Fuller, P.J. and Burbidge, A.A., May 1997
Kangaroo (islet to South) Shark Bay Silver Gull 2-10	10		Burbidge, A.A. & Fuller, P.J. September 1997
Karangi Montebello Islands Osprey		1	Fuller, P.J. and Burbidge, A.A. May-June 1999
Katers Bonaparte Osprey		1	Smith, L.A. et al. 1978. Wildl. Res. Bull. W.A. No. 7
Keast Dampier Archipelago Australian Pelican		8	Oliver, G. February 1988.
Keast Dampier Archipelago Australian Pelican		2	Morris, K.D. 1983-1991, collated field notes
Keast Dampier Archipelago Caspian Tern		3	Oliver, G. July 1991
Keast Dampier Archipelago Caspian Tern		30	Morris, K.D. 1983
Keast Dampier Archipelago Caspian Tern 11-1	-100		Morris, K.D. October 1987
Keast Dampier Archipelago Osprey		1	Morris, K.D. 1983
Keast Dampier Archipelago Silver Gull 101	1-500		Morris, K.D. February 1983, March 1983, May 1983, August 1983
Keast Dampier Archipelago White-bellied Sea-Eagle		1	Morris, K.D. 1983
Kendrew Dampier Archipelago Bridled Tern		16	Oliver, G. January 1991
Kendrew Dampier Archipelago Bridled Tern no e	estimate		Storr, G.M. 1984. Birds of the Pilbara region. Rec. West. Aust. Mus. Suppl. No. 16
Kendrew Dampier Archipelago Silver Gull			Morris, K.D. February 1983
Kendrew Dampier Archipelago Wedge-tailed Shearwater no e	estimate		Morris, K.D. 1983
Kendrew Dampier Archipelago Wedge-tailed Shearwater		30	Morris, K.D. February 1983
Kendrew Dampier Archipelago Wedge-tailed Shearwater no e	estimate		Storr, G.M. 1984. Birds of the Pilbara region. Rec. West. Aust. Mus. Suppl. No. 16
Kendrew Dampier Archipelago White-bellied Sea-Eagle		2	Morris, K.D. 1983
Kermadec Archipelago of the Recherche Cape Barren Goose		1	Haberley, B. June 1990
Kermadec Archipelago of the Recherche Little Penguin no e	estimate		Serventy, D.L., Serventy, V.N & Warham, J. 1971. "Handbook of Australian Seabirds". A.H. and A.W. Reed, Adelaide
Kermadec Archipelago of the Recherche Little Shearwater no e	estimate		Serventy, D.L., Serventy, V.N & Warham, J. 1971. "Handbook of Australian Seabirds". A.H. and A.W. Reed, Adelaide
Kingcup Montebello Islands Wedge-tailed Shearwater		50-100	Montebello Renewal seabird data
Koks Shark Bay Crested Tern no e	estimate		Serventy, D.L., Serventy, V.N & Warham, J. 1971. "Handbook of Australian Seabirds". A.H. and A.W. Reed, Adelaide
Koks Shark Bay Crested Tern no e	estimate		Morris, K.D. 1983-1991, collated field notes
Koks Shark Bay Fairy Tern no e	estimate		Morris, K.D. 1983-1991, collated field notes
Koks Shark Bay Fairy Tern no e	estimate		Serventy, D.L., Serventy, V.N & Warham, J. 1971. "Handbook of Australian Seabirds". A.H. and A.W. Reed, Adelaide
Koks Shark Bay Roseate Tern no e	estimate		Morris, K.D. 1983-1991, collated field notes
· ·	estimate		Serventy, D.L., Serventy, V.N & Warham, J. 1971. "Handbook of Australian Seabirds". A.H. and A.W. Reed, Adelaide
Lacepede (East) Lacepede Islands White-bellied Sea-Eagle		1	Abbott, I. 1982. Corella 6, 119-122
Lacepede (East) Lacepede Islands White-bellied Sea-Eagle		1	Hassell, C. September and October 1998
Lacepede (East) Lacepede Islands White-bellied Sea-Eagle			Hassell, C. September and October 1998
Lacepede (East) Lacepede Islands White-bellied Sea-Eagle		1	Fuller, P.J. & Lane, J.A.K. July 1982, FNB 48a
Lacepede (Middle) Lacepede Islands Australian Pelican no e	estimate		Fuller, P.J. & Lane, J.A.K. July 1982, FNB 48a
Lacepede (Middle) Lacepede Islands Australian Pelican			Coate, K. May 1993
Lacepede (Middle) Lacepede Islands Australian Pelican		ca 15	Coate, K. May 1995 - Dec 1997

	ISLAND	GROUP	BIRD NAME	ESTIMATE	NUMBER	REFTXT
Lacepede (I	Middle)	Lacepede Islands	Australian Pelican	İ	ca 15	Coate, K. May 1995 - Dec 1997
Lacepede (I	Middle)	Lacepede Islands	Australian Pelican	no estimate		Coate, K. May/June 1990.
Lacepede (I	Middle)	Lacepede Islands	Australian Pelican	no estimate		Youngson, W.K. 15 July 1973, CALM Lacepede Island file 016322F3102
Lacepede (I	Middle)	Lacepede Islands	Australian Pelican	no estimate		Serventy, D.L., Serventy, V.N & Warham, J. 1971. "Handbook of Australian Seabirds". A.H. and A.W. Reed, Adelaide
Lacepede (I	Middle)	Lacepede Islands	Australian Pelican	no estimate		Coate, K. 1987.
Lacepede (I	Middle)	Lacepede Islands	Bridled Tern	no estimate		Hassell,C. September and October 1998
Lacepede (I	Middle)	Lacepede Islands	Brown Booby	no estimate		Coate, K. May/June 1990.
Lacepede (I	Middle)	Lacepede Islands	Brown Booby	no estimate		Trembath, P.W. pers. comm. from visit April 1989
Lacepede (I	Middle)	Lacepede Islands	Brown Booby	no estimate		Fuller, P.J. November 1988, FNB 86
Lacepede (I	Middle)	Lacepede Islands	Brown Booby	no estimate		Prince, R.I.T. November 1986, pers. comm.
Lacepede (I	Middle)	Lacepede Islands	Brown Booby		1	Fuller, P.J. & Prince, R.I.T November/December 1987, FNB 61
Lacepede (I	Middle)	Lacepede Islands	Brown Booby	no estimate		Coate, K. May 1995 - Dec 1997
Lacepede (I	Middle)	Lacepede Islands	Brown Booby	no estimate		Williams, A.E. July 1987
Lacepede (I	Middle)	Lacepede Islands	Brown Booby	no estimate		Serventy, D.L., Serventy, V.N & Warham, J. 1971. "Handbook of Australian Seabirds". A.H. and A.W. Reed, Adelaide
Lacepede (I	Middle)	Lacepede Islands	Brown Booby	1,000-10,000		Hassell,C. September and October 1998
Lacepede (I	Middle)	Lacepede Islands	Brown Booby	no estimate		Youngson, W.K. 15 July 1973, CALM Lacepede Island file 016322F3102
Lacepede (I	Middle)	Lacepede Islands	Brown Booby		10297	Burbidge, A.A., Fuller, P.J., Lane, J.A.K. & Moore, S.A. 1987. Emu 87, 128-9
Lacepede (I	Middle)	Lacepede Islands	Brown Booby	no estimate		Coate, K. 1987.
Lacepede (I	Middle)	Lacepede Islands	Brown Booby	1,000-10,000		Coate, K. May 1993
Lacepede (I	Middle)	Lacepede Islands	Caspian Tern		25	Coate, K. May 1995 - Dec 1997
Lacepede (I	Middle)	Lacepede Islands	Caspian Tern		ca 20	Coate, K. May 1995 - Dec 1997
Lacepede (I	Middle)	Lacepede Islands	Common Noddy	101-500		Hassell,C. September and October 1998
Lacepede (I	Middle)	Lacepede Islands	Common Noddy		ca 120	Hassell,C. September and October 1998
Lacepede (I	Middle)	Lacepede Islands	Common Noddy	11-100		Prince, R.I.T. December 1989
Lacepede (I	Middle)	Lacepede Islands	Common Noddy		36	Fuller, P.J. November 1988, FNB 86
Lacepede (I	Middle)	Lacepede Islands	Common Noddy		4	Fuller, P.J. & Prince, R.I.T November/December 1987, FNB 61
Lacepede (I	Middle)	Lacepede Islands	Common Noddy	no estimate		Prince, R.I.T. November 1986, pers. comm.
Lacepede (I	Middle)	Lacepede Islands	Eastern Reef Egret		7	Hassell,C. September and October 1998
Lacepede (I	Middle)	Lacepede Islands	Eastern Reef Egret	no estimate		Prince, R.I.T. November 1986, pers. comm.
Lacepede (I	Middle)	Lacepede Islands	Eastern Reef Egret		1	Fuller, P.J. & Prince, R.I.T November/December 1987, FNB 61
Lacepede (I	Middle)	Lacepede Islands	Eastern Reef Egret		2	Fuller, P.J. November 1988, FNB 86
Lacepede (I	Middle)	Lacepede Islands	Eastern Reef Egret		1	Prince, R.I.T. December 1989
Lacepede (I	Middle)	Lacepede Islands	Eastern Reef Egret		3	Hassell,C. September and October 1998
Lacepede (I	Middle)	Lacepede Islands	Fairy Tern	no estimate		Serventy, D.L., Serventy, V.N & Warham, J. 1971. "Handbook of Australian Seabirds". A.H. and A.W. Reed, Adelaide
Lacepede (I	/	Lacepede Islands	Least Frigatebird			Coate, K. May 1995 - Dec 1997
Lacepede (I	Middle)	Lacepede Islands	Pied Cormorant	no estimate		Coate, K. May/June 1990.
Lacepede (I			Pied Cormorant		180	Coate, K. 1987.
Lacepede (I	/	Lacepede Islands	Pied Cormorant			Coate, K. May 1995 - Dec 1997
Lacepede (I		Lacepede Islands	Pied Cormorant		ca 50	Coate, K. May 1995 - Dec 1997
Lacepede (I	Middle)	Lacepede Islands	Pied Cormorant	no estimate		Serventy, D.L., Serventy, V.N & Warham, J. 1971. "Handbook of Australian Seabirds". A.H. and A.W. Reed, Adelaide
Lacepede (I		Lacepede Islands	Pied Cormorant		97	Fuller, P.J. & Lane, J.A.K. July 1982, FNB 48a
Lacepede (I	Middle)	Lacepede Islands	Pied Cormorant	no estimate		Williams, A.E. July 1987
Lacepede (I		Lacepede Islands	Pied Cormorant		128	Fuller, P.J. November 1988, FNB 86
Lacepede (I		Lacepede Islands	Roseate Tern		ca 20	Coate, K. May 1995 - Dec 1997
Lacepede (I	,	Lacepede Islands	Silver Gull	no estimate		Fuller, P.J. & Lane, J.A.K. July 1982, FNB 48a
Lacepede (I		Lacepede Islands	Silver Gull	no estimate		Coate, K. May 1995 - Dec 1997
Lacepede (I	Middle)	Lacepede Islands	Silver Gull		1	Prince, R.I.T. December 1989
Lacepede (		Lacepede Islands	Brown Booby		ca 300	Coate, K. May 1995 - Dec 1997
Lacepede (	.,	Lacepede Islands	Brown Booby		40	Williams, A.E. July 1987
Lacepede (	Sandy)	Lacepede Islands	Brown Booby	101-500		Hassell,C. September and October 1998

	ISLAND	GROUP	BIRD NAME	ESTIMATE	NUMBER	REFTXT
Lacepede (	Sandy)	Lacepede Islands	Eastern Reef Egret	no estimate		Prince, R.I.T. November 1986, pers. comm.
Lacepede (	Sandy)	Lacepede Islands	Eastern Reef Egret		1	Fuller, P.J. & Prince, R.I.T November/December 1987, FNB 61
Lacepede (	Sandy)	Lacepede Islands	Eastern Reef Egret		1	Fuller, P.J. November 1988, FNB 86
Lacepede (	West)	Lacepede Islands	Bridled Tern	no estimate		Hassell,C. September and October 1998
Lacepede (	West)	Lacepede Islands	Bridled Tern	2-10		Fuller, P.J. November 1988, FNB 86
Lacepede (	West)	Lacepede Islands	Bridled Tern		6	Fuller, P.J. & Prince, R.I.T November/December 1987, FNB 61
Lacepede (	West)	Lacepede Islands	Bridled Tern	no estimate		Prince, R.I.T. December 1989
Lacepede (	West)	Lacepede Islands	Brown Booby	no estimate		Fuller, P.J. November 1988, FNB 86
Lacepede (	West)	Lacepede Islands	Brown Booby	no estimate		Coate, K. May/June 1990.
Lacepede (	West)	Lacepede Islands	Brown Booby	no estimate		Coate, K. 1986.
Lacepede (	West)	Lacepede Islands	Brown Booby	no estimate		Coate, K. 1988.
Lacepede (	West)	Lacepede Islands	Brown Booby	no estimate		Trembath, P.W. pers. comm. from visit April 1989
Lacepede (	West)	Lacepede Islands	Brown Booby	no estimate		Fuller, P.J. & Prince, R.I.T November/December 1987, FNB 61
Lacepede (	West)	Lacepede Islands	Brown Booby	no estimate		Williams, A.E. July 1987
Lacepede (	West)	Lacepede Islands	Brown Booby	no estimate		Youngson, W.K. 15 July 1973, CALM Lacepede Island file 016322F3102
Lacepede (	West)	Lacepede Islands	Brown Booby		7369	Burbidge, A.A., Fuller, P.J., Lane, J.A.K. & Moore, S.A. 1987. Emu 87, 128-9
Lacepede (	West)	Lacepede Islands	Brown Booby	no estimate		Prince, R.I.T. November 1986, pers. comm.
Lacepede (	West)	Lacepede Islands	Brown Booby	no estimate		Serventy, D.L., Serventy, V.N & Warham, J. 1971. "Handbook of Australian Seabirds". A.H. and A.W. Reed, Adelaide
Lacepede (	West)	Lacepede Islands	Brown Booby	1,000-10,000		Hassell,C. September and October 1998
Lacepede (	West)	Lacepede Islands	Brown Booby	1,000-10,000		Coate, K. May 1993
Lacepede (	West)	Lacepede Islands	Brown Booby	no estimate		Coate, K. 1987.
Lacepede (	West)	Lacepede Islands	Caspian Tern	no estimate		Coate, K. May/June 1990.
Lacepede (	West)	Lacepede Islands	Caspian Tern		25	Coate, K. May 1995 - Dec 1997
Lacepede (	West)	Lacepede Islands	Caspian Tern	no estimate		Fuller, P.J. & Lane, J.A.K. July 1982, FNB 48a
Lacepede (	West)	Lacepede Islands	Caspian Tern	no estimate		Williams, A.E. July 1987
Lacepede (	West)	Lacepede Islands	Caspian Tern		40	Coate, K. May 1993
Lacepede (	West)	Lacepede Islands	Common Noddy		3	Fuller, P.J. November 1988, FNB 86
Lacepede (	West)	Lacepede Islands	Common Noddy		20	Fuller, P.J. & Prince, R.I.T November/December 1987, FNB 61
Lacepede (	West)	Lacepede Islands	Common Noddy	no estimate		Prince, R.I.T. November 1986, pers. comm.
Lacepede (	West)	Lacepede Islands	Common Noddy	no estimate		Hassell,C. September and October 1998
Lacepede (	West)	Lacepede Islands	Common Noddy		1700	Hassell,C. September and October 1998
Lacepede (	West)	Lacepede Islands	Crested Tern		6	Fuller, P.J. & Prince, R.I.T November/December 1987, FNB 61
Lacepede (	West)	Lacepede Islands	Eastern Reef Egret		5	Fuller, P.J. & Prince, R.I.T November/December 1987, FNB 61
Lacepede (	West)	Lacepede Islands	Eastern Reef Egret		1	Fuller, P.J. November 1988, FNB 86
Lacepede (	West)	Lacepede Islands	Fairy Tern	no estimate		Serventy, D.L., Serventy, V.N & Warham, J. 1971. "Handbook of Australian Seabirds". A.H. and A.W. Reed, Adelaide
Lacepede (	West)	Lacepede Islands	Least Frigatebird	no estimate		Prince, R.I.T. November 1986, pers. comm.
Lacepede (			Least Frigatebird	no estimate		Coate, K. May/June 1990.
Lacepede (	West)	Lacepede Islands	Least Frigatebird	no estimate		Coate, K. 1987.
Lacepede (	West)	Lacepede Islands	Least Frigatebird	1,000-10,000		Fuller, P.J. November 1988, FNB 86
Lacepede (	West)	Lacepede Islands	Least Frigatebird		1210	Williams, A.E. July 1987
Lacepede (	West)	Lacepede Islands	Least Frigatebird		1350	Burbidge, A.A., Fuller, P.J., Lane, J.A.K. & Moore, S.A. 1987. Emu 87, 128-9
Lacepede (	West)	Lacepede Islands	Least Frigatebird		1412	Hassell,C. September and October 1998
Lacepede (	West)	Lacepede Islands	Least Frigatebird	no estimate		Serventy, D.L., Serventy, V.N & Warham, J. 1971. "Handbook of Australian Seabirds". A.H. and A.W. Reed, Adelaide
Lacepede (	West)	Lacepede Islands	Least Frigatebird		ca 2000	Coate, K. May 1993
Lacepede (	West)	Lacepede Islands	Least Frigatebird	no estimate		Fuller, P.J. & Prince, R.I.T November/December 1987, FNB 61
Lacepede (	West)	Lacepede Islands	Least Frigatebird	no estimate		Youngson, W.K. 15 July 1973, CALM Lacepede Island file 016322F3102
Lacepede (	West)	Lacepede Islands	Lesser Crested Tern		2	Fuller, P.J. & Prince, R.I.T November/December 1987, FNB 61
Lacepede (		Lacepede Islands	Lesser Crested Tern	501-1,000		Prince, R.I.T. December 1989
Lacepede (	West)	Lacepede Islands	Masked Booby		1	Hassell,C. September and October 1998
Lacepede (	West)	Lacepede Islands	Silver Gull	11-100		Prince, R.I.T. December 1989

Lacepede (West)         Lacepede Islands         Silver Guil         no estimate         Coats. May 1985 - Dec. 1997           Lacepede (West)         Lacepede Islands         Silver Guil         no estimate         Fuller, P. J. & Land, J. K. My 1985, August 1983, August 1983           Lady Nora         Dampler Archipelago         Ober, G. November 1990         Annor 1990, March 1983, March 1983, May 1983, August 1983           Lady Nora         Dampler Archipelago         Ober, G. November 1990         Ober, G. November 1990           Lady Nora         Dampler Archipelago         Ober, G. November 1993         Ober, G. November 1993           Lady Nora         Dampler Archipelago         Ober, G. November 1993         Morris, K.D. February 1983, March 1983, May 1983, August 1983, August 1983           Lady Nora         Dampler Archipelago         Ober, G. November 1993         Morris, K.D. February 1983           Lancelin         Lancelin- Dongran         Bridel Tern         101-600         Fuller, P.J. & Bridel, R.A. 1983, May 1983, August 1983, August 1983           Lancelin         Lancelin- Dongran         Bridel Tern         101-600         Fuller, P.J. & Bridel, March 1983, May 1983, August 1983           Lancelin         Lancelin- Dongran         Bridel Tern         101-600         Fuller, P.J. & Burbider, J.K. 15-18 March 1983           Lancelin         Lancelin- Dongran         Bridel Tern	ISLAND	GROUP	BIRD_NAME	ESTIMATE	NUMBER	REFTXT
Lady Nora         Dampier Archipelago         Endied Term         1         Oliver, C. November 1990           Lady Nora         Dampier Archipelago         Caption Term         1         Moris, K.D. February 1983, March 1883, May 1983, August 1983           Lady Nora         Dampier Archipelago         Silver Gul         1         Moris, K.D. February 1983, March 1883, May 1983, August 1983           Lady Nora         Dampier Archipelago         Wedge-tailed Shearwater         no estimate         Oliver, G. November 1990           Lady Nora         Dampier Archipelago         Wedge-tailed Shearwater         no estimate         Moris, K.D. February 1983, March 1883, May 1983, August 1983           Lancelin         Lancelin         Dampier Archipelago         Obrege-tailed Shearwater         no estimate           Lancelin         Lancelin         Dampier Archipelago         Obrege <ttttttttttttttttttttttttttttttttttt< td=""><td>Lacepede (West)</td><td>Lacepede Islands</td><td>Silver Gull</td><td>no estimate</td><td></td><td>Coate, K. May 1995 - Dec 1997</td></ttttttttttttttttttttttttttttttttttt<>	Lacepede (West)	Lacepede Islands	Silver Gull	no estimate		Coate, K. May 1995 - Dec 1997
Lady Nora         Dampier Archipelago         Caspian Term         1         Morris, K.D. February 1983, March 1983, May 1983, August 1983           Lady Nora         Dampier Archipelago         Silver Gul         1         Morris, K.D. February 1983, March 1983, May 1983, August 1983           Lady Nora         Dampier Archipelago         Wedge-alied Sharavater no estimate         Oliver, G. November 1990           Lady Nora         Dampier Archipelago         Ogrey         1         Morris, K.D. February 1983, March 1983, May 1983, August 1983           Lancelin         Lancelin- Dongara         Bridied Term         101-500         Morris, K.D. February 1983, March 1983, May 1983, August 1983           Lancelin         Lancelin- Dongara         Bridied Term         651-1.000         Fuller, P.J. Burbidge, A.A. & Rolle, J.K.T. Si Narch 1983, March 1983, May 1983, August 1983           Lancelin         Lancelin         Lancelin         Dongara Bridied Term         651-1.000         Fuller, P.J. Burbidge, A.A. & Rolle, J.K.T. Si Narch 1983, March 1983, May 1983, August 1983           Lancelin         Lancelin         Lancelin         Dongara Bridied Term         651-1.000         Abbot. 1.1973 Corela 2.40-41           Lancelin         Lancelin         Dongara Bridied Term         100-40.000         RADAVANS Comgara, Bridied Term         100-40.000           Lancelin         Lancelin         Dongara Bridied	Lacepede (West)	Lacepede Islands	Silver Gull	no estimate		Fuller, P.J. & Lane, J.A.K. July 1982, FNB 48a
Lady NoraDampier ArchipelagoOsprey1Morris, K.D., Fobruary 1983, March 1983, August 1983, March 1989, March 1989, March 1989, March 1989, March 1989, March 1983, March 1	Lady Nora	Dampier Archipelago	Bridled Tern		1	Oliver, G. November 1990
Lady NoraDampier ArchipelagySilver Gull17Oliver, G. November 1980Lady NoraDampier ArchipelagyWedge-tailed Shearwater10 Oliver, G. November 1980Lady NoraDampier ArchipelagyWedge-tailed Shearwater10 FordLancelinLancelinDampier ArchipelagyBridled Term10 FordLancelinLancelinDampier ArchipelagyBridled Term6011.000Fuller, P.J., Burbidge, A.A. & Role, J.R. November 1982LancelinLancelinDampier ArchipelagyBridled Term6011.000Fuller, P.J., Burbidge, A.A. & Role, J.R. Fils March 1983LancelinLancelinDampier ArchipelagyBridled Term6011.000Fuller, P.J., Burbidge, A.E. & Role, J.K. Tel March 1983LancelinLancelinDampier ArchipelagyBridled Term6011.000Fuller, P.J. (unpublished - Lancelin-Dongrat Binds Survey)LancelinLancelinDampier ArchipelagyBridled Termno esimateSturr, G.M. & Johnstone, R.E. 1988. Bridle of the Swan Coastal Plain, Rec. West. Aust. Mus. Suppl. No. 28LancelinLancelinDangiarCaspian Term1Fridler, P.J. (unpublished - Lancelin-Dongrat Binds Survey)LancelinLancelinDangiarCaspian Term1Fridler, P.J. (unpublished - Lancelin-Dongrat Binds Survey)LancelinLancelinDangiarCaspian Term1Fridler, P.J. (unpublished - Lancelin-Dongrat Binds Survey)LancelinLancelinDangiarCaspian Term1Fridler, P.J. (unpublished - Lancelin-Dongrat Binds Survey)LancelinLance	Lady Nora	Dampier Archipelago	Caspian Tern		1	Morris, K.D. February 1983, March 1983, May 1983, August 1983
Lady NoraDampier ArchipelagoWedge-tailed Sheawaterno e satimateOliver, G. November 1990Lady NoraDampier ArchipelagoOsprey1Morris, KD. February 1983, March 1983, August 1983Lady NoraIsancelin - DongaraBridled Tem101-500Fuller, P.J. & Rubidg, A. & Rofte, J.R. November 1992LancelinLancelin - DongaraBridled Tem501-1000Fuller, P.J. & Rubidg, A. & Rofte, J.R. November 1992LancelinLancelin - DongaraBridled Tem501-1000Fuller, P.J. & Rubidg, A. & Rofte, J.R. November 1992LancelinLancelin - DongaraBridled Tem101-500Fuller, P.J. & Rubidg, A. A. & Rofte, J.R. November 1992LancelinLancelin - DongaraBridled Tem100-000RAOU-NRS Congressor, P. 1973-76LancelinLancelin - DongaraBridled Temno estimate1LancelinLancelin - DongaraCaspian Tem1Fuller, P.J. Grubidse, A.A. & Rofte, J.R. November 1992LancelinLancelin - DongaraCaspian Tem1Fuller, P.J. Grubidse, A.A. & Rofte, J.R. November 1992LancelinLancelin - DongaraCaspian Tem1Fordt, P.J. Grubidse, A.A. & Rofte, J.R. November 1992LancelinLancelin - DongaraCaspian Tem1Fordt, P.J. Grubidse, A.A. & Rofte, J.R. November 1992LancelinLancelin - DongaraCommon Noddy5Dunlop, J.N. & Mitchel, D. Corelia 25(1), 1-4LancelinLancelin - DongaraCommon Noddy5Dunlop, J.N. & Mitchel, D. Corelia 25(1), 1-4LancelinLancelin - DongaraC	Lady Nora	Dampier Archipelago	Osprey		1	Morris, K.D. February 1983, March 1983, May 1983, August 1983
Lady Nora         Dampier Archipelago         Wedge-taled Shearwater         101-500         Morris, KD. February 1983.           Lancein         Dampier Archipelago         Osprey         1         Morris, KD. February 1983.           Lancein         Dampier Archipelago         Osprey         1         Morris, KD. February 1983.           Lancein         Dampier Archipelago         Osprey         1         Morris, KD. February 1983.           Lancein         Dampier Archipelago         Osprey         1         Morris, KD. February 1983.           Lancein         Dampier Archipelago         Osprey         1         Fuller, P.J. Burbidge, A.A. & Role, J.R. November 1992.           Lancein         Lancein-Dongara         Bridled Tem         101-500         Abbott. 1.1782. Corelas, 2.40-41           Lancein         Lancein -Dongara         Caspian Tem         1         Fuller, P.J. Burbidge, A.A. & Role, J.R. November 1992           Lancein         Lancein -Dongara         Caspian Tem         1         Fuller, P.J. Burbidge, A.A. & Role, J.R. November 1992           Lancein         Lancein -Dongara         Caspian Tem         1         Fuller, P.J. Burbidge, A.A. & Role, J.R. November 1992           Lancein         Lancein -Dongara         Common Noddy         54         Durlop, J.N. & Mitchell, Cororela 25(1), 14 <t< td=""><td>Lady Nora</td><td>Dampier Archipelago</td><td>Silver Gull</td><td></td><td>17</td><td>Oliver, G. November 1990</td></t<>	Lady Nora	Dampier Archipelago	Silver Gull		17	Oliver, G. November 1990
Lady Nora (jelet to West)         Dampier Archipelago         Osprey         1         Morris, K.D. February 1983, March 1983, Lugust 1983.           Lancelin         Lancelin - Dongara         Bridled Tem         501-1000         Fuller, P.J., Brubidge, A.A. & Rolfe, J.R. November 1982.           Lancelin         Lancelin - Dongara         Bridled Tem         501-1000         Fuller, P.J., R. Rolfe, J.K. 15-18 March 1983.           Lancelin         Lancelin - Dongara         Bridled Tem         101-500         Abbott, 11978. Corella 2, 40-41           Lancelin         Lancelin - Dongara         Bridled Tem         100-000         RADU-NRS Congrave, P. 197376           Lancelin         Lancelin - Dongara         Bridled Tem         no estimate         Storr, G.M. & Johnstone, R.E. 1988. Birds of the Swan Coastal Plain. Rec. West. Aust. Mus. Suppl. No. 28           Lancelin         Lancelin - Dongara         Caspian Tem         1         Fuller, P.J., Burbidge, A.A. & Rolfe, J.R. November 1982           Lancelin         Lancelin - Dongara         Caspian Tem         1         Fuller, P.J. Myshide-L Lancelin - Dongara Birdes Tem. Noddy         5           Lancelin         Lancelin - Dongara         Caspian Tem         1         Fuller, P.J., Burbidge, A.A. & Rolfe, J.Y. Store, Stor	Lady Nora	Dampier Archipelago	Wedge-tailed Shearwater	no estimate		Oliver, G. November 1990
LancelinLancelinDongaraBridled Tem101-500Fuller, P.J., Burbidgé, A.A. & Rolfe, J.K. November 1992LancelinLancelinLancelinDongaraBridled Tem501-1,000Fuller, P.J. & Rolfe, J.K. 15-18 March 1933LancelinLancelinDongaraBridled Tem101-500Fuller, P.J. & Rolfe, J.K. 15-18 March 1933LancelinLancelinDongaraBridled Tem100-10.000RAOU-NRS Correla 2, 40-41LancelinLancelinDongaraBridled Temno estimateStorr, G.M. & Johnstone, R.E. 1988. Birds of the Swan Coastal Plain. Rec.West. Aust. Mus. Suppl. No. 28LancelinLancelinDongaraCaspian Tem1Fuller, P.J. Burbidgé, A.A. & Rolfe, J.R. November 1992LancelinLancelinDongaraCaspian Tem1Fold, P.J. Burbidgé, A.A. & Rolfe, J.R. November 1992LancelinLancelinDongaraCaspian Tem1Fold, P.J. Burbidgé, A.A. & Rolfe, J.R. November 1992LancelinLancelinDongaraCaspian Tem1Fold, P.J. Burbidgé, A.A. & Rolfe, J.R. November 1992LancelinLancelinDongaraCommon Noddy54Dunlop, J.N. & Mitchell, D. Corella 25(1), 14LancelinLancelinCommon Noddy51Dunlop, J.N. & Mitchell, D. Corella 25(1), 14LancelinLancelinCommon Noddy51Dunlop, J.N. & Mitchell, D. Corella 25(1), 14LancelinLancelinCommon Noddy51Dunlop, J.N. & Mitchell, D. Corella 25(1), 14LancelinLancelinCommon Noddy51S00 <t< td=""><td>Lady Nora</td><td>Dampier Archipelago</td><td>Wedge-tailed Shearwater</td><td>101-500</td><td></td><td>Morris, K.D. February 1983</td></t<>	Lady Nora	Dampier Archipelago	Wedge-tailed Shearwater	101-500		Morris, K.D. February 1983
LancelinLancelinDongaraBridled Term501-1000Fuller, P.J. (Rolfe, J.K. 15-18 March 1993LancelinLancelinLongein - DongaraBridled Term101-500Abbott. 1978. Corella 2, 40-41LancelinLancelinDongaraBridled Term100-10.000RADU-NRS Coregrave, P. 1973-76LancelinLancelinDongaraBridled Termno estimateStorr, G.M. & Johnstone, R.E. 1988. Birds of the Swan Coastal Plain. Rec. West. Aust. Mus. Suppl. No. 28LancelinLancelinLancelinCaspian Term1Fuller, P.J. (unpublished - Lancelin-Dongara islands survery)LancelinLancelinCaspian Term1Fuller, P.J. (unpublished - Lancelin-Dongara islands survery)LancelinLancelinCaspian Term1Fuller, P.J. (unpublished - Lancelin-Dongara islands survery)LancelinLancelinCaspian Term1Fuller, P.J. (unpublished - Lancelin-Dongara islands survery)LancelinLancelinDongaraCaspian Term1Abbott, 1. 1978. Corelia 2, 40-41LancelinLancelin - DongaraCommon Noddy54Durlop, J.N. & Mitchell, D. Corelia 26(1), 1-4LancelinLancelin - DongaraCommon Noddy55Durlop, J.N. & Mitchell, D. Corelia 26(1), 1-4LancelinLancelin - DongaraCommon Noddy50Durlop, J.N. & Mitchell, D. Corelia 26(1), 1-4LancelinLancelin - DongaraCommon Noddy10Fuller, J. Burbidge, A.A. & Rolfe, J.R. November 1992LancelinLancelin - DongaraCommon Noddy10Fuller, J. Burbidg	Lady Nora (islet to West)	Dampier Archipelago	Osprey		1	Morris, K.D. February 1983, March 1983, May 1983, August 1983
LancelinLancelinDongaraBridled Tem501-1000Fuller, P.J. (unpublished - Lancelin-Dongara islands survey)LancelinLancelinDongaraBridled Tem1000-10,000RAOU-NRS Congrave, P. 1973-76LancelinLancelinDongaraBridled Temno estimateStorr, G.M. & Johnstone, R.E. 1989. Birds of the Swan Coastal Plain. Rec. West. Aust. Mus. Suppl. No. 28LancelinLancelinLancelinDongaraCaspian Tem1Fuller, P.J. (unpublished - Lancelin-Dongara islands survey)LancelinLancelinCaspian Tem1Abbott, 1.1978. Corella 2, 40-41LancelinLancelin-DongaraCommon Noddy54Dunlop, J.N. & Mitchell, D. Corella 25(1), 14LancelinLancelin-DongaraCommon Noddy722Dunlop, J.N. & Mitchell, D. Corella 25(1), 14LancelinLancelin-DongaraCommon Noddy10Puller, P.J. (unpublished - Lancelin-Dorella 25(1), 14LancelinLancelin-DongaraCommon Noddy10Dunlop, J.N. & Mitchel	Lancelin	Lancelin - Dongara	Bridled Tern	101-500		Fuller, P.J., Burbidge, A.A. & Rolfe, J.R. November 1992
LancelinLancelinDongaraBridled Term101-500Abboti, 1.1978, Corella 2, 40-41LancelinLancelinDongaraBridled Term1,000-10,000RAOU-NRS Congreave, P.1973-76LancelinLancelinDongaraCaspian Term1Fuller, P.J. (unpublished - Lancelin-Dongara Islands survery)LancelinLancelinDongaraCaspian Term1Fuller, P.J. (unpublished - Lancelin-Dongara Islands survery)LancelinLancelinDongaraCaspian Term1Fuller, P.J. (unpublished - Lancelin-Dongara Islands survery)LancelinLancelinDongaraCaspian Term1Folder, P.J. (unpublished - Lancelin-Dongara Islands survery)LancelinLancelinDongaraCaspian Term1Ford, J.R. Eru 64, 129-144 & 181-203LancelinLancelinDongaraCaspian Term1Ford, J.R. Eru 64, 129-144 & 181-203LancelinLancelinDongaraCommon Noddy5Dunlop, N.A. & Mitchell, D. Corella 25(1), 14-LancelinLancelinDongaraCommon Noddy5Dunlop, N.A. & Mitchell, D. Corella 25(1), 14-LancelinLancelinDongaraCommon Noddy10Fuller, P.J., Burbidge, AA. & Rolfe, J.R. November 1992LancelinLancelinDongaraCommon Noddy10Fuller, P.J., Burbidge, AA. & Rolfe, J.R. November 1992LancelinLancelinCommon Noddy10Fuller, P.J., Burbidge, AA. & Rolfe, J.R. November 1992LancelinLancelinCommon Noddy10Fuller, P.J., Burbidge, AA. & Rolfe, J.	Lancelin	Lancelin - Dongara	Bridled Tern	501-1,000		Fuller, P.J. & Rolfe, J.K. 15-18 March 1993
LancelinLancelinDongaraBridled Term1,000-1,000RAOU-NRS Congreave, P. 1973-76LancelinLancelinLancelinCaspian Tern1Fuller P.J. (unpublished - Lancelin-Dongara islands survey)LancelinLancelinDongaraCaspian Tern1Fuller P.J. (unpublished - Lancelin-Dongara islands survey)LancelinLancelinDongaraCaspian Tern1Fuller P.J. (unpublished - Lancelin-Dongara islands survey)LancelinLancelinDongaraCaspian Tern1Ford, J.R. Ernu 64, 129-144 & 181-203LancelinLancelinDongaraCaspian Tern1Abott, 1. 1978. Corelia 2, 40-41LancelinLancelinDongaraCommon Noddy54Dunlop, J.N. & Mitchell, D. Corelia 25(1), 1-4LancelinLancelinDongaraCommon Noddy5Dunlop, J.N. & Mitchell, D. Corelia 25(1), 1-4LancelinLancelinDongaraCommon Noddy51Dunlop, J.N. & Mitchell, D. Corelia 25(1), 1-4LancelinLancelinDongaraCommon Noddy51Dunlop, J.N. & Mitchell, D. Corelia 25(1), 1-4LancelinLancelinDongaraCommon Noddy51Dunlop, J.N. & Mitchell, D. Corelia 25(1), 1-4LancelinLancelinDongaraCommon Noddy10Pullips, Nick & Dunlop, N. & Mitchell, D. Corelia 25(1), 1-4LancelinLancelinCommon Noddy10Pullips, Nick & Dunlop, N. & Mitchell, D. Corelia 25(1), 1-4LancelinLancelinCommon Noddy10Pullips, Nick & Dunlop, N. & Mitchell, D. Corelia	Lancelin	Lancelin - Dongara	Bridled Tern	501-1,000		Fuller,P.J. (unpublished - Lancelin-Dongara islands survey)
LancelinLancelinDongaraBridled Ternno estimateStorr, G.M. & Johnstone, R.E. 1988. Birds of the Swan Coastal Plain. Rec.West. Aust. Mus. Suppl. No. 28LancelinLancelinDongaraCaspian Tern1Fuller, P.J., Burbidge, A.A. & Rolle, J.R. November 1992LancelinLancelinDongaraCaspian Tern1Ford, J.R. Emu 64, 129-144 & 181-203LancelinLancelinDongaraCaspian Tern1Ford, J.R. Emu 64, 129-144 & 181-203LancelinLancelinDongaraCaspian Ternno estimateStorr, G.M. & Johnstone, R.E. 1998. Birds of the Swan Coastal Plain. Rec.West. Aust. Mus. Suppl. No. 28LancelinLancelinDongaraCommon Noddy5Durlop, N. & Storl, D. Corella 25(1), 14LancelinLancelinDongaraCommon Noddy5Durlop, N. & Storl, D. Corella 25(1), 14LancelinLancelinDongaraCommon Noddy272Durlop, N. & Storle, D. Corella 25(1), 14LancelinLancelinDongaraCommon Noddy10Fuller, P.J., Burbidge, A.A. & Rolle, J.R. November 1992LancelinLancelinDongaraCommon Noddy10Durlop, N. 2005. Emu 105(2), 99-104.LancelinLancelinDongaraCommon Noddy10Durlop, N. 2005. Emu 105(2), 99-104.LancelinLancelinLancelinCommon Noddy10Durlop, N. 8005. Emu 105(2), 99-104.LancelinLancelinLancelinCommon Noddy10Durlop, J.N. & Mitchell, D. Corella 25(1), 1-4LancelinLancelinLancelin <t< td=""><td>Lancelin</td><td>Lancelin - Dongara</td><td>Bridled Tern</td><td>101-500</td><td></td><td>Abbott, I. 1978. Corella 2, 40-41</td></t<>	Lancelin	Lancelin - Dongara	Bridled Tern	101-500		Abbott, I. 1978. Corella 2, 40-41
LancelinLancelinCaspian Tern1Fuller, P.J. (unpublished - Lancelin-Dongara islands survey)LancelinLancelin - DongaraCaspian Tern1Fuller, P.J., Burbidge, AA. & Rolfe, JR. November 1992LancelinLancelin - DongaraCaspian Tern1Fold, JR. Ernu 64, 129-144 & 131-203LancelinDongaraCaspian Tern1Abbott, I. 1978. Corella 2, 40-41LancelinDongaraCaspian Tern1Abbott, I. 1978. Corella 2, 40-41LancelinDongaraCommon Noddy54Durlop, JN. & Mitchell, D. Corella 25(1), 1-4LancelinLancelin - DongaraCommon Noddy5Durlop, N. & Sodberg, JA. 1999. Ernu 99, 36-39LancelinDongaraCommon Noddy5Durlop, JN. & Mitchell, D. Corella 25(1), 1-4LancelinDongaraCommon Noddy5Durlop, JN. & Mitchell, D. Corella 25(1), 1-4LancelinLancelin - DongaraCommon Noddy10Fuller, P.J., Burbidge, AA. & Rolfe, J.R. November 1992LancelinLancelin - DongaraCommon Noddy50 unlop, N. 205. Ernu 195(2), 99-104.LancelinLancelin - DongaraCommon Noddy10Fuller, P.J., Burbidge, AA. & Rolfe, J.R. November 1992LancelinLancelin - DongaraCommon Noddy10Durlop, N. 205. Ernu 195(2), 99-104.LancelinLancelin - DongaraCommon Noddy630Durlop, N. 205. Ernu 195(2), 99-104.LancelinLancelin - DongaraCommon Noddy643Durlop, N. 48. Mitchell, D. Corella 25(1), 1-4LancelinLancelin - Dongara <td>Lancelin</td> <td>Lancelin - Dongara</td> <td>Bridled Tern</td> <td>1,000-10,000</td> <td></td> <td>RAOU-NRS Congreave, P. 1973-76</td>	Lancelin	Lancelin - Dongara	Bridled Tern	1,000-10,000		RAOU-NRS Congreave, P. 1973-76
LancelinLancelinCaspian Term1Fuller, P.J., Burbidge, A.A. & Rolfe, J.R. November 1992LancelinLancelinComparaCaspian Term1Ford, J.R. Emu 64, 129-144 & 181-203LancelinLancelinDongaraCaspian Termno estimateStorr, G.M. & Johnstone, R.E. 1998. Birds of the Swan Coastal Plain. Rec.West. Aust. Mus. Suppl. No. 28LancelinLancelinDongaraCommon Noddy54Dunlop, J.N. & Mitchell, D. Corelia 25(1), 1-4LancelinLancelinDongaraCommon Noddy5Dunlop, J.N. & Mitchell, D. Corelia 25(1), 1-4LancelinLancelinDongaraCommon Noddy5Dunlop, J.N. & Mitchell, D. Corelia 25(1), 1-4LancelinLancelinDongaraCommon Noddy272Dunlop, J.N. & Mitchell, D. Corelia 25(1), 1-4LancelinLancelinDongaraCommon Noddy10Fuller, P.J. Burbidge, A.A. & Rolfe, J.R. November 1992LancelinLancelinDongaraCommon Noddy10Fuller, P.J. Burbidge, A.A. & Rolfe, J.R. November 1992LancelinLancelinDongaraCommon Noddy10Fuller, P.J. Burbidge, A.A. & Rolfe, J.R. November 1992LancelinLancelinDongaraCommon Noddy1010Fuller, P.J. Burbidge, A.A. & Rolfe, J.R. November 1992LancelinLancelinDongaraCommon Noddy1010Dunlop, J.N. & Mitchell, D. Corelia 25(1), 1-4LancelinLancelinDongaraCommon Noddy10Dunlop, J.N. & Mitchell, D. Corelia 25(1), 1-4LancelinLancelin </td <td>Lancelin</td> <td>Lancelin - Dongara</td> <td>Bridled Tern</td> <td>no estimate</td> <td></td> <td>Storr, G.M. &amp; Johnstone, R.E. 1988. Birds of the Swan Coastal Plain. Rec.West. Aust. Mus. Suppl. No. 28</td>	Lancelin	Lancelin - Dongara	Bridled Tern	no estimate		Storr, G.M. & Johnstone, R.E. 1988. Birds of the Swan Coastal Plain. Rec.West. Aust. Mus. Suppl. No. 28
LancelinLancelin - DongaraCaspian Term1Ford, J.R. Erm 64, 129-144, 8 181-203LancelinLancelin - DongaraCaspian Term1Abbott, 1.978. Corelia 2, 40-41LancelinLancelin - DongaraCaspian Termno estimateStorr, G.M. & Johnstone, R.E. 1988. Birds of the Swan Coastal Plain. Rec.West. Aust. Mus. Suppl. No. 28LancelinLancelin - DongaraCommon Noddy54Dunlop, J.N. & Mitchell, D. Corella 25(1), 14LancelinLancelin - DongaraCommon Noddy5Dunlop, J.N. & Mitchell, D. Corella 25(1), 14LancelinLancelin - DongaraCommon Noddy5Dunlop, J.N. & Mitchell, D. Corella 25(1), 14LancelinLancelin - DongaraCommon Noddy722Dunlop, J.N. & Mitchell, D. Corella 25(1), 14LancelinLancelin - DongaraCommon Noddy10Fuller, P.J., Burbidge, A.A. & Rofle, J.R. November 1992LancelinLancelin - DongaraCommon Noddy10Dunlop, J.N. & Mitchell, D. Corella 25(1), 14LancelinLancelin - DongaraCommon Noddy10Dunlop, J.N. & Mitchell, D. Corella 25(1), 14LancelinLancelin - DongaraCommon Noddy643Dunlop, J.N. & Mitchell, D. Corella 25(1), 14LancelinLancelin - DongaraCommon Noddy643Dunlop, J.N. & Mitchell, D. Corella 25(1), 14LancelinLancelin - DongaraCommon Noddy643Dunlop, J.N. & Mitchell, D. Corella 25(1), 14LancelinLancelin - DongaraCommon Noddy643Dunlop, J.N. & Mitchell, D. Corella 25(1), 14LancelinLancelin -	Lancelin	Lancelin - Dongara	Caspian Tern		1	Fuller,P.J. (unpublished - Lancelin-Dongara islands survey)
LancelinLancelin - DongaraCaspian Tern1Abbott, I. 1978. Corelia 2, 40-41LancelinLancelin - DongaraCommon Noddy54Dunlop, J.N. & Mitchell, D. Corelia 25(1), 1-4LancelinLancelin - DongaraCommon Noddy5Dunlop, J.N. & Mitchell, D. Corelia 25(1), 1-4LancelinLancelin - DongaraCommon Noddy5Dunlop, J.N. & Mitchell, D. Corelia 25(1), 1-4LancelinLancelin - DongaraCommon Noddy272Dunlop, J.N. & Mitchell, D. Corelia 25(1), 1-4LancelinLancelin - DongaraCommon Noddy840Phillips, Nick & Dunlop, J.N. & Mitchell, D. Corelia 25(1), 1-4LancelinLancelin - DongaraCommon Noddy10Fuller, P.J., Burbidge, A.A. & Rolfe, J.R. November 1992LancelinLancelin - DongaraCommon Noddy10Fuller, P.J., Burbidge, A.A. & Rolfe, J.R. November 1992LancelinLancelin - DongaraCommon Noddy610Dunlop, J.N. & Mitchell, D. Corelia 25(1), 1-4LancelinLancelin - DongaraCommon Noddy10Dunlop, J.N. & Mitchell, D. Corelia 25(1), 1-4LancelinLancelin - DongaraCommon Noddy643Dunlop, J.N. & Mitchell, D. Corelia 25(1), 1-4LancelinLancelin - DongaraCommon Noddy643Dunlop, J.N. & Mitchell, D. Corelia 25(1), 1-4LancelinLancelin - DongaraCommon Noddy841Dunlop, J.N. & Mitchell, D. Corelia 25(1), 1-4LancelinLancelin - DongaraCommon Noddy841Dunlop, J.N. & Mitchell, D. Corelia 25(1), 1-4LancelinLancelin - Dongara <t< td=""><td>Lancelin</td><td>Lancelin - Dongara</td><td>Caspian Tern</td><td></td><td>1</td><td>Fuller, P.J., Burbidge, A.A. &amp; Rolfe, J.R. November 1992</td></t<>	Lancelin	Lancelin - Dongara	Caspian Tern		1	Fuller, P.J., Burbidge, A.A. & Rolfe, J.R. November 1992
LancelinLancelin - DongaraCaspian Tern1Abbott, I. 1978. Corelia 2, 40-41LancelinLancelin - DongaraCommon Noddy54Dunlop, J.N. & Mitchell, D. Corelia 25(1), 1-4LancelinLancelin - DongaraCommon Noddy5Dunlop, J.N. & Mitchell, D. Corelia 25(1), 1-4LancelinLancelin - DongaraCommon Noddy5Dunlop, J.N. & Mitchell, D. Corelia 25(1), 1-4LancelinLancelin - DongaraCommon Noddy272Dunlop, J.N. & Mitchell, D. Corelia 25(1), 1-4LancelinLancelin - DongaraCommon Noddy840Phillips, Nick & Dunlop, J.N. & Mitchell, D. Corelia 25(1), 1-4LancelinLancelin - DongaraCommon Noddy10Fuller, P.J., Burbidge, A.A. & Rolfe, J.R. November 1992LancelinLancelin - DongaraCommon Noddy10Fuller, P.J., Burbidge, A.A. & Rolfe, J.R. November 1992LancelinLancelin - DongaraCommon Noddy610Dunlop, J.N. & Mitchell, D. Corelia 25(1), 1-4LancelinLancelin - DongaraCommon Noddy10Dunlop, J.N. & Mitchell, D. Corelia 25(1), 1-4LancelinLancelin - DongaraCommon Noddy643Dunlop, J.N. & Mitchell, D. Corelia 25(1), 1-4LancelinLancelin - DongaraCommon Noddy643Dunlop, J.N. & Mitchell, D. Corelia 25(1), 1-4LancelinLancelin - DongaraCommon Noddy841Dunlop, J.N. & Mitchell, D. Corelia 25(1), 1-4LancelinLancelin - DongaraCommon Noddy841Dunlop, J.N. & Mitchell, D. Corelia 25(1), 1-4LancelinLancelin - Dongara <t< td=""><td>Lancelin</td><td>Lancelin - Dongara</td><td>Caspian Tern</td><td></td><td>1</td><td>Ford, J.R. Emu 64, 129-144 &amp; 181-203</td></t<>	Lancelin	Lancelin - Dongara	Caspian Tern		1	Ford, J.R. Emu 64, 129-144 & 181-203
LancelinLancelin - DongaraCommon Noddy54Dunlop, J.N. & Mitchell, D. Corella 25(1), 1-4LancelinLancelin - DongaraCommon Noddy5Dunlop, J.N. & Mitchell, D. Corella 25(1), 1-4LancelinLancelin - DongaraCommon Noddy272Dunlop, J.N. & Mitchell, D. Corella 25(1), 1-4LancelinLancelin - DongaraCommon Noddy272Dunlop, J.N. & Mitchell, D. Corella 25(1), 1-4LancelinLancelin - DongaraCommon Noddy840Philips, Nick & Dunlop, Nic. December, 2002LancelinLancelin - DongaraCommon Noddy10Fuller, P.J., Burbidge, A.A. & Rolfe, J.R. November 1992LancelinLancelin - DongaraCommon Noddy10Dunlop, J.N. & Mitchell, D. Corella 25(1), 1-4LancelinLancelin - DongaraCommon Noddy10Dunlop, J.N. & Mitchell, D. Corella 25(1), 1-4LancelinLancelin - DongaraCommon Noddy10Dunlop, J.N. & Mitchell, D. Corella 25(1), 1-4LancelinLancelin - DongaraCommon Noddy643Dunlop, J.N. & Mitchell, D. Corella 25(1), 1-4LancelinLancelin - DongaraCommon Noddy841Dunlop, J.N. & Mitchell, D. Corella 25(1), 1-4LancelinLancelin - DongaraCommon Noddy841Dunlop, J.N. & Mitchell, D. Corella 25(1), 1-4LancelinLancelin - DongaraCommon Noddy841Dunlop, J.N. & Mitchell, D. Corella 25(1), 1-4LancelinLancelin - DongaraCommon Noddy841Dunlop, J.N. & Mitchell, D. Corella 25(1), 1-4LancelinLancelin - DongaraCrested Term	Lancelin	Lancelin - Dongara	Caspian Tern		1	Abbott, I. 1978. Corella 2, 40-41
LancelinLancelin - DongaraCommon Noddy5Dunlop, N. & Goldberg, J.A. 1999. Emu 99, 36-39LancelinLancelin - DongaraCommon Noddy5Dunlop, J.N. & Mitchell, D. Corella 25(1), 1-4LancelinLancelin - DongaraCommon Noddy272Dunlop, J.N. & Mitchell, D. Corella 25(1), 1-4LancelinLancelin - DongaraCommon Noddy840Phillips, Nick & Dunlop, Nic. December, 2002Lancelin - DongaraCommon Noddy5 to >900Dunlop, J.N. & Mitchell, D. Corella 25(1), 1-4Lancelin - DongaraCommon Noddy5 to >900Dunlop, J.N. & Mitchell, D. Corella 25(1), 1-4Lancelin - DongaraCommon Noddy6 a 300Dunlop, J.N. & Mitchell, D. Corella 25(1), 1-4Lancelin - DongaraCommon Noddy6 a 300Dunlop, J.N. & Mitchell, D. Corella 25(1), 1-4Lancelin - DongaraCommon Noddy543Dunlop, J.N. & Mitchell, D. Corella 25(1), 1-4Lancelin - Lancelin - DongaraCommon Noddy841Dunlop, J.N. & Mitchell, D. Corella 25(1), 1-4Lancelin - Lancelin - DongaraCommon Noddy841Dunlop, J.N. & Mitchell, D. Corella 25(1), 1-4Lancelin - Lancelin - DongaraCommon Noddy907Dunlop, J.N. & Mitchell, D. Corella 25(1), 1-4Lancelin - Lancelin - DongaraCommon Noddy907Dunlop, J.N. & Mitchell, D. Corella 25(1), 1-4Lancelin - Lancelin - DongaraCrested Tern262Fuller, P.J., Burbidge, A.A. & Rolfe, J.R. November 1992Lancelin - Lancelin - DongaraCrested Tern128Fuller, P.J. (unpublished - Lancelin-Dongara islands survey)<	Lancelin	Lancelin - Dongara	Caspian Tern	no estimate		Storr, G.M. & Johnstone, R.E. 1988. Birds of the Swan Coastal Plain. Rec.West. Aust. Mus. Suppl. No. 28
LancelinLancelin - DongaraCommon Noddy5Dunlop, J.N. & Mitchell, D. Corella 25(1), 1-4LancelinLancelin - DongaraCommon Noddy272Dunlop, J.N. & Mitchell, D. Corella 25(1), 1-4LancelinLancelin - DongaraCommon Noddy840Phillips, Nick & Dunlop, Nic. December, 2002LancelinLancelin - DongaraCommon Noddy10Fuller, P.J., Burbidge, A.A. & Rolfe, J.R. November 1992LancelinLancelin - DongaraCommon Noddy10Dunlop, N. 2005. Emu 105(2), 99-104.LancelinLancelin - DongaraCommon Noddy10Dunlop, N. 2005. Emu 105(2), 99-104.LancelinLancelin - DongaraCommon NoddyCa 300Dunlop, N. N. & Mitchell, D. Corella 25(1), 1-4LancelinLancelin - DongaraCommon NoddyCa 300Dunlop, J.N. & Mitchell, D. Corella 25(1), 1-4LancelinLancelin - DongaraCommon NoddyS43Dunlop, J.N. & Mitchell, D. Corella 25(1), 1-4LancelinLancelin - DongaraCommon Noddy841Dunlop, J.N. & Mitchell, D. Corella 25(1), 1-4LancelinLancelin - DongaraCommon Noddy907Dunlop, J.N. & Mitchell, D. Corella 25(1), 1-4LancelinLancelin - DongaraCommon Noddy907Dunlop, J.N. & Mitchell, D. Corella 25(1), 1-4LancelinLancelin - DongaraCrested Tern128Fuller, P.J., Burbidge, A.A. & Rolfe, J.R. November 1992LancelinLancelin - DongaraCrested Tern128Fuller, P.J., Burbidge, A.A. & Rolfe, J.R. November 1992LancelinLancelin - DongaraCr	Lancelin	Lancelin - Dongara	Common Noddy		54	Dunlop, J.N. & Mitchell, D. Corella 25(1), 1-4
LancelinLancelin - DongaraCommon Noddy272Dunlop, J.N. & Mitchell, D. Corella 25(1), 1-4LancelinLancelin - DongaraCommon Noddy840Phillips, Nick & Dunlop, Nic. December, 2002LancelinLancelin - DongaraCommon Noddy10Fuller, P.J., Burbidge, A.A. & Rolfe, J.R. November 1992LancelinLancelin - DongaraCommon Noddy5 to >900Dunlop, N. 2005. Emu 105(2), 99-104.LancelinLancelin - DongaraCommon Noddy10Dunlop, N. 2005. Emu 105(2), 99-104.LancelinLancelin - DongaraCommon Noddyca 300Dunlop, N. 1997. Western Australian Bird Notes No. 81LancelinLancelin - DongaraCommon Noddy543Dunlop, J.N. & Mitchell, D. Corella 25(1), 1-4LancelinLancelin - DongaraCommon Noddy841Dunlop, J.N. & Mitchell, D. Corella 25(1), 1-4LancelinLancelin - DongaraCommon Noddy841Dunlop, J.N. & Mitchell, D. Corella 25(1), 1-4LancelinLancelin - DongaraCommon Noddy841Dunlop, J.N. & Mitchell, D. Corella 25(1), 1-4LancelinLancelin - DongaraCrested Tern262Fuller, P.J., Burbidge, A.A. & Rolfe, J.R. November 1992LancelinLancelin - DongaraCrested Tern11-00Abbott, I. 1978. Corella 2, 40-41LancelinLancelin - DongaraCrested Tern128Fuller, P.J., Burbidge, A.4.Lancelin - DongaraCrested Tern10-500RAOU-NRS Congreave, P. 1973-76Lancelin - DongaraCrested Tern10-500RAOU-NRS Congreave, P. 1973-76	Lancelin	Lancelin - Dongara	Common Noddy		5	Dunlop, N. & Goldberg, J.A. 1999. Emu 99, 36-39
LancelinLancelin - DongaraCommon Noddy840Phillips, Nick & Dunlop, Nic. December, 2002LancelinLancelin - DongaraCommon Noddy10Fuller, P.J., Burbidge, A.A. & Rolfe, J.R. November 1992LancelinLancelin - DongaraCommon Noddy5 to >900Dunlop, N. 2005. Emu 105(2), 99-104.LancelinLancelin - DongaraCommon Noddy10Dunlop, J.N. & Mitchell, D. Corella 25(1), 1-4LancelinLancelin - DongaraCommon Noddy543Dunlop, J.N. & Mitchell, D. Corella 25(1), 1-4LancelinLancelin - DongaraCommon Noddy543Dunlop, J.N. & Mitchell, D. Corella 25(1), 1-4LancelinLancelin - DongaraCommon Noddy841Dunlop, J.N. & Mitchell, D. Corella 25(1), 1-4LancelinLancelin - DongaraCommon Noddy907Dunlop, J.N. & Mitchell, D. Corella 25(1), 1-4LancelinLancelin - DongaraCommon Noddy907Dunlop, J.N. & Mitchell, D. Corella 25(1), 1-4LancelinLancelin - DongaraCorested Tern262Fuller, P.J., Burbidge, A.A. & Rolfe, J.R. November 1992LancelinLancelin - DongaraCrested Tern11-100Abbott, I. 1978. Corella 2, 40-41LancelinLancelin - DongaraCrested Tern10-500RAOU-NRS Congreave, P. 1973-76LancelinLancelin - DongaraCrested Tern3Ford, J.R. Emu 64, 129-144 & 181-203LancelinLancelin - DongaraCrested Tern125RAU-NRS Congreave, P. 1973-76LancelinLancelin - DongaraCrested Tern125RAU-U-NRS Congreav	Lancelin	Lancelin - Dongara	Common Noddy		5	Dunlop, J.N. & Mitchell, D. Corella 25(1), 1-4
LancelinLancelin - DongaraCommon Noddy10Fuller, P.J., Burbidge, A.A. & Rolfe, J.R. November 1992LancelinLancelin - DongaraCommon Noddy5 to >900Dunlop, N. 2005. Emu 105(2), 99-104.LancelinLancelin - DongaraCommon Noddy10Dunlop, J.N. & Mitchell, D. Corella 25(1), 1-4LancelinLancelin - DongaraCommon Noddyca 300Dunlop, J.N. & Mitchell, D. Corella 25(1), 1-4LancelinLancelin - DongaraCommon Noddy543Dunlop, J.N. & Mitchell, D. Corella 25(1), 1-4LancelinLancelin - DongaraCommon Noddy841Dunlop, J.N. & Mitchell, D. Corella 25(1), 1-4LancelinLancelin - DongaraCommon Noddy907Dunlop, J.N. & Mitchell, D. Corella 25(1), 1-4LancelinLancelin - DongaraCrested Tern262Fuller, P.J., Burbidge, A.A. & Rolfe, J.R. November 1992LancelinLancelin - DongaraCrested Tern1128Fuller, P.J., Burbidge, A.A. & Rolfe, J.R. November 1992LancelinLancelin - DongaraCrested Tern1100Abbott, 1. 1978. Corella 25(1), 1-4LancelinLancelin - DongaraCrested Tern101-500<	Lancelin	Lancelin - Dongara	Common Noddy		272	Dunlop, J.N. & Mitchell, D. Corella 25(1), 1-4
LancelinLancelin - DongaraCommon Noddy10Fuller, P.J., Burbidge, A.A. & Rolfe, J.R. November 1992LancelinLancelin - DongaraCommon Noddy5 to >900Dunlop, N. 2005. Emu 105(2), 99-104.LancelinLancelin - DongaraCommon Noddy10Dunlop, J.N. & Mitchell, D. Corella 25(1), 1-4LancelinLancelin - DongaraCommon Noddyca 300Dunlop, J.N. & Mitchell, D. Corella 25(1), 1-4LancelinLancelin - DongaraCommon Noddy543Dunlop, J.N. & Mitchell, D. Corella 25(1), 1-4LancelinLancelin - DongaraCommon Noddy841Dunlop, J.N. & Mitchell, D. Corella 25(1), 1-4LancelinLancelin - DongaraCommon Noddy907Dunlop, J.N. & Mitchell, D. Corella 25(1), 1-4LancelinLancelin - DongaraCrested Tern262Fuller, P.J., Burbidge, A.A. & Rolfe, J.R. November 1992LancelinLancelin - DongaraCrested Tern11-100Abbott, 1. 1978. Corella 25(1), 1-4LancelinLancelin - DongaraCrested Tern10-500RAOU-NRS Congreave, P. 1973-76LancelinLancelin - DongaraCrested Tern10-500RAOU-NRS Congreave, P. 1973-76LancelinLancelin - DongaraCrested Tern125RAOU-NRS Congreave,	Lancelin	Lancelin - Dongara	Common Noddy		840	Phillips, Nick & Dunlop, Nic. December, 2002
LancelinLancelin - DongaraCommon Noddy5 to >900Dunlop, N. 2005. Emu 105(2), 99-104.LancelinLancelin - DongaraCommon Noddy10Dunlop, J.N. & Mitchell, D. Corella 25(1), 1-4LancelinLancelin - DongaraCommon Noddy543Dunlop, J.N. & Mitchell, D. Corella 25(1), 1-4LancelinLancelin - DongaraCommon Noddy841Dunlop, J.N. & Mitchell, D. Corella 25(1), 1-4LancelinLancelin - DongaraCommon Noddy841Dunlop, J.N. & Mitchell, D. Corella 25(1), 1-4LancelinLancelin - DongaraCommon Noddy907Dunlop, J.N. & Mitchell, D. Corella 25(1), 1-4LancelinLancelin - DongaraCommon Noddy907Dunlop, J.N. & Mitchell, D. Corella 25(1), 1-4LancelinLancelin - DongaraCorested Tern262Fuller, P.J., Burbidge, A. & & Rolfe, J.R. November 1992LancelinLancelin - DongaraCrested Tern128Fuller, P.J. Gurbidge, A. & & Sche, J.R. November 1992LancelinLancelin - DongaraCrested Tern11-100Abbott, I. 1978. Corella 2, 40-41Lancelin - DongaraCrested Tern101-500RAOU-NRS Congreave, P. 1973-76Lancelin - DongaraCrested Tern101-500RAOU-NRS Congreave, P. 1973-76Lancelin - DongaraCrested Tern125RAOU-NRS Congreave, P. 1973-76LancelinLancelin - DongaraCrested Tern125RAOU-NRS Congreave, P. 1973-76LancelinLancelin - DongaraFrested Tern125RAOU-NRS Congreave, P. 1973-76LancelinLancelin - Dongar	Lancelin		Common Noddy			
LancelinLancelin - DongaraCommon Noddy10Dunlop, J.N. & Mitchell, D. Corella 25(1), 1-4LancelinLancelin - DongaraCommon Noddyca 300Dunlop, N. 1997. Western Australian Bird Notes No. 81LancelinLancelin - DongaraCommon Noddy543Dunlop, J.N. & Mitchell, D. Corella 25(1), 1-4LancelinLancelin - DongaraCommon Noddy841Dunlop, J.N. & Mitchell, D. Corella 25(1), 1-4LancelinLancelin - DongaraCommon Noddy907Dunlop, J.N. & Mitchell, D. Corella 25(1), 1-4LancelinLancelin - DongaraCommon Noddy907Dunlop, J.N. & Mitchell, D. Corella 25(1), 1-4LancelinLancelin - DongaraCommon Noddy907Dunlop, J.N. & Mitchell, D. Corella 25(1), 1-4LancelinLancelin - DongaraCommon Noddy907Dunlop, J.N. & Mitchell, D. Corella 25(1), 1-4LancelinLancelin - DongaraCrested Tern262Fuller, P.J., Burbidge, A.A. & Rolfe, J.R. November 1992LancelinLancelin - DongaraCrested Tern11-100Abbott, I. 1978. Corella 2, 40-41LancelinLancelin - DongaraCrested Ternno estimateStorr, G.M. & Johnstone, R.E. 1988. Birds of the Swan Coastal Plain. Rec.West. Aust. Mus. Suppl. No. 28LancelinLancelin - DongaraCrested Tern101-500RAOU-NRS Congreave, P. 1973-76Lancelin - DongaraCrested Tern3Ford, J.R. Emu 64, 129-144 & 181-203Lancelin - DongaraCrested Tern125RAOU-NRS Congreave, P. 1973-76Lancelin - DongaraCrested Tern125	Lancelin	•	Common Noddy			
LancelinLancelin - DongaraCommon Noddy543Dunlop, J.N. & Mitchell, D. Corella 25(1), 1-4LancelinLancelin - DongaraCommon Noddy841Dunlop, J.N. & Mitchell, D. Corella 25(1), 1-4LancelinLancelin - DongaraCommon Noddy907Dunlop, J.N. & Mitchell, D. Corella 25(1), 1-4LancelinLancelin - DongaraCrested Tern262Fuller, P. J., Burbidge, A.A. & Rolfe, J.R. November 1992LancelinLancelin - DongaraCrested Tern128Fuller, P. J. (unpublished - Lancelin-Dongara islands survey)LancelinLancelin - DongaraCrested Tern11-100Abbott, I. 1978. Corella 2, 40-41LancelinLancelin - DongaraCrested Tern10-500RAOU-NRS Congreave, P. 1973-76LancelinLancelin - DongaraCrested Tern101-500RAOU-NRS Congreave, P. 1973-76LancelinLancelin - DongaraCrested Tern125RAOU-NRS Congreave, P. 1973-76LancelinLancelin - DongaraFairy Tern20Phillips, Nick & Dunlop, N. November 1996LancelinLancelin - DongaraFairy Tern20Phillips, Nick & Dunlop, Nic. December, 2002	Lancelin		Common Noddy		10	Dunlop, J.N. & Mitchell, D. Corella 25(1), 1-4
LancelinLancelin - DongaraCommon Noddy543Dunlop, J.N. & Mitchell, D. Corella 25(1), 1-4LancelinLancelin - DongaraCommon Noddy841Dunlop, J.N. & Mitchell, D. Corella 25(1), 1-4LancelinLancelin - DongaraCommon Noddy907Dunlop, J.N. & Mitchell, D. Corella 25(1), 1-4LancelinLancelin - DongaraCrested Tern262Fuller, P.J., Burbidge, A.A. & Rolfe, J.R. November 1992LancelinLancelin - DongaraCrested Tern128Fuller, P.J. (unpublished - Lancelin-Dongara islands survey)LancelinLancelin - DongaraCrested Tern11-100Abbott, I. 1978. Corella 2, 40-41LancelinLancelin - DongaraCrested Ternno estimateStorr, G.M. & Johnstone, R.E. 1988. Birds of the Swan Coastal Plain. Rec.West. Aust. Mus. Suppl. No. 28LancelinLancelin - DongaraCrested Tern101-500RAOU-NRS Congreave, P. 1973-76LancelinLancelin - DongaraCrested Tern3Ford, J.R. Erm 64, 129-144 & 181-203LancelinLancelin - DongaraCrested Tern125RAOU-NRS Congreave, P. 1973-76LancelinLancelin - DongaraCrested Tern125RAOU-NRS Congreave, P. 1973-76LancelinLancelin - DongaraCrested Tern125RAOU-NRS Congreave, P. 1973-76LancelinLancelin - DongaraFairy Tern20Dunlop, N. November 1996LancelinLancelin - DongaraFairy Tern20Phillips, Nick & Dunlop, Nic. December, 2002	Lancelin	Lancelin - Dongara	Common Noddy		ca 300	Dunlop, N. 1997. Western Australian Bird Notes No. 81
LancelinLancelin - DongaraCommon Noddy907Dunlop, J.N. & Mitchell, D. Corella 25(1), 1-4LancelinLancelin - DongaraCrested Tern262Fuller, P.J., Burbidge, A.A. & Rolfe, J.R. November 1992LancelinLancelin - DongaraCrested Tern128Fuller, P.J. (unpublished - Lancelin-Dongara islands survey)LancelinLancelin - DongaraCrested Tern11-100Abbott, I. 1978. Corella 2, 40-41LancelinLancelin - DongaraCrested Ternno estimateStorr, G.M. & Johnstone, R.E. 1988. Birds of the Swan Coastal Plain. Rec.West. Aust. Mus. Suppl. No. 28LancelinLancelin - DongaraCrested Tern101-500RAOU-NRS Congreave, P. 1973-76LancelinLancelin - DongaraCrested Tern3Ford, J.R. Emu 64, 129-144. 8181-203LancelinLancelin - DongaraCrested Tern125RAOU-NRS Congreave, P. 1973-76LancelinLancelin - DongaraCrested Tern125RAOU-NRS Congreave, P. 1973-76LancelinLancelin - DongaraCrested Tern125RAOU-NRS Congreave, P. 1973-76LancelinLancelin - DongaraFairy Tern2Dunlop, November 1996LancelinLancelin - DongaraFairy Tern2Dunlop, November 1996LancelinLancelin - DongaraFairy Tern2Phillips, Nick & Dunlop, Nic. December, 2002	Lancelin		Common Noddy			
LancelinLancelin - DongaraCrested Tern262Fuller, P. J., Burbidge, A.A. & Rolfe, J.R. November 1992LancelinLancelin - DongaraCrested Tern128Fuller, P. J. (unpublished - Lancelin-Dongara islands survey)LancelinLancelin - DongaraCrested Tern11-100Abbott, I. 1978. Corella 2, 40-41LancelinLancelin - DongaraCrested Ternno estimateStorr, G.M. & Johnstone, R.E. 1988. Birds of the Swan Coastal Plain. Rec.West. Aust. Mus. Suppl. No. 28LancelinLancelin - DongaraCrested Tern101-500RAOU-NRS Congreave, P. 1973-76Lancelin - DongaraCrested Tern101-500RAOU-NRS Congreave, P. 1973-76Lancelin - DongaraCrested Tern125RAOU-NRS Congreave, P. 1973-76Lancelin - DongaraCrested Tern125RAOU-NRS Congreave, P. 1973-76Lancelin - DongaraFairy Tern2Dunlop, N. November 1996Lancelin - DongaraFairy Tern2Dunlop, N. November 1996Lancelin - DongaraFairy Tern20Phillips, Nick & Dunlop, Nic. December, 2002	Lancelin	Lancelin - Dongara	Common Noddy		841	Dunlop, J.N. & Mitchell, D. Corella 25(1), 1-4
LancelinLancelin - DongaraCrested Tern128Fuller, P. J. (unpublished - Lancelin-Dongara islands survey)LancelinLancelin - DongaraCrested Tern11-100Abbott, I. 1978. Corella 2, 40-41LancelinLancelin - DongaraCrested Ternno estimateStorr, G.M. & Johnstone, R.E. 1988. Birds of the Swan Coastal Plain. Rec.West. Aust. Mus. Suppl. No. 28LancelinLancelin - DongaraCrested Tern101-500RAOU-NRS Congreave, P. 1973-76LancelinLancelin - DongaraCrested Tern3Ford, J.R. Emu 64, 129-144 & 181-203LancelinLancelin - DongaraCrested Tern125RAOU-NRS Congreave, P. 1973-76LancelinLancelin - DongaraCrested Tern125RAOU-NRS Congreave, P. 1973-76Lancelin - DongaraCrested Tern125RAOU-NRS Congreave, P. 1973-76Lancelin - DongaraFairy Tern2Dunlop, N. November 1996Lancelin - DongaraFairy Tern2Dunlop, N. November 1996Lancelin - DongaraFairy Tern20Phillips, Nick & Dunlop, Nic. December, 2002	Lancelin	Lancelin - Dongara	Common Noddy		907	Dunlop, J.N. & Mitchell, D. Corella 25(1), 1-4
LancelinLancelin - DongaraCrested Tern11-100Abbott, I. 1978. Corella 2, 40-41LancelinLancelin - DongaraCrested Ternno estimateStorr, G.M. & Johnstone, R.E. 1988. Birds of the Swan Coastal Plain. Rec.West. Aust. Mus. Suppl. No. 28LancelinLancelin - DongaraCrested Tern101-500RAOU-NRS Congreave, P. 1973-76LancelinLancelin - DongaraCrested Tern3Ford, J.R. Emu 64, 129-144 & 181-203LancelinLancelin - DongaraCrested Tern125RAOU-NRS Congreave, P. 1973-76LancelinLancelin - DongaraFairy Tern2Dunlop, N. November 1996LancelinLancelin - DongaraFairy Tern20Phillips, Nick & Dunlop, Nic. December, 2002	Lancelin	Lancelin - Dongara	Crested Tern		262	Fuller, P.J., Burbidge, A.A. & Rolfe, J.R. November 1992
LancelinLancelin - DongaraCrested Tern11-100Abbott, I. 1978. Corella 2, 40-41LancelinLancelin - DongaraCrested Ternno estimateStorr, G.M. & Johnstone, R.E. 1988. Birds of the Swan Coastal Plain. Rec.West. Aust. Mus. Suppl. No. 28LancelinLancelin - DongaraCrested Tern101-500RAOU-NRS Congreave, P. 1973-76LancelinLancelin - DongaraCrested Tern3Ford, J.R. Emu 64, 129-144 & 181-203LancelinLancelin - DongaraCrested Tern125RAOU-NRS Congreave, P. 1973-76LancelinLancelin - DongaraCrested Tern125RAOU-NRS Congreave, P. 1973-76LancelinLancelin - DongaraFairy Tern2Dunlop, N. November 1996LancelinLancelin - DongaraFairy Tern20Phillips, Nick & Dunlop, Nic. December, 2002	Lancelin	Lancelin - Dongara	Crested Tern		128	Fuller,P.J. (unpublished - Lancelin-Dongara islands survey)
Lancelin         Lancelin - Dongara         Crested Tern         101-500         RAOU-NRS Congreave, P. 1973-76           Lancelin         Lancelin - Dongara         Crested Tern         3         Ford, J.R. Emu 64, 129-144, 8181-203           Lancelin         Lancelin - Dongara         Crested Tern         125         RAOU-NRS Congreave, P. 1973-76           Lancelin         Lancelin - Dongara         Fairy Tern         125         RAOU-NRS Congreave, P. 1973-76           Lancelin         Lancelin - Dongara         Fairy Tern         2         Dunlop, N. November 1996           Lancelin         Lancelin - Dongara         Fairy Tern         20         Phillips, Nick & Dunlop, Nic. December, 2002	Lancelin		Crested Tern	11-100		
Lancelin         Lancelin - Dongara         Crested Tern         101-500         RAOU-NRS Congreave, P. 1973-76           Lancelin         Lancelin - Dongara         Crested Tern         3         Ford, J.R. Emu 64, 129-144, 8181-203           Lancelin         Lancelin - Dongara         Crested Tern         125         RAOU-NRS Congreave, P. 1973-76           Lancelin         Lancelin - Dongara         Frainy Tern         125         RAOU-NRS Congreave, P. 1973-76           Lancelin         Lancelin - Dongara         Fairy Tern         2         Dunlop, N. November 1996           Lancelin         Lancelin - Dongara         Fairy Tern         20         Phillips, Nick & Dunlop, Nic. December, 2002	Lancelin	Lancelin - Dongara	Crested Tern	no estimate		Storr, G.M. & Johnstone, R.E. 1988. Birds of the Swan Coastal Plain. Rec.West. Aust. Mus. Suppl. No. 28
LancelinLancelin - DongaraCrested Tern3Ford, J.R. Emu 64, 129-144 & 181-203LancelinLancelin - DongaraCrested Tern125RAOU-NRS Congreave, P. 1973-76LancelinLancelin - DongaraFairy Tern2Dunlop, N. November 1996LancelinLancelin - DongaraFairy Tern20Phillips, Nick & Dunlop, Nic. December, 2002	Lancelin		Crested Tern	101-500		
Lancelin         Lancelin - Dongara         Crested Tern         125         RAOU-NRS Congreave, P. 1973-76           Lancelin         Lancelin - Dongara         Fairy Tern         2         Dunlop, N. November 1996           Lancelin         Lancelin - Dongara         Fairy Tern         20         Phillips, Nick & Dunlop, Nic. December, 2002						
Lancelin         Lancelin - Dongara         Fairy Tern         2         Dunlop, N. November 1996           Lancelin         Lancelin - Dongara         Fairy Tern         20         Phillips, Nick & Dunlop, Nic. December, 2002						
Lancelin Lancelin - Dongara Fairy Tern 20 Phillips, Nick & Dunlop, Nic. December, 2002			Fairy Tern			
		0		1		
Lancelin - Dongara Osprey 1 Fuller, P.J. (unpublished - Lancelin-Dongara islands survey)	Lancelin	•				
Lancelin Lancelin - Dongara Osprey 1 Storr, G.M. & Johnstone, R.E. 1988. Birds of the Swan Coastal Plain. Rec. West. Aust. Mus. Suppl. No. 28						
Lancelin Lancelin - Dongara Pacific Gull 1 Dunlop, N. 1997. Western Australian Bird Notes No. 81						, , ,
Lancelin Dongara Pacific Gull 1 Fuller, P.J. (unpublished - Lancelin-Dongara islands survey)				1		
Lancelin Lancelin - Dongara Pacific Gull no estimate Ford, J.R. Emu 64, 129-144 & 181-203				no estimate		
Lancelin Lancelin - Dongara Pacific Gull no estimate Abbott, I. 1978. Corella 2, 40-41	Lancelin		Pacific Gull	no estimate		, , ,
Lancelin Lancelin - Dongara Pied Oystercatcher no estimate Storr, G.M. & Johnstone, R.E. 1988. Birds of the Swan Coastal Plain. Rec. West. Aust. Mus. Suppl. No. 28						
Lancelin Lancelin - Dongara Pied Oystercatcher 2 Abbott, I. 1978. Corella 2, 40-41	Lancelin	•				

	ISLAND		GROUP	BIRD_NAME	ESTIMATE	NUMBER	REFTXT
Lancelin		Lancelin - [	Dongara	Pied Oystercatcher		1	Fuller,P.J. (unpublished - Lancelin-Dongara islands survey)
Lancelin		Lancelin - [		Pied Oystercatcher		1	Ford, J.R. Emu 64, 129-144 & 181-203
Lancelin		Lancelin - [	Dongara	Roseate Tern	no estimate		Storr, G.M. & Johnstone, R.E. 1988. Birds of the Swan Coastal Plain. Rec.West. Aust. Mus. Suppl. No. 28
Lancelin		Lancelin - [	Dongara	Roseate Tern	no estimate		Fuller,P.J. (unpublished - Lancelin-Dongara islands survey)
Lancelin		Lancelin - [	Dongara	Roseate Tern		40	Dunlop, J.N. 1979. West. Aust. Nat. 14, 118-119
Lancelin		Lancelin - [	Dongara	Roseate Tern	no estimate		Dunlop, J.N. & Wooller, R.D. 1990. Corella 14, 107-112
Lancelin		Lancelin - [	Dongara	Roseate Tern		13	RAOU-NRS Congreave, P. 1973-76
Lancelin		Lancelin - [	Dongara	Roseate Tern		282	RAOU-NRS Congreave, P. 1973-76
Lancelin		Lancelin - [	Dongara	Silver Gull	no estimate		Fuller,P.J. (unpublished - Lancelin-Dongara islands survey)
Lancelin		Lancelin - [	Dongara	Silver Gull	101-500		Fuller, P.J., Burbidge, A.A. & Rolfe, J.R. November 1992
Lancelin		Lancelin - [	Dongara	Silver Gull	no estimate		Abbott, I. 1978. Corella 2, 40-41
Lancelin		Lancelin - [	Dongara	Silver Gull	no estimate		Storr, G.M. & Johnstone, R.E. 1988. Birds of the Swan Coastal Plain. Rec.West. Aust. Mus. Suppl. No. 28
Lancelin		Lancelin - [	Dongara	Silver Gull	2-10		Rolfe, J.K. September 1993
Lancelin		Lancelin - [	Dongara	Silver Gull	11-100		Ford, J.R. Emu 64, 129-144 & 181-203
Lancelin		Lancelin - [	Dongara	Sooty Tern		4	Dunlop, J.N. & Mitchell, D. Corella 25(1), 1-4
Lancelin		Lancelin - [	Dongara	Sooty Tern		10	Dunlop, J.N. & Mitchell, D. Corella 25(1), 1-4
Lancelin		Lancelin - [	Dongara	Wedge-tailed Shearwater	no estimate		Fuller, P.J. & Rolfe, J.K. 15-18 March 1993
Lancelin		Lancelin - [	Dongara	Wedge-tailed Shearwater	no estimate		Storr, G.M. & Johnstone, R.E. 1988. Birds of the Swan Coastal Plain. Rec.West. Aust. Mus. Suppl. No. 28
Lancelin		Lancelin - [	Dongara	Wedge-tailed Shearwater	no estimate		Fuller, P.J., Burbidge, A.A. & Rolfe, J.R. November 1992
Lancelin		Lancelin - [	Dongara	Wedge-tailed Shearwater	no estimate		Abbott, I. 1978. Corella 2, 40-41
Lancelin		Lancelin - [	Dongara	Wedge-tailed Shearwater	no estimate		Fuller,P.J. (unpublished - Lancelin-Dongara islands survey)
Lancelin		Lancelin - [	Dongara	Wedge-tailed Shearwater	no estimate		Ford, J.R. Emu 64, 129-144 & 181-203
Lancelin		Lancelin - [	Dongara	White-faced Storm-Petrel	no estimate		Abbott, I. 1978. Corella 2, 40-41
Lancelin		Lancelin - [	Dongara	White-faced Storm-Petrel	1,000-10,000		Storr, G.M. & Johnstone, R.E. 1988. Birds of the Swan Coastal Plain. Rec.West. Aust. Mus. Suppl. No. 28
Lancelin		Lancelin - [	Dongara	White-faced Storm-Petrel		6	Ford, J.R. Emu 64, 129-144 & 181-203
Lancelin		Lancelin - [	Dongara	White-faced Storm-Petrel	501-1,000		Fuller, P.J., Burbidge, A.A. & Rolfe, J.R. November 1992
Lancelin		Lancelin - [	Dongara	White-faced Storm-Petrel	no estimate		Fuller,P.J. (unpublished - Lancelin-Dongara islands survey)
Large		Passage	-	Sooty Oystercatcher		1	Stanley, F. & Shields, A. October 1995
Lefebre	;	Shark Bay		Pied Cormorant	no estimate		Morris, K.D. 1983-1991, collated field notes
Legendre		Dampier Ar	rchipelago	Osprey	no estimate		Storr, G.M. 1984. Birds of the Pilbara region. Rec. West. Aust. Mus. Suppl. No. 16
Legendre		Dampier Ar	rchipelago	Osprey		1	Abbott, I. 1982. Corella 6, 119-122
Legendre		Dampier Ar	rchipelago	Osprey		1	Midgley.B & Pleiter.D. July 2000
Legendre		Dampier Ar	rchipelago	Osprey		1	Richardson.J.& Stanley.F. July 2000
Lesueur		Kimberley		Bridled Tern	no estimate		Abbott, I. 1979. Corella 3, 93-102
Lesueur		Kimberley		Bridled Tern		2	Bush, T.E. 1982. CALM file 016035F3512
Lesueur		Kimberley		Osprey		1	Abbott, I. 1982. Corella 6, 119-122
Lion		Archipelage	o of the Recherche	Black-faced Cormorant	no estimate		Serventy, D.L., Serventy, V.N & Warham, J. 1971. "Handbook of Australian Seabirds". A.H. and A.W. Reed, Adelaide
Lion		Archipelage	o of the Recherche	Black-faced Cormorant		50	Haberley, B. February and June 1992
Lion				Black-faced Cormorant		36	RAOU-NRS Bush, T.E. 1970
Lion		Archipelage	o of the Recherche	Little Shearwater	no estimate		Serventy, D.L., Serventy, V.N & Warham, J. 1971. "Handbook of Australian Seabirds". A.H. and A.W. Reed, Adelaide
Lion				White-faced Storm-Petrel	no estimate		Serventy, D.L., Serventy, V.N & Warham, J. 1971. "Handbook of Australian Seabirds". A.H. and A.W. Reed, Adelaide
Lipfert		Lancelin - [	Dongara	Caspian Tern		1	Ford, J.R. Emu 64, 129-144 & 181-203
Lipfert		Lancelin - [	Dongara	Caspian Tern	no estimate		Serventy, D.L., Serventy, V.N & Warham, J. 1971. "Handbook of Australian Seabirds". A.H. and A.W. Reed, Adelaide
Lipfert		Lancelin - [		Caspian Tern	no estimate		Fuller,P.J. (unpublished - Lancelin-Dongara islands survey)
Lipfert		Lancelin - [		Pied Cormorant	no estimate		Fuller,P.J. (unpublished - Lancelin-Dongara islands survey)
Lipfert		Lancelin - [	- J	Pied Cormorant	no estimate		Ford, J.R. Emu 64, 129-144 & 181-203
Lipfert		Lancelin - [		Pied Cormorant	no estimate		Serventy, D.L., Serventy, V.N & Warham, J. 1971. "Handbook of Australian Seabirds". A.H. and A.W. Reed, Adelaide
Lipfert		Lancelin - [		Silver Gull	no estimate		Fuller,P.J. (unpublished - Lancelin-Dongara islands survey)
Lipfert		Lancelin - [		Silver Gull	no estimate		Serventy, D.L., Serventy, V.N & Warham, J. 1971. "Handbook of Australian Seabirds". A.H. and A.W. Reed, Adelaide
Lipfert		Lancelin - [	Dongara	Silver Gull		15	Ford, J.R. Emu 64, 129-144 & 181-203

LinieParthBrinde TomBrinde	ISLAND	GROUP	BIRD_NAME	ESTIMATE	NUMBER	REFTXT
Lille Rocky         Mangave         Australas Polican         no estimate         Sion, "C.M. 1984 into of the Pitkar aregon, Rev. Weat. Autu. Mas. Suppl. No. 16           Lille Rocky         Mangrove         Mardave         Brode Tom         no estimate         Tropay, A.S. Tropay, S.R. of Suph. Pitkara Sopher. Neut. Neut. Mas. Suppl. No. 16           Lille Rocky         Margarove         Brode Tom         no estimate         Tropay, A.S. Tropay, S.R. of Suph. Neutron. Neut. Neut. Adv. Neut. Adv	Little	Perth	Bridled Tern	no estimate		Serventy, D.L., Serventy, V.N & Warham, J. 1971. "Handbook of Australian Seabirds". A.H. and A.W. Reed, Adelaide
Little Roxy         Mangrove         Ausdanian Polican         no estimate         Servery, U.A. Sworty, V.A. Warbarn, J. 1971. "Handbook of Australian Sexbirds", A.H. and A.W. Road, Adelaide           Little Roxy         Pilasa         Wodge-linitd Sexortants         no estimate         Servery, U.A. Sworts, A.S. Traya, S.R. To, Sont Pager, Y.N. Netta, Adal, Mas, Suppi, No. 16           Locker         Pilasa         Wodge-linitd Sexortants         no estimate         Server, U.A. Sworts, A.M. Warbarn, J. 1971. "Handbook of Australian Sexortants", A.H. and A.W. Roed, Adelaide           Long (Passage Group)         Passage         Cassage         Not Secortants         Servery, D.L. Servery, V.M. Marbarn, J. 1971. "Handbook of Australian Sexortants", A.H. and A.W. Roed, Adelaide           Long (Passage Group)         Passage         Cassage         Not Secortants	Little	Perth	Bridled Tern		6	Pobar, G. visit 26 February 1987
Little Fochy         Manguose         Integra, S. R. A. South Proper - North Hendl OI Field Project           Locker         Pilbara         Wedge-tailed Sharavare no seimate         Sour, G. M. 1984, Brids of the Pilbara region. North Markan, J. 1997, Handbook of Austalian Saabids", A.H. and A.W. Reed, Adelaide           Locker         Pilbara         Wedge-tailed Sharavare no seimate         Incompression of the Pilbara region. North Markan, J. 1997, Handbook of Austalian Saabids", A.H. and A.W. Reed, Adelaide           Long (Passage Group)         Passage         Pilbara         no seimate         Incompression of the Pilbara region. North Markan, J. 1997, Handbook of Austalian Saabids", A.H. and A.W. Reed, Adelaide           Long (Passage Group)         Passage         Passage Group)         Passage         North Markan, J. 1997, Handbook of Austalian Saabids", A.H. and A.W. Reed, Adelaide           Long (Passage Group)         Passage         Passage Group)         Passage         North M.H. Belland Bankan, F.A. Shields, A.D. Cohcher 1985           Long (Passage Group)         Passage         Passage Group)         Passage Group         North Shields Bankan, F.A. Shields, A.D. Cohcher 1985           Long (Passage Group)         Passage         Passage Group         Passage Group         North Shields Bankange N.           Long (Passage Group)         Passage Group         Passage Group         Passage Group         Passage Group         Passage Group           Lo	Little Rocky	Mangrove	Australian Pelican	no estimate		Storr, G.M. 1984. Birds of the Pilbara region. Rec. West. Aust. Mus. Suppl. No. 16
Locker         Pitkörn         Wedge-tailed Shearvattr         Inc. Rest         Storr, G.M. Stagk. Bins of the Pitkan region. Rec. Wed. Aust. Mus. Suppl. No. 16           Locker         Pitkan         Wedge-tailed Shearvattr         Inc. Storr, G.M. Stagk. Bins of the Pitkan region. Rec. Wed. Aust. Mus. Suppl. No. 16           Locker         Pitkan         Wedge-tailed Shearvattr         Inc. Storr, G.M. Stagk. Bins of the Pitkan region. Rec. Wed. Aust. Mus. Suppl. No. 16           Long (Passage Group)         Passage         Lossof Cast. Jun. 2700         Pendoly, K.L. & Fitgardack. Jul. 2700           Long (Passage Group)         Passage         Nase Origin Land. Storr, G.M. 1984. Bind of the Pitkan region. Rec. Wed. Aust. Mus. Suppl. No. 16           Long (Passage Group)         Passage         Wedge-tailed Shearvattr         no estimate         I.Serr, G.M. 1984. Bind of the Pitkan region. Rec. Wed. Aust. Mus. Suppl. No. 16           Long (Recherche)         Archipelago of In Recherche         Recherche Stage. Sorr, G.M. 1984. Bind of the Pitkan region. Rec. Wed. Aust. Mus. Suppl. No. 16           Long (Recherche)         Archipelago of In Recherche         Recherche Stage. Sorr, G.M. 1984. Bind of the Pitkan rug. J.N. 14 Must. Mus. Suppl. No. 16           Long (Recherche)         Archipelago of In Recherche         Recherche Stage. Sorr, G.M. 1984. Bind of Stage. Sorr, G.M. 1986. Bind Stage. Sorr, G.M. 1986. Bind Stage. Sorr, G.M. 1986. Bind Stage. Sorr, G.M. 1986	Little Rocky	Mangrove	Australian Pelican	no estimate		Serventy, D.L., Serventy, V.N & Warham, J. 1971. "Handbook of Australian Seabirds". A.H. and A.W. Reed, Adelaide
Locker         Piban         Weige-laided Sharavett         1000-10,000         Weiters Hinding Cope. Lit. Environmental Review, December 1980           Long (Passage Group)         Passage         Casgin Term         Image Sharavett         Normal Scalarset           Long (Passage Group)         Passage         Lesser Created Term         Image Sharavet         Normal Scalarset           Long (Passage Group)         Passage         Head Created Term         Image Sharavet         Normal Scalarset           Long (Passage Group)         Passage         Mord Created Term         Normal Scalarset         Normal Scalarset           Long (Passage Group)         Passage         Mord Scalarset         Normal Scalarset         Normal Scalarset           Long (Rocherche)         Archpelago of the Rocherche         Flesh-Yooted Searavet         Normal Scalarset         Normal Scalarset           Long (Rocherche)         Archpelago of the Rocherche         Flesh-Yooted Searavet         Normal Scalarset         Normal Scalarset           Lorraine         Archpelago of the Rocherche         Flesh-Yooted Searavet         Normal Scalarset         Normal Scalarset           Lorraine         Archpelago of the Rocherche         Elsein Term         Normal Scalarset         Normal Scalarset           Long (Rocherche)         Archpelago of the Rocherche         Elsein Term	Little Rocky	Mangrove	Bridled Tern	no estimate		Tingay, A. & Tingay, S.R. n.d. South Pepper - North Herald Oil Field Project
Dokar         Pibara         Weig-sailed Shearwar         no estimate         No         Servery, V.M. & Warham, J. 197. "Handbook of Australian Seabind". A.H. and A.W. Reed, Adelaide           Long (Passage Group)         Passage         Loss of Cristed Term         no estimate         Pendoley, K.L. & Fitzpainck. J. July 2000           Long (Passage Group)         Passage         Pendoley, K.L. & Fitzpainck. J. July 2000         Pendoley, K.L. & Fitzpainck. J. July 2000           Long (Passage Group)         Passage         Weitz-Political Seabing, F.R. & Shelda, A. Caccher 1060         Server, M.Y. & Marham, J. 197. "Handbook of Australian Sappl. No. 16           Long (Passage Group)         Passage         Weitz-Political Seabing, F.R. & Shelda, S. Caccher 1060         No. 61           Long (Rocherche)         Archpelago of the Rocherche         Reinhort Seabing, F.R. & Shelda, S. 20         No. 61           Long (Rocherche)         Archpelago of the Rocherche         Reinhort Seabing, F.R. & Shelda, S. 23         No. 1991           Lorarise         Archpelago of the Rocherche         Reinhort Seabing, F.B. Shelda, S. 23         No. 1991           Lorarise         Archpelago of the Rocherche         Reinhort Seabing, F.B. Shelda, S. 23         No. 1991           Lorarise         Archpelago of the Rocherche         Reinhort Seabing, F.B. Shelda, S. 23         No. 1991           Lorarise         Archpelago of the Rocherche	Locker	Pilbara	Wedge-tailed Shearwater	no estimate		Storr, G.M. 1984. Birds of the Pilbara region. Rec. West. Aust. Mus. Suppl. No. 16
Long (Passage Group)         Passage         Cargian Tam         1         Pendoly, KL & Flizpanick J. July 2000           Long (Passage Group)         Passage         Pled Oystreatcher         1         Stanto, KL & Flizpanick J. July 2000           Long (Passage Group)         Passage         Ster G M. 1984. Ends of the Pibaura region. Rec. West. Aust. Mus. Suppl. No. 16           Long (Passage Group)         Passage         Widge-tailed Sharawater no estimate         Storr G M. 1984. Ends of the Pibaura region. Rec. West. Aust. Mus. Suppl. No. 16           Long (Recherche)         Archpelago of the Recherche         Fleis-Noted Sharawater no estimate         Storr G M. 1984. Ends of the Pibaura region. Rec. West. Aust. Mus. Suppl. No. 16           Long (Recherche)         Archpelago of the Recherche         Fleis-Noted Sharawater no estimate         Lane, S. 6. 1981. Contila 6, 53           Long (Recherche)         Archpelago of the Recherche         Caspian Tam         1         RADUMYNAL           Lorariae         Archpelago of the Recherche         Lifte Penguin         no estimate         Lane, S. G 1981. Contila 6, 53           Lorariae         Archpelago of the Recherche         Lifte Penguin         no estimate         Lane, S. G 1981. Contila 6, 53           Lorariae         Archpelago of the Recherche         With Faced Starm Pereit         LOO-10000         RADUMYNES Naw, 1983           Lorariae <td< td=""><td>Locker</td><td>Pilbara</td><td>Wedge-tailed Shearwater</td><td>1,000-10,000</td><td></td><td>Western Mining Corp. Ltd. Environmental Review, December 1990</td></td<>	Locker	Pilbara	Wedge-tailed Shearwater	1,000-10,000		Western Mining Corp. Ltd. Environmental Review, December 1990
Long (Passage Group)         Passage         Lesser Created Tem         no estimate         Pendotypy (L. & Figpatrick) July 2000           Long (Passage Group)         Passage         Nicer Gul         no estimate         Stanity, F. & Shields, A. Cottoel 1995           Long (Passage Group)         Passage         Nicer Gul         Nor estimate         Stor, G. M. 1994. Birds of the Pibara region. Rev. West. Aust. Mus. Suppl. No. 16           Long (Passage Group)         Passage         Nicer Gul Sharawate         no estimate         Stor, G. M. 1994. Birds of the Pibara region. Rev. West. Aust. Mus. Suppl. No. 16           Long (Rechards)         Antipelago of the Recherche         Tempelado Sharawate         no estimate         Serventy, D. L. Sorventy, V. L. Sorventy, V. H. Sor	Locker	Pilbara	Wedge-tailed Shearwater	no estimate		Serventy, D.L., Serventy, V.N & Warham, J. 1971. "Handbook of Australian Seabirds". A.H. and A.W. Reed, Adelaide
Long (Passage Group)         Passage         Pied Oystercatter         Image: Passage         Pied Oystercatter         Pied Oystercatter         Stor, G.M. 1984, Birds of the Pibbar region. Rev. West. Aust. Mus. Suppl. No. 16           Long (Passage Group)         Passage         Wedge-tailed Shearware         no estimate         Stor, G.M. 1984, Birds of the Pibbar region. Rev. West. Aust. Mus. Suppl. No. 16           Long (Restarche)         Archipelago of the Recherche         Fiels-fooded Shearware         no estimate         Serverity, V.N. & Warham, J. 1971. Handbook of Australian Seabrids", A.H. and A.W. Reed, Adelaide           Long (Recherche)         Archipelago of the Recherche         Fiels-foode Shearware         no estimate         Lane, S.G. 1981. Corella, G. 33           Lorariae         Archipelago of the Recherche         Diaine fram         no estimate         I         Lane, S.G. 1981. Corella, G. 33           Lorariae         Archipelago of the Recherche         Diaine fram         No estimate         I         Lane, S.G. 1981. Corella, G. 33           Lorariae         Archipelago of the Recherche         Nichelago of	Long (Passage Group)	Passage	Caspian Tern		1	Pendoley.K.L & Fitzpatrick.J. July 2000
Long (Passage Group)         Passage         Wedg-stated Sharaverson         Storr, G.M. 1984. Birds of the Pilbara region. Rec. West. Aust. Mas. Suppl. No. 16           Long (Passage Group)         Passage         White-belied Seat-State         Storr, G.M. 1984. Birds of the Pilbara region. Rec. West. Aust. Mas. Suppl. No. 16           Long (Recherche)         Archipelago of the Recherche         Feat-Incode Sharaverson         no estimate         Storr, G.M. 1984. Birds of the Pilbara region. Rec. West. Aust. Mas. Suppl. No. 16           Long (Recherche)         Archipelago of the Recherche         Feat-Incode Sharaverson         no estimate         Storrext. VJ. NJ. Warham, J. 1971. 'Handbook of Australian Seabirds', A.H. and A.W. Reed, Adelaide           Lorane         Archipelago of the Recherche         Heinbelago et the Recherche         No. estimate         Lange         Storrext. VJ. NJ. NJ. NJ. NJ. NJ. NJ. NJ. NJ. NJ. N	Long (Passage Group)	Passage	Lesser Crested Tern	no estimate		Pendoley.K.L & Fitzpatrick.J. July 2000
Long (Passage Group)         Passage         Wedge-tailed Shaewater         no estimate         GS (SM 1984, Birds of the Pilibara region, Rec. West, Aust, Mus, Suppl. No. 16           Long (Recherche)         Archipelago of the Recherche         Flein-footed Shaewater         no estimate         Serventy, D.L. Serventy, V.N & Warham, J. 1971. 'Handbook of Australian Seabirds', A.H. and A.W. Reed, Adelaide           Long (Recherche)         Archipelago of the Recherche         Serventy, D.L. Serventy, V.N & Warham, J. 1971. 'Handbook of Australian Seabirds', A.H. and A.W. Reed, Adelaide           Loranie         Archipelago of the Recherche         Sagin Tern         Ine. S.G. 1981. Correlle 6, 53           Loranie         Archipelago of the Recherche         Sagin Tern         Ine. S.G. 1981. Correlle 6, 53           Loranie         Archipelago of the Recherche         Sonty Oystercather         Iner. S.G. 1981. Correlle 6, 53           Loranie         Archipelago of the Recherche         Sonty Oystercather         Iner. S.G. 1981. Correlle 6, 53           Loranie         Archipelago of the Recherche         White-faced Storm-Perrel         1.000-10.000         Inage, S.R. 1981. Correlle 6, 53           Loranie         Archipelago of the Recherche         White-faced Storm-Perrel         1.000-10.000         Inage, S.R. 1981. Correlle 6, 53           Loranie         Archipelago of the Recherche         White-faced Storm-Perrel         1.000-10.000         In	Long (Passage Group)	Passage	Pied Oystercatcher			
Long (Passage Group)         Passage         Wedge-tailed Shaewater         no estimate         GS (SM 1984, Birds of the Pilibara region, Rec. West, Aust, Mus, Suppl. No. 16           Long (Recherche)         Archipelago of the Recherche         Flein-footed Shaewater         no estimate         Serventy, D.L. Serventy, V.N & Warham, J. 1971. 'Handbook of Australian Seabirds', A.H. and A.W. Reed, Adelaide           Long (Recherche)         Archipelago of the Recherche         Serventy, D.L. Serventy, V.N & Warham, J. 1971. 'Handbook of Australian Seabirds', A.H. and A.W. Reed, Adelaide           Loranie         Archipelago of the Recherche         Sagin Tern         Ine. S.G. 1981. Correlle 6, 53           Loranie         Archipelago of the Recherche         Sagin Tern         Ine. S.G. 1981. Correlle 6, 53           Loranie         Archipelago of the Recherche         Sonty Oystercather         Iner. S.G. 1981. Correlle 6, 53           Loranie         Archipelago of the Recherche         Sonty Oystercather         Iner. S.G. 1981. Correlle 6, 53           Loranie         Archipelago of the Recherche         White-faced Storm-Perrel         1.000-10.000         Inage, S.R. 1981. Correlle 6, 53           Loranie         Archipelago of the Recherche         White-faced Storm-Perrel         1.000-10.000         Inage, S.R. 1981. Correlle 6, 53           Loranie         Archipelago of the Recherche         White-faced Storm-Perrel         1.000-10.000         In	Long (Passage Group)	Passage	Silver Gull	no estimate		Storr, G.M. 1984. Birds of the Pilbara region. Rec. West. Aust. Mus. Suppl. No. 16
Long (Recharche)       Archipelago of the Recherche       Field-Noced Shearwater       no estimate         Long (Recharche)       Archipelago of the Recherche       Caspian Ten       no estimate         Lorraine       Archipelago of the Recherche       Caspian Ten       no estimate         Lorraine       Archipelago of the Recherche       Caspian Ten       1       Lane, S.G. 1981. Corella 6, 53         Lorraine       Archipelago of the Recherche       Lifte Penguin       no estimate       1       RAOLINKS Daw, A 1983         Lorraine       Archipelago of the Recherche       Lifte Penguin       no estimate       1       RAOLINKS Daw, A 1983         Lorraine       Archipelago of the Recherche       Peniclic Guli       1       1       RAOLINKS Daw, A 1983         Lorraine       Archipelago of the Recherche       White-faced Storm-Petre 1       1,000.1000       Lane, S.G. 1981. Corella 6, 53         Lorraine       Archipelago of the Recherche       White-faced Storm-Petre 1       1,000.1000       Lane, S.G. 1981. Corella 6, 53         Lorraine       Archipelago of the Recherche       White-faced Storm-Petre 1       1,000.1000       Lane, S.G. 1981. Corella 6, 53         Lorraine       Archipelago of the Recherche       White-faced Storm-Petre 1       1,000.1000       Lane, S.G. 1981. Corella 6, 53         Lorraine </td <td>Long (Passage Group)</td> <td>Passage</td> <td>Wedge-tailed Shearwater</td> <td>no estimate</td> <td></td> <td></td>	Long (Passage Group)	Passage	Wedge-tailed Shearwater	no estimate		
Long (Rocherche)Archipelago of the RechercheFleeh-houdd Shearwaterno seitnateLane, S.G. 1982. Corelia 6, 37-39LorraineArchipelago of the RechercheCaspian Tern1Lane, S.G. 1982. Corelia 6, 53LorraineArchipelago of the RechercheLittle Penguinno seitnateRAOU-NKS Daw, A. 1983LorraineArchipelago of the RechercheLittle Penguinno seitnateRAOU-NKS Daw, A. 1983LorraineArchipelago of the RechercheBroin Gin Gull1Lane, S.G. 1982. Corelia 6, 53LorraineArchipelago of the RechercheSony Oystercatcher1Lane, S.G. 1981. Corelia 6, 53LorraineArchipelago of the RechercheWhite-faced Storm-Petrel1,000-10.000RAOU-NKS Daw, A. 1983LorraineArchipelago of the RechercheWhite-faced Storm-Petrel1,000-10.000RAOU-NKS Daw, A. 1983LowKosksAdminialy GulfBridled Tern11-100Coate, K. May 1995. Dec 1997Low RocksAdminialy GulfBridled Ternno estimateSarventy, D.L., Serventy, V.N. & Warham, J. 1971. "Handbook of Australian Seabirds". A.H. and A.W. Reed, AdelaideLow RocksAdminialy GulfCrested Ternno estimateBurbidge, A.A. 1974.Low RocksAdminialy GulfCrested Ternno estimateBurbidge, A.A. 1974.Low RocksAdminialy GulfCrested Ternca 200Done, C. May 1997.Low RocksAdminialy GulfCrested Ternca 200Done, C. May 1997.Low RocksAdminialy GulfCrested Ternca 200Done,	Long (Passage Group)	Passage	White-bellied Sea-Eagle		1	Pendoley.K.L & Fitzpatrick.J. July 2000
Lorraine         Archipelago of the Recherche         Caspian Tem         I         Lane, S.G. 1981. Corelia 6, 53           Lorraine         Archipelago of the Recherche         Little Penguin         no estimate         Lane, S.G. 1981. Corelia 6, 53           Lorraine         Archipelago of the Recherche         Little Penguin         no estimate         Lane, S.G. 1981. Corelia 6, 53           Lorraine         Archipelago of the Recherche         Pacific Guil         1         RAOL/NRS Daw, A 1983.           Lorraine         Archipelago of the Recherche         Volte-Jacod Storm-Petrel         1.000-10.000         RAOL/NRS Daw, A 1983.           Lorraine         Archipelago of the Recherche         Withe-Jacod Storm-Petrel         1.000-10.000         Lane, S.G. 1981. Corelia 6, 53           Low         Archipelago of the Recherche         Withe-Jacod Storm-Petrel         1.000-10.000         Lane, S.G. 1981. Corelia 6, 53           Low         Admiraly Guil         Brieled Tem         100         Code K, May 1995. Dec 1997         Doma, C. May 1997.           Low Rocks         Admiraly Guil         Brieled Tem         no estimate         Serviciny, U. N. Wardama, J. 1971. "Handbook of Australian Seabirds", A.H. and A.W. Reed, Adelaide           Low Rocks         Admiraly Guil         Creased Tem         no estimate         Burbidge, A.A. 1971.           Low Rocks <td>Long (Recherche)</td> <td>Archipelago of the Recherche</td> <td>Flesh-footed Shearwater</td> <td>no estimate</td> <td></td> <td>Serventy, D.L., Serventy, V.N &amp; Warham, J. 1971. "Handbook of Australian Seabirds". A.H. and A.W. Reed, Adelaide</td>	Long (Recherche)	Archipelago of the Recherche	Flesh-footed Shearwater	no estimate		Serventy, D.L., Serventy, V.N & Warham, J. 1971. "Handbook of Australian Seabirds". A.H. and A.W. Reed, Adelaide
LorraineArchipelago of the RechercheCaspian TemInRAUL-WRS Daw, A. 1983LorraineArchipelago of the RechercheLittle Penguinno estimateI. Lane, SG. 1981. Corella 6, 53LorraineArchipelago of the RechercheBoolf Gull1Lane, SG. 1981. Corella 6, 53LorraineArchipelago of the RechercheWhite-Faced Storm-Petrel1,000-10,000RAUL-WRS Daw, A. 1983LorraineArchipelago of the RechercheWhite-Faced Storm-Petrel1,000-10,000RAUL-WRS Daw, A. 1983LorraineArchipelago of the RechercheWhite-Faced Storm-Petrel1,000-10,000Lane, SG. 1981. Corella 6, 53LowArchipelago of the RechercheWhite-Faced Storm-Petrel1,000-10,000Lane, SG. 1981. Corella 6, 53LowAdmiralty GulfBridled Tem210Done, C. May 1997Low RocksAdmiralty GulfBridled Tem11-00Coate, K. May 1995Low RocksAdmiralty GulfCrested Temno estimateServenty, U.N.& Warham, J. 1971. "Handbook of Australian Seabirds". A.H. and A.W. Reed, AdelaideLow RocksAdmiralty GulfCrested Temno estimateServenty, U.N.& Warham, J. 1971. "Handbook of Australian Seabirds". A.H. and A.W. Reed, AdelaideLow RocksAdmiralty GulfCrested Temno estimateGa 000Coate, K. May 1995Low RocksAdmiralty GulfCrested Temca 200Done, C. May 1997Low RocksAdmiralty GulfPied Corrorantca 200Done, C. May 1997Low RocksAdmiralty GulfPied Corrorantca 200	Long (Recherche)	Archipelago of the Recherche	Flesh-footed Shearwater	no estimate		Lane, S.G. 1982. Corella 6, 37-39
Lorraine         Archpelago of the Recherche         Little Penguin         no estimate         Lane, S.G. 1981, Corella 6, S3           Lorraine         Archpelago of the Recherche         Panfic Gull         1         RACUL-NRS Daw, A 1983           Lorraine         Archpelago of the Recherche         Soudy Opstercitcher         1         RACUL-NRS Daw, A 1983           Lorraine         Archpelago of the Recherche         White-faced Storm-Petterl         1000-10000         RACUL-NRS Daw, A 1983           Lorraine         Archpelago of the Recherche         White-faced Storm-Petterl         1000-10000         RACUL-NRS Daw, A 1983           Low         Archpelago of the Recherche         White-faced Storm-Petterl         1000-10000         Case, K.May 1995-Dec 1997           Low Rocks         Admiralty Gulf         Bridiel Tern         10-100         Coate, K.May 1995-Dec 1997           Low Rocks         Admiralty Gulf         Crested Tern         no estimate         Smith, LA et al 1978. Wildl. Res. Bull. W.A.No. 7           Low Rocks         Admiralty Gulf         Crested Tern         no estimate         Ca 300         Wilting.T. August 1999           Low Rocks         Admiralty Gulf         Crested Tern         no estimate         Ca 300         Wilting.T. August 1995           Low Rocks         Admiralty Gulf         Crested Tern	Lorraine	Archipelago of the Recherche	Caspian Tern		1	Lane, S.G. 1981. Corella 6, 53
LorraineArchipelago of the RechercheLittle Pengjuin1RAQU-NRS Daw, A. 1983LorraineArchipelago of the RechercheSonby Oxystercatcher1RAQU-NRS Daw, A. 1983LorraineArchipelago of the RechercheSonby Oxystercatcher1RAQU-NRS Daw, A. 1983LorraineArchipelago of the RechercheSonby Oxystercatcher1RAQU-NRS Daw, A. 1983LorraineArchipelago of the RechercheWhite-faced Storm-Petrel1,000-10,000Lane, S. G. 1981. Corella 6, 53LowAustralian Pelican11-100Tingay, A. 8. Tingay, S. R. nd. South Pepper - North Heral Oll Field ProjectLow RocksAdmiralty GulfBrided Tern1-100Coate, K. May 1987Low RocksAdmiralty GulfBrided Ternno estimateServenty, D.L. Serventy, V.N. & Warham, J. 1971. "Handbook of Australian Seabirds". A.H. and A.W. Reed, AdelaideLow RocksAdmiralty GulfCrested Ternno estimateServenty, D.L. Serventy, V.N. & Warham, J. 1971. "Handbook of Australian Seabirds". A.H. and A.W. Reed, AdelaideLow RocksAdmiralty GulfCrested Ternno estimateServenty, D.L. Serventy, V.N. & Warham, J. 1971. "Handbook of Australian Seabirds". A.H. and A.W. Reed, AdelaideLow RocksAdmiralty GulfCrested Ternno estimateServenty, D.L. Serventy, V.N. & Warham, J. 1971. "Handbook of Australian Seabirds". A.H. and A.W. Reed, AdelaideLow RocksAdmiralty GulfLesser Crested Tern6300Coate, K.M. My 1985 - Dec 1997Low RocksAdmiralty GulfDetes Sont May 1997Coate, K.M. My 1985 - Dec 1997<	Lorraine	Archipelago of the Recherche	Caspian Tern		1	RAOU-NRS Daw, A. 1983
LorraineArchipelago of the RecherchePacific QuilILane, S.G. 1981. Corelia 6, 53LorraineArchipelago of the RechercheWhite-faced Storm-Petrel1,000-10,000RAOL-NRS Daw, A. 1983LorraineArchipelago of the RechercheWhite-faced Storm-Petrel1,000-10,000RAOL-NRS Daw, A. 1983LowAutrialian Pelican11-100Tingay, S.R. nd. South Pepper - North Heraid Oil Field ProjectLow RocksAdmirally GuilBridled Tern11-100Coate, K. May 1995Low RocksAdmirally GuilBridled Ternno estimateServerty, D.N. & Warham, J. 1971. "Handbook of Australian Seabirds". A.H. and A.W. Reed, AdelaideLow RocksAdmirally GuilCrested Ternno estimateServerty, D.N. & Warham, J. 1971. "Handbook of Australian Seabirds". A.H. and A.W. Reed, AdelaideLow RocksAdmirally GuilCrested Ternno estimateServerty, D.N. & Warham, J. 1971. "Handbook of Australian Seabirds". A.H. and A.W. Reed, AdelaideLow RocksAdmirally GuilCrested Ternno estimateServerty, D.N. & Warham, J. 1971. "Handbook of Australian Seabirds". A.H. and A.W. Reed, AdelaideLow RocksAdmirally GuilCrested Ternno estimateServerty, D.N. & Warham, J. 1971. "Handbook of Australian Seabirds". A.H. and A.W. Reed, AdelaideLow RocksAdmirally GuilCrested Ternno estimateCasto, K. May 1995Low RocksAdmirally GuilLesser Crested Ternca 200Coate, K. May 1995Low RocksAdmirally GuilPied Cornorantca 200Done, C. May 1997Low RocksA	Lorraine	Archipelago of the Recherche	Little Penguin	no estimate		Lane, S.G. 1981. Corella 6, 53
LorraineArchipelago of the RechercheSody Oystercatcher1RAOL-NRS Daw, A. 1983LorraineArchipelago of the RechercheWhite-Jaced Storm-Perel1,000-10,000Lane, S.G. 1981. Corella 6, 53LorraineArchipelago of the RechercheWhite-Jaced Storm-Perel1,000-10,000Lane, S.G. 1981. Corella 6, 53LowAustralian Pelacian11-100Done, C. May 1987Low RocksAdmirally GuifBridled Tern2-10Done, C. May 1987.Low RocksAdmirally GuifBridled Ternno estimateServenty, D.L., Serventy, V.N & Warham, J. 1971. 'Handbook of Australian Seabirds'. A.H. and A.W. Reed, AdelaideLow RocksAdmirally GuifCrested Ternno estimateServenty, D.L., Serventy, V.N & Warham, J. 1971. 'Handbook of Australian Seabirds'. A.H. and A.W. Reed, AdelaideLow RocksAdmirally GuifCrested Ternno estimateSorten, L.A. et al. 1972. Wildl. Res. Bull. W.A. No. 7Low RocksAdmirally GuifCrested Ternno estimateBurbidge, A.A. 1971Low RocksAdmirally GuifCrested Ternea 300Coate, K. May 1995 - De 1997Low RocksAdmirally GuifLesser Crested Tern62 000Coate, K. May 1995 - De 1997Low RocksAdmirally GuifLesser Crested Tern62 000Coate, K. May 1995 - De 1997Low RocksAdmirally GuifLesser Crested Tern62 000Coate, K. May 1995 - De 1997Low RocksAdmirally GuifPied Cormorantno estimateServenty, D.L., Serventy, V.N & Warham, J. 1971. 'Handbook of Australian Seabirds'. A.H. and A.	Lorraine	Archipelago of the Recherche	Little Penguin		1	RAOU-NRS Daw, A. 1983
LorraineArchipelago of the RechercheWinie-faced Stom-Petrel1.000-10,000RAQU-NRS Daw, A. 1983LorraineArchipelago of the RechercheWinie-faced Stom-Petrel1.000-10,000Lane, S.G. 1981, Correlle 6, 53Low RocksAdmirally GulfBridled Tem2-10Done, C. May 1997Low RocksAdmirally GulfBridled Tem11-100Coate, K. May 1995. Dec 1997Low RocksAdmirally GulfBridled Temno estimateServenty, D.L, Serventy, V.N & Warham, J. 1971. 'Handbook of Australian Seabirds'. A.H. and A.W. Reed, AdelaideLow RocksAdmirally GulfCrested Ternno estimateSmith, L.A. et al. 1978. Wildl. Res. Bull. W.A. No. 7Low RocksAdmirally GulfCrested Ternno estimateBurbidge, A.A. 1971Low RocksAdmirally GulfCrested Ternca 350Done, C. May 1997Low RocksAdmirally GulfCrested Ternca 3000Willing.T. August 1999Low RocksAdmirally GulfCrested Ternca 2000Coate, K. May 1995. Dec 1997Low RocksAdmirally GulfLesser Crested Ternca 200Done, C. May 1997Low RocksAdmirally GulfLesser Crested Ternca 200Done, C. May 1997.Low RocksAdmirally GulfLesser Crested Ternca 200Done, C. May 1997.Low RocksAdmirally GulfPied Cornorantca 200Done, C. May 1997.Low RocksAdmirally GulfPied Cornorantca 200Done, C. May 1997.Low RocksAdmirally GulfPied Cornorantca 200 </td <td>Lorraine</td> <td>Archipelago of the Recherche</td> <td>Pacific Gull</td> <td></td> <td>1</td> <td>Lane, S.G. 1981. Corella 6, 53</td>	Lorraine	Archipelago of the Recherche	Pacific Gull		1	Lane, S.G. 1981. Corella 6, 53
LoraineArchipelage of the RechercheWhite-faced Storm-Petrel1,000-10,000Lane, S.G. 1881. Correlia 6, 53LowAustralian Pelican11-100Tingay, A. & Tingay, S.R. n.d. South Peper - North Heral Oli Field ProjectLow RocksAdmiralty GulfBridled Tern2.10Done, C. May 1997.Low RocksAdmiralty GulfBridled Ternno estimateServenty, V.N. & Warham, J. 1971. "Handbook of Australian Seabirds". A.H. and A.W. Reed, AdelaideLow RocksAdmiralty GulfCrested Ternno estimateServenty, V.L., Serventy, V.N. & Warham, J. 1971. "Handbook of Australian Seabirds". A.H. and A.W. Reed, AdelaideLow RocksAdmiralty GulfCrested Ternno estimateSmith, L.A. et al. 1978. Wildl. Res. Bull. W.A. No. 7Low RocksAdmiralty GulfCrested Ternno estimateBurbidge, A.A. 1971Low RocksAdmiralty GulfCrested Ternca 300Willing, T. August 1999Low RocksAdmiralty GulfCrested Ternca 2300Coate, K. May 1995. Dec 1997Low RocksAdmiralty GulfLesser Crested Ternca 250Coate, K. May 1995. Dec 1997Low RocksAdmiralty GulfPied Cornorantca 250Coate, K. May 1995. Dec 1997Low RocksAdmiralty GulfPied Cornorantca 250Done, C. May 1997Low RocksAdmiralty GulfPied Cornorantca 250Done, C. May 1997Low RocksAdmiralty GulfRoseat Ternca 260Done, C. May 1997Low RocksAdmiralty GulfRoseat Ternca 2600Done, C. May 1997	Lorraine	Archipelago of the Recherche	Sooty Oystercatcher		1	RAOU-NRS Daw, A. 1983
LowAdmirally GuifHitolianH1:100Tingay, A. & Tingay, S. R. n.d. South Pepper - North Herald Oil Field ProjectLow RocksAdmirally GuifBridled Tem2-10Done, C. May 1995Low RocksAdmirally GuifBridled Tem11:100Coate, K. May 1995 - Dec 1997Low RocksAdmirally GuifCrested Ternno estimateServenty, D.L., Serventy, V.N.& Warham, J. 1971. "Handbook of Australian Seabirds". A.H. and A.W. Reed, AdelaideLow RocksAdmirally GuifCrested Ternno estimateSmith, L.A. et al. 1978. Wildl. Res. Bull. W.A. No. 7Low RocksAdmirally GuifCrested Ternno estimateSmith, L.A. et al. 1978. Wildl. Res. Bull. W.A. No. 7Low RocksAdmirally GuifCrested Ternno estimateButbloge, A.A. 1971Low RocksAdmirally GuifCrested Ternno estimateButbloge, A.A. 1971Low RocksAdmirally GuifCrested Ternce 3000Willing, T. August 1999Low RocksAdmirally GuifLesser Crested Tern250Coate, K. May 1995 - Dec 1997Low RocksAdmirally GuifPied Cormorant2620Coate, K. May 1995 - Dec 1997Low RocksAdmirally GuifPied Cormorantca 250Coate, K. May 1995 - Dec 1997Low RocksAdmirally GuifPied Cormorantca 250Coate, K. May 1995 - Dec 1997Low RocksAdmirally GuifPied Cormorantca 250Coate, K. May 1995 - Dec 1997Low RocksAdmirally GuifReseate Ternca 250Coate, K. May 1995 - Dec 1997Low Roc	Lorraine	Archipelago of the Recherche	White-faced Storm-Petrel	1,000-10,000		RAOU-NRS Daw, A. 1983
LowAdmirally GuifHitolianH1:100Tingay, A. & Tingay, S. R. n.d. South Pepper - North Herald Oil Field ProjectLow RocksAdmirally GuifBridled Tem2-10Done, C. May 1995Low RocksAdmirally GuifBridled Tem11:100Coate, K. May 1995 - Dec 1997Low RocksAdmirally GuifCrested Ternno estimateServenty, D.L., Serventy, V.N.& Warham, J. 1971. "Handbook of Australian Seabirds". A.H. and A.W. Reed, AdelaideLow RocksAdmirally GuifCrested Ternno estimateSmith, L.A. et al. 1978. Wildl. Res. Bull. W.A. No. 7Low RocksAdmirally GuifCrested Ternno estimateSmith, L.A. et al. 1978. Wildl. Res. Bull. W.A. No. 7Low RocksAdmirally GuifCrested Ternno estimateButbloge, A.A. 1971Low RocksAdmirally GuifCrested Ternno estimateButbloge, A.A. 1971Low RocksAdmirally GuifCrested Ternce 3000Willing, T. August 1999Low RocksAdmirally GuifLesser Crested Tern250Coate, K. May 1995 - Dec 1997Low RocksAdmirally GuifPied Cormorant2620Coate, K. May 1995 - Dec 1997Low RocksAdmirally GuifPied Cormorantca 250Coate, K. May 1995 - Dec 1997Low RocksAdmirally GuifPied Cormorantca 250Coate, K. May 1995 - Dec 1997Low RocksAdmirally GuifPied Cormorantca 250Coate, K. May 1995 - Dec 1997Low RocksAdmirally GuifReseate Ternca 250Coate, K. May 1995 - Dec 1997Low Roc	Lorraine	Archipelago of the Recherche	White-faced Storm-Petrel	1,000-10,000		Lane, S.G. 1981. Corella 6, 53
Low RocksAdmiralty GulfBidled Tem11-100Coate, K. May 1995- Dec 1997Low RocksAdmiralty GulfCrested Temno estimateServenty, V.N.& Warham, J. 1971. "Handbook of Australian Seabirds". A.H. and A.W. Reed, AdelaideLow RocksAdmiralty GulfCrested Temno estimateSmith, L.A. et al. 1978. Wild. Res. Bull. W.A. No. 7Low RocksAdmiralty GulfCrested Temno estimateSmith, L.A. et al. 1978. Wild. Res. Bull. W.A. No. 7Low RocksAdmiralty GulfCrested Temno estimateBurbidge, A.A. 1971Low RocksAdmiralty GulfCrested Temno estimateSubbidge, A.A. 1971Low RocksAdmiralty GulfCrested Temca 3000Willing, T. August 1999Low RocksAdmiralty GulfLesser Crested Temca 2000Done, C. May 1995 - Dec 1997Low RocksAdmiralty GulfLesser Crested Temca 200Done, C. May 1995 - Dec 1997Low RocksAdmiralty GulfPied Cormorantno estimateServenty, D.L., Serventy, V.N. & Warham, J. 1971. "Handbook of Australian Seabirds". A.H. and A.W. Reed, AdelaideLow RocksAdmiralty GulfPied Cormorantno estimateServenty, D.L., Serventy, V.N. & Warham, J. 1971. "Handbook of Australian Seabirds". A.H. and A.W. Reed, AdelaideLow RocksAdmiralty GulfReseate Temca 250Done, C. May 1997Low RocksAdmiralty GulfReseate Temca 250Done, C. May 1997Low RocksAdmiralty GulfReseate Temca 250Done, C. May 1997Low RocksAdmiralty Gulf <td>Low</td> <td></td> <td>Australian Pelican</td> <td>11-100</td> <td></td> <td>Tingay, A. &amp; Tingay, S.R. n.d. South Pepper - North Herald Oil Field Project</td>	Low		Australian Pelican	11-100		Tingay, A. & Tingay, S.R. n.d. South Pepper - North Herald Oil Field Project
Low RocksAdmiraly GulfBridled Termno estimateServenty, D.L., Serventy, V.N & Warham, J. 1971. "Handbook of Australian Seabirds". A.H. and A.W. Reed, AdelaideLow RocksAdmiralty GulfCrested Termno estimateSmith, L.A. et al. 1978. Wild. Res. Bull. W.A. No. 7Low RocksAdmiralty GulfCrested Termno estimateSmith, L.A. et al. 1978. Wild. Res. Bull. W.A. No. 7Low RocksAdmiralty GulfCrested Termno estimateBurbidge, A.A. 1971Low RocksAdmiralty GulfCrested Termca 300Willing, T. August 1999Low RocksAdmiralty GulfCrested Termca 300Coate, K. May 1995 - Dec 1997Low RocksAdmiralty GulfLesser Crested Termca 200Coate, K. May 1995 - Dec 1997Low RocksAdmiralty GulfPied Cormorantca 250Coate, K. May 1995 - Dec 1997Low RocksAdmiralty GulfPied Cormorantno estimateServenty, D.L., Serventy, V. N. & Warham, J. 1971. "Handbook of Australian Seabirds". A.H. and A.W. Reed, AdelaideLow RocksAdmiralty GulfPied Cormorantca 250Coate, K. May 1995 - Dec 1997Low RocksAdmiralty GulfPied Cormorantca 250Sorte, C. May 1997Low RocksAdmiralty GulfRoseate Termca 250Sonte, C. May 1997Low RocksAdmiralty GulfRoseate Termca 2000Done, C. May 1997Low RocksAdmiralty GulfRoseate Termca 2100Sontit, L.A. et al. 1978. Wild. Res. Bull. W.A. No. 7Low RocksAdmiralty GulfRoseate Termca	Low Rocks	Admiralty Gulf	Bridled Tern	2-10		Done, C. May 1997
Low RocksAdmiratly GulfCrested Ternno estimateSmith, LA et al. 1978. Wildl. Res. Bull. W.A. No. 7Low RocksAdmiratly GulfCrested Ternca 350Done, C. May 1997Low RocksAdmiratly GulfCrested Ternno estimateBurbidge, A. 1371Low RocksAdmiratly GulfCrested Ternca 300Willing, T. August 1999Low RocksAdmiratly GulfCrested Ternca 300Coate, K. May 1995 - Dec 1997Low RocksAdmiratly GulfLesser Crested Ternca 200Coate, K. May 1995 - Dec 1997Low RocksAdmiratly GulfLesser Crested Ternca 200Done, C. May 1997Low RocksAdmiratly GulfPied Cormorantca 2200Coate, K. May 1995 - Dec 1997Low RocksAdmiratly GulfPied Cormorantca 2200Coate, K. May 1995 - Dec 1997Low RocksAdmiratly GulfPied Cormorantca 250Coate, K. May 1995 - Dec 1997Low RocksAdmiratly GulfPied Cormorantno estimateServenty, D.L., Serventy, V.N & Warham, J. 1971. "Handbook of Australian Seabirds", A.H. and A.W. Reed, AdelaideLow RocksAdmiratly GulfPied Cormorant11-100Smith, L.A. et al. 1978. Wildl. Res. Bull. W.A. No. 7Low RocksAdmiratly GulfRoseate Ternca 200Done, C. May 1997Low RocksAdmiratly GulfRoseate Ternca 200Done, C. May 1997Low RocksAdmiratly GulfRoseate Ternca 200Done, C. May 1997Low RocksAdmiratly GulfRoseate Ternca 200D	Low Rocks	Admiralty Gulf	Bridled Tern	11-100		Coate, K. May 1995 - Dec 1997
Low RocksAdmiralty GulfCrested Ternca 350Done, C. May 1997Low RocksAdmiralty GulfCrested TernBurbidge, A.A. 1971Low RocksAdmiralty GulfCrested Ternca 700Coate, K. May 1995 - Dec 1997Low RocksAdmiralty GulfCrested Ternca 700Coate, K. May 1995 - Dec 1997Low RocksAdmiralty GulfLesser Crested Ternca 200Done, C. May 1997Low RocksAdmiralty GulfLesser Crested Ternca 200Done, C. May 1997Low RocksAdmiralty GulfPied Cormorantca 250Coate, K. May 1995 - Dec 1997Low RocksAdmiralty GulfPied Cormorantca 250Coate, K. May 1995 - Dec 1997Low RocksAdmiralty GulfPied Cormorantca 250Coate, K. May 1997Low RocksAdmiralty GulfPied Cormorantca 250Done, C. May 1997Low RocksAdmiralty GulfPied Cormorantca 250Done, C. May 1997Low RocksAdmiralty GulfPied Cormorantca 250Done, C. May 1997Low RocksAdmiralty GulfRoseate Ternca 250Done, C. May 1997Low RocksAdmiralty GulfRoseate Ternca 200Done, C. May 1997Low RocksAdmiralty GulfRoseate Tern10	Low Rocks	Admiralty Gulf	Bridled Tern	no estimate		Serventy, D.L., Serventy, V.N & Warham, J. 1971. "Handbook of Australian Seabirds". A.H. and A.W. Reed, Adelaide
Low RocksAdmiralty GulfCrested Ternno estimateBurbidge, AÅ. 1971Low RocksAdmiralty GulfCrested Ternca 3000Willing, T. August 1999Low RocksAdmiralty GulfCrested Ternca 700Coate, K. May 1995 - Dec 1997Low RocksAdmiralty GulfLesser Crested Ternca 200Done, C. May 1995 - Dec 1997Low RocksAdmiralty GulfLesser Crested Ternca 200Done, C. May 1995 - Dec 1997Low RocksAdmiralty GulfPied Cornorantca 200Done, C. May 1995 - Dec 1997Low RocksAdmiralty GulfPied Cornorantno estimateServenty, D.L., Serventy, V.N & Warham, J. 1971. "Handbook of Australian Seabirds". A.H. and A.W. Reed, AdelaideLow RocksAdmiralty GulfPied Cornorantca 200Done, C. May 1997Low RocksAdmiralty GulfPied Cornorantca 200Done, C. May 1997Low RocksAdmiralty GulfRoseate Ternca 200Done, C. May 1997Low RocksAdmiralty GulfRoseate Ternca 2000Done, C. May 1997Low RocksAdmiralty GulfRoseate Ternca 2000Done, C. May 1997Low RocksAdmiralty GulfRoseate Ternca 2000Done, C. May 1997Low RocksAdmiralty GulfRoseate Tern101-500Coate, K. May 1995 - Dec 1997MacKenzieArchipelago of the RechercheCaspian Tern1<	Low Rocks	Admiralty Gulf	Crested Tern	no estimate		Smith, L.A. et al. 1978. Wildl. Res. Bull. W.A. No. 7
Low RocksAdmiralty GulfCrested Ternca 3000Willing, T. August 1999Low RocksAdmiralty GulfCrested Ternca 700Coate, K. May 1995 - Dec 1997Low RocksAdmiralty GulfLesser Crested Tern350Coate, K. May 1995 - Dec 1997Low RocksAdmiralty GulfLesser Crested Ternca 200Done, C. May 1997Low RocksAdmiralty GulfPied Cormorantca 250Coate, K. May 1995 - Dec 1997Low RocksAdmiralty GulfPied Cormorantno estimateServenty, D.L., Serventy, V. N & Warham, J. 1971. "Handbook of Australian Seabirds". A.H. and A.W. Reed, AdelaideLow RocksAdmiralty GulfPied Cormorantno estimateServenty, D.L., Serventy, V. N & Warham, J. 1971. "Handbook of Australian Seabirds". A.H. and A.W. Reed, AdelaideLow RocksAdmiralty GulfPied Cormorant11-100Smith, L.A. et al. 1978. WildI. Res. Bull. W.A. No. 7Low RocksAdmiralty GulfRoseate Ternca 2000Done, C. May 1997Low RocksAdmiralty GulfRoseate Ternca 2000Done, C. May 1997Low RocksAdmiralty GulfRoseate Ternca 2000Done, C. May 1997Low RocksAdmiralty GulfRoseate Ternca 2000Done, C. May 1997MacKenzieArchipelago of the RechercheCape Barren Goose1Lane, S.G. 1982. Corella 6, 57-58MacKenzieArchipelago of the RechercheFiesh-footed Shearwater4Lane, S.G. 1982. Corella 6, 57-58MacKenzieArchipelago of the RechercheLittle Penguin7Lane	Low Rocks	Admiralty Gulf	Crested Tern		ca 350	Done, C. May 1997
Low RocksAdmiralty GulfCrested Termca 700Coate, K. May 1995 - Dec 1997Low RocksAdmiralty GulfLesser Crested Tern350Coate, K. May 1995 - Dec 1997Low RocksAdmiralty GulfLesser Crested Ternca 200Done, C. May 1997Low RocksAdmiralty GulfPied Cormorantca 250Coate, K. May 1995 - Dec 1997Low RocksAdmiralty GulfPied Cormorantno estimateServenty, D.L., Serventy, V.N. & Warham, J. 1971. "Handbook of Australian Seabirds". A.H. and A.W. Reed, AdelaideLow RocksAdmiralty GulfPied Cormorantno estimateServenty, D.L., Serventy, V.N. & Warham, J. 1971. "Handbook of Australian Seabirds". A.H. and A.W. Reed, AdelaideLow RocksAdmiralty GulfPied Cormorant11-100Smith, L.A. et al. 1978. Wildl. Res. Bull. W.A. No. 7Low RocksAdmiralty GulfRoseate Tern101-500Coate, K. May 1995 - Dec 1997Low RocksAdmiralty GulfRoseate Tern101-500Coate, K. May 1995 - Dec 1997MacKenzieArchipelago of the RechercheCaparne Goose1Lane, S.G. 1982. Corella 6, 57-58MacKenzieArchipelago of the RechercheFiesh-footed Sheanwater4Lane, S.G. 1982. Corella 6, 57-58MacKenzieArchipelago of the RechercheLittle Sheanwater11-100Lane, S.G. 1982. Corella 6, 57-58MacKenzieArchipelago of the RechercheLittle Sheanwater11-100Lane, S.G. 1982. Corella 6, 57-58MacKenzieArchipelago of the RecherchePacific Gull1Lane, S.G. 1982. Corella 6, 57-58 <td>Low Rocks</td> <td>Admiralty Gulf</td> <td>Crested Tern</td> <td>no estimate</td> <td></td> <td>Burbidge, A.A. 1971</td>	Low Rocks	Admiralty Gulf	Crested Tern	no estimate		Burbidge, A.A. 1971
Low RocksAdmirally GulfLesser Crested Tern350Coate, K. May 1995 - Dec 1997Low RocksAdmiralty GulfLesser Crested Ternca 200Done, C. May 1997Low RocksAdmiralty GulfPied Cormorantca 250Coate, K. May 1995 - Dec 1997Low RocksAdmiralty GulfPied Cormorantno estimateServenty, D.L., Serventy, V.N & Warham, J. 1971. "Handbook of Australian Seabirds". A.H. and A.W. Reed, AdelaideLow RocksAdmiralty GulfPied Cormorantno estimateServenty, D.L., Serventy, V.N & Warham, J. 1971. "Handbook of Australian Seabirds". A.H. and A.W. Reed, AdelaideLow RocksAdmiralty GulfPied Cormorant11-100Smith, L.A. et al. 1978. Wildl. Res. Bull. W.A. No. 7Low RocksAdmiralty GulfRoseate Tern101-500Coate, K. May 1995 - Dec 1997Low RocksAdmiralty GulfRoseate Tern101-500Coate, K. May 1995 - Dec 1997MacKenzieArchipelago of the RechercheCape Barren Goose1Lane, S.G. 1982. Corella 6, 57-58MacKenzieArchipelago of the RechercheCapian Tern1Lane, S.G. 1982. Corella 6, 57-58MacKenzieArchipelago of the RechercheLittle Penguin7Lane, S.G. 1982. Corella 6, 57-58MacKenzieArchipelago of the RechercheLittle Penguin7Lane, S.G. 1982. Corella 6, 57-58MacKenzieArchipelago of the RechercheLittle Shearwater11Lane, S.G. 1982. Corella 6, 57-58MacKenzieArchipelago of the RechercheLittle Shearwater11Lane, S.G. 1982. Corella 6, 57-58	Low Rocks	Admiralty Gulf	Crested Tern		ca 3000	Willing,T. August 1999
Low RocksAdmiraltý GulfLesser Crested Ternca 200Done, C. Maý 1997Low RocksAdmiralty GulfPied Cormorantca 250Coate, K. May 1995 - Dec 1997Low RocksAdmiralty GulfPied Cormorantno estimateServenty, D.L., Serventy, V.N & Warham, J. 1971. "Handbook of Australian Seabirds". A.H. and A.W. Reed, AdelaideLow RocksAdmiralty GulfPied Cormorantno estimateServenty, D.L., Serventy, V.N & Warham, J. 1971. "Handbook of Australian Seabirds". A.H. and A.W. Reed, AdelaideLow RocksAdmiralty GulfPied Cormorantno estimateServenty, D.L., Serventy, V.N & Warham, J. 1971. "Handbook of Australian Seabirds". A.H. and A.W. Reed, AdelaideLow RocksAdmiralty GulfPied Cormorant11-100Smith, L.A. et al. 1978. Wildl. Res. Bull. W.A. No. 7Low RocksAdmiralty GulfRoseate Tern101-500Coate, K. May 1995 - Dec 1997MacKenzieArchipelago of the RechercheCape Barren Goose1Lane, S.G. 1982. Corella 6, 57-58MacKenzieArchipelago of the RechercheFiesh-footed Sheanwater4Lane, S.G. 1982. Corella 6, 57-58MacKenzieArchipelago of the RechercheLittle Penguin7Lane, S.G. 1982. Corella 6, 57-58MacKenzieArchipelago of the RechercheLittle Penguin7Lane, S.G. 1982. Corella 6, 57-58MacKenzieArchipelago of the RechercheViet Gull1Lane, S.G. 1982. Corella 6, 57-58MacKenzieArchipelago of the RechercheSilver Gull1Lane, S.G. 1982. Corella 6, 57-58MacKenzieArchipelago	Low Rocks	Admiralty Gulf	Crested Tern		ca 700	Coate, K. May 1995 - Dec 1997
Low RocksAdmiratly GulfPied Cormorantno estimateca 250Coate, K. May 1995 - Dec 1997Low RocksAdmiratly GulfPied Cormorantno estimateServenty, D.L., Serventy, V.N & Warham, J. 1971. "Handbook of Australian Seabirds". A.H. and A.W. Reed, AdelaideLow RocksAdmiratly GulfPied Cormorant11-100Ca 250Done, C. May 1997Low RocksAdmiratly GulfRoseate Ternca 2000Done, C. May 1997Low RocksAdmiratly GulfRoseate Tern101-500Coate, K. May 1995 - Dec 1997Low RocksAdmiratly GulfRoseate Tern101-500Coate, K. May 1995 - Dec 1997Low RocksAdmiratly GulfRoseate Tern101-500Coate, K. May 1995 - Dec 1997MacKenzieArchipelago of the RechercheCape Barren Goose1Lane, S.G. 1982. Corella 6, 57-58MacKenzieArchipelago of the RechercheFiesh-footed Shearwater4Lane, S.G. 1982. Corella 6, 57-58MacKenzieArchipelago of the RechercheLittle Penguin7Lane, S.G. 1982. Corella 6, 57-58MacKenzieArchipelago of the RechercheLittle Penguin7Lane, S.G. 1982. Corella 6, 57-58MacKenzieArchipelago of the RechercheLittle Penguin7Lane, S.G. 1982. Corella 6, 57-58MacKenzieArchipelago of the RechercheLittle Penguin7Lane, S.G. 1982. Corella 6, 57-58MacKenzieArchipelago of the RechercheSilver Gull1Lane, S.G. 1982. Corella 6, 57-58MacKenzieArchipelago of the RechercheSilver Gull	Low Rocks	Admiralty Gulf	Lesser Crested Tern		350	Coate, K. May 1995 - Dec 1997
Low RocksAdmirally GulfPied Cormorantno estimateServenty, D.L., Serventy, V.N & Warham, J. 1971. "Handbook of Australian Seabirds". A.H. and A.W. Reed, AdelaideLow RocksAdmiralty GulfPied Cormorantca 250Done, C. May 1997Low RocksAdmiralty GulfRoseate Tern11-100Smith, L.A. et al. 1978. Wildl. Res. Bull. W.A. No. 7Low RocksAdmiralty GulfRoseate Ternca 200Done, C. May 1997Low RocksAdmiralty GulfRoseate Tern101-500Coate, K. May 1995 - Dec 1997Low RocksArchipelago of the RechercheCapean ren1Lane, S.G. 1982. Corella 6, 57-58MacKenzieArchipelago of the RechercheCaspian Tern1Lane, S.G. 1982. Corella 6, 57-58MacKenzieArchipelago of the RechercheFiesh-footed Shearwater4Lane, S.G. 1982. Corella 6, 57-58MacKenzieArchipelago of the RechercheLittle Penguin7Lane, S.G. 1982. Corella 6, 57-58MacKenzieArchipelago of the RechercheLittle Shearwater11-100Lane, S.G. 1982. Corella 6, 57-58MacKenzieArchipelago of the RechercheEittle Shearwater11-100Lane, S.G. 1982. Corella 6, 57-58MacKenzieArchipelago of the RechercheBiver Gull1Lane, S.G. 1982. Corella 6, 57-58MacKenzieArchipelago of the RechercheSilver Gull1Lane, S.G. 1982. Corella 6, 57-58MacKenzieArchipelago of the RechercheSilver Gull1Lane, S.G. 1982. Corella 6, 57-58MacKenzieArchipelago of the RechercheSi	Low Rocks	Admiralty Gulf	Lesser Crested Tern		ca 200	Done, C. May 1997
Low RocksAdmiralty GulfPied CormorantIca 250Done, C. May 1997Low RocksAdmiralty GulfPied Cormorant11-100Smith, L.A. et al. 1978. Wildl. Res. Bull. W.A. No. 7Low RocksAdmiralty GulfRoseate Ternca 2000Done, C. May 1997Low RocksAdmiralty GulfRoseate Ternca 2000Done, C. May 1997Low RocksAdmiralty GulfRoseate Tern101-500Coate, K. May 1995 - Dec 1997MacKenzieArchipelago of the RechercheCape Barren Goose1Lane, S.G. 1982. Corella 6, 57-58MacKenzieArchipelago of the RechercheGaspian Tern1Lane, S.G. 1982. Corella 6, 57-58MacKenzieArchipelago of the RechercheFlesh-footed Shearwater4Lane, S.G. 1982. Corella 6, 57-58MacKenzieArchipelago of the RechercheLittle Penguin7Lane, S.G. 1982. Corella 6, 57-58MacKenzieArchipelago of the RechercheLittle Penguin7Lane, S.G. 1982. Corella 6, 57-58MacKenzieArchipelago of the RechercheLittle Shearwater11-100Lane, S.G. 1982. Corella 6, 57-58MacKenzieArchipelago of the RechercheSilver Gull1Lane, S.G. 1982. Corella 6, 57-58MacKenzieArchipelago of the RechercheSilver Gull1Lane, S.G. 1982. Corella 6, 57-58MacKenzieArchipelago of the RechercheSilver Gull1Lane, S.G. 1982. Corella 6, 57-58MacKenzieArchipelago of the RechercheSilver Gull1Lane, S.G. 1982. Corella 6, 57-58MacKenzie	Low Rocks	Admiralty Gulf	Pied Cormorant		ca 250	Coate, K. May 1995 - Dec 1997
Low RocksAdmiralty GulfPied Cormorant11-100Smith, L.A. et al. 1978. Wildl. Res. Bull. W.A. No. 7Low RocksAdmiralty GulfRoseate Ternca 2000Done, C. May 1997Low RocksAdmiralty GulfRoseate Tern101-500Coate, K. May 1995 - Dec 1997MacKenzieArchipelago of the RechercheCape Barren Goose1Lane, S.G. 1982. Corella 6, 57-58MacKenzieArchipelago of the RechercheCapain Tern1Lane, S.G. 1982. Corella 6, 57-58MacKenzieArchipelago of the RechercheFlesh-footed Shearwater4Lane, S.G. 1982. Corella 6, 57-58MacKenzieArchipelago of the RechercheLittle Penguin7Lane, S.G. 1982. Corella 6, 57-58MacKenzieArchipelago of the RechercheLittle Penguin7Lane, S.G. 1982. Corella 6, 57-58MacKenzieArchipelago of the RechercheLittle Penguin7Lane, S.G. 1982. Corella 6, 57-58MacKenzieArchipelago of the RechercheLittle Penguin11-100Lane, S.G. 1982. Corella 6, 57-58MacKenzieArchipelago of the RechercheSilver Gull1Lane, S.G. 1982. Corella 6, 57-58MacKenzieArchipelago of the RechercheSilver Gull1Lane, S.G. 1982. Corella 6, 57-58MacKenzieArchipelago of the RechercheSilver Gull1Lane, S.G. 1982. Corella 6, 57-58MacKenzieArchipelago of the RechercheSouty Oystercatcher1Lane, S.G. 1982. Corella 6, 57-58MacKenzieArchipelago of the RechercheSouty Oystercatcher1Lane, S.G.	Low Rocks	Admiralty Gulf	Pied Cormorant	no estimate		Serventy, D.L., Serventy, V.N & Warham, J. 1971. "Handbook of Australian Seabirds". A.H. and A.W. Reed, Adelaide
Low RocksAdmiralty GulfRoseate TernCa 2000Done, C. May 1997Low RocksAdmiralty GulfRoseate Tern101-500Coate, K. May 1995 - Dec 1997MacKenzieArchipelago of the RechercheCape Barren Goose1Lane, S.G. 1982. Corella 6, 57-58MacKenzieArchipelago of the RechercheFlesh-footed Shearwater4Lane, S.G. 1982. Corella 6, 57-58MacKenzieArchipelago of the RechercheFlesh-footed Shearwater4Lane, S.G. 1982. Corella 6, 57-58MacKenzieArchipelago of the RechercheLittle Penguin7Lane, S.G. 1982. Corella 6, 57-58MacKenzieArchipelago of the RechercheLittle Shearwater11-100Lane, S.G. 1982. Corella 6, 57-58MacKenzieArchipelago of the RechercheSilver Gull1Lane, S.G. 1982. Corella 6, 57-58MacKenzieArchipelago of the RechercheSilver Gull1Lane, S.G. 1982. Corella 6, 57-58MacKenzieArchipelago of the RechercheSilver Gull1Lane, S.G. 1982. Corella 6, 57-58MacKenzieArchipelago of the RechercheSilver Gull1Lane, S.G. 1982. Corella 6, 57-58MacKenzieArchipelago of the RechercheSilver Gull1Lane, S.G. 1982. Corella 6, 57-58MacKenzieArchipelago of the RechercheSilver Gull1Lane, S.G. 1982. Corella 6, 57-58MacKenzieArchipelago of the RechercheSooty Oystercatcher4Lane, S.G. 1982. Corella 6, 57-58MacKenzieArchipelago of the RechercheSooty Oystercatcher4Lane, S.G. 1982	Low Rocks	Admiralty Gulf	Pied Cormorant		ca 250	Done, C. May 1997
Low RocksAdmiralty GulfRoseate Tern101-500Coate, K. May 1995 - Dec 1997MacKenzieArchipelago of the RechercheCape Barren Goose1Lane, S.G. 1982. Corella 6, 57-58MacKenzieArchipelago of the RechercheCaspian Tern1Lane, S.G. 1982. Corella 6, 57-58MacKenzieArchipelago of the RechercheFlesh-footed Shearwater4Lane, S.G. 1982. Corella 6, 57-58MacKenzieArchipelago of the RechercheLittle Penguin7Lane, S.G. 1982. Corella 6, 57-58MacKenzieArchipelago of the RechercheLittle Shearwater11-100Lane, S.G. 1982. Corella 6, 57-58MacKenzieArchipelago of the RecherchePacific Gull1Lane, S.G. 1982. Corella 6, 57-58MacKenzieArchipelago of the RechercheSilver Gull1Lane, S.G. 1982. Corella 6, 57-58MacKenzieArchipelago of the RechercheSilver Gull1Lane, S.G. 1982. Corella 6, 57-58MacKenzieArchipelago of the RechercheSilver Gull1Lane, S.G. 1982. Corella 6, 57-58MacKenzieArchipelago of the RechercheSilver Gull1Lane, S.G. 1982. Corella 6, 57-58MacKenzieArchipelago of the RechercheSooty Oystercatcher1Lane, S.G. 1982. Corella 6, 57-58MacKenzieArchipelago of the RechercheSilver Gull1Lane, S.G. 1982. Corella 6, 57-58MacKenzieArchipelago of the RechercheSooty Oystercatcher1Lane, S.G. 1982. Corella 6, 57-58MacKenzieArchipelago of the RechercheSooty Oystercatcher4 <td>Low Rocks</td> <td>Admiralty Gulf</td> <td>Pied Cormorant</td> <td>11-100</td> <td></td> <td>Smith, L.A. et al. 1978. Wildl. Res. Bull. W.A. No. 7</td>	Low Rocks	Admiralty Gulf	Pied Cormorant	11-100		Smith, L.A. et al. 1978. Wildl. Res. Bull. W.A. No. 7
MacKenzieArchipelago of the RechercheCape Barren Goose1Lane, S.G. 1982. Corella 6, 57-58MacKenzieArchipelago of the RechercheCaspian Tern1Lane, S.G. 1982. Corella 6, 57-58MacKenzieArchipelago of the RechercheFlesh-footed Shearwater4Lane, S.G. 1982. Corella 6, 57-58MacKenzieArchipelago of the RechercheLittle Penguin7Lane, S.G. 1982. Corella 6, 57-58MacKenzieArchipelago of the RechercheLittle Penguin7Lane, S.G. 1982. Corella 6, 57-58MacKenzieArchipelago of the RechercheLittle Shearwater11-100Lane, S.G. 1982. Corella 6, 57-58MacKenzieArchipelago of the RechercheBaitre Gull1Lane, S.G. 1982. Corella 6, 57-58MacKenzieArchipelago of the RechercheSilver Gull1Lane, S.G. 1982. Corella 6, 57-58MacKenzieArchipelago of the RechercheSilver Gull1Lane, S.G. 1982. Corella 6, 57-58MacKenzieArchipelago of the RechercheSilver Gull1Lane, S.G. 1982. Corella 6, 57-58MacKenzieArchipelago of the RechercheSilver Gull1Lane, S.G. 1982. Corella 6, 57-58MacKenzieArchipelago of the RechercheSoby Oystercatcher4Lane, S.G. 1982. Corella 6, 57-58MacKenzieArchipelago of the RechercheSilver Gull1Lane, S.G. 1982. Corella 6, 57-58MacKenzieArchipelago of the RechercheSoby Oystercatcher4Lane, S.G. 1982. Corella 6, 57-58MacKenzieArchipelago of the RechercheSoby Oystercatcher <td>Low Rocks</td> <td>Admiralty Gulf</td> <td>Roseate Tern</td> <td></td> <td>ca 2000</td> <td>Done, C. May 1997</td>	Low Rocks	Admiralty Gulf	Roseate Tern		ca 2000	Done, C. May 1997
MacKenzieArchipelago of the RechercheCaspian Tern1Lane, S.G. 1982. Corella 6, 57-58MacKenzieArchipelago of the RechercheFlesh-footed Shearwater4Lane, S.G. 1982. Corella 6, 57-58MacKenzieArchipelago of the RechercheLittle Penguin7Lane, S.G. 1982. Corella 6, 57-58MacKenzieArchipelago of the RechercheLittle Shearwater11-100Lane, S.G. 1982. Corella 6, 57-58MacKenzieArchipelago of the RechercheRechercheSilver Gull1Lane, S.G. 1982. Corella 6, 57-58MacKenzieArchipelago of the RechercheSilver Gull1Lane, S.G. 1982. Corella 6, 57-58MacKenzieArchipelago of the RechercheSilver Gull1Lane, S.G. 1982. Corella 6, 57-58MacKenzieArchipelago of the RechercheSooty Oystercatcher4Lane, S.G. 1982. Corella 6, 57-58MacKenzieArchipelago of the RechercheSooty Oystercatcher4Lane, S.G. 1982. Corella 6, 57-58	Low Rocks	Admiralty Gulf	Roseate Tern	101-500		Coate, K. May 1995 - Dec 1997
MacKenzieArchipelago of the RechercheFlesh-footed Shearwater4Lane, S.G. 1982. Corella 6, 57-58MacKenzieArchipelago of the RechercheLittle Penguin7Lane, S.G. 1982. Corella 6, 57-58MacKenzieArchipelago of the RechercheLittle Penguin11-100Lane, S.G. 1982. Corella 6, 57-58MacKenzieArchipelago of the RecherchePacific Gull1Lane, S.G. 1982. Corella 6, 57-58MacKenzieArchipelago of the RechercheSilver Gull1Lane, S.G. 1982. Corella 6, 57-58MacKenzieArchipelago of the RechercheSoby Oystercatcher1Lane, S.G. 1982. Corella 6, 57-58MacKenzieArchipelago of the RechercheSoby Oystercatcher4Lane, S.G. 1982. Corella 6, 57-58	MacKenzie	Archipelago of the Recherche	Cape Barren Goose		1	Lane, S.G. 1982. Corella 6, 57-58
MacKenzieArchipelago of the RechercheLittle Penguin7Lane, S.G. 1982. Corella 6, 57-58MacKenzieArchipelago of the RechercheLittle Shearwater11-100Lane, S.G. 1982. Corella 6, 57-58MacKenzieArchipelago of the RecherchePacific Gull1Lane, S.G. 1982. Corella 6, 57-58MacKenzieArchipelago of the RecherchePacific Gull1Lane, S.G. 1982. Corella 6, 57-58MacKenzieArchipelago of the RechercheSilver Gull1Lane, S.G. 1982. Corella 6, 57-58MacKenzieArchipelago of the RechercheSoty Oystercatcher1Lane, S.G. 1982. Corella 6, 57-58MacKenzieArchipelago of the RechercheSoty Oystercatcher4Lane, S.G. 1982. Corella 6, 57-58	MacKenzie	Archipelago of the Recherche	Caspian Tern		1	Lane, S.G. 1982. Corella 6, 57-58
MacKenzieArchipelago of the RechercheLittle Shearwater11-100Lane, S.G. 1982. Corella 6, 57-58MacKenzieArchipelago of the RecherchePacific Gull1Lane, S.G. 1982. Corella 6, 57-58MacKenzieArchipelago of the RechercheSilver Gull1Lane, S.G. 1982. Corella 6, 57-58MacKenzieArchipelago of the RechercheSilver Gull1Lane, S.G. 1982. Corella 6, 57-58MacKenzieArchipelago of the RechercheSoty Oystercatcher1Lane, S.G. 1982. Corella 6, 57-58MacKenzieArchipelago of the RechercheSoty Oystercatcher4Lane, S.G. 1982. Corella 6, 57-58	MacKenzie	Archipelago of the Recherche	Flesh-footed Shearwater		4	Lane, S.G. 1982. Corella 6, 57-58
MacKenzieArchipelago of the RecherchePacific Gull1Lane, S.G. 1982. Corella 6, 57-58MacKenzieArchipelago of the RechercheSilver Gull1Lane, S.G. 1982. Corella 6, 57-58MacKenzieArchipelago of the RechercheSoty Oystercatcher1Lane, S.G. 1982. Corella 6, 57-58MacKenzieArchipelago of the RechercheSoty Oystercatcher4Lane, S.G. 1982. Corella 6, 57-58	MacKenzie	Archipelago of the Recherche	Little Penguin		7	Lane, S.G. 1982. Corella 6, 57-58
MacKenzie         Archipelago of the Recherche         Silver Gull         1         Lane, S.G. 1982. Corella 6, 57-58           MacKenzie         Archipelago of the Recherche         Sooty Oystercatcher         4         Lane, S.G. 1982. Corella 6, 57-58	MacKenzie	Archipelago of the Recherche	Little Shearwater	11-100		Lane, S.G. 1982. Corella 6, 57-58
MacKenzie Archipelago of the Recherche Sooty Oystercatcher 4 Lane, S.G. 1982. Corella 6, 57-58	MacKenzie	Archipelago of the Recherche	Pacific Gull		1	Lane, S.G. 1982. Corella 6, 57-58
	MacKenzie	Archipelago of the Recherche	Silver Gull		1	Lane, S.G. 1982. Corella 6, 57-58
Malus Dampier Archipelago Beach Stone-curlew 1 RAOU-NRS Perry, K.D. 1977-81	MacKenzie	Archipelago of the Recherche	Sooty Oystercatcher		4	Lane, S.G. 1982. Corella 6, 57-58
	Malus	Dampier Archipelago	Beach Stone-curlew		1	RAOU-NRS Perry, K.D. 1977-81

ISLAND	GROUP	BIRD_NAME	ESTIMATE	NUMBER	REFTXT
Malus	Dampier Archipelago	Brahminy Kite		1	Morris, K.D. February 1983, March 1983, May 1983, August 1983
Malus	Dampier Archipelago	Osprey		1	RAOU-NRS Perry, K.D. 1977-81
Malus	Dampier Archipelago	Osprey		1	Morris, K.D. February 1983, March 1983, May 1983, August 1983
Malus	Dampier Archipelago	Striated Heron	no estimate		Morris, K.D. 1983-1991, collated field notes
Malus	Dampier Archipelago	Striated Heron		2	Morris, K.D. February 1983, March 1983, May 1983, August 1983
Malus	Dampier Archipelago	Striated Heron		1	Morris, K.D. 1983
Malus	Dampier Archipelago	Wedge-tailed Shearwater	no estimate		Morris, K.D. 1983
Malus	Dampier Archipelago	Wedge-tailed Shearwater	no estimate		Morris, K.D. October-November 1982
Malus	Dampier Archipelago	Wedge-tailed Shearwater	no estimate		Storr, G.M. 1984. Birds of the Pilbara region. Rec. West. Aust. Mus. Suppl. No. 16
Malus	Dampier Archipelago	Wedge-tailed Shearwater		100	Morris, K.D. February 1983
Malus	Dampier Archipelago	Wedge-tailed Shearwater	no estimate		Morris, K.D. 1983-1991, collated field notes
Mardie	Pilbara	Bridled Tern	1,000-10,000		Stanley,F. & Shields,A. December 1996
Mardie	Pilbara	Caspian Tern		2	Pendoley.K.L & Fitzpatrick.J. July 2000
Mardie	Pilbara	Wedge-tailed Shearwater		90	Western Mining Corp. Ltd. Environmental Review, December 1990
Mardie	Pilbara	White-bellied Sea-Eagle		1	Stanley, F.J. and Shields, A. October 1997
Mart	Archipelago of the Recherche	Little Penguin	no estimate		Serventy, D.L., Serventy, V.N & Warham, J. 1971. "Handbook of Australian Seabirds". A.H. and A.W. Reed, Adelaide
Mart	Archipelago of the Recherche	White-faced Storm-Petrel	no estimate		Serventy, D.L., Serventy, V.N & Warham, J. 1971. "Handbook of Australian Seabirds". A.H. and A.W. Reed, Adelaide
Mary Anne (Pilbara)	Mary Anne	Eastern Reef Egret		1	Fuller, P.J. January/February 1988, FNB 82
Mary Anne (Pilbara)	Mary Anne	Osprey		1	Abbott, I. 1982. Corella 6, 119-122
Mary Anne (Pilbara)	Mary Anne	Osprey		1	Fuller, P.J. January/February 1988, FNB 82
Mary Anne (Pilbara)	Mary Anne	Osprey	no estimate		Tingay, A. & Tingay, S.R. n.d. South Pepper - North Herald Oil Field Project
Mary Anne (Pilbara)	Mary Anne	Pied Cormorant		474	Tingay, A. & Tingay, S.R. n.d. South Pepper - North Herald Oil Field Project
Mary Anne (Pilbara)	Mary Anne	Pied Cormorant	no estimate		Storr, G.M. 1984. Birds of the Pilbara region. Rec. West. Aust. Mus. Suppl. No. 16
Mary Anne (Pilbara)	Mary Anne	Pied Cormorant		198	Fuller, P.J. January/February 1988, FNB 82
Mary Anne (Pilbara)	Mary Anne	Pied Cormorant		474	Abbott, I. 1979. Corella 3, 93-102
Mary Anne (Pilbara)	Mary Anne	Silver Gull		4	Fuller, P.J. January/February 1988, FNB 82
Mary Anne (Shark Bay)	Shark Bay	Caspian Tern		1	Morris, K.D. September 1989
Mary Anne (Shark Bay)	Shark Bay	Crested Tern	no estimate		Serventy, D.L., Serventy, V.N & Warham, J. 1971. "Handbook of Australian Seabirds". A.H. and A.W. Reed, Adelaide
Mary Anne (Shark Bay)	Shark Bay	Osprey		1	Morris, K.D. September 1989
Mary Anne (Shark Bay)	Shark Bay	Pacific Gull		1	Burbidge, A.A. & Fuller, P.J. September 1997
Mary Anne (Shark Bay)	Shark Bay	Pacific Gull		1	Morris, K.D. September 1989
Mary Anne (Shark Bay)	Shark Bay	Pied Cormorant	no estimate		Serventy, D.L., Serventy, V.N & Warham, J. 1971. "Handbook of Australian Seabirds". A.H. and A.W. Reed, Adelaide
Mary Anne (Shark Bay)	Shark Bay	Pied Oystercatcher		1	Burbidge, A.A. & Fuller, P.J. September 1997
Mary Anne (Shark Bay)	Shark Bay	Pied Oystercatcher		1	Morris, K.D. September 1989
Mary Anne (Shark Bay)	Shark Bay	Roseate Tern		138	Fuller, P.J. and Burbidge, A.A., May 1997
Mary Anne (Shark Bay)	Shark Bay	Silver Gull	no estimate		Burbidge, A.A. & Fuller, P.J. September 1997
Mary Anne (Shark Bay)	Shark Bay	Silver Gull		ca 45	Fuller, P.J. and Burbidge, A.A., May 1997
Mary Anne (Shark Bay)	Shark Bay	Silver Gull		9	Morris, K.D. September 1989
Mawby	Dampier Archipelago	Caspian Tern	no estimate		Serventy, D.L., Serventy, V.N & Warham, J. 1971. "Handbook of Australian Seabirds". A.H. and A.W. Reed, Adelaide
Mawby	Dampier Archipelago	Silver Gull		9	Oliver, G. April/May 1992
Melaleuca	Montebello Islands	Osprey		1	Fuller, P.J., Burbidge, A.A. & Lanford, D.G. June 1997
Michaelmas	Albany	Flesh-footed Shearwater	no estimate		Lane, S.G. 1984. Corella 8, 64-66
Michaelmas	Albany	Flesh-footed Shearwater	501-1,000		Lane, S.G. 1978. Corella 2, 26-27
Michaelmas	Albany	Flesh-footed Shearwater	501-1,000		Abbott, I. 1978. Corella 2, 38-39
Michaelmas	Albany		no estimate		Serventy, D.L., Serventy, V.N & Warham, J. 1971. "Handbook of Australian Seabirds". A.H. and A.W. Reed, Adelaide
Michaelmas	Albany	Great-winged Petrel	no estimate		Fuller, P.J. egg collection data
Michaelmas	Albany	Little Penguin	no estimate		Lane, S.G. 1978. Corella 2, 26-27
Michaelmas	Albany	White-faced Storm-Petrel	no estimate		Serventy, D.L., Serventy, V.N & Warham, J. 1971. "Handbook of Australian Seabirds". A.H. and A.W. Reed, Adelaide
Middle (Barrow)	Barrow	Beach Stone-curlew		1	Morris, K.D. 1983-1991, collated field notes
Middle (Barrow)	Barrow	Brahminy Kite		1	Morris, K.D. 1983-1991, collated field notes

	ISLAND	GROUP	BIRD_NAME	ESTIMATE	NUMBER	REFTXT
Middle	(Barrow)	Barrow	Caspian Tern		15	Morris, K.D. 1983-1991, collated field notes
Middle	(Barrow)	Barrow	Caspian Tern	11-100		Oliver, G. September/October 1991
Middle	(Barrow)	Barrow	Caspian Tern		1	Burbidge, A.A. 1972.
Middle	(Barrow)	Barrow	Caspian Tern		25	Morris, K.D. 1983-1991, collated field notes
Middle	(Barrow)	Barrow	Fairy Tern		20	Morris, K.D. 1983-1991, collated field notes
Middle	(Barrow)	Barrow	Osprey		2	Morris, K.D. 1983-1991, collated field notes
Middle	(Barrow)	Barrow	Osprey		1	Morris, K.D. 1983-1991, collated field notes
Middle	(Barrow)	Barrow	Osprey	1	3	Fuller, P.J. & Morris, K.D. May 1985, FNB 69
Middle	(Barrow)	Barrow	Pied Oystercatcher		1	Morris, K.D. 1983-1991, collated field notes
Middle	(Barrow)	Barrow	Silver Gull	no estimate		Butler, W.H. 1975. West. Aust. Nat. 13, 78-80
Middle	(Barrow)	Barrow	Silver Gull	no estimate		Storr, G.M. 1984. Birds of the Pilbara region. Rec. West. Aust. Mus. Suppl. No. 16
Middle	(Barrow)	Barrow	Sooty Oystercatcher		2	Oliver, G. September/October 1991
Middle	(Barrow)	Barrow	Wedge-tailed Shearwater		ca 30	Morris, K.D. 1983-1991, collated field notes
Middle	(Barrow)	Barrow	Wedge-tailed Shearwater		20	Morris, K.D. February 1983, March 1983, May 1983, August 1983
Middle	(Recherche)	Archipelago of the Recherche	Black-faced Cormorant	no estimate		Tingay, A. & Tingay, S.R. 1982. Corella 6, 49-50
Middle	(Recherche)	Archipelago of the Recherche	Black-faced Cormorant	no estimate		Serventy, D.L., Serventy, V.N & Warham, J. 1971. "Handbook of Australian Seabirds". A.H. and A.W. Reed, Adelaide
Middle	(Recherche)	Archipelago of the Recherche		no estimate		Tingay, A. & Tingay, S.R. 1982. Corella 6, 49-50
Middle	(Recherche)	Archipelago of the Recherche	Pacific Gull		1	Tingay, A. & Tingay, S.R. 1982. Corella 6, 49-50
Middle	(Recherche)	Archipelago of the Recherche	Pacific Gull	no estimate		Serventy, D.L., Serventy, V.N & Warham, J. 1971. "Handbook of Australian Seabirds". A.H. and A.W. Reed, Adelaide
Middle	(Recherche)	Archipelago of the Recherche	Silver Gull	no estimate		Tingay, A. & Tingay, S.R. 1982. Corella 6, 49-50
Middle	(Recherche)	Archipelago of the Recherche	Silver Gull	no estimate		Serventy, D.L., Serventy, V.N & Warham, J. 1971. "Handbook of Australian Seabirds". A.H. and A.W. Reed, Adelaide
Middle I	Mangrove	Mangrove	Caspian Tern		1	Pendoley.K.L & Fitzpatrick.J. July 2000
Middle I	Mary Anne	Mary Anne	Pied Cormorant		ca 35	Pendoley.K.L & Fitzpatrick.J. July 2000
	Passage	Passage	Crested Tern	no estimate		Pendoley.K.L & Fitzpatrick.J. July 2000
Middle F	Passage	Passage	Osprey		1	Pendoley.K.L & Fitzpatrick.J. July 2000
Middle F	Passage	Passage	Osprey	no estimate		Tingay, A. & Tingay, S.R. n.d. South Pepper - North Herald Oil Field Project
Middle F	Passage	Passage	Osprey		1	Stanley, F. & Shields, A. October 1995
Middle F	Passage	Passage	Sooty Oystercatcher		1	Stanley, F. & Shields, A. October 1995
Middle F	Passage	Passage	White-bellied Sea-Eagle	no estimate		Tingay, A. & Tingay, S.R. n.d. South Pepper - North Herald Oil Field Project
Milligan		Lancelin - Dongara	Caspian Tern	no estimate		Fuller,P.J. (unpublished - Lancelin-Dongara islands survey)
Milligan		Lancelin - Dongara	Caspian Tern		1	Ford, J.R. Emu 64, 129-144 & 181-203
Milligan		Lancelin - Dongara	Eastern Reef Egret	no estimate		Fuller,P.J. (unpublished - Lancelin-Dongara islands survey)
Milligan		Lancelin - Dongara	Eastern Reef Egret		1	Ford, J.R. Emu 64, 129-144 & 181-203
Milligan		Lancelin - Dongara	Little Pied Cormorant		1	Fuller,P.J. (unpublished - Lancelin-Dongara islands survey)
Milligan		Lancelin - Dongara	Little Pied Cormorant		1	Ford, J.R. Emu 64, 129-144 & 181-203
Milligan		Lancelin - Dongara	Osprey		1	Fuller,P.J. (unpublished - Lancelin-Dongara islands survey)
Milligan		Lancelin - Dongara	Osprey	no estimate		Ford, J.R. Emu 64, 129-144 & 181-203
Milligan		Lancelin - Dongara	Pied Cormorant	no estimate		Fuller,P.J. (unpublished - Lancelin-Dongara islands survey)
Milligan		Lancelin - Dongara	Pied Cormorant			Ford, J.R. Emu 64, 129-144 & 181-203
Milligan		Lancelin - Dongara	Silver Gull		4	Ford, J.R. Emu 64, 129-144 & 181-203
Milligan		Lancelin - Dongara	Silver Gull	no estimate		Fuller,P.J. (unpublished - Lancelin-Dongara islands survey)
Mistake	n	Albany	Great-winged Petrel	no estimate		Serventy, D.L., Serventy, V.N & Warham, J. 1971. "Handbook of Australian Seabirds". A.H. and A.W. Reed, Adelaide
Mistake	n	Albany	Great-winged Petrel	no estimate		Abbott, I. 1978. Corella 2, 38-39
Mistake	n	Albany	Little Penguin		14	Collins, P.J. September & October 1990
Mistake	n	Albany	Little Penguin		35	Lane, S.G. 1977. West. Aust. Nat. 14, 27-28
Mistake	n	Albany	Little Penguin	no estimate		Serventy, D.L., Serventy, V.N & Warham, J. 1971. "Handbook of Australian Seabirds". A.H. and A.W. Reed, Adelaide
Mistake	n	Albany	Little Penguin	11-100		Abbott, I. 1978. Corella 2, 38-39
Mistake	n	Albany	Sooty Oystercatcher	no estimate		Serventy, D.L., Serventy, V.N & Warham, J. 1971. "Handbook of Australian Seabirds". A.H. and A.W. Reed, Adelaide
Mistake	n	Albany	Sooty Oystercatcher		1	Abbott, I. 1978. Corella 2, 38-39
Mistake	n	Albany	Sooty Oystercatcher		2	Lane, S.G. 1984. Corella 8, 64-66

ISLAND	GROUP	BIRD NAME	ESTIMATE	NUMBER	REFTXT
Mistaken	Albany	White-faced Storm-Petrel	no estimate		Serventy, D.L., Serventy, V.N & Warham, J. 1971. "Handbook of Australian Seabirds". A.H. and A.W. Reed, Adelaide
Mondrain	Archipelago of the Recherche	Flesh-footed Shearwater	no estimate		Abbott, I. 1981. Corella 5, 60-61
Mondrain	Archipelago of the Recherche	Flesh-footed Shearwater	no estimate		Serventy, D.L., Serventy, V.N & Warham, J. 1971. "Handbook of Australian Seabirds". A.H. and A.W. Reed, Adelaide
Mondrain	Archipelago of the Recherche	Flesh-footed Shearwater	no estimate		Abbott, I. 1978. J. Roy. Soc. West. Aust. 60, 115-128
Mondrain	Archipelago of the Recherche	Flesh-footed Shearwater	no estimate		Start, A.N. June 1976
Mondrain	Archipelago of the Recherche	Little Penguin	no estimate		Abbott, I. 1981. Corella 5, 60-61
Mondrain	Archipelago of the Recherche	Little Penguin	no estimate		Serventy, D.L., Serventy, V.N & Warham, J. 1971. "Handbook of Australian Seabirds". A.H. and A.W. Reed, Adelaide
Mondrain	Archipelago of the Recherche		no estimate		Serventy, D.L., Serventy, V.N & Warham, J. 1971. "Handbook of Australian Seabirds". A.H. and A.W. Reed, Adelaide
Mondrain	Archipelago of the Recherche	Pacific Gull		2	Abbott, I. 1981. Corella 5, 60-61
Mondrain	Archipelago of the Recherche	Pacific Gull		1	Abbott, I. 1978. J. Roy. Soc. West. Aust. 60, 115-128
Mondrain	Archipelago of the Recherche	White-faced Storm-Petrel			Abbott, I. 1981. Corella 5, 60-61
Mondrain	Archipelago of the Recherche	White-faced Storm-Petrel	no estimate		Abbott, I. 1978. J. Roy. Soc. West. Aust. 60, 115-128
Mushroom	Barrow	Caspian Tern	no estimate		Storr, G.M. 1984. Birds of the Pilbara region. Rec. West. Aust. Mus. Suppl. No. 16
Mushroom	Barrow	Caspian Tern		1	RAOU-NRS Sedgwick, E.H. & Butler, W.H. 1976
Mushroom	Barrow	Caspian Tern			Sedgewick, E.H. 1978. West. Aust. Nat. 14, 85-108
Mushroom	Barrow	Fairy Tern	no estimate		Storr, G.M. 1984. Birds of the Pilbara region. Rec. West. Aust. Mus. Suppl. No. 16
Mushroom	Barrow	Fairy Tern	no estimate		RAOU-NRS Butler, W.H. 19 August 1976
Mushroom	Barrow	Fairy Tern		100	Sedgewick, E.H. 1978. West. Aust. Nat. 14, 85-108
Mushroom	Barrow	Silver Gull	no estimate		Storr, G.M. 1984. Birds of the Pilbara region. Rec. West. Aust. Mus. Suppl. No. 16
Mushroom	Barrow	Wedge-tailed Shearwater	no estimate		Sedgewick, E.H. 1978. West. Aust. Nat. 14, 85-108
Mushroom	Barrow	Wedge-tailed Shearwater			Storr, G.M. 1984. Birds of the Pilbara region. Rec. West, Aust, Mus. Suppl. No. 16
Nares	Archipelago of the Recherche		no estimate		Serventy, D.L., Serventy, V.N & Warham, J. 1971. "Handbook of Australian Seabirds". A.H. and A.W. Reed, Adelaide
Nares	Archipelago of the Recherche		no estimate		Serventy, D.L., Serventy, V.N & Warham, J. 1971, "Handbook of Australian Seabirds", A.H. and A.W. Reed, Adelaide
Nares	Archipelago of the Recherche				Serventy, D.L., Serventy, V.N & Warham, J. 1971. "Handbook of Australian Seabirds". A.H. and A.W. Reed, Adelaide
Nares	Archipelago of the Recherche				Lane, S.G. 1984. Corella 8, 64-66
Nares	Archipelago of the Recherche				Lane, S.G. 1982. Corella 6, 51-52
Nares	Archipelago of the Recherche				Lane, S.G. 1982. Corella 6, 55-56
Nelson Rocks	Dampier Archipelago	Bridled Tern			Oliver, G. January 1991
Nelson Rocks	Dampier Archipelago	Bridled Tern	no estimate		Morris, K.D. 1983-1991, collated field notes
Nelson Rocks	Dampier Archipelago	Crested Tern	no estimate		Morris, K.D. 1983-1991, collated field notes
Nelson Rocks	Dampier Archipelago	Crested Tern	101-500		Oliver, G. April/May 1992
Nelson Rocks	Dampier Archipelago	Roseate Tern	no estimate		Dunlop, J.N. Oliver, G. & van Leeuwen, S. 1994. Corella 18(4), 118-119
New Year	Archipelago of the Recherche		no estimate		Collins, P.J. January 1990.
Newdegate		Caspian Tern	no estimate		Serventy, D.L., Serventy, V.N & Warham, J. 1971. "Handbook of Australian Seabirds". A.H. and A.W. Reed, Adelaide
Nirimba Cay (Peel Inlet)	Peel Inlet	Australian Pelican	no estimate		Storr, G.M. & Johnstone, R.E. 1988. Birds of the Swan Coastal Plain. Rec. West. Aust. Mus. Suppl. No. 28
Nirimba Cay (Peel Inlet)	Peel Inlet	Australian Pelican	no estimate		Serventy, D.L., Serventy, V.N & Warham, J. 1971. "Handbook of Australian Seabinds". A.H. and A.W. Reed, Adelaide
North East Regnard	Pilbara	Wedge-tailed Shearwater			Storr, G.M. 1984. Birds of the Pilbara region. Rec. West. Aust. Mus. Suppl. No. 16
North East Regnard	Pilbara	Wedge-tailed Shearwater			Serventy, D.L., Serventy, V.N & Warham, J. 1971. "Handbook of Australian Seabirds". A.H. and A.W. Reed, Adelaide
North East Regnard	Pilbara	White-bellied Sea-Eagle		1	Stanley, F. & Shields, A. December 1996
North Guano	Shark Bay	Bridled Tern			Morris, K.D. September 1989
North Guano	Shark Bay	Osprey			Fuller, P.J. and Burbidge, A.A., May 1997
North Guano	Shark Bay	Osprey			Burbidge, A.A. & Fuller, P.J. September 1997
North Guano	Shark Bay	Osprey			Morris, K.D. September 1989
North Guano	Shark Bay	Pacific Gull			Burbidge, A.A. & Fuller, P.J. September 1997
North Guano	Shark Bay	Pacific Gull	no estimate		Serventy, D.L., Serventy, V.N & Warham, J. 1971. "Handbook of Australian Seabirds". A.H. and A.W. Reed, Adelaide
North Guano	Shark Bay	Silver Gull	no estimate		Burbidge, A.A. & Fuller, P.J. September 1997
North Guano	Shark Bay	Silver Gull			Fuller, P.J. and Burbidge, A.A., May 1997
North Guano (islet to West)	Shark Bay	Roseate Tern			Fuller, P.J. and Burbidge, A.A., May 1997
North Kangaroo	Shark Bay	Fairy Tern			Burbidee, A.A. & Fuller, P.J. September 1997
North Kangaroo	Shark Bay	Osprey		1	Burbidge, A.A. & Fuller, P.J. September 1997
North Rangaroo	Chan bay	Coproy	1		

ISLAND	GROUP	BIRD_NAME	ESTIMATE	NUMBER	REFTXT
North Kangaroo	Shark Bay	Pied Oystercatcher		1	Burbidge, A.A. & Fuller, P.J. September 1997
North Kangaroo	Shark Bay	Silver Gull	no estimate		Burbidge, A.A. & Fuller, P.J. September 1997
North Mangrove	Mangrove	Eastern Reef Egret		1	Fuller, P.J. January/February 1988, FNB 82
North Mangrove	Mangrove	Osprey		1	Fuller, P.J. January/February 1988, FNB 82
North Mangrove	Mangrove	Osprey	no estimate		Tingay, A. & Tingay, S.R. n.d. South Pepper - North Herald Oil Field Project
North Muiron	Muiron Islands	Wedge-tailed Shearwater	no estimate		Storr, G.M. 1984. Birds of the Pilbara region. Rec. West. Aust. Mus. Suppl. No. 16
North Muiron	Muiron Islands	Wedge-tailed Shearwater	no estimate		Prince, R.I.T. June 1970
North Muiron	Muiron Islands	Wedge-tailed Shearwater	no estimate		Serventy, D.L., Serventy, V.N & Warham, J. 1971. "Handbook of Australian Seabirds". A.H. and A.W. Reed, Adelaide
North Sandy	Passage	Crested Tern	no estimate		Pendoley.K.L & Fitzpatrick.J. July 2000
North Sandy	Passage	Osprey	no estimate		Storr, G.M. 1984. Birds of the Pilbara region. Rec. West. Aust. Mus. Suppl. No. 16
North Sandy	Passage	Osprey	no estimate		Abbott, I. 1982. Corella 6, 119-122
North Sandy	Passage	Osprey	no estimate		Tingay, A. & Tingay, S.R. n.d. South Pepper - North Herald Oil Field Project
North Sandy	Passage	Pied Cormorant	no estimate		Serventy, D.L., Serventy, V.N & Warham, J. 1971. "Handbook of Australian Seabirds". A.H. and A.W. Reed, Adelaide
North Sandy	Passage	Silver Gull	no estimate		Abbott, I. 1979. Corella 3, 93-102
North Sandy	Passage	Silver Gull	no estimate		Tingay, A. & Tingay, S.R. n.d. South Pepper - North Herald Oil Field Project
North Sandy	Passage	Silver Gull	no estimate		Storr, G.M. 1984. Birds of the Pilbara region. Rec. West. Aust. Mus. Suppl. No. 16
North Sandy	Passage	Wedge-tailed Shearwater	no estimate		Storr, G.M. 1984. Birds of the Pilbara region. Rec. West. Aust. Mus. Suppl. No. 16
North Sandy	Passage	Wedge-tailed Shearwater	no estimate		Serventy, D.L., Serventy, V.N & Warham, J. 1971. "Handbook of Australian Seabirds". A.H. and A.W. Reed, Adelaide
North Sandy	Passage	Wedge-tailed Shearwater		143	Western Mining Corp. Ltd. Environmental Review, December 1990
North Sandy	Passage	Wedge-tailed Shearwater	no estimate		Abbott, I. 1979. Corella 3, 93-102
North Sandy	Passage	White-bellied Sea-Eagle		1	Stanley, F. & Shields, A. October 1995
North Sandy	Passage	White-bellied Sea-Eagle		1	Pendoley.K.L & Fitzpatrick.J. July 2000
North Sandy (islet adjacent)	Pilbara	Pied Cormorant	no estimate		Storr, G.M. 1984. Birds of the Pilbara region. Rec. West. Aust. Mus. Suppl. No. 16
North Turtle	Pilbara	Australian Pelican	101-500		Fuller, P.J. & Morris, K.D. 1984, FNB 61
North Turtle	Pilbara	Australian Pelican	no estimate		Storr, G.M. 1984. Birds of the Pilbara region. Rec. West. Aust. Mus. Suppl. No. 16
North Turtle	Pilbara	Australian Pelican		ca 600	Fuller, P.J. September 1981, FNB 44
North Turtle	Pilbara	Australian Pelican		ca 500	Watson,G. May 1999
North Turtle	Pilbara	Australian Pelican	501-1,000		Fuller, P.J. June 1982, FNB 48a
North Turtle	Pilbara	Australian Pelican		240	Kolichis, N. 1977. West. Aust. Nat. 13, 191-194
North Turtle	Pilbara	Australian Pelican	no estimate		Serventy, D.L., Serventy, V.N & Warham, J. 1971. "Handbook of Australian Seabirds". A.H. and A.W. Reed, Adelaide
North Turtle	Pilbara	Caspian Tern	no estimate		Storr, G.M. 1984. Birds of the Pilbara region. Rec. West. Aust. Mus. Suppl. No. 16
North Turtle	Pilbara	Pied Cormorant	no estimate		Watson,G. May 1999
North Turtle	Pilbara	Pied Cormorant		ca 500	Fuller, P.J. & Morris, K.D. 1984, FNB 61
North Turtle	Pilbara	Pied Cormorant		700	Fuller, P.J. June 1982, FNB 48a
North Turtle	Pilbara	Pied Cormorant	no estimate		Serventy, D.L., Serventy, V.N & Warham, J. 1971. "Handbook of Australian Seabirds". A.H. and A.W. Reed, Adelaide
North Turtle			1,000-10,000		Kolichis, N. 1977. West. Aust. Nat. 13, 191-194
North Turtle	Pilbara	Pied Cormorant	no estimate		Storr, G.M. 1984. Birds of the Pilbara region. Rec. West. Aust. Mus. Suppl. No. 16
North Turtle	Pilbara	White-bellied Sea-Eagle		1	Fuller, P.J. June 1982, FNB 48a
North Turtle	Pilbara	White-bellied Sea-Eagle	no estimate		Storr, G.M. 1984. Birds of the Pilbara region. Rec. West. Aust. Mus. Suppl. No. 16
North Twin Peaks	Archipelago of the Recherche	Flesh-footed Shearwater	no estimate		Serventy, D.L., Serventy, V.N & Warham, J. 1971. "Handbook of Australian Seabirds". A.H. and A.W. Reed, Adelaide
North Twin Peaks		Little Penguin	no estimate		Serventy, D.L., Serventy, V.N & Warham, J. 1971. "Handbook of Australian Seabirds". A.H. and A.W. Reed, Adelaide
North West	Montebello Islands	Caspian Tern	1		Burbidge,A.A. and Stanley,F. June 2001.
North West	Montebello Islands	Osprey	no estimate		Abbott, I. 1982. Corella 6, 119-122
North West	Montebello Islands	Osprey	1		Fuller, P.J., Burbidge, A.A., Stanley, F.J., Kendrick, P. & Grenfell, S. August 1995
North West	Montebello Islands	Osprey	no estimate		Storr, G.M. 1984. Birds of the Pilbara region. Rec. West. Aust. Mus. Suppl. No. 16
North West	Montebello Islands	Osprey		2	Kimber, P. 1985. CALM file 030072F4130
North West	Montebello Islands	Osprey	1		Burbidge,A.A. and Stanley,F. June 2001.
North West	Montebello Islands	White-bellied Sea-Eagle			Kimber, P. 1985. CALM file 030072F4130
Observatory	Archipelago of the Recherche	Caspian Tern		1	Lane, S.G. 1982. Corella 6, 71-72
Observatory	Archipelago of the Recherche	Little Penguin	11-100		Lane, S.G. 1982. Corella 6, 71-72

Operation         Construct         Percent	ISLAND	GROUP	BIRD NAME	ESTIMATE	NUMBER	REFTXT
Digrey         Lancelin - Dorgan         Silver Gul         no estimate         Fulder, P.J. Angeline- J. Lancelin - Dorgans allands survey).           Open         Archpielga of the Rocherthe         Piech Hontord Sharmeder         no estimate         Serrenty, U. J. 2014, N. Karuski, J. 1971. "Handbook of Australian Soabirds". All and A. W. Reed, Adelaida           Pany         Montebelo Islands         Werdge-balled Sharmeder         Norebelo Rocherthe         All and A. W. Reed, Adelaida           Pankely         Lowerdd Bunch         Birder GT         201-203         Fulder, P.J. Angeling A.A. Stanley, F.J. & Semon, M. July 1997           Pankely         Lowerdd Bunch         Birder GT         201-203         Fulder, P.J. Angeling A.A. Stanley, F.J. & Semon, M. July 1997           Pankely         Lowerdd Bunch         Birder GT         no estimate         10         Fulder, P.J. Angeling Hest Fulder, P.J. Montebol Fores           Pankely         Lowerdd Bunch         Birder GT         no estimate         10         Fulder, P.J. Montebol Fores           Pankely         Archpielga Of the Rocherthe         Ortes         10         Fulder, P.J. Montebol Fores         10         Fulder, P.J. Montebol Fores           Pankage         Pankage         Opensy         No estimate         10         Funder, P.J. Montebol Fores         10         Funder, P.J. Montebol Fores           Pan	Osprey	Lancelin - Dongara	Osprey		1	Fuller,P.J. (unpublished - Lancelin-Dongara islands survey)
Operation         Energy         Silver Gull         Cont         R. Theory         Description         Cont         R. Theory         Description         Cont         Rest         Description         Control         Description         Description <thdescription< th="">         Description         Descript</thdescription<>	Osprey	Lancelin - Dongara	Osprey		1	Ford, J.R. Emu 64, 129-144 & 181-203
Own         Achtpielgo of the Rechardon         Reschurder         To estimate         Serverty, U.N. 8 Warkman, J. 1971. "Handbook of Australian Seabinds", A.H. and A.W. Reed, Adelaide           Paray         Montbello Islands         Wedge-aulied Searvature         100-10         Montbello Islands         Montbello Islands         Wedge-aulied Searvature         100-10           Paray         Montbello Islands         Wedge-aulied Searvature         100-10         Montbello Islands         June 2012         June 20	Osprey	Lancelin - Dongara	Silver Gull	no estimate		Fuller,P.J. (unpublished - Lancelin-Dongara islands survey)
Paray         Monibelio Islands         Bridler Tun         no estimate         Fuller, P.J. Stunding, A.S., Stanker, F.J. & Semon, M. July 1997           Paray         Monibelio Islands         Wedge-tailed Shearvater         201-03         Fuller, P.J. Stunding, A.S., Stanker, F.J. & Semon, M. July 1997           Parakadya         Lowend Islands         Bidad Tam         2-0         Monis, K.D. 1983-1991, collained Islands         Monis, K.D. 1983-1991, collained Islands           Parakadya         Lowend Islands         Bidad Tam         2-0         Monis, K.D. 1983-1991, collained Islands         Monis, K.D. 1983-1991, collained Islands           Parakadya         Lowend Islands         Bidad Tam         2-0         Monis, K.D. 1983-1991, collained Islands         Monis, K.D. 1983-1991, collained Islan onte           Parakadya         Lowend Islands         Monis, K.D. 1983-1991, collained Islands         Monis, K.D. 1983-1991, collained Islands         Monis, K.D. 1984, Edited Islands           Parakadya         Parakadya         Monishelin Callained Islands         Nores, K.D. 1984, Edited Inter Planan region, Rec. Wetal, Auku, Kus, Suppl. No. 16           Parakadya         Parakadya         Monishelin Callained Islands         Nores, K.D. 1984, Edited Inter Planan region, Rec. Wetal, Auku, Kus, Suppl. No. 16           Parakadya         Parakadya         Monishelin Callained Islands         Nores, K.D. 1984, Edited Inter Planan Reado Auku, Massa, Suppl. No. 16<	Osprey	Lancelin - Dongara	Silver Gull		1	Ford, J.R. Emu 64, 129-144 & 181-203
Parage         Monteble bilands         Wedge tailed Sharwater         100-150         Monteble Carewals staded data           Pravisely         Lowendbills binds         Bridler C1.         210-24         Morris, K.D. 1983-1991, collared field notes           Pravakevja         Lowendbillslands         Share Cull         as 60         Morris, K.D. 1983-1991, collared field notes           Pravakevja         Lowendbillslands         Wedge tailed Share Autor         as 60         Morris, K.D. 1983-1991, collared field notes           Pravakevja         Lowendbillslands         Wedge tailed Share Autor         as 60         Morris, K.D. 1983-1991, collared field notes           Pravakevja         Lowendbillslands         Wedge tailed Share Autor         as 60         Morris, K.D. 1983-1991, collared field notes           Pravakey         Pravakey         Pravakey         As Morris, K.D. 1984-1991, collared field notes         Pravakey           Pravakey         Pravakey         Pravakey         Pravakey         Pravakey         Pravakey           Pravakey         Pravakey         Pravakey         Pravakey         Norris, K.D. 1994-11076 Or Net Pibara region. Rec. West. Aust. Mus. Suppl. No. 16           Pravakey         Pravakey         Australian Pelcian         10         Predican (Matchey)         Pravakey         Pravakey         Pravakey         Pravakey	Owen	Archipelago of the Recherche	Flesh-footed Shearwater	no estimate		Serventy, D.L., Serventy, V.N & Warham, J. 1971. "Handbook of Australian Seabirds". A.H. and A.W. Reed, Adelaide
Parage         Monteshelin laindns         Wenge-salied Shearouter         210-240         Fuller, PL, B. Suthudge, A.A., Sammo, M. July 1997           Parakeelyn         Lowendal laindns         Birdle The 2         Morris, K.D. 1983-1991, collated field notes           Parakeelyn         Lowendal laindns         Wer Gul         a 50         Morris, K.D. 1983-1991, collated field notes           Parakeelyn         Lowendal laindns         Werdge-sladd Shearouter         a 25         Morris, K.D. 1983-1991, collated field notes           Parakeelyn         Antipalago The Rechards         Casalon Them         1         Shearon, K.D. 1983-1991, collated field notes           Pasage         Antipalago The Rechards         Casalon Them         1         Shearon, K.H. 1983-1990, Collated field notes           Pasage         Pasage         Casalon Them         1         Shorr, G.M. 1984, Brits of the Pilbarn region. Rec. Vest. Latt. Mus. Suppl. No. 16           Pasage         Pasage         Pasage         Nithe-billing Society of the Pilbarn region. Rec. Vest. Latt. Mus. Suppl. No. 16           Pasage         Pasage         Withe-billing Society of the Pilbarn region. Rec. Vest. Latt. Mus. Suppl. No. 16           Pasage         Pasage         Nithe-billing Society of the Pilbarn region. Rec. Vest. Latt. Mus. Suppl. No. 16           Pasage         Pasage         Nithe Pilbarn region. Rec. Vest. Latt. Mus. Suppl. No. 16 <td>Pansy</td> <td>Montebello Islands</td> <td>Bridled Tern</td> <td>no estimate</td> <td></td> <td>Fuller, P.J., Burbidge, A.A., Stanley, F.J. &amp; Sermon, M. July 1997</td>	Pansy	Montebello Islands	Bridled Tern	no estimate		Fuller, P.J., Burbidge, A.A., Stanley, F.J. & Sermon, M. July 1997
Parakeeya Lowendai Islands Binder Tern 2:10 Morris, K.D. 1983-1991, collated field notes Parakeeya Lowendai Islands Wedge-tailed Shaarwater co. 50 Morris, K.D. 1983-1991, collated field notes Parakeeya Lowendai Islands Wedge-tailed Shaarwater co. 50 Morris, K.D. 1983-1991, collated field notes Parakeeya Lowendai Islands Wedge-tailed Shaarwater co. 50 Morris, K.D. 1983-1991, collated field notes Parakeeya Actspeakgo field Rockmere Graatwinged Patel no estimate 1 Puller, P.J. & Morris, K.D. 1983-1991, collated field notes Parakeeya Passage Passage Osperv no estimate 1 Serverity, U.K.S. Wahtam, J. 1971. Handbook of Australian Saabirds', A.H. and A.W. Read, Adelaide Passage Passage Vehice-belief See Eagle I Storr, G.M. 1984. Brite of the Philaran region, Rec. West, Aust. Mas. Suppl. No. 16 Passage Passage Weite-belief See Eagle I Polician Island, Joseph Rec. West, Aust. Mas. Suppl. No. 16 Passage Passage White-belief See Eagle I Polician Island, Joseph Rec. West, Aust. Mas. Suppl. No. 16 Passage Passage White-belief See Eagle I Polician Island, Joseph Rec. West, Aust. Mas. Suppl. No. 16 Passage Passage White-belief Passage II-100 Palcan region, Rec. West, Aust. Mas. Suppl. No. 16 Passage Passage Austafian Pelican II-100 Hange, Oxo May 1927. CALM Bit 1937/F3102 Parakeeya Australian Pelican II-100 Hange, Oxo May 1927. CALM Bit 1937/F3102 Palcan (Kinthe Bay) Bank Bay Australian Pelican II-100 Hange, Oxo May 1927. CALM Bit 1937/F3102 Palcan (Kinthe Bay) Bank Bay Australian Pelican II-100 Hange, Oxo May 1927. CALM Bit 1937/F3102 Palcan (Kinthe Bay) Bank Bay Australian Pelican II-100 Hange Oxo May 1927. CALM Bit 1937/F3102 Palcan (Kinthe Bay) Bank Bay Australian Pelican II-100 Hange Oxo May 1927. CALM Bit 1937/F3102 Palcan (Kinthe Bay) Bank Bay Australian Pelican II-100 Hange Oxo May 1927. CALM Bit 1937/F3102 Palcan (Kinthe Bay) Bank Bay Australian Pelican II-100 Hange Oxo May 1927. CALM Bit 1937/F3102 Palcan (Kinthe Bay) Bank Bay Australian Pelican II-100 Fall Palca II-100 Palcan (Kinthe Bay) Bank Bay Australian Pelican	Pansy	Montebello Islands	Wedge-tailed Shearwater		100-150	Montebello Renewal seabird data
Parakeejn         Lowendal Islands         Niker Guil         es         So         Moris, K.D. 1983-1991, collated field notes           Parakeejna         Moris, K.D. 1983-1991, collated field notes         Moris, K.D. 1983-1991, collated field notes           Parakeejna         Parakeejna         Moris, K.D. 1983-1991, collated field notes           Parakeejna         Passage         Capinin Term         no estimate         Serverny, U.S. Swramm, J. 1971. "Handbook of Australian Seabirds". AH and A.W. Reed, Adelaide           Passage         Passage         Dassage         Dassage         Serverny, U.S. Swramm, J. 1971. "Handbook of Australian Seabirds". AH and A.W. Reed, Adelaide           Passage         Passage         Dassage         Dassage         Serverny, U.S. Swramm, J. 1971. "Handbook of Australian Seabirds". AH and A.W. Reed, Adelaide           Passage         Passage         Write-belled Sea-Eagin         I         Serverny, U.S. Swramm, J. 1971. "Handbook of Australian Seabirds". AH and A.W. Reed, Adelaide           Palcan (Minuberly)         Kinberly         Australian Pelcan         In 2010         Halery, G.S.M. Way 1972. CALM Biel Stramm, J. 1971. "Handbook of Australian Seabirds". AH and A.W. Reed, Adelaide           Palcan (Minuberly)         Shark Bay         Shark Bay         Australian Pelcan         Gar 20         Lane, J.AK and Pelcan. Chalberly 171. "Handbook of Australian Seabirds". AH and A.W. Reed, Adelaide           Palcan (Min	Pansy	Montebello Islands	Wedge-tailed Shearwater		210-240	Fuller, P.J., Burbidge, A.A., Stanley, F.J. & Sermon, M. July 1997
Parakenying         Lowersdial landrals         Wedge-bailed See-Eagle         Parale         Constraints         Resource         Parale           Pascio (rear Barow         Mitch belied See-Eagle         Passage         Casavinged Period         No estimate         Sorventy, V. N. & Warfarm, J. 1971. "Handbook of Australian Seabrids". A.H. and A.W. Read, Adelaide           Passage         Passage         Casavinged Period         Casavinged Period         No estimate         Storr, G.M. 1984. Birds of the Pilbara region. Rea: West. Aust. Mus. Suppl. No. 16           Passage         Passage         Passage         No estimate         Storr, G.M. 1984. Birds of the Pilbara region. Rea: West. Aust. Mus. Suppl. No. 16           Passage         Passage         Withe-belied See-Eagle         I         Storr, G.M. 1984. Birds of the Pilbara region. Rea: West. Aust. Mus. Suppl. No. 16           Passage         Withe-belied See-Eagle         I         Passage         Passage         Notavity 200           Passage         Withe-belied See-Eagle         I         Passage         Passage         Notavity 200           Passage         Withe-belied See-Eagle         I         Passage         Storr, G.M. 1984. Pilcan         Passage         Passage<	Parakeelya	Lowendal Islands	Bridled Tern	2-10		Morris, K.D. 1983-1991, collated field notes
Pasco (near Barow)         Barow         White-bellied Sea-Eagle         1         Filter, P. J. & Morie, K. O. May 1985, FNB 69           Passage         Passage         Caspian Tern         no estimate         Serventy, D. L. Serventy, D. N. & Marham, J. 1971, "Handbook of Australian Seabirds", A.H. and A.W. Reed, Adelaide           Passage         Passage         Opsavage         No estimate         Store, G.M. 1994, Birds of the Pilbara region, Rec. West. Aust. Mus. Suppl. No. 16           Passage         Passage         Wedge-tailed Sharavater         no estimate         Store, G.M. 1994, Birds of the Pilbara region, Rec. West. Aust. Mus. Suppl. No. 16           Passage         Passage         White-bellied Sea-Eagle         1         Pedican (Adoley, K.L. & Fitzprintok, J. July 2000           Passage         Passage         White-bellied Sea-Eagle         1         Pedican (Birth Megr. G. 30 May 1972, CAUM file 1597/15102           Pelican (Sinth Key)         Stark Bay         Australian Pelican         11-100         Healton (Sinth Gay 1973)           Pelican (Sinth Key)         Stark Bay         Australian Pelican         62 000         Store MM 1984         Store MM 1984         Store MM 1984           Pelican (Sinth Key)         Stark Bay         Australian Pelican         62 000         Store MM 1984         Store MM 1984         Store MM 1984         No Alastralian Store MM 1984	Parakeelya	Lowendal Islands	Silver Gull		ca 50	Morris, K.D. 1983-1991, collated field notes
Paskage         Achipelago of the Rechercher         Creat-winged Periad         on estimate         Serveny, D.L. Serveny, V.N.& Wartam., 1971. "Handbook of Australian Seakinds". A H. and A.W. Reed, Adelaide           Passage         Passage         Opprey         no estimate         Stor, G.M. 1994. Birds of the Pilbara region. Rec. West. Aust. Mus. Suppl. No. 16           Passage         Passage         Passage         White-belled Sex-Engle         1         Stor, G.M. 1994. Birds of the Pilbara region. Rec. West. Aust. Mus. Suppl. No. 16           Passage         Passage         White-belled Sex-Engle         1         Stor, G.M. 1994. Birds of the Pilbara region. Rec. West. Aust. Mus. Suppl. No. 16           Passage         Passage         White-belled Sex-Engle         1         Pendoley K.L. Story 2000.         Common Story 2000.           Passage         Passage         Australian Pielscan         11:100         Pendoley K.L. Story 2000.         Common Story 2000.         Passage           Passage         Australian Pielscan         11:100         Pendoley K.L. Story 2000.         CALMScience 3(2). 109-124.           Pelican (Shark Bay)         Shark Bay         Australian Pielscan         6 arours 30. Shark Bay         Caspian Term         6 20         Lane, J.A.K. and Person, G.B. (published in Burbidge and Fuller, 2000. CALMScience 3(2). 109-124.           Pelican (Shark Bay)         Shark Bay         Caspian Term	Parakeelya	Lowendal Islands	Wedge-tailed Shearwater		ca 50	Morris, K.D. 1983-1991, collated field notes
Passage         Passage         Caspian Tern         Passage         Passage         Operation Net. L& Fitzparrick. J. July 2000           Passage         Passage         Passage         Wedge-tailed Shearvater         no estimate         Stort, G.M. 1994. Birds of the Pilbaar region, Rec. West. Aust. Mus. Suppl. No. 16           Passage         Passage         White-belied See-Eagle         1         Stanley, F. Shirds, A. October 1995           Passage         Passage         White-belied See-Eagle         1         Pandoley, KL & Fitzparrick. J. July 2000           Passage         Passage         White-belied See-Eagle         1         Pacida M. Mark J. July 2000           Passage         Australian Pelcian         11-100         Pelcian Mark J. July 2000           Felcian (Shark Bay)         Shark Ray         Australian Pelcian         no estimate         Serventy, D. Shark Nay         Australian Pelcian         6 runners         Burbidge, A. & Fuller, P. July 2000         CALMScience 3(2), 109-124.           Felcian (Shark Bay)         Shark Ray         Australian Pelcian         6 runners         Burbidge, A. & Fuller, P. July 2000         CALMScience 3(2), 109-124.           Felcian (Shark Bay)         Shark Ray         Australian Pelcian         6 runners         Burbidge, A. & Burbidge, A. Studiege, P. July 2000         CALMScience 3(2), 109-124.           Felcian (Shar	Pasco (near Barrow)	Barrow	White-bellied Sea-Eagle		1	Fuller, P.J. & Morris, K.D. May 1985, FNB 69
Passage         Passage         Osprey         no estimate         Stor, G.M. 1984. Birds of the Pilbara region. Rec. West. Aust. Mus. Suppl. No. 16           Passage         Passage         Passage         White-belied Sea-Eagle         1         Starlay, F. & Shuids, A. October 1995           Passage         Passage         White-belied Sea-Eagle         1         Pendoar, K. L. & Fitzparitot, J. July 2000           Passage         Passage         Australian Paican         11-00         Hean Stand, Joseph Boraparte Gull CALM file 05971F3102           Palcan (Shark Bay)         Shark Bay         Australian Paican         no estimate         Calor Stark Bay           Palcan (Shark Say)         Shark Bay         Australian Paican         no estimate         Calor Stark Bay           Palcan (Shark Say)         Shark Bay         Australian Paican         6 runnes         Burbidge, A.A. & Fuller, P.J. September 1997           Palcan (Shark Say)         Shark Bay         Australian Paican         no estimate         Storr, G.M. 1984. Birds of the Palbara region. Rec. West. Aust. Mus. Suppl. No. 16           Palcan (Shark Say)         Shark Bay         Australian Paican         no estimate         Storr, G.M. 1984. Birds of the Palbara region. Rec. West. Aust. Mus. Suppl. No. 16           Palcan (Shark Bay)         Shark Bay         Caspian Term         no estimate         Storr. G.M. 1984. Birds of the	Pasley	Archipelago of the Recherche	Great-winged Petrel	no estimate		Serventy, D.L., Serventy, V.N & Warham, J. 1971. "Handbook of Australian Seabirds". A.H. and A.W. Reed, Adelaide
Passage         Passage         Osproy         no estimate         Storr, G.M. 1984. Birds of the Pilbara region. Rec. West. Aust. Mus. Suppl. No. 16           Passage         Passage         White-belied Sae-Eagle         1         Starlay, F. & Shindis, A. Cotcher 1985           Passage         White-belied Sae-Eagle         1         Pendical, KL A Fitzparitol, J. July 2000           Passage         Matchelied Sae-Eagle         1         Pendical, KL A Fitzparitol, July 2000           Passage         Matchelied Sae-Eagle         1         Pendical, KL A Fitzparitol, July 2000           Palcian (Kinhardiey)         Kinder Key         Australian Pelican         11:100         Hence, XJ Match Bit 1971           Palcian (Shark Bay)         Shark Bay         Australian Pelican         no estimate         62 uruns. JA K. And Peaston, G. B. (publied in Burbidge and Fuller, 2000, CALMScience 3(2), 109-124.           Pelican (Shark Bay)         Shark Ray         Australian Pelican         no estimate         Storr, G. M. 1994. Eards of the Pilbaar argoin, Rec. West. Aust. Mus. Suppl. No. 16           Pelican (Shark Bay)         Shark Ray         Australian Pelican         no estimate         Storr, G. M. 1994. Eards of the Pilbaar argoin, Rec. West. Aust. Mus. Suppl. No. 16           Pelican (Shark Bay)         Shark Ray         Caspin Term         no estimate         Storr, G. M. 1994. Eards of the Pilbaar argoin, Rec. West. Aust. Mus. S	Passage	Passage	Caspian Tern		1	Pendoley,K.L & Fitzpatrick,J. July 2000
Passage         Needge-tailed Shearwater         no esimate         Storr, G.M. 1984, Birds of the Pilbara region. Rec. West. Aust. Mus. Suppl. No. 16           Passage         Passage         White-belled Sea-Eagle         1         Stanley, F. & Shindis, A. October 1995           Pelcan (Kimberley)         Minberley         Australian Pelican         11-100         Pelcins (Kimberley)           Minberley         Australian Pelican         10-100         Pelcins (Kimberley)         Naturalian Seabinds': A.H. and A.W. Reed, Adelaide           Pelican (Kimberley)         Minberley         Australian Pelican         no esimate         Serventy, V.N. & Warham, J. 1917. 'Handbook of Australian Seabinds': A.H. and A.W. Reed, Adelaide           Pelican (Shark Bay)         Shark Bay         Australian Pelican         no esimate         Grunnes         Burtlege, A.A. & Fuller, P.J. September 1997           Pelican (Shark Bay)         Shark Bay         Australian Pelican         no esimate         Grunnes         Burtlege, A.A. & Fuller, P.J. September 1997           Pelican (Shark Bay)         Shark Bay         Australian Pelican         no esimate         Grunnes         Burtlege, A.A. & Fuller, P.J. September 1997           Pelican (Shark Bay)         Shark Bay         Caspian Tern         Grunnes         Durtlege, A.K. and Pearson, G.B. (published in Burbidge and Fuller, 2000. CALMScience 3(2), 109-124.           Pelican (Shark	Passage	Passage	Osprey	no estimate		Storr, G.M. 1984. Birds of the Pilbara region. Rec. West. Aust. Mus. Suppl. No. 16
PassagePassageWhite-belled Sear-Eagle1Pendiew, K.L. & Fuzpatrick.J. July 2000Pelican (Kimberley)KimberleyAustralian Pelican11-100Pelican (Isherk)CALM file 015971F3102Pelican (Kimberley)KimberleyAustralian Pelican11-100Hanley, G. 30 May 1972. CALM file 015971F3102Pelican (Shark Bay)Shark BayAustralian Pelicanno estimateServenty, V.J. Swarhan, J. 1971. "Handbook of Australian Seabirds". A.H. and A.W. Reed, AdelaidePelican (Shark Bay)Shark BayAustralian Pelican6 runnersBurling, A.A. & Fuller, P.J. September 1997Pelican (Shark Ray)Shark BayAustralian Pelican6 runnersBurling, A.A. & Aulter, P.J. September 1997Pelican (Shark Ray)Shark BayAustralian Pelicanno estimateStor. C.M. 1984. Birds of the Pilbara region. Rec. West. Aust. Mus. Suppl. No. 16Pelican (Shark Ray)Shark BayCaspian Tern40Lane, J.A.K. and Paarson, G.B. (published in Burbidge and Fuller, 2000. CALMScience 3(2), 109-124.Pelican (Shark Bay)Shark BayCaspian Tern40Lane, J.A.K. and Paarson, G.B. (published in Burbidge and Fuller, 2000. CALMScience 3(2), 109-124.Pelican (Shark Bay)Shark BayCaspian Tern40Lane, J.A.K. and Paarson, G.B. (published in Burbidge and Fuller, 2000. CALMScience 3(2), 109-124.Pelican (Shark Bay)Shark BayPacific Gullno estimateServenty, U.L., Serventy, V.N.R. Warham, J. 1971. "Handbook of Australian Seabirds". A.H. and A.W. Reed, AdelaidePelican (Shark Bay)Shark BayPacific Gullno estimateServen	Passage		Wedge-tailed Shearwater	no estimate		Storr, G.M. 1984. Birds of the Pilbara region. Rec. West. Aust. Mus. Suppl. No. 16
Pelican (Kimberley)         Kimberley         Kimberley         Australian Pelican         11-100         Pelican Island, Joseph Bonaparte Gulf CALM life 01597/F3102           Pelican (Kimberley)         Kimberley         Australian Pelican         11-100         Haney, G. 30 May 1972. CALM life 1597/F3102           Pelican (Shark Bay)         Shark Bay         Australian Pelican         no estimate         Serventy, D.L., Serventy, V.N & Warham, J. 1971. "Handbook of Australian Seabirds". A.H. and A.W. Reed, Adelaide           Pelican (Shark Bay)         Shark Bay         Australian Pelican         o estimate         Serventy, D.L., Serventy, V.N & Warham, J. 1971. "Handbook of Australian Seabirds". A.H. and AW. Reed, Adelaide           Pelican (Shark Bay)         Shark Bay         Australian Pelican         no estimate         Serventy, D.L., Serventy, V.N & Warham, J. 1971. "Handbook of Australian Seabirds". AH. and AW. Reed, Adelaide           Pelican (Shark Bay)         Shark Bay         Australian Pelican         no estimate         Strike of the Pilibar Burbidge and Fuller, 2000. CALMScience 3(2), 109-124.           Pelican (Shark Bay)         Shark Bay         Caspian Tern         40         Lane, JA.K. and Pearson, G.B. (published in Burbidge and Fuller, 2000. CALMScience 3(2), 109-124.           Pelican (Shark Bay)         Shark Bay         Caspian Tern         no estimate         Serventy, D.L., Serventy, D.L. Serventy, D.N. Serventy, D.N. Serventy, D.N. Serventy, D.N. Serventy, D.N. Serventy, D.N. Serventy,	Passage				1	Stanley, F. & Shields, A. October 1995
Pelican (Kimberley)         Kimberley         Kimberley         Australian Pelican         11-100         Pelican Island, Joseph Bonaparte Gulf CALM life 01597/F3102           Pelican (Kimberley)         Kimberley         Australian Pelican         11-100         Haney, G. 30 May 1972. CALM life 1597/F3102           Pelican (Shark Bay)         Shark Bay         Australian Pelican         no estimate         Serventy, D.L., Serventy, V.N & Warham, J. 1971. "Handbook of Australian Seabirds". A.H. and A.W. Reed, Adelaide           Pelican (Shark Bay)         Shark Bay         Australian Pelican         o estimate         Serventy, D.L., Serventy, V.N & Warham, J. 1971. "Handbook of Australian Seabirds". A.H. and AW. Reed, Adelaide           Pelican (Shark Bay)         Shark Bay         Australian Pelican         no estimate         Serventy, D.L., Serventy, V.N & Warham, J. 1971. "Handbook of Australian Seabirds". AH. and AW. Reed, Adelaide           Pelican (Shark Bay)         Shark Bay         Australian Pelican         no estimate         Strike of the Pilibar Burbidge and Fuller, 2000. CALMScience 3(2), 109-124.           Pelican (Shark Bay)         Shark Bay         Caspian Tern         40         Lane, JA.K. and Pearson, G.B. (published in Burbidge and Fuller, 2000. CALMScience 3(2), 109-124.           Pelican (Shark Bay)         Shark Bay         Caspian Tern         no estimate         Serventy, D.L., Serventy, D.L. Serventy, D.N. Serventy, D.N. Serventy, D.N. Serventy, D.N. Serventy, D.N. Serventy, D.N. Serventy,	Passage	Passage	White-bellied Sea-Eagle		1	Pendoley, K.L & Fitzpatrick, J. July 2000
Pelican (Shark Bay)         Shark Bay         Australian Pelican         on estimate         Serventy, D.L., Serventy, V.N & Warham, J. 1971, "Handbook of Australian Seabirds": A.H. and A.W. Reed, Adelaide           Pelican (Shark Bay)         Shark Bay         Australian Pelican         6 arunners         Burbidge, A.A. & Fuller, P.J. September 1997           Pelican (Shark Bay)         Shark Bay         Australian Pelican         6 arunners         Burbidge, A.A. & Fuller, P.J. September 1997           Pelican (Shark Bay)         Shark Bay         Australian Pelican         6 arunners         Burbidge, A.A. & Fuller, P.J. September 1997           Pelican (Shark Bay)         Shark Bay         Australian Pelican         6 arunners         6 arunners           Shark Bay         Shark Bay         Caspian Tem         6 arunners         6 arunners         6 arunners           Pelican (Shark Bay)         Shark Bay         Caspian Tem         40         Lane, J.A.K. and Pearson, G.B. (published in Burbidge and Fuller, 2000. CALMScience 3(2), 109-124.           Pelican (Shark Bay)         Shark Bay         Caspian Tem         40         Lane, J.A.K. and Pearson, G.B. (published in Burbidge and Fuller, 2000. CALMScience 3(2), 109-124.           Pelican (Shark Bay)         Shark Bay         Pacific Guil         no estimate         2         Lane, J.A.K. and Pearson, G.B. (published in Burbidge and Fuller, 2000. CALMScience 3(2), 109-124.      <	Pelican (Kimberley)		Australian Pelican	11-100		
Pelican (Shark Bay)Shark BayAustralian Pelicanca 20Lane, J.A.K. and Pearson, G.B. (published in Burbidge and Fuller, 2000. CALMScience 3(2), 109-124.Pelican (Shark Bay)Shark BayAustralian Pelican6 rumersBurbidge, A.A. Fuller, P.J. and Burbidge, A.A. May 1997Pelican (Shark Bay)Shark BayAustralian Pelicanca 70Lane, J.A.K. and Pearson, G.B. (published in Burbidge and Fuller, 2000. CALMScience 3(2), 109-124.Pelican (Shark Bay)Shark BayAustralian Pelicanno estimateStorr, G.M. 1984. Birds of the Pilbara region. Rec. West. Aust. Mus. Suppl. No. 16Pelican (Shark Bay)Shark BayCaspian Tern40Lane, J.A.K. and Pearson, G.B. (published in Burbidge and Fuller, 2000. CALMScience 3(2), 109-124.Pelican (Shark Bay)Shark BayCaspian Tern40Lane, J.A.K. and Pearson, G.B. (published in Burbidge and Fuller, 2000. CALMScience 3(2), 109-124.Pelican (Shark Bay)Shark BayCaspian Tern40Lane, J.A.K. and Pearson, G.B. (published in Burbidge and Fuller, 2000. CALMScience 3(2), 109-124.Pelican (Shark Bay)Shark BayPacific Gullno estimateServenty, D.L., Serventy, V.N. & Warham, J. 1971. "Handbook of Australian Seabirds". A.H. and A.W. Reed, AdelaidePelican (Shark Bay)Shark BayPacific Gullno estimateServenty, D.L., Serventy, V.N. & Warham, J. 1971. "Handbook of Australian Seabirds". A.H. and A.W. Reed, AdelaidePelican (Shark Bay)Shark BayPied Cormorantno estimateLane, J.A.K. and Pearson, G.B. (published in Burbidge and Fuller, 2000. CALMScience 3(2), 109-124.Pelican (Shark Bay)Shark Bay <td< td=""><td>Pelican (Kimberley)</td><td>Kimberley</td><td>Australian Pelican</td><td>11-100</td><td></td><td>Hanley, G. 30 May 1972. CALM file 15971F3102</td></td<>	Pelican (Kimberley)	Kimberley	Australian Pelican	11-100		Hanley, G. 30 May 1972. CALM file 15971F3102
Pelican (Shark Bay)Shark BayAustralian Pelicanca 20Lane, J.A.K. and Pearson, G.B. (published in Burbidge and Fuller, 2000. CALMScience 3(2), 109-124.Pelican (Shark Bay)Shark BayAustralian Pelican6 rumersBurbidge, A.A. Fuller, P.J. and Burbidge, A.A. May 1997Pelican (Shark Bay)Shark BayAustralian Pelicanca 70Lane, J.A.K. and Pearson, G.B. (published in Burbidge and Fuller, 2000. CALMScience 3(2), 109-124.Pelican (Shark Bay)Shark BayAustralian Pelicanno estimateStorr, G.M. 1984. Birds of the Pilbara region. Rec. West. Aust. Mus. Suppl. No. 16Pelican (Shark Bay)Shark BayCaspian Tern40Lane, J.A.K. and Pearson, G.B. (published in Burbidge and Fuller, 2000. CALMScience 3(2), 109-124.Pelican (Shark Bay)Shark BayCaspian Tern40Lane, J.A.K. and Pearson, G.B. (published in Burbidge and Fuller, 2000. CALMScience 3(2), 109-124.Pelican (Shark Bay)Shark BayCaspian Tern40Lane, J.A.K. and Pearson, G.B. (published in Burbidge and Fuller, 2000. CALMScience 3(2), 109-124.Pelican (Shark Bay)Shark BayPacific Gullno estimateServenty, D.L., Serventy, V.N. & Warham, J. 1971. "Handbook of Australian Seabirds". A.H. and A.W. Reed, AdelaidePelican (Shark Bay)Shark BayPacific Gullno estimateServenty, D.L., Serventy, V.N. & Warham, J. 1971. "Handbook of Australian Seabirds". A.H. and A.W. Reed, AdelaidePelican (Shark Bay)Shark BayPied Cormorantno estimateLane, J.A.K. and Pearson, G.B. (published in Burbidge and Fuller, 2000. CALMScience 3(2), 109-124.Pelican (Shark Bay)Shark Bay <td< td=""><td>Pelican (Shark Bay)</td><td>Shark Bay</td><td>Australian Pelican</td><td>no estimate</td><td></td><td>Serventy, D.L., Serventy, V.N &amp; Warham, J. 1971. "Handbook of Australian Seabirds". A.H. and A.W. Reed, Adelaide</td></td<>	Pelican (Shark Bay)	Shark Bay	Australian Pelican	no estimate		Serventy, D.L., Serventy, V.N & Warham, J. 1971. "Handbook of Australian Seabirds". A.H. and A.W. Reed, Adelaide
Pelican (Shark Bay)         Shark Bay         Australian Pelican         6 runners         Burbidge, A.A. & Fuller, P.J. September 1997           Pelican (Shark Bay)         Shark Bay         Australian Pelican         62         Fuller, P.J. and Burbidge, A.A. May 1997           Pelican (Shark Bay)         Shark Bay         Australian Pelican         no estimate         Storr, G.M. 1984. Birds of the Pilbara region. Rec. West. Aust. Mus. Suppl. No. 16           Pelican (Shark Bay)         Shark Bay         Caspian Tern         40         Lane, J.A.K. and Pearson, G.B. (published in Burbidge and Fuller, 2000. CALMScience 3(2), 109-124.           Pelican (Shark Bay)         Shark Bay         Caspian Tern         40         Lane, J.A.K. and Pearson, G.B. (published in Burbidge and Fuller, 2000. CALMScience 3(2), 109-124.           Pelican (Shark Bay)         Shark Bay         Caspian Tern         no estimate         Serventy, D.L., Serventy, V.N & Wahram, J. 1971. "Handbook of Australian Seabirds". A.H. and A.W. Reed, Adelaide           Pelican (Shark Bay)         Shark Bay         Pacific Gull         no estimate         Serventy, D.L., Serventy, V.N & Wahram, J. 1971. "Handbook of Australian Seabirds". A.H. and A.W. Reed, Adelaide           Pelican (Shark Bay)         Shark Bay         Pacific Gull         no estimate         Lane, J.A.K. and Pearson, G.B. (published in Burbidge and Fuller, 2000. CALMScience 3(2), 109-124.           Pelican (Shark Bay)         Shark Bay         Pied C			Australian Pelican		ca 20	
Pelican (Shark Bay)Shark BayAustralian Pelican92Fuller, P.J. and Burbidge, A.A., May 1997Pelican (Shark Bay)Shark BayAustralian Pelicanca 70Lane, J.A.K. and Pearson, G.B. (published in Burbidge and Fuller, 2000, CALMScience 3(2), 109-124.Pelican (Shark Bay)Shark BayCaspian Tern40Lane, J.A.K. and Pearson, G.B. (published in Burbidge and Fuller, 2000, CALMScience 3(2), 109-124.Pelican (Shark Bay)Shark BayCaspian Tern40Lane, J.A.K. and Pearson, G.B. (published in Burbidge and Fuller, 2000, CALMScience 3(2), 109-124.Pelican (Shark Bay)Shark BayCaspian Ternno estimateStork Bay, D.L., Serventy, V.N. & Warham, J. 1971. "Handbook of Australian Seabirds", A.H. and A.W. Reed, AdelaidePelican (Shark Bay)Shark BayPacific Gullno estimateStork Bay, D.L., Serventy, V.N. & Warham, J. 1971. "Handbook of Australian Seabirds", A.H. and A.W. Reed, AdelaidePelican (Shark Bay)Shark BayPacific Gullno estimateStork Bay, D.L., Serventy, V.N. & Warham, J. 1971. "Handbook of Australian Seabirds", A.H. and A.W. Reed, AdelaidePelican (Shark Bay)Shark BayPacific Gullno estimateLane, J.A.K. and Pearson, G.B. (published in Burbidge and Fuller, 2000, CALMScience 3(2), 109-124.Pelican (Shark Bay)Shark BayPied Cormorantno estimateLane, J.A.K. and Pearson, G.B. (published in Burbidge and Fuller, 2000, CALMScience 3(2), 109-124.Pelican (Shark Bay)Shark BayPied Cormorantno estimateLane, J.A.K. and Pearson, G.B. (published in Burbidge and Fuller, 2000, CALMScience 3(2), 109-124.Pelican (Shark Bay) <t< td=""><td></td><td>Shark Bay</td><td>Australian Pelican</td><td></td><td>6 runners</td><td>Burbidge, A.A. &amp; Fuller, P.J. September 1997</td></t<>		Shark Bay	Australian Pelican		6 runners	Burbidge, A.A. & Fuller, P.J. September 1997
Pelican (Shark Bay)         Shark Bay         Australian Pelican         ca 70         Lane, J.A.K. and Pearson, G.B. (published in Burbidge and Fuller, 2000. CALMScience 3(2), 109-124.           Pelican (Shark Bay)         Shark Bay         Caspian Tern         40         Lane, J.A.K. and Pearson, G.B. (published in Burbidge and Fuller, 2000. CALMScience 3(2), 109-124.           Pelican (Shark Bay)         Shark Bay         Caspian Tern         45         Fuller, P.J. September 1978, FNB 18           Pelican (Shark Bay)         Shark Bay         Caspian Tern         no estimate         Serventy, D.L., Serventy, V.N & Warham, J. 1971. "Handbook of Australian Seabirds". A.H. and A.W. Reed, Adelaide           Pelican (Shark Bay)         Shark Bay         Pacific Gull         no estimate         Serventy, D.L., Serventy, V.N & Warham, J. 1971. "Handbook of Australian Seabirds". A.H. and A.W. Reed, Adelaide           Pelican (Shark Bay)         Shark Bay         Pacific Gull         no estimate         Serventy, D.L., Serventy, V.N & Warham, J. 1971. "Handbook of Australian Seabirds". A.H. and A.W. Reed, Adelaide           Pelican (Shark Bay)         Shark Bay         Pacific Gull         no estimate         Lane, J.A.K. and Pearson, G.B. (published in Burbidge and Fuller, 2000. CALMScience 3(2), 109-124.           Pelican (Shark Bay)         Shark Bay         Pacific Gull         no estimate         Lane, J.A.K. and Pearson, G.B. (published in Burbidge and Fuller, 2000. CALMScience 3(2), 109-124. <t< td=""><td>Pelican (Shark Bay)</td><td>Shark Bay</td><td>Australian Pelican</td><td></td><td></td><td></td></t<>	Pelican (Shark Bay)	Shark Bay	Australian Pelican			
Pelican(Shark Bay)Shark BayCaspian Tern40Lane, J.A.K. and Pearson, G.B. (published in Burbidge and Fuller, 2000. CALMScience 3(2), 109-124.Pelican(Shark Bay)Shark BayCaspian Tern40Lane, J.A.K. and Pearson, G.B. (published in Burbidge and Fuller, 2000. CALMScience 3(2), 109-124.Pelican(Shark Bay)Shark BayCaspian Ternno estimateServenty, D.L., Serventy, V.N & Warham, J. 1971. "Handbook of Australian Seabirds". A.H. and A.W. Reed, AdelaidePelican(Shark Bay)Shark BayPacific Gullno estimateServenty, D.L., Serventy, V.N & Warham, J. 1971. "Handbook of Australian Seabirds". A.H. and A.W. Reed, AdelaidePelican(Shark Bay)Shark BayPacific Gullno estimateServenty, D.L., Serventy, V.N & Warham, J. 1971. "Handbook of Australian Seabirds". A.H. and AW. Reed, AdelaidePelican(Shark Bay)Shark BayPied Cormorantno estimateLane, J.A.K. and Pearson, G.B. (published in Burbidge and Fuller, 2000. CALMScience 3(2), 109-124.Pelican(Shark Bay)Shark BayPied Cormorantno estimateLane, J.A.K. and Pearson, G.B. (published in Burbidge and Fuller, 2000. CALMScience 3(2), 109-124.Pelican(Shark Bay)Shark BayPied Cormorantno estimateLane, J.A.K. and Pearson, G.B. (published in Burbidge and Fuller, 2000. CALMScience 3(2), 109-124.Pelican(Shark Bay)Shark BayPied Cormorantno estimateServenty, D.L., Serventy, U.N. & Warham, J. 1971. "Handbook of Australian Seabirds". A.H. and A.W. Reed, AdelaidePelican(Shark Bay)Shark BayPied Cormorantno estim	Pelican (Shark Bay)	Shark Bay	Australian Pelican		ca 70	
Pelican(Shark Bay)Shark BayCaspian Tern40Lane, J.A.K. and Pearson, G.B. (published in Burbidge and Fuller, 2000. CALMScience 3(2), 109-124.Pelican(Shark Bay)Shark BayCaspian Tern40Lane, J.A.K. and Pearson, G.B. (published in Burbidge and Fuller, 2000. CALMScience 3(2), 109-124.Pelican(Shark Bay)Shark BayCaspian Ternno estimateServenty, D.L., Serventy, V.N & Warham, J. 1971. "Handbook of Australian Seabirds". A.H. and A.W. Reed, AdelaidePelican(Shark Bay)Shark BayPacific Gullno estimateServenty, D.L., Serventy, V.N & Warham, J. 1971. "Handbook of Australian Seabirds". A.H. and A.W. Reed, AdelaidePelican(Shark Bay)Shark BayPacific Gullno estimateServenty, D.L., Serventy, V.N & Warham, J. 1971. "Handbook of Australian Seabirds". A.H. and AW. Reed, AdelaidePelican(Shark Bay)Shark BayPied Cormorantno estimateLane, J.A.K. and Pearson, G.B. (published in Burbidge and Fuller, 2000. CALMScience 3(2), 109-124.Pelican(Shark Bay)Shark BayPied Cormorantno estimateLane, J.A.K. and Pearson, G.B. (published in Burbidge and Fuller, 2000. CALMScience 3(2), 109-124.Pelican(Shark Bay)Shark BayPied Cormorantno estimateLane, J.A.K. and Pearson, G.B. (published in Burbidge and Fuller, 2000. CALMScience 3(2), 109-124.Pelican(Shark Bay)Shark BayPied Cormorantno estimateServenty, D.L., Serventy, U.N. & Warham, J. 1971. "Handbook of Australian Seabirds". A.H. and A.W. Reed, AdelaidePelican(Shark Bay)Shark BayPied Cormorantno estim			Australian Pelican	no estimate		
Pelican (Shark Bay)         Shark Bay         Caspian Tern         44         Fuller, P.J. September 1978, FNE 18           Pelican (Shark Bay)         Shark Bay         Caspian Tern         40         Lane, J.A.K. and Pearson, G.B. (published in Burbidge and Fuller, 2000. CALMScience 3(2), 109-124.           Pelican (Shark Bay)         Shark Bay         Pacific Gull         4         Fuller, P.J. September 1978, FNB 18           Pelican (Shark Bay)         Shark Bay         Pacific Gull         a         Fuller, P.J. September 1978, FNB 18           Pelican (Shark Bay)         Shark Bay         Pacific Gull         no estimate         Serventy, U. N. & Warham, J. 1971. "Handbook of Australian Seabirds". A.H. and A.W. Reed, Adelaide           Pelican (Shark Bay)         Shark Bay         Pacific Gull         no estimate         Lane, J.A.K. and Pearson, G.B. (published in Burbidge and Fuller, 2000. CALMScience 3(2), 109-124.           Pelican (Shark Bay)         Shark Bay         Pied Cormorant         no estimate         Lane, J.A.K. and Pearson, G.B. (published in Burbidge and Fuller, 2000. CALMScience 3(2), 109-124.           Pelican (Shark Bay)         Shark Bay         Pied Cormorant         no estimate         Serventy, D.L., Serventy, V.N & Warham, J. 1971. "Handbook of Australian Seabirds". A.H. and A.W. Reed, Adelaide           Pelican (Shark Bay)         Shark Bay         Pied Cormorant         noo-estinate         Serventy, D.L., Serventy, V.N & Warham, J.			Caspian Tern		40	
Pelican (Shark Bay)       Shark Bay       Caspian Tern       no estimate       Serventy, D.L., Serventy, V.N & Warham, J. 1971. "Handbook of Australian Seabirds", A.H. and A.W. Reed, Adelaide         Pelican (Shark Bay)       Shark Bay       Pacific Gull       A       Fuller, P.J. September 1978, FNB 18         Pelican (Shark Bay)       Shark Bay       Pacific Gull       no estimate       Serventy, U.L., Serventy, V.N. & Warham, J. 1971. "Handbook of Australian Seabirds", A.H. and A.W. Reed, Adelaide         Pelican (Shark Bay)       Shark Bay       Pacific Gull       no estimate       Serventy, U.L., Serventy, V.N. & Warham, J. 1971. "Handbook of Australian Seabirds", A.H. and A.W. Reed, Adelaide         Pelican (Shark Bay)       Shark Bay       Pacific Gull       no estimate       Lane, J.A.K. and Pearson, G.B. (published in Burbidge and Fuller, 2000. CALMScience 3(2), 109-124.         Pelican (Shark Bay)       Shark Bay       Pied Cormorant       1,000-10,000       Lane, J.A.K. and Pearson, G.B. (published in Burbidge and Fuller, 2000. CALMScience 3(2), 109-124.         Pelican (Shark Bay)       Shark Bay       Pied Cormorant       1,000-10,000       Lane, J.A.K. and Pearson, G.B. (published in Burbidge and Fuller, 2000. CALMScience 3(2), 109-124.         Pelican (Shark Bay)       Shark Bay       Pied Cormorant       1,000-10,000       Lane, J.A.K. and Pearson, G.B. (published in Burbidge and Fuller, 2000. CALMScience 3(2), 109-124.         Pelican (Shark Bay)       Shark Bay	Pelican (Shark Bay)				45	
Pelican (Shark Bay)Shark BayCaspian Ternno estimateServenty, D.L., Serventy, V.N & Warham, J. 1971. "Handbook of Australian Seabirds". A.H. and A.W. Reed, AdelaidePelican (Shark Bay)Shark BayPacific Gull4Fuller, P.J. September 1978, FNB 18Pelican (Shark Bay)Shark BayPacific Gull02Lane, J.A.K. and Pearson, G.B. (published in Burbidge and Fuller, 2000. CALMScience 3(2), 109-124.Pelican (Shark Bay)Shark BayPied Cormorantno estimateLane, J.A.K. and Pearson, G.B. (published in Burbidge and Fuller, 2000. CALMScience 3(2), 109-124.Pelican (Shark Bay)Shark BayPied Cormorant1,000-10,000Lane, J.A.K. and Pearson, G.B. (published in Burbidge and Fuller, 2000. CALMScience 3(2), 109-124.Pelican (Shark Bay)Shark BayPied Cormorant1,000-10,000Lane, J.A.K. and Pearson, G.B. (published in Burbidge and Fuller, 2000. CALMScience 3(2), 109-124.Pelican (Shark Bay)Shark BayPied Cormorant1,000-10,000Lane, J.A.K. and Pearson, G.B. (published in Burbidge and Fuller, 2000. CALMScience 3(2), 109-124.Pelican (Shark Bay)Shark BayPied Cormorant1,000-10,000Lane, J.A.K. and Pearson, G.B. (published in Burbidge and Fuller, 2000. CALMScience 3(2), 109-124.Pelican (Shark Bay)Shark BayPied Cormorant1,000-10,000Lane, J.A.K. and Pearson, G.B. (published in Burbidge and Fuller, 2000. CALMScience 3(2), 109-124.Pelican (Shark Bay)Shark BayPied Cormorant1,000-10,000Lane, J.A.K. and Pearson, G.B. (published in Burbidge and Fuller, 2000. CALMScience 3(2), 109-124.Pelican (Shark Bay)Shark Bay </td <td>Pelican (Shark Bay)</td> <td>Shark Bay</td> <td>Caspian Tern</td> <td></td> <td>40</td> <td>Lane, J.A.K. and Pearson, G.B. (published in Burbidge and Fuller, 2000. CALMScience 3(2), 109-124.</td>	Pelican (Shark Bay)	Shark Bay	Caspian Tern		40	Lane, J.A.K. and Pearson, G.B. (published in Burbidge and Fuller, 2000. CALMScience 3(2), 109-124.
Pelican (Shark Bay)Shark BayPacific GullAFuller, P.J. September 1978, FNB 18Pelican (Shark Bay)Shark BayPacific Gullno estimateServenty, D.L., Serventy, D.L., Serventy, V.N. & Warham, J. 1971. "Handbook of Australian Seabirds". A.H. and A.W. Reed, AdelaidePelican (Shark Bay)Shark BayPied Cormorantno estimateLane, J.A.K. and Pearson, G.B. (published in Burbidge and Fuller, 2000. CALMScience 3(2), 109-124.Pelican (Shark Bay)Shark BayPied Cormorantno estimateLane, J.A.K. and Pearson, G.B. (published in Burbidge and Fuller, 2000. CALMScience 3(2), 109-124.Pelican (Shark Bay)Shark BayPied Cormorant1,000-10,000Lane, J.A.K. and Pearson, G.B. (published in Burbidge and Fuller, 2000. CALMScience 3(2), 109-124.Pelican (Shark Bay)Shark BayPied Cormorant1,000-10,000Lane, J.A.K. and Pearson, G.B. (published in Burbidge and Fuller, 2000. CALMScience 3(2), 109-124.Pelican (Shark Bay)Shark BayPied Cormorant1,000-10,000Lane, J.A.K. and Pearson, G.B. (published in Burbidge and Fuller, 2000. CALMScience 3(2), 109-124.Pelican (Shark Bay)Shark BayPied Cormorant1,000-10,000Lane, J.A.K. and Pearson, G.B. (published in Burbidge and Fuller, 2000. CALMScience 3(2), 109-124.Pelican (Shark Bay)Shark BayPied Cormorant1,000-10,000Lane, J.A.K. and Pearson, G.B. (published in Burbidge and Fuller, 2000. CALMScience 3(2), 109-124.Pelican (Shark Bay)Shark BayPied Cormorant1,000-10,000Lane, J.A.K. and Pearson, G.B. (published in Burbidge and Fuller, 2000. CALMScience 3(2), 109-124.Pelican (Shark Bay)<				no estimate	-	
Pelican (Shark Bay)Shark BayPacific Gull2Lane, J.A.K. and Pearson, G.B. (published in Burbidge and Fuller, 2000. CALMScience 3(2), 109-124.Pelican (Shark Bay)Shark BayPied Cormorantno estimateLane, J.A.K. and Pearson, G.B. (published in Burbidge and Fuller, 2000. CALMScience 3(2), 109-124.Pelican (Shark Bay)Shark BayPied Cormorant1,000-10,000Lane, J.A.K. and Pearson, G.B. (published in Burbidge and Fuller, 2000. CALMScience 3(2), 109-124.Pelican (Shark Bay)Shark BayPied Cormorant1,000-10,000Lane, J.A.K. and Pearson, G.B. (published in Burbidge and Fuller, 2000. CALMScience 3(2), 109-124.Pelican (Shark Bay)Shark BayPied Cormorant1,000-10,000Lane, J.A.K. and Pearson, G.B. (published in Burbidge and Fuller, 2000. CALMScience 3(2), 109-124.Pelican (Shark Bay)Shark BayPied Cormorant1,000-10,000Lane, J.A.K. and Pearson, G.B. (published in Burbidge and Fuller, 2000. CALMScience 3(2), 109-124.Pelican (Shark Bay)Shark BayPied Cormorant101-500Fuller, P.J. September 1978, FNB 18Pelican (Shark Bay)Shark BayPied Cormorant1,000-10,000Lane, J.A.K. and Pearson, G.B. (published in Burbidge and Fuller, 2000. CALMScience 3(2), 109-124.Pelican (Shark Bay)Shark BayPied Cormorant1,000-10,000Lane, J.A.K. and Pearson, G.B. (published in Burbidge and Fuller, 2000. CALMScience 3(2), 109-124.Pelican (Shark Bay)Shark BayPied Orstrecatcher210Lane, J.A.K. and Pearson, G.B. (published in Burbidge and Fuller, 2000. CALMScience 3(2), 109-124.Pelican (Shark Bay)Shark BayPied Orstre	Pelican (Shark Bay)	Shark Bay			4	Fuller, P.J. September 1978, FNB 18
Pelican (Shark Bay)Shark BayPacific Gull2Lane, J.A.K. and Pearson, G.B. (published in Burbidge and Fuller, 2000. CALMScience 3(2), 109-124.Pelican (Shark Bay)Shark BayPied Cormorantno estimateLane, J.A.K. and Pearson, G.B. (published in Burbidge and Fuller, 2000. CALMScience 3(2), 109-124.Pelican (Shark Bay)Shark BayPied Cormorant1,000-10,000Lane, J.A.K. and Pearson, G.B. (published in Burbidge and Fuller, 2000. CALMScience 3(2), 109-124.Pelican (Shark Bay)Shark BayPied Cormorant1,000-10,000Lane, J.A.K. and Pearson, G.B. (published in Burbidge and Fuller, 2000. CALMScience 3(2), 109-124.Pelican (Shark Bay)Shark BayPied Cormorant1,000-10,000Lane, J.A.K. and Pearson, G.B. (published in Burbidge and Fuller, 2000. CALMScience 3(2), 109-124.Pelican (Shark Bay)Shark BayPied Cormorant1,000-10,000Lane, J.A.K. and Pearson, G.B. (published in Burbidge and Fuller, 2000. CALMScience 3(2), 109-124.Pelican (Shark Bay)Shark BayPied Cormorant101-500Fuller, P.J. September 1978, FNB 18Pelican (Shark Bay)Shark BayPied Cormorant1,000-10,000Lane, J.A.K. and Pearson, G.B. (published in Burbidge and Fuller, 2000. CALMScience 3(2), 109-124.Pelican (Shark Bay)Shark BayPied Cormorant1,000-10,000Lane, J.A.K. and Pearson, G.B. (published in Burbidge and Fuller, 2000. CALMScience 3(2), 109-124.Pelican (Shark Bay)Shark BayPied Orstreatcher4Burbidge, A.A. & Fuller, P.J. September 1977Pelican (Shark Bay)Shark BayPied Oystercatcher4Burbidge, A.A. & Fuller, P.J. a	Pelican (Shark Bay)		Pacific Gull	no estimate		
Pelican (Shark Bay)Shark BayPied Cormorant1,000-10,000Lane, J.A.K. and Pearson, G.B. (published in Burbidge and Fuller, 2000. CALMScience 3(2), 109-124.Pelican (Shark Bay)Shark BayPied Cormorantca 1150Fuller, P.J. and Burbidge, A.A., May 1997Pelican (Shark Bay)Shark BayPied Cormorant1,000-10,000Lane, J.A.K. and Pearson, G.B. (published in Burbidge and Fuller, 2000. CALMScience 3(2), 109-124.Pelican (Shark Bay)Shark BayPied Cormorantno estimateServenty, D.L., Serventy, V.N & Warham, J. 1971. "Handbook of Australian Seabirds". A.H. and A.W. Reed, AdelaidePelican (Shark Bay)Shark BayPied Cormorant101-500Fuller, P.J. September 1978, FNB 18Pelican (Shark Bay)Shark BayPied Cormorant100-10,000Lane, J.A.K. and Pearson, G.B. (published in Burbidge and Fuller, 2000. CALMScience 3(2), 109-124.Pelican (Shark Bay)Shark BayPied Oystercatcher2-10Lane, J.A.K. and Pearson, G.B. (published in Burbidge and Fuller, 2000. CALMScience 3(2), 109-124.Pelican (Shark Bay)Shark BayPied Oystercatcher2-10Lane, J.A.K. and Pearson, G.B. (published in Burbidge and Fuller, 2000. CALMScience 3(2), 109-124.Pelican (Shark Bay)Shark BayPied Oystercatcher2-10Lane, J.A.K. and Pearson, G.B. (published in Burbidge and Fuller, 2000. CALMScience 3(2), 109-124.Pelican (Shark Bay)Shark BaySilver Gullca 90Fuller, P.J. and Burbidge, A.A. & Fuller, P.J. September 1997Pelican (Shark Bay)Shark BaySilver Gullno estimateca 90Fuller, P.J. and Burbidge, A.A. May 1997 <td>Pelican (Shark Bay)</td> <td>Shark Bay</td> <td>Pacific Gull</td> <td></td> <td>2</td> <td></td>	Pelican (Shark Bay)	Shark Bay	Pacific Gull		2	
Pelican (Shark Bay)Shark BayPied Cormorant1,000-10,000Lane, J.A.K. and Pearson, G.B. (published in Burbidge and Fuller, 2000. CALMScience 3(2), 109-124.Pelican (Shark Bay)Shark BayPied Cormorantca 1150Fuller, P.J. and Burbidge, A.A., May 1997Pelican (Shark Bay)Shark BayPied Cormorant1,000-10,000Lane, J.A.K. and Pearson, G.B. (published in Burbidge and Fuller, 2000. CALMScience 3(2), 109-124.Pelican (Shark Bay)Shark BayPied Cormorantno estimateServenty, D.L., Serventy, V.N & Warham, J. 1971. "Handbook of Australian Seabirds". A.H. and A.W. Reed, AdelaidePelican (Shark Bay)Shark BayPied Cormorant101-500Fuller, P.J. September 1978, FNB 18Pelican (Shark Bay)Shark BayPied Cormorant100-10,000Lane, J.A.K. and Pearson, G.B. (published in Burbidge and Fuller, 2000. CALMScience 3(2), 109-124.Pelican (Shark Bay)Shark BayPied Oystercatcher2-10Lane, J.A.K. and Pearson, G.B. (published in Burbidge and Fuller, 2000. CALMScience 3(2), 109-124.Pelican (Shark Bay)Shark BayPied Oystercatcher2-10Lane, J.A.K. and Pearson, G.B. (published in Burbidge and Fuller, 2000. CALMScience 3(2), 109-124.Pelican (Shark Bay)Shark BayPied Oystercatcher2-10Lane, J.A.K. and Pearson, G.B. (published in Burbidge and Fuller, 2000. CALMScience 3(2), 109-124.Pelican (Shark Bay)Shark BaySilver Gullca 90Fuller, P.J. and Burbidge, A.A. & Fuller, P.J. September 1997Pelican (Shark Bay)Shark BaySilver Gullno estimateca 90Fuller, P.J. and Burbidge, A.A. May 1997 <td>Pelican (Shark Bay)</td> <td>Shark Bay</td> <td>Pied Cormorant</td> <td>no estimate</td> <td></td> <td>Lane, J.A.K. and Pearson, G.B. (published in Burbidge and Fuller, 2000. CALMScience 3(2), 109-124.</td>	Pelican (Shark Bay)	Shark Bay	Pied Cormorant	no estimate		Lane, J.A.K. and Pearson, G.B. (published in Burbidge and Fuller, 2000. CALMScience 3(2), 109-124.
Pelican (Shark Bay)Shark BayPied Cormorantca 1150Fuller, P.J. and Burbidge, A.A., May 1997Pelican (Shark Bay)Shark BayPied Cormorant1,000-10,000Lane, J.A.K. and Pearson, G.B. (published in Burbidge and Fuller, 2000. CALMScience 3(2), 109-124.Pelican (Shark Bay)Shark BayPied Cormorantno estimateServenty, D.L., Serventy, V.N & Warham, J. 1971. "Handbook of Australian Seabirds". A.H. and A.W. Reed, AdelaidePelican (Shark Bay)Shark BayPied Cormorant101-500Fuller, P.J. September 1978, FNB 18Pelican (Shark Bay)Shark BayPied Cormorant1,000-10,000Lane, J.A.K. and Pearson, G.B. (published in Burbidge and Fuller, 2000. CALMScience 3(2), 109-124.Pelican (Shark Bay)Shark BayPied Oystercatcher2-10Lane, J.A.K. and Pearson, G.B. (published in Burbidge and Fuller, 2000. CALMScience 3(2), 109-124.Pelican (Shark Bay)Shark BayPied Oystercatcher2-10Lane, J.A.K. and Pearson, G.B. (published in Burbidge and Fuller, 2000. CALMScience 3(2), 109-124.Pelican (Shark Bay)Shark BayPied Oystercatcher2-10Lane, J.A.K. and Pearson, G.B. (published in Burbidge and Fuller, 2000. CALMScience 3(2), 109-124.Pelican (Shark Bay)Shark BayPied Oystercatcher2-10Lane, J.A.K. and Pearson, G.B. (published in Burbidge and Fuller, 2000. CALMScience 3(2), 109-124.Pelican (Shark Bay)Shark BaySilver Gullno estimateca 90Fuller, P.J. and Burbidge, A.A., Way 1997Sark BaySilver Gullno estimatePelican (Wilson Inlet)Caspian Ternno estimateServenty, D.			Pied Cormorant			
Pelican (Shark Bay)Shark BayPied Cormorantno estimateServenty, D.L., Serventy, V.N & Warham, J. 1971. "Handbook of Australian Seabirds". A.H. and A.W. Reed, AdelaidePelican (Shark Bay)Shark BayPied Cormorant101-500Fuller, P.J. September 1978, FNB 18Pelican (Shark Bay)Shark BayPied Cormorant1,000-10,000Lane, J.A.K. and Pearson, G.B. (published in Burbidge and Fuller, 2000. CALMScience 3(2), 109-124.Pelican (Shark Bay)Shark BayPied Oystercatcher2-10Lane, J.A.K. and Pearson, G.B. (published in Burbidge and Fuller, 2000. CALMScience 3(2), 109-124.Pelican (Shark Bay)Shark BayPied Oystercatcher2-10Lane, J.A.K. and Pearson, G.B. (published in Burbidge and Fuller, 2000. CALMScience 3(2), 109-124.Pelican (Shark Bay)Shark BayPied Oystercatcher2-10Lane, J.A.K. and Pearson, G.B. (published in Burbidge and Fuller, 2000. CALMScience 3(2), 109-124.Pelican (Shark Bay)Shark BayPied Oystercatcher2-10Lane, J.A.K. and Pearson, G.B. (published in Burbidge and Fuller, 2000. CALMScience 3(2), 109-124.Pelican (Shark Bay)Shark BaySilver Gullca 90Fuller, P.J. and Burbidge, A.A., May 1997Pelican (Shark Bay)Shark BaySilver Gullno estimateServenty, D.L., Serventy, V.N & Warham, J. 1971. "Handbook of Australian Seabirds". A.H. and A.W. Reed, AdelaidePelican (Wilson Inlet)Caspian Ternno estimateServenty, D.L., Serventy, V.N & Warham, J. 1971. "Handbook of Australian Seabirds". A.H. and A.W. Reed, AdelaidePembertonNickol BayCrested Tern35Van Leeuwen, S. & Dunlop, N. May	Pelican (Shark Bay)	Shark Bay			ca 1150	
Pelican (Shark Bay)Shark BayPied Cormorantno estimateServenty, D.L., Serventy, V.N & Warham, J. 1971. "Handbook of Australian Seabirds". A.H. and A.W. Reed, AdelaidePelican (Shark Bay)Shark BayPied Cormorant101-500Fuller, P.J. September 1978, FNB 18Pelican (Shark Bay)Shark BayPied Cormorant1,000-10,000Lane, J.A.K. and Pearson, G.B. (published in Burbidge and Fuller, 2000. CALMScience 3(2), 109-124.Pelican (Shark Bay)Shark BayPied Oystercatcher2-10Lane, J.A.K. and Pearson, G.B. (published in Burbidge and Fuller, 2000. CALMScience 3(2), 109-124.Pelican (Shark Bay)Shark BayPied Oystercatcher2-10Lane, J.A.K. and Pearson, G.B. (published in Burbidge and Fuller, 2000. CALMScience 3(2), 109-124.Pelican (Shark Bay)Shark BayPied Oystercatcher2-10Lane, J.A.K. and Pearson, G.B. (published in Burbidge and Fuller, 2000. CALMScience 3(2), 109-124.Pelican (Shark Bay)Shark BayPied Oystercatcher2-10Lane, J.A.K. and Pearson, G.B. (published in Burbidge and Fuller, 2000. CALMScience 3(2), 109-124.Pelican (Shark Bay)Shark BaySilver Gullca 90Fuller, P.J. and Burbidge, A.A., May 1997Pelican (Shark Bay)Shark BaySilver Gullno estimateServenty, D.L., Serventy, V.N & Warham, J. 1971. "Handbook of Australian Seabirds". A.H. and A.W. Reed, AdelaidePelican (Wilson Inlet)Caspian Ternno estimateServenty, D.L., Serventy, V.N & Warham, J. 1971. "Handbook of Australian Seabirds". A.H. and A.W. Reed, AdelaidePembertonNickol BayCrested Tern35Van Leeuwen, S. & Dunlop, N. May	Pelican (Shark Bay)	Shark Bay	Pied Cormorant	1,000-10,000		Lane, J.A.K. and Pearson, G.B. (published in Burbidge and Fuller, 2000. CALMScience 3(2), 109-124.
Pelican (Shark Bay)Shark BayPied Cormorant101-500Fuller, P.J. September 1978, FNB 18Pelican (Shark Bay)Shark BayPied Ormorant1,000-10,000Lane, J.A.K. and Pearson, G.B. (published in Burbidge and Fuller, 2000. CALMScience 3(2), 109-124.Pelican (Shark Bay)Shark BayPied Oystercatcher2-10Lane, J.A.K. and Pearson, G.B. (published in Burbidge and Fuller, 2000. CALMScience 3(2), 109-124.Pelican (Shark Bay)Shark BayPied Oystercatcher2-10Lane, J.A.K. and Pearson, G.B. (published in Burbidge and Fuller, 2000. CALMScience 3(2), 109-124.Pelican (Shark Bay)Shark BayPied Oystercatcher2-10Lane, J.A.K. and Pearson, G.B. (published in Burbidge and Fuller, 2000. CALMScience 3(2), 109-124.Pelican (Shark Bay)Shark BayPied Oystercatcher2-10Lane, J.A.K. and Pearson, G.B. (published in Burbidge and Fuller, 2000. CALMScience 3(2), 109-124.Pelican (Shark Bay)Shark BaySilver Gullca 90Fuller, P.J. September 1997Pelican (Shark Bay)Shark BaySilver Gullca 90Fuller, P.J. and Burbidge, A.A., May 1997Pelican (Wilson Inlet)Caspian Ternno estimateServenty, D.L., Serventy, V.N & Warham, J. 1971. "Handbook of Australian Seabirds". A.H. and A.W. Reed, AdelaidePembertonNickol BayCrested Tern35Van Leeuwen, S. & Dunlop, N. May 1991PendertonShoalwater BayAustralian Pelican20Clarke, A. October 1998, February 1999PenguinShoalwater BayAustralian Pelican20Clarke, A. October 1998, February 1999PenguinShoal	Pelican (Shark Bay)					
Pelican (Shark Bay)Shark BayPied Cormorant1,000-10,000Lane, J.A.K. and Pearson, G.B. (published in Burbidge and Fuller, 2000. CALMScience 3(2), 109-124.Pelican (Shark Bay)Shark BayPied Oystercatcher2-10Lane, J.A.K. and Pearson, G.B. (published in Burbidge and Fuller, 2000. CALMScience 3(2), 109-124.Pelican (Shark Bay)Shark BayPied Oystercatcher4Burbidge, A.A. & Fuller, P.J. September 1997Pelican (Shark Bay)Shark BaySilver Gullca 90Fuller, P.J. and Burbidge, A.A., May 1997Pelican (Shark Bay)Shark BaySilver Gullno estimateServenty, D.L., Serventy, V.N & Warham, J. 1971. "Handbook of Australian Seabirds". A.H. and A.W. Reed, AdelaidePelican (Wilson Inlet)Caspian Ternno estimateServenty, D.L., Serventy, V.N & Warham, J. 1971. "Handbook of Australian Seabirds". A.H. and A.W. Reed, AdelaidePembertonNickol BayCrested Tern35Van Leeuwen, S. & Dunlop, N. May 1991PenguinShoalwater BayAustralian Pelican20Clarke, A. October 1998, February 1999PenguinShoalwater BayAustralian Pelican30+Clarke, A. October 1998, February 1999	Pelican (Shark Bay)	Shark Bay	Pied Cormorant	101-500		
Pelican (Shark Bay)Shark BayPied Oystercatcher2-10Lane, J.A.K. and Pearson, G.B. (published in Burbidge and Fuller, 2000. CALMScience 3(2), 109-124.Pelican (Shark Bay)Shark BayPied Oystercatcher4Burbidge, A.A. & Fuller, P.J. September 1997Pelican (Shark Bay)Shark BaySilver Gullca 90Fuller, P.J. and Burbidge, A.A. May 1997Pelican (Shark Bay)Shark BaySilver Gullno estimateServenty, D.L., Serventy, V.N & Warham, J. 1971. "Handbook of Australian Seabirds". A.H. and A.W. Reed, AdelaidePelican (Wilson Inlet)Caspian Ternno estimateServenty, D.L., Serventy, V.N & Warham, J. 1971. "Handbook of Australian Seabirds". A.H. and A.W. Reed, AdelaidePembertonNickol BayCrested Tern35Van Leeuwen, S. & Dunlop, N. May 1991PenguinShoalwater BayAustralian Pelican20Clarke, A. October 1998, February 1999PenguinShoalwater BayAustralian Pelican30+Clarke, A. October 1998, February 1999	Pelican (Shark Bay)		Pied Cormorant	1,000-10,000		
Pelican (Shark Bay)       Shark Bay       Pied Øystercatcher       4       Burbidge, A.A. & Fuller, P.J. September 1997         Pelican (Shark Bay)       Shark Bay       Silver Gull       ca 90       Fuller, P.J. and Burbidge, A.A., May 1997         Pelican (Shark Bay)       Shark Bay       Silver Gull       no estimate       Serventy, D.L., Serventy, V.N & Warham, J. 1971. "Handbook of Australian Seabirds". A.H. and A.W. Reed, Adelaide         Pelican (Wilson Inlet)       Caspian Tern       no estimate       Serventy, D.L., Serventy, V.N & Warham, J. 1971. "Handbook of Australian Seabirds". A.H. and A.W. Reed, Adelaide         Pemberton       Nickol Bay       Crested Tern       35       Van Leeuwen, S. & Dunlop, N. May 1991         Penguin       Shoalwater Bay       Australian Pelican       20       Clarke, A. October 1998, February 1999         Penguin       Shoalwater Bay       Australian Pelican       30+       Clarke, A. October 1998, February 1999	Pelican (Shark Bay)					
Pelican (Shark Bay)       Shark Bay       Silver Gull       ca 90       Fuller, P.J. and Burbidge, A.A., May 1997         Pelican (Shark Bay)       Shark Bay       Silver Gull       no estimate       Serventy, D.L., Serventy, V.N & Warham, J. 1971. "Handbook of Australian Seabirds". A.H. and A.W. Reed, Adelaide         Pelican (Wilson Inlet)       Caspian Tern       no estimate       Serventy, D.L., Serventy, V.N & Warham, J. 1971. "Handbook of Australian Seabirds". A.H. and A.W. Reed, Adelaide         Pemberton       Nickol Bay       Crested Tern       35       Van Leeuwen, S. & Dunlop, N. May 1991         Penguin       Shoalwater Bay       Australian Pelican       20       Clarke, A. October 1998, February 1999         Penguin       Shoalwater Bay       Australian Pelican       30+       Clarke, A. October 1998, February 1999	Pelican (Shark Bay)				4	
Pelican (Shark Bay)         Shark Bay         Silver Gull         no estimate         Serventy, D.L., Serventy, V.N & Warham, J. 1971. "Handbook of Australian Seabirds". A.H. and A.W. Reed, Adelaide           Pelican (Wilson Inlet)         Caspian Tern         no estimate         Serventy, D.L., Serventy, V.N & Warham, J. 1971. "Handbook of Australian Seabirds". A.H. and A.W. Reed, Adelaide           Pemberton         Nickol Bay         Caspian Tern         35         Van Leeuwen, S. & Dunlop, N. May 1991           Pemberton         Nickol Bay         Crested Tern         57         Van Leeuwen, S. & Dunlop, N. May 1991           Penguin         Shoalwater Bay         Australian Pelican         20         Clarke, A. October 1998, February 1999           Penguin         Shoalwater Bay         Australian Pelican         30+         Clarke, A. October 1998, February 1999					ca 90	
Pelican (Wilson Inlet)         Caspian Tern         no estimate         Serventy, D.L., Serventy, V.N & Warham, J. 1971. "Handbook of Australian Seabirds". A.H. and A.W. Reed, Adelaide           Pemberton         Nickol Bay         Caspian Tern         35         Van Leeuwen, S. & Dunlop, N. May 1991           Pemberton         Nickol Bay         Crested Tern         57         Van Leeuwen, S. & Dunlop, N. May 1991           Penguin         Shoalwater Bay         Australian Pelican         20         Clarke, A. October 1998, February 1999           Penguin         Shoalwater Bay         Australian Pelican         30+         Clarke, A. October 1998, February 1999	Pelican (Shark Bay)			no estimate		
PembertonNickol BayCaspian Tern35Van Leeuwen, S. & Dunlop, N. May 1991PembertonNickol BayCrested Tern57Van Leeuwen, S. & Dunlop, N. May 1991PenguinShoalwater BayAustralian Pelican20Clarke, A. October 1998, February 1999PenguinShoalwater BayAustralian Pelican30+Clarke, A. October 1998, February 1999	Pelican (Wilson Inlet)		Caspian Tern	no estimate		
Pemberton         Nickol Bay         Crested Tern         57         Van Leeuwen, S. & Dunlop, N. May 1991           Penguin         Shoalwater Bay         Australian Pelican         20         Clarke, A. October 1998, February 1999           Penguin         Shoalwater Bay         Australian Pelican         30+         Clarke, A. October 1998, February 1999	Pemberton	Nickol Bay			35	
Penguin         Shoalwater Bay         Australian Pelican         20         Clarke, A. October 1998, February 1999           Penguin         Shoalwater Bay         Australian Pelican         30+         Clarke, A. October 1998, February 1999	Pemberton				57	
Penguin         Shoalwater Bay         Australian Pelican         30+         Clarke, A. October 1998, February 1999	Penguin				20	
	Penguin					
	Penguin		Bridled Tern	no estimate		

ISLAND	GROUP	BIRD_NAME	ESTIMATE	NUMBER	REFTXT
Penguin	Shoalwater Bay	Bridled Tern	no estimate		Dunlop, J.N. and Jenkins, J. 1992. Colonial Waterbirds 15, 75-82
Penguin	Shoalwater Bay	Bridled Tern		12/1500	Garavanta,C.A.M & Wooller,R.D. 2000 Emu 100, 169/174
Penguin	Shoalwater Bay	Bridled Tern	no estimate		Storr, G.M. & Johnstone, R.E. 1988. Birds of the Swan Coastal Plain. Rec.West. Aust. Mus. Suppl. No. 28
Penguin	Shoalwater Bay	Bridled Tern	11-100		RAOU-NRS Lynam, Tony 1977
Penguin	Shoalwater Bay	Bridled Tern	no estimate		Chape, S. 1984. Penquin Island Draft Management Plan. National Parks Authority / Dept Cons. & Environ., Perth
Penguin	Shoalwater Bay	Bridled Tern	1,000-10,000		Dunlop, J.N., Klomp, N.I. & Wooller, R.D. 1988. Corella 12, 93-98
Penguin	Shoalwater Bay	Bridled Tern		ca 1100	Dunlop, J.N. & Jenkins, J. 1994. Corella 18(2), 33-36
Penguin	Shoalwater Bay	Bridled Tern	no estimate		Dunlop, J.N. & Jenkins, J. 1994. Corella 18(2), 33-36
Penguin	Shoalwater Bay	Caspian Tern	no estimate		Serventy, D.L., Serventy, V.N & Warham, J. 1971. "Handbook of Australian Seabirds". A.H. and A.W. Reed, Adelaide
Penguin	Shoalwater Bay	Caspian Tern		1	Dunlop, J.N., Klomp, N.I. & Wooller, R.D. 1988. Corella 12, 93-98
Penguin	Shoalwater Bay	Caspian Tern		1	RAOU-NRS Sedgwick, E.H. 1939-47
Penguin	Shoalwater Bay	Little Penguin	11-100		RAOU-NRS Sedgwick, E.H. 1939-47
Penguin	Shoalwater Bay	Little Penguin	101-500		Klomp, N.J. & Wooller, R.D. 1991. Emu 91, 32-35
Penguin	Shoalwater Bay	Little Penguin	501-1,000		Storr, G.M. & Johnstone, R.E. 1988. Birds of the Swan Coastal Plain. Rec.West. Aust. Mus. Suppl. No. 28
Penguin	Shoalwater Bay	Little Penguin	no estimate		Serventy, D.L., Serventy, V.N & Warham, J. 1971. "Handbook of Australian Seabirds". A.H. and A.W. Reed, Adelaide
Penguin	Shoalwater Bay	Little Penguin	no estimate		Chape, S. 1984. Penquin Island Draft Management Plan. National Parks Authority / Dept Cons. & Environ., Perth
Penguin	Shoalwater Bay	Little Penguin	no estimate		Abbott, I. 1977. West. Aust. Nat. 13, 196-198
Penguin	Shoalwater Bay	Little Penguin		500	Dunlop, J.N., Klomp, N.I. & Wooller, R.D. 1988. Corella 12, 93-98
Penguin	Shoalwater Bay	Little Penguin	no estimate		Wienecke, B.C. 1995. Emu 95, 119-122
Penguin	Shoalwater Bay	Little Penguin	no estimate		Klomp, N.I. et al. 1991. Emu 91, 190-193
Penguin	Shoalwater Bay	Little Penguin	no estimate		Klomp, N.I. & Wooller, R.D. 1988. Rec. West. Aust. Mus. 14, 211-215
Penguin	Shoalwater Bay	Little Shearwater	11-100		Dunlop, J.N., Klomp, N.I. & Wooller, R.D. 1988. Corella 12, 93-98
Penguin	Shoalwater Bay	Little Shearwater	no estimate		Chape, S. 1984. Penquin Island Draft Management Plan. National Parks Authority / Dept Cons. & Environ., Perth
Penguin	Shoalwater Bay	Little Shearwater	no estimate		Storr, G.M. & Johnstone, R.E. 1988. Birds of the Swan Coastal Plain. Rec.West. Aust. Mus. Suppl. No. 28
Penguin	Shoalwater Bay	Osprey	no estimate		Storr, G.M. & Johnstone, R.E. 1988. Birds of the Swan Coastal Plain. Rec.West. Aust. Mus. Suppl. No. 28
Penguin	Shoalwater Bay	Pacific Gull	no estimate		Serventy, D.L., Serventy, V.N & Warham, J. 1971. "Handbook of Australian Seabirds". A.H. and A.W. Reed, Adelaide
Penguin	Shoalwater Bay	Pied Cormorant	no estimate		Storr, G.M. & Johnstone, R.E. 1988. Birds of the Swan Coastal Plain. Rec.West. Aust. Mus. Suppl. No. 28
Penguin	Shoalwater Bay	Pied Oystercatcher	no estimate		Storr, G.M. & Johnstone, R.E. 1988. Birds of the Swan Coastal Plain. Rec.West. Aust. Mus. Suppl. No. 28
Penguin	Shoalwater Bay	Silver Gull	1,000-10,000		Dunlop, J.N., Klomp, N.I. & Wooller, R.D. 1988. Corella 12, 93-98
Penguin	Shoalwater Bay	Silver Gull	no estimate		Storr, G.M. & Johnstone, R.E. 1988. Birds of the Swan Coastal Plain. Rec.West. Aust. Mus. Suppl. No. 28
Penguin	Shoalwater Bay	Silver Gull	no estimate		Meathrel, C. 1987. Landscope 3(2), 3-6
Penguin	Shoalwater Bay	Silver Gull	no estimate		Abbott, I. 1977. West. Aust. Nat. 13, 196-198
Penguin (islet to North East)	Shoalwater Bay	Silver Gull	no estimate		Storr, G.M. & Johnstone, R.E. 1988. Birds of the Swan Coastal Plain. Rec.West. Aust. Mus. Suppl. No. 28
Penguin (islet to North East)	Shoalwater Bay	Silver Gull	no estimate		Abbott, I. 1977. West. Aust. Nat. 13, 196-198
Primrose	Montebello Islands	Caspian Tern		1	Fuller, P.J., Burbidge, A.A., Stanley, F.J. & Sermon, M. July 1997
Primrose	Montebello Islands	Osprey		ca 3	Fuller, P.J., Burbidge, A.A., Stanley, F.J., Kendrick, P. & Grenfell, S. August 1995
Primrose	Montebello Islands	Osprey	1		Burbidge,A.A. and Stanley,F. June 2001.
Primrose	Montebello Islands	Osprey	1		Burbidge,A.A. and Stanley,F. June 2001.
Primrose	Montebello Islands	Osprey		2	Fuller, P.J., Burbidge, A.A. & Blyth, J.D. May-June 1994
Primrose	Montebello Islands	Osprey		1	Fuller, P.J., Burbidge, A.A. & Lanford, D.G. June 1997
Primrose	Montebello Islands	Osprey		3	Kimber, P. 1985. CALM file 030072F4130
Primrose	Montebello Islands	Osprey		3	Richardson, J., Watson, G., Burbidge, A.A., & Kregor, G. August 2000.
Primrose (islet to North East)	Montebello Islands	Caspian Tern		1	Fuller, P.J., Burbidge, A.A. & Blyth, J.D. May-June 1994
Primrose (islet to North)	Montebello Islands	Osprey		1	Montebello Renewal seabird data
Ptilotus	Montebello Islands	Osprey		1	Fuller, P.J., Burbidge, A.A. & Blyth, J.D. May-June 1994
Ptilotus	Montebello Islands	Osprey		2	Kregor, G. and Watson G. September 2002.
Pup	Passage	Crested Tern	no estimate		Pendoley.K.L & Fitzpatrick.J. July 2000
Pup	Passage	Wedge-tailed Shearwater		499	Western Mining Corp. Ltd. Environmental Review, December 1990
Pup	Passage	Wedge-tailed Shearwater	501-1,000		Stanley, F. & Shields, A. October 1995
Pup	Passage	White-bellied Sea-Eagle		1	Stanley, F. & Shields, A. October 1995

	ISLAND	GROUP	BIRD_NAME	ESTIMATE	NUMBER	REFTXT
Pup		Passage	White-bellied Sea-Eagle		1	Pendoley.K.L & Fitzpatrick.J. July 2000
Quagering (	(= Flat)		Flesh-footed Shearwater	1,000-10,000		Lane, S.G. 1984. Corella 8, 64-66
Quagering (	(= Flat)		Flesh-footed Shearwater	no estimate		Lane, S.G. 1984. Corella 8, 64-66, 69-70, 121-122
Quagering (	(= Flat)		Little Penguin	2-10		Lane, S.G. 1984. Corella 8, 64-66, 69-70, 121-122
Quagering (	(= Flat)		Little Penguin	2-10		Lane, S.G. 1984. Corella 8, 64-66
Quagering (	(= Flat)		Pacific Gull		1	Lane, S.G. 1984. Corella 8, 64-66, 69-70, 121-122
Quagering (	(= Flat)		Pacific Gull		1	Lane, S.G. 1984. Corella 8, 64-66
Quagering (	(= Flat)		Silver Gull	11-100		Lane, S.G. 1984. Corella 8, 64-66
Quagering (	(= Flat)		Silver Gull		4	Lane, S.G. 1984. Corella 8, 64-66, 69-70, 121-122
Quagering (	(= Flat)		Sooty Oystercatcher		3	Lane, S.G. 1984. Corella 8, 64-66, 69-70, 121-122
Rabbit	, ,	Archipelago of the Recherche	Flesh-footed Shearwater	no estimate		Serventy, D.L., Serventy, V.N & Warham, J. 1971. "Handbook of Australian Seabirds". A.H. and A.W. Reed, Adelaide
Ram		Archipelago of the Recherche	Caspian Tern		1	Lane, S.G. 1982. Corella 6, 55-56
Ram			Flesh-footed Shearwater	101-500		Lane, S.G. 1982. Corella 6, 55-56
Ram		Archipelago of the Recherche	Flesh-footed Shearwater	no estimate		Lane, S.G. 1982. Corella 6, 37-39
Ram			Little Penguin	2-10		Lane, S.G. 1982. Corella 6, 55-56
Ram		Archipelago of the Recherche	0	no estimate		Lane, S.G. 1982. Corella 6, 37-39
Ram		Archipelago of the Recherche			1	Lane, S.G. 1982. Corella 6, 55-56
Ram		Archipelago of the Recherche			1	Lane, S.G. 1982. Corella 6, 37-39
Red		Archipelago of the Recherche			1	Haberley, B. June 1990
Red		Archipelago of the Recherche				Haberley, B. February and June 1992
Red		Archipelago of the Recherche			130	Haberley, B. February and June 1992
Remark			Caspian Tern		1	Haberley, B. February and June 1992
Remark		Archipelago of the Recherche		101-500	· ·	Lane, S. 1982. Corella 6, 65-66
Remark		Archipelago of the Recherche		no estimate	-	Serventy, D.L., Serventy, V.N & Warham, J. 1971. "Handbook of Australian Seabirds". A.H. and A.W. Reed, Adelaide
Remark		Archipelago of the Recherche		no estimate		Lane, S.G. 1982. Corella 6, 65-66
Remark			Little Penguin	2-10		Lane, S.G. 1982. Corella 6, 65-66
Remark (isl	et adiacent)		Black-faced Cormorant	2-10	10	Lane, S.G. 1982. Corella 6, 65-66
Remark (isl			Black-faced Cormorant		10	Lane, S.G. 1982. Corella 6, 37-39
Remark (isl					1	Lane, S.G. 1982. Corella 6, 65-66
Remark (isl			Pacific Gull		1	Lane, S.G. 1982. Corella 6, 37-39
Renewal		Montebello Islands	Caspian Tern		1	Fuller, P.J., Burbidge, A.A., Stanley, F.J., Kendrick, P. & Grenfell, S. August 1995
Renewal		Montebello Islands	Caspian Tern		1	Montebello Renewal seabird data
Renewal					1	Richardson,J., Watson,G., Burbidge,A.A., & Kregor,G. August 2000.
Renewal		Montebello Islands Montebello Islands	Osprey		1	Kregor, G. and Watson G. September 2002.
			Osprey		1	Motebello Renewal seabird data
Renewal		Montebello Islands	Osprey		1	
Renewal		Montebello Islands	Osprey		1	Fuller, P.J., Burbidge, A.A., Stanley, F.J. & Sermon, M. July 1997
Renewal Renewal		Montebello Islands	Osprey Diad Quatagentation		1	Fuller, P.J., Burbidge, A.A., Stanley, F.J., Kendrick, P. & Grenfell, S. August 1995
		Montebello Islands	Pied Oystercatcher		-	Fuller, P.J., Burbidge, A.A., Stanley, F.J., Kendrick, P. & Grenfell, S. August 1995
Renewal		Montebello Islands	Silver Gull	no optimente	1	Fuller, P.J., Burbidge, A.A. & Blyth, J.D. May-June 1994
Rob			Little Penguin	no estimate		Serventy, D.L., Serventy, V.N & Warham, J. 1971. "Handbook of Australian Seabirds". A.H. and A.W. Reed, Adelaide
Rob		Archipelago of the Recherche		no estimate	04	Serventy, D.L., Serventy, V.N & Warham, J. 1971. "Handbook of Australian Seabirds". A.H. and A.W. Reed, Adelaide
Roberts		Exmouth Gulf	Caspian Tern	44.400	21	Start, A.N. and Fuller, P.J. 1989, 1990 and 1993
Roberts		Exmouth Gulf	Caspian Tern	11-100	-	Fuller, P.J. & Start, A.N. November 1989
Roberts		Exmouth Gulf	Eastern Reef Egret		3	Start, A.N. and Fuller, P.J. 1989, 1990 and 1993
Roberts		Exmouth Gulf	Eastern Reef Egret		1	Fuller, P.J. & Start, A.N. November 1989
Roberts	( )	Exmouth Gulf	Fairy Tern		11	Fuller, P.J. & Start, A.N. November 1989
	t of Hopetown)	1 0	Crested Tern	no estimate		Dunlop, J.N. & Wooller, R.D. 1990. Corella 14, 107-112
	t of Hopetown)	Archipelago of the Recherche		no estimate		Serventy, D.L., Serventy, V.N & Warham, J. 1971. "Handbook of Australian Seabirds". A.H. and A.W. Reed, Adelaide
Roly Rocks		Dampier Archipelago	Crested Tern	no estimate		Morris, K.D. 1983-1991, collated field notes
Ronsard Ro	cks (South)	Lancelin - Dongara	Pied Cormorant	no estimate		Fuller,P.J. (unpublished - Lancelin-Dongara islands survey)

Reservary         Durpse Archegiago         Bindle Tom         no estimate         RAD/HRS Pervs, D. 1975.41           Reservary         Durpse Archegiago         Exaster Real Eye         N         1         BACUHRS Perv, D. 1975.41           Reservary         Durpse Archegiago         Caster Tem         no estimate         BACUHRS Perv, D. 1975.47           Reservary         Dampér Archegiago         Obergy         no estimate         BACUHRS Perv, D. 1975.47           Reservary         Dampér Archegiago         Obergy         no estimate         Martin, K.D. 1983.191.01           Reservary         Dampér Archegiago         Obergy         no estimate         Martin, K.D. 1983.191.01           Reservary         Dampér Archegiago         Silver Guit         no estimate         Martin, K.D. 1983.191.01           Reservary         Dampér Archegiago         Silver Guit         no estimate         Silver Guit	ISLAND	GROUP	BIRD_NAME	ESTIMATE	NUMBER	REFTXT
Reservary         Durnjeir Archipeligo         Easien Reof Egy         PAOL/ARS Parry, KD. 1977-81           Reservary         Dampier Archipeligo         Oppy         no estimate         Stor, G.M. 1986, Risk of the Piblan region. Rec. West. Aust. Mus. Suppl. No. 16           Reservary         Dampier Archipeligo         Oppy         no estimate         Stor, G.M. 1986, Risk of the Piblan region. Rec. West. Aust. Mus. Suppl. No. 16           Reservary         Dampier Archipeligo         Silver Gull         no estimate         Morris, KD. 1987-931, collated field notes           Reservary         Dampier Archipeligo         Silver Gull         no estimate         Morris, KD. 1987-931, collated field notes           Reservary         Dampier Archipeligo         Silver Gull         no estimate         Collaver, G. Fassard 1981           Reservary         Dampier Archipeligo         Silver Gull         no estimate         Collaver, G. Fassard 1981           Reservary         Dampier Archipeligo         Silver Gull         no estimate         Collaver, G. Fassard 1981           Reservary         Dampier Archipeligo         Silver Gull         no estimate         Collaver, G. Fassard 1981           Reservary         Dampier Archipeligo         Reservary         Collaver, G. Fassard 1981         No estimate         Collaver, G. Fassard 1981           Roud (Restarefor)         R	Rosemary	Dampier Archipelago	Bridled Tern	no estimate		RAOU-NRS Perry, K.D. 1977-81
Reservary         Dampier Archipelago         Easem Roof Egret         In         RAOU-NRS Perry, KD. 1977-81           Reservary         Dampier Archipelago         Oppry         no estimate         Sour, G.M. 1980, Hons of the Park, KD. 1977-81           Reservary         Dampier Archipelago         Oppry         no estimate         Sour, G.M. 1981, Hons of the Park, KD. 1987-1981           Reservary         Dampier Archipelago         Silver Gull         no estimate         Morris, KD. 1983-1981, Colland: Field Nature, KD. 1981, Field Nature, K	Rosemary	Dampier Archipelago	Caspian Tern	no estimate		Morris, K.D. 1983-1991, collated field notes
Reservary         Dampier Archpleugo         Oseryin         no estimate         Stor, G.M. 1994, Bris, or the Pibaar argon. Rec. West. Aust. Mus. Suppl. No. 16           Reservary         Dampier Archpleugo         Osprey         no estimate         Morie, K.D. February 180           Reservary         Dampier Archpleugo         Osprey         no estimate         Morie, K.D. February 180           Reservary         Dampier Archpleugo         Silver Gul         no estimate         Morie, K.D. February 180           Reservary         Dampier Archpleugo         Silver Gul         no estimate         Morie, K.D. February 180           Roard (new Serurier)         Pibara         Wedge-tailed Shearwater         cs 50         Silver, G. February 1805           Roard (new Serurier)         Pibara         Wedge-tailed Shearwater         cs 50         Silvers, F. August 1965           Roard (new Serurier)         Pibara         Wedge-tailed Shearwater         cs 50         Silvers, F. J. and Sheids, A. J. an		Dampier Archipelago	Eastern Reef Egret		1	RAOU-NRS Perry, K.D. 1977-81
Reservary         Durpier Achipelago         Opyropy         no estimate         RADURARS prov. D 176-77         Marris. K.D. 1983-1991.           Reservary         Dampier Achipelago         Silver Gul         no estimate         Morris. K.D. 1983-1991.         Ostato field notes           Reservary         Dampier Achipelago         Silver Gul         no estimate         Morris. K.D. 1983-1991.         Ostato field notes           Reservary         Dampier Achipelago         Silver Gul         no estimate         A Morris. K.D. 1983-1991.         Ostato field notes           Round (nors Structer)         Pitora         Wordspecial/Silver Mark         Castoto         Randick, P.R. Sumply, F. August 1995.           Round (nors Structer)         Pitora         Wordspecial/Silver Mark         Castoto         Randick, P.R. Sumply, F. August 1995.           Round (Ressage Group)         Passage         Caston Free         Free         Caston Free	Rosemary	Dampier Archipelago	Osprey		2	RAOU-NRS Perry, K.D. 1977-81
Reservary         Dampier Achiptelago         Okrey AC         Nores AC<	Rosemary	Dampier Archipelago	Osprey	no estimate		Storr, G.M. 1984. Birds of the Pilbara region. Rec. West. Aust. Mus. Suppl. No. 16
Reservary         Damper Achipelago         Silver Guit         no estimate         Morris, K. D. 1983-191, collated field notes           Reservary         Dampier Achipelago         Silver Guit         no estimate         Morris, K. D. 1983-191, collated field notes           Reservary         Dampier Achipelago         Silver Guit         no estimate         Silver Guit         Silver Guit           Roard (nars Servirie)         Pilara         Carstaid Silver Guit         Silver Guit         Servirie)         Pilara           Rourd (nars Servirie)         Pilara         Werdge-tailed Shearwater         Carstaid         Servirie), V. J. Servirie, V. Servirie, V. Servirie, V. J. Servirie, V. Servirie, V. J. Servirie, V	Rosemary	Dampier Archipelago	Osprey		1	RAOU-NRS Perry, D. 1976-77
Rosemary Borney Achipelago         Niver Guit         no estimate         Morris, NO. 1982-1981, collated heid notes           Round (nerd Seruriet)         Pilara         Crested Term         no estimate         Reading, F. & August 1985           Round (nerd Seruriet)         Pilara         Wedge-tailed Sharwater         reading, F. & August 1986           Round (nerd Seruriet)         Pilara         Wedge-tailed Sharwater         reading, F. & August 1985           Round (nerd Seruriet)         Pilara         Wedge-tailed Sharwater         reading, F. & August 1985           Round (nerd Seruriet)         Pilara         Wedge-tailed Sharwater         reading, F. & August 1986           Round (Passage Group)         Passage         Castern Reef Egret         reading, K. & Filarameta, K. J. & Mittant Review, December 1980           Round (Passage Group)         Passage         Wedge-tailed Sharwater         ro. 2         Store, G. M. 1984. Efficiar region. Rec. West. Aust. Mus. Suppl. No. 16           Round (Recherche)         Arribpelago of the Recherche Caspe Tarm         ro. estimate         Lane, S. 1981.           Round (Recherche)         Arribpelago of the Recherche Caspe Tarm         ro. estimate         Lane, S. 1981.           Round (Recherche)         Arribpelago of the Recherche Caspe Tarm         ro. estimate         Lane, S. 1981.           Round (Recherche)         Arribpelag	Rosemary	Dampier Archipelago	Osprey	no estimate		Morris, K.D. 1983-1991, collated field notes
Rosemary         Dempier Archipelago         Silver Guil         5         Oliver, G. February 1991           Round (near Service)         Pibara         Wedge-sailed Sharavater         ca 50         Kandrik, P. A Stanley, F. August 1955           Round (near Service)         Pibara         Wedge-sailed Sharavater         ca 50         Kandrik, P. A Stanley, F. August 1955           Round (near Service)         Pibara         Wedge-sailed Sharavater         ca 50         Kandrik, P. A Stanley, F. August 1955           Round (near Service)         Pibara         Wedge-sailed Sharavater         ca 50         Kandrik, P. A Stanley, F. August 1955           Round (Passage Group)         Passage         Wedge-sailed Sharavater         ca 50         Kandrik, P. A Stanley, F. Jugust 1.           Round (Passage Group)         Passage         Wedge-sailed Sharavater         ca 50         Stanley, F. Jugust 1.         Stanley, F. Jugust 1.           Round (Rescherche)         Archipelago of the Recherche         Caspina Term         no esimate         Lans, S.G. 1981.           Round (Rescherche)         Archipelago of the Recherche         Caspina Term         no esimate         Stanley, F. Jugust 1.           Round (Rescherche)         Archipelago of the Recherche         Caspina Term         no esimate         Stanley, F. Jugust 1.           Round (Rescherche)         A	Rosemary	Dampier Archipelago	Silver Gull	no estimate		Morris, K.D. February 1983
Round (new Service)         Pibria         Created Tem         no estimate         Kendrick, P. & Stanley, F. August 1995           Round (new Service)         Pibraa         Wedge-ailed Sheavater         224         Western Mining Corp. Lif. Environmental Review, December 1990           Round (new Service)         Pibraa         Wedge-ailed Sheavater         224         Western Mining Corp. Lif. Environmental Review, Dacember 1990           Round (new Service)         Passage Group)         Passage Group)         Passage Group)         Passage Group)         Passage Group)           Round (Passage Group)         Passage Wedge-ailed Sheavater         (0.00-10.000         Western Mining Corp. Lif. Environmental Review, Dacember 1990           Round (Passage Group)         Passage         Wedge-ailed Sheavater         (0.00-10.000         Western Mining Corp. Lif. Environmental Review, Dacember 1990           Round (Resterche)         Archipelago of the Recherche (Stanley F.L. and Stalley, F.L. and Stalley, F.L. and Stalley)         Stalley, F.L. and Stalley         Stalley, F.L. and Stalley           Round (Resterche)         Archipelago of the Recherche (Stalley Sheavater         o estimate         Lans, S.G. 1981.           Round (Rescherche)         Archipelago of the Recherche (Stalley Sheavater         o estimate         Serventy, U.L. Serventy, U.N. & Warham, J. 1971. "Handbook of Australian Seabirds", A.H. and A.W. Reed, Adelaide           Round (Rescherche) <td>Rosemary</td> <td>Dampier Archipelago</td> <td>Silver Gull</td> <td>no estimate</td> <td></td> <td>Morris, K.D. 1983-1991, collated field notes</td>	Rosemary	Dampier Archipelago	Silver Gull	no estimate		Morris, K.D. 1983-1991, collated field notes
Round (near Serurier)         Pilbara         Wedge-tailed Shearwater         0 a 50         Kendrick, P. & Standing, F. August 1995           Round (near Serurier)         Pilbara         Wedge-tailed Shearwater         ne simuate         224         Western Mining Corp. Ltt. Environmental Review December 1900           Round (near Serurier)         Pilbara         Wedge-tailed Shearwater         ne simuate         224         Western Mining Corp. Ltt. Environmental Review, December 1900           Round (Passage Group)         Passage         Eastern Reef Egret         oz 30         Standis, A. Cotaber 1997           Round (Passage Group)         Passage         Wedge-tailed Shearwater         oz 30         Storn S.M. 1984. Birds of the Neison results. August Augus	Rosemary	Dampier Archipelago	Silver Gull		5	Oliver, G. February 1991
Round (near Servine)         Pilbara         Wedge-tailed Shearwater         peak         224         Weatern Mining Corp. Lut. Environmental Review, December 1990           Round (near Servine)         Pilbara         Caspian Tern         no estimate         Serveny, D.L. Serveny, V.N. & Warbarn, J. 1971. "Handbook of Australian Seabirds". A.H. and A.W. Reed, Adelaide           Round (Passage Group)         Passage         Eastern Reef Egret         ca 2         Starley, F.J. and Sheids, A.C. October 1997           Round (Passage Group)         Passage         Wedge-tailed Shearwater         co 30         Starley, F.J. and Sheids, A.C. October 1997           Round (Passage Group)         Passage         Wedge-tailed Shearwater         no estimate         Lans, S.G. 1981.           Round (Recherche)         Archipelago of the Retherche Reiner         no estimate         Lans, S.G. 1981.           Round (Recherche)         Archipelago of the Retherche Reiner         no estimate         Lans, S.G. 1981.           Round (Recherche)         Archipelago of the Retherche Reiner         Into Senarate         Lans, S.G. 1981.           Round (Recherche)         Archipelago of the Retherche Reiner         Reside Call         Nearway, D.L., Serveny, V.N.& Warham, J. 1971. "Handbook of Australian Seabirds". A.H. and A.W. Reed, Adelaide           Round (Recherche)         Archipelago of the Retherche Reiner         Nearway, D.L., Serveny, V.N.& Warham, J. 1971.	Round (near Serrurier)	Pilbara	Crested Tern	no estimate		Kendrick, P. & Stanley, F. August 1995
Rourd (near Serrurier)         Pilbara         Wedge-tailed Shearwater         restinate         Serverty, U.E. Serverty, V.B. Wartarn, J. 1971. "Handbook of Australian Seabirds": A.H. and A.W. Reed, Adelaide           Rourd (Passage Group)         Passage         Eastern Reef Egret         ca2         Stanley, F.J. and Sheids, A. October 1997           Rourd (Passage Group)         Passage         Wedge-tailed Shearwater         ca2         Stanley, F.J. and Sheids, A. October 1997           Rourd (Passage Group)         Passage         Wedge-tailed Shearwater         ca50         Stanley, F.J. and Sheids, A. October 1997           Rourd (Recherche)         Archpielago of the Recherche         Cape Baren Gocce         no estimate         Lane, S.G. 1981.           Rourd (Recherche)         Archpielago of the Recherche         Cape Baren Gocce         no estimate         Lane, S.G. 1981.           Rourd (Recherche)         Archpielago of the Recherche         Past-Holds         Lane, S.G. 1981.         Lane, S.G. 1981.           Rourd (Recherche)         Archpielago of the Recherche         Nore Minitate         Lane, S.G. 1981.         Lane, S.G. 1981.           Rourd (Recherche)         Archpielago of the Recherche         Birchoed Shearwater         no estimate         Lane, S.G. 1981.           Rourd (Recherche)         Archpielago of the Recherche         Sier G.M. 1992.         Serverty, V.B. Waratan, J. 1971	Round (near Serrurier)	Pilbara	Wedge-tailed Shearwater		ca 50	Kendrick, P. & Stanley, F. August 1995
Round (Passage Group)         Passage         Eastern Reaf Egret         readoly. NL & Fitzparink-J. July 2000           Round (Passage Group)         Passage         Medge-tailed Shearwater         readoly. J. Jand Sheids, A. October 1997           Round (Passage Group)         Passage         Wedge-tailed Shearwater         readoly. J. Jand Sheids, A. October 1997           Round (Passage Group)         Passage         Wedge-tailed Shearwater         readoly. J. Jand Sheids, A. October 1997           Round (Recherche)         Archipelago of the Recherche         Casp Baren Gosce         no estimate         Lane, S. G. 1981.           Round (Recherche)         Archipelago of the Recherche         Casp Baren Gosce         no estimate         Lane, S. G. 1981.           Round (Recherche)         Archipelago of the Recherche         Fesh-Voted Shearwater         no estimate         Sareware, J. January 1990.           Round (Recherche)         Archipelago of the Recherche         Into Estimate         Sareware, J. L., Serventy, V.N.& Warham, J. 1971. 'Handbook of Australian Seabirds'', A.H. and A.W. Reed, Adelaide           Round (Recherche)         Archipelago of the Recherche         Sareware, J.L., Serventy, V.N.& Warham, J. 1971. 'Handbook of Australian Seabirds'', A.H. and A.W. Reed, Adelaide           Round (Recherche)         Archipelago of the Recherche         Sareware, J.L., Serventy, V.N.& Warham, J. 1971. 'Handbook of Australian Seabirds'', A.H. and A.W. Reed, Adelaide	Round (near Serrurier)	Pilbara	Wedge-tailed Shearwater		224	Western Mining Corp. Ltd. Environmental Review, December 1990
Round (Peasage Group)PassageEastern Red Egretendch<chchch<ch<ch<ch<ch<ch<ch<ch<ch<ch<ch<ch<ch<ch<ch<ch<ch<ch<ch<ch<ch<ch<ch<ch<ch<ch<ch<ch<ch<ch<ch<ch<ch<ch<ch<ch<ch<ch<ch<ch<ch<ch<ch<ch<ch<ch<ch<ch<ch<ch<ch<<ch<< <th< td=""><td>Round (near Serrurier)</td><td>Pilbara</td><td>Wedge-tailed Shearwater</td><td>no estimate</td><td></td><td>Serventy, D.L., Serventy, V.N &amp; Warham, J. 1971. "Handbook of Australian Seabirds". A.H. and A.W. Reed, Adelaide</td></th<>	Round (near Serrurier)	Pilbara	Wedge-tailed Shearwater	no estimate		Serventy, D.L., Serventy, V.N & Warham, J. 1971. "Handbook of Australian Seabirds". A.H. and A.W. Reed, Adelaide
Round (Passage Group)         Passage         Wedge-laide Shearwater         Cas Do         State           Round (Passage Group)         Passage         Wedge-laide Shearwater         Cas Do         State/s, A. October 1997           Round (Passage Group)         Passage         Wedge-laide Shearwater         Cas Do         State/s, A. October 1997           Round (Recherche)         Archipelago of the Recherche         Caspian Tarn         no estimate         Lane, S. G. 1981.           Round (Recherche)         Archipelago of the Recherche         Fisch-footd Shearwater         no estimate         Serverty, D.L. Serventy, V.N & Warham, J. 1971. "Handbook of Australian Seabirds". A.H. and A.W. Reed, Adelaide           Round (Recherche)         Archipelago of the Recherche         Fisch-footd Shearwater         no estimate         Serventy, U.L. Serventy, V.N & Warham, J. 1971. "Handbook of Australian Seabirds". A.H. and A.W. Reed, Adelaide           Round (Recherche)         Archipelago of the Recherche         Fisch-footd Shearwater         no estimate         Lane, S.G. 1981.           Round (Recherche)         Archipelago of the Recherche         Fisch-Gold Shearwater         no estimate         Lane, S.G. 1981.           Round (Recherche)         Archipelago of the Recherche         Fisch-Gold Shearwater         no estimate         Lane, S.G. 1981.           Round (Recherche)         Archipelago of the Recherche         <	Round (Passage Group)	Passage	Caspian Tern		1	Pendoley.K.L & Fitzpatrick.J. July 2000
Round (Passage Group)         Passage         Wedge-tailed Sneawater         Case         Stanley, F.J. and Shiekis, A. October 1997           Round (Reberche)         Archpelago of the Recherche         Cape Earern Goose         no estimate         Stanley, F.J. and Shiekis, A. October 1997           Round (Recherche)         Archpelago of the Recherche         Cape Earern Goose         no estimate         Lane, S.G. 1981.           Round (Recherche)         Archpelago of the Recherche         Created Term         1,000-10.000         Collins, P.J. January 1990.           Round (Recherche)         Archpelago of the Recherche         Little Sneawater         no estimate         Serverty, U.L., Serventy, V.N & Warham, J. 1971. "Handbook of Australian Seabirds". A.H. and A.W. Reed, Adelaide           Round (Recherche)         Archpelago of the Recherche         Little Sneawater         no estimate         Serventy, D.L., Serventy, V.N & Warham, J. 1971. "Handbook of Australian Seabirds". A.H. and A.W. Reed, Adelaide           Round (Recherche)         Archpelago of the Recherche         Salier Guil         no estimate         Lane, S.G. 1981.           Round (Recherche)         Archpelago of the Recherche         Souty Systemater         no estimate         Serventy, D.L., Serventy, V.N & Warham, J. 1971. "Handbook of Australian Seabirds". A.H. and A.W. Reed, Adelaide           Salid         Pilbara         Wedge-taied Sheanwater         no estimate         Serventy, D	Round (Passage Group)	Passage	Eastern Reef Egret		ca 2	Stanley, F.J. and Shields, A. October 1997
Round (Passage Croup)PassageWedge-tailed Shaenwaterno estimateStorr, G.M. 1984. Birds of the Pilbara region. Rec. West. Aust. Mus. Suppl. No. 16Round (Recherche)Archipelago of the RechercheCaspian Tomno estimateLane, S.G. 1981.Round (Recherche)Archipelago of the RechercheCested Tem1,000.000Coltins, P.J. January 1990.Round (Recherche)Archipelago of the RechercheFiesh-footed Shaenwaterno estimateLane, S.G. 1981.Round (Recherche)Archipelago of the RechercheLittle Penguinno estimateLane, S.G. 1981.Round (Recherche)Archipelago of the RechercheDiffe Samwaterno estimateLane, S.G. 1981.Round (Recherche)Archipelago of the RechercheDiffe Samwaterno estimateLane, S.G. 1981.Round (Recherche)Archipelago of the RechercheSilver Gullno estimateServenty, D.L., Serventy, V.N.& Warham, J. 1971. "Handbook of Australian Seabirds". A.H. and A.W. Reed, AdelaideRound (Recherche)Archipelago of the Recherche Solv Oysteratcherno estimateServenty, D.L., Serventy, V.N.& Warham, J. 1971. "Handbook of Australian Seabirds". A.H. and A.W. Reed, AdelaideSablePilbaraWedge-tailed Shaenwaterno estimateServenty, D.L., Serventy, V.N.& Warham, J. 1971. "Handbook of Australian Seabirds". A.H. and A.W. Reed, AdelaideSadifeNornalup IntelLitte Shaenwaterno estimateServenty, D.L., Serventy, V.N.& Warham, J. 1971. "Handbook of Australian Seabirds". A.H. and A.W. Reed, AdelaideSanit AlouamCape LeeuwinPiesh-footed Sheanwaterno estimate <t< td=""><td>Round (Passage Group)</td><td>Passage</td><td>Wedge-tailed Shearwater</td><td>1,000-10,000</td><td></td><td>Western Mining Corp. Ltd. Environmental Review, December 1990</td></t<>	Round (Passage Group)	Passage	Wedge-tailed Shearwater	1,000-10,000		Western Mining Corp. Ltd. Environmental Review, December 1990
Round (Passage Croup)PassageWedge-tailed Shaenwaterno estimateStorr, G.M. 1984. Birds of the Pilbara region. Rec. West. Aust. Mus. Suppl. No. 16Round (Recherche)Archipelago of the RechercheCaspian Tomno estimateLane, S.G. 1981.Round (Recherche)Archipelago of the RechercheCested Tem1,000.000Coltins, P.J. January 1990.Round (Recherche)Archipelago of the RechercheFiesh-footed Shaenwaterno estimateLane, S.G. 1981.Round (Recherche)Archipelago of the RechercheLittle Penguinno estimateLane, S.G. 1981.Round (Recherche)Archipelago of the RechercheDiffe Samwaterno estimateLane, S.G. 1981.Round (Recherche)Archipelago of the RechercheDiffe Samwaterno estimateLane, S.G. 1981.Round (Recherche)Archipelago of the RechercheSilver Gullno estimateServenty, D.L., Serventy, V.N.& Warham, J. 1971. "Handbook of Australian Seabirds". A.H. and A.W. Reed, AdelaideRound (Recherche)Archipelago of the Recherche Solv Oysteratcherno estimateServenty, D.L., Serventy, V.N.& Warham, J. 1971. "Handbook of Australian Seabirds". A.H. and A.W. Reed, AdelaideSablePilbaraWedge-tailed Shaenwaterno estimateServenty, D.L., Serventy, V.N.& Warham, J. 1971. "Handbook of Australian Seabirds". A.H. and A.W. Reed, AdelaideSadifeNornalup IntelLitte Shaenwaterno estimateServenty, D.L., Serventy, V.N.& Warham, J. 1971. "Handbook of Australian Seabirds". A.H. and A.W. Reed, AdelaideSanit AlouamCape LeeuwinPiesh-footed Sheanwaterno estimate <t< td=""><td>Round (Passage Group)</td><td>Passage</td><td>Wedge-tailed Shearwater</td><td></td><td>ca 50</td><td>Stanley, F.J. and Shields, A. October 1997</td></t<>	Round (Passage Group)	Passage	Wedge-tailed Shearwater		ca 50	Stanley, F.J. and Shields, A. October 1997
Round (Recherche)         Anchipelago of the Recherche Crested Ten         no estimate         Lane, S.G. 1981.           Round (Recherche)         Anchipelago of the Recherche Fresh-footed Shearvater         no estimate         Lane, S.G. 1981.           Round (Recherche)         Anchipelago of the Recherche Ititle Penguin         no estimate         Serventy, D.L., Serventy, V.N.& Warham, J. 1971. "Handbook of Australian Seabirds", A.H. and A.W. Reed, Adelaide           Round (Recherche)         Anchipelago of the Recherche         Little Penguin         no estimate         Serventy, D.L., Serventy, V.N.& Warham, J. 1971. "Handbook of Australian Seabirds", A.H. and A.W. Reed, Adelaide           Round (Recherche)         Anchipelago of the Recherche         Sold         Serventy, D.L., Serventy, V.N.& Warham, J. 1971. "Handbook of Australian Seabirds", A.H. and A.W. Reed, Adelaide           Round (Recherche)         Anchipelago of the Recherche         Sold         Sold         Serventy, D.L., Serventy, V.N.& Warham, J. 1971. "Handbook of Australian Seabirds", A.H. and A.W. Reed, Adelaide           Satie         Pilbara         Wedge-tailed Shearvater         no estimate         Serventy, D.L., Serventy, V.N.& Warham, J. 1971. "Handbook of Australian Seabirds", A.H. and A.W. Reed, Adelaide           Satie         Noraulup Inlet         Ititle Shearvater         no estimate         Serventy, D.L., Serventy, V.N.& Warham, J. 1971. "Handbook of Australian Seabirds", A.H. and A.W. Reed, Adelaide           Satie Alouarn         Cape			Wedge-tailed Shearwater	no estimate		
Round (Recherche)Archipelago of the RechercheCrastel Tenno estimateLane, S.G. 1981.Round (Recherche)Archipelago of the RechercheFesh-footed Shearwaterno estimateCalins, P.J. January 1990.Round (Recherche)Archipelago of the RechercheHitle Penguinno estimateCalins, P.J. January 1990.Round (Recherche)Archipelago of the RechercheLittle Penguinno estimateCalins, P.J. January 1990.Round (Recherche)Archipelago of the RechercheLittle Shearwaterno estimateServenty, D.L., Serventy, V. N & Warham, J. 1971. "Handbook of Australian Seabirds". A.H. and A.W. Reed, AdelaideRound (Recherche)Archipelago of the RechercheSolo Of the RechercheSolo Of the RechercheSolo Of the RechercheRound (Recherche)Archipelago of the RechercheSolo Of Searwaterno estimateServenty, D.L., Serventy, V. N & Warham, J. 1971. "Handbook of Australian Seabirds". A.H. and A.W. Reed, AdelaideSablePilbaraWedge-tailed Shearwaterno estimateServenty, D.L., Serventy, V. N & Warham, J. 1971. "Handbook of Australian Seabirds". A.H. and A.W. Reed, AdelaideSaddeNoralup InietHitle Shearwaterno estimateServenty, D.L., Serventy, V. N & Warham, J. 1971. "Handbook of Australian Seabirds". A.H. and A.W. Reed, AdelaideSaddeNoralup InietHitle Shearwaterno estimateServenty, D.L., Serventy, V. N & Warham, J. 1971. "Handbook of Australian Seabirds". A.H. and A.W. Reed, AdelaideSaint AlouarnCape LeeuwinHeid-footed Shearwaterno estimateServenty, D.L., Serventy, V. N & Warham, J. 1971. "Handbook of	Round (Recherche)	Archipelago of the Recherche	Cape Barren Goose	no estimate		Lane,S.G. 1981.
Round (Recherche)Archipelago of the RechercheCreated Term1,000-10,000Collins, P.J. January 1990.Round (Recherche)Archipelago of the RechercheFiesh-Jooted Sheanvaterno estimateLane, S.G. 1981.Round (Recherche)Archipelago of the RechercheLittle Penguinno estimateServenty, D.L., Serventy, V.N & Warham, J. 1971. "Handbook of Australian Seabirds". A.H. and A.W. Reed, AdelaideRound (Recherche)Archipelago of the RecherchePacific Gullno estimateLane, S.G. 1981.Round (Recherche)Archipelago of the RechercheSolv Oysteratcherno estimateLane, S.G. 1981.Round (Recherche)Archipelago of the RechercheSolv Oysteratcherno estimateLane, S.G. 1981.SablePilbaraWedge-tailed Shearwaterno estimateStorr, G.N. 1984. Birds of the Pilbara region, Rec. West. Aust. Mus. Suppl. No. 16SaddeNornalup InletFilesh-Jooted Shearwaterno estimateServenty, D.L., Serventy, V.N & Warham, J. 1971. "Handbook of Australian Seabirds". A.H. and A.W. Reed, AdelaideSaint AlouarnCape LeeuwinBriesh-Jooted Shearwaterno estimateServenty, D.L., Serventy, V.N & Warham, J. 1971. "Handbook of Australian Seabirds". A.H. and A.W. Reed, AdelaideSaint AlouarnCape LeeuwinBriesh-Jooted Shearwaterno estimateServenty, D.L., Serventy, V.N & Warham, J. 1971. "Handbook of Australian Seabirds". A.H. and A.W. Reed, AdelaideSaint AlouarnCape LeeuwinFilesh-Jooted Shearwaterno estimateServenty, D.L., Serventy, V.N & Warham, J. 1971. "Handbook of Australian Seabirds". A.H. and A.W. Reed, Adelaide <td></td> <td></td> <td></td> <td></td> <td></td> <td></td>						
Round (Recherche)         Archipelago of the Recherche         Fiesh-footed Shearwater         no estimate         Lane, S.G. 1981.           Round (Recherche)         Archipelago of the Recherche         Lifte Shearwater         no estimate         Serventy, V.N & Warham, J. 1971. "Handbook of Australian Seabirds". A.H. and A.W. Reed, Adelaide           Round (Recherche)         Archipelago of the Recherche         Silver Gull         no estimate         Serventy, D.L., Serventy, V.N & Warham, J. 1971. "Handbook of Australian Seabirds". A.H. and A.W. Reed, Adelaide           Round (Recherche)         Archipelago of the Recherche         Solve Out Optimizer         no estimate         Lane, S.G. 1981.           Round (Recherche)         Archipelago of the Recherche         Solve Out Optimizer         no estimate         Serventy, D.L., Serventy, V.N & Warham, J. 1971. "Handbook of Australian Seabirds". A.H. and A.W. Reed, Adelaide           Sable         Pilbara         Wedge-tailed Shearwater         no estimate         Serventy, D.L., Serventy, V.N & Warham, J. 1971. "Handbook of Australian Seabirds". A.H. and A.W. Reed, Adelaide           Sadide         Nornalup Inlet         Little Shearwater         no estimate         Serventy, D.L., Serventy, V.N & Warham, J. 1971. "Handbook of Australian Seabirds". A.H. and A.W. Reed, Adelaide           Saint Alouarn         Cape Leeuwin         Briede Term         11:100         Lane, J.A.K. 1978. Corelia 2, 36-37           Saint Alouarn         Cape	Round (Recherche)		Crested Tern	1,000-10,000		Collins, P.J. January 1990.
Round (Recherche)         Archipelago of the Recherche         Little Penguin         no estimate         Serventy, V. N. & Warham, J. 1971. "Handbook of Australian Seabirds". A.H. and A.W. Reed, Adelaide           Round (Recherche)         Archipelago of the Recherche         Pacific Guil         no estimate         Lane, S.G. 1981.           Round (Recherche)         Archipelago of the Recherche         Siver Guil         no estimate         Lane, S.G. 1981.           Round (Recherche)         Archipelago of the Recherche         Siver Guil         no estimate         Lane, S.G. 1981.           Round (Recherche)         Archipelago of the Recherche         Sover Systeratcher         no estimate         Lane, S.G. 1981.           Sable         Pilbara         Wedge-tailed Sheanwater         no estimate         Serventy, V.N. & Warham, J. 1971. "Handbook of Australian Seabirds". A.H. and A.W. Reed, Adelaide           Sadide         Nornalup Inlet         Filesh-footed Sheanwater         no estimate         Serventy, V.N. & Warham, J. 1971. "Handbook of Australian Seabirds". A.H. and A.W. Reed, Adelaide           Saint Alouarn         Cape Leeuwin         Bridel Term         11-100         Lane, J.A.K. 1978. Corella 2, 36-37           Saint Alouarn         Cape Leeuwin         Filesh-footed Sheanwater         no estimate         Serventy, D.L., Serventy, V.N & Warham, J. 1971. "Handbook of Australian Seabirds". A.H. and A.W. Reed, Adelaide				no estimate		
Round (Recherche)         Archipelago of the Recherche         Paintie         Lane, S.G. 1981.           Round (Recherche)         Archipelago of the Recherche         Bilver Guil         no estimate         Serventy, D.L., Serventy, V.N. & Warham, J. 1971. "Handbook of Australian Seabirds". A.H. and A.W. Reed, Adelaide           Round (Recherche)         Archipelago of the Recherche         Solv Oystercatcher         no estimate         Lane, S.G. 1981.           Round (Recherche)         Archipelago of the Recherche         Solv Oystercatcher         no estimate         Lane, S.G. 1981.           Sable         Pilbara         Wedge-tailed Shearwater         no estimate         Serventy, D.L., Serventy, V.N & Warham, J. 1971. "Handbook of Australian Seabirds". A.H. and A.W. Reed, Adelaide           Saddle         Nornalup Inlet         Little Shearwater         no estimate         Serventy, D.L., Serventy, V.N & Warham, J. 1971. "Handbook of Australian Seabirds". A.H. and A.W. Reed, Adelaide           Saint Alouarn         Cape Leeuwin         Fiesh-footed Shearwater         no estimate         Serventy, D.L., Serventy, V.N & Warham, J. 1971. "Handbook of Australian Seabirds". A.H. and A.W. Reed, Adelaide           Saint Alouarn         Cape Leeuwin         Fiesh-footed Shearwater         no estimate         Serventy, D.L., Serventy, V.N & Warham, J. 1971. "Handbook of Australian Seabirds". A.H. and A.W. Reed, Adelaide           Saint Alouarn         Cape Leeuwin         Little Shearwater <td>Round (Recherche)</td> <td>Archipelago of the Recherche</td> <td>Little Penguin</td> <td>no estimate</td> <td></td> <td>Serventy, D.L., Serventy, V.N &amp; Warham, J. 1971. "Handbook of Australian Seabirds". A.H. and A.W. Reed, Adelaide</td>	Round (Recherche)	Archipelago of the Recherche	Little Penguin	no estimate		Serventy, D.L., Serventy, V.N & Warham, J. 1971. "Handbook of Australian Seabirds". A.H. and A.W. Reed, Adelaide
Round (Recherche)Archipelago of the RecherchePacific Gullno estimateServenty, D.L., Serventy, V.N & Warham, J. 1971. "Handbook of Australian Seabirds". A.H. and A.W. Reed, AdelaideRound (Recherche)Archipelago of the RechercheSolvy Oysteroatcherno estimateLane, S.G. 1981.SablePilbaraWedge-tailed Shearwaterno estimateServenty, D.L., Serventy, V.N & Warham, J. 1971. "Handbook of Australian Seabirds". A.H. and A.W. Reed, AdelaideSablePilbaraWedge-tailed Shearwaterno estimateServenty, D.L., Serventy, V.N & Warham, J. 1971. "Handbook of Australian Seabirds". A.H. and A.W. Reed, AdelaideSaddeNornalup InletFlesh-footed Shearwaterno estimateServenty, D.L., Serventy, V.N & Warham, J. 1971. "Handbook of Australian Seabirds". A.H. and A.W. Reed, AdelaideSaint AlouarnCape LeeuwinBridled Term11-100Lane, J.A.K. 1978. Corella 2, 36-37Saint AlouarnCape LeeuwinFlesh-footed Shearwaterno estimateServenty, D.L., Serventy, V.N & Warham, J. 1971. "Handbook of Australian Seabirds". A.H. and A.W. Reed, AdelaideSaint AlouarnCape LeeuwinFlesh-footed Shearwaterno estimateServenty, D.L., Serventy, V.N & Warham, J. 1971. "Handbook of Australian Seabirds". A.H. and A.W. Reed, AdelaideSaint AlouarnCape LeeuwinFlesh-footed Shearwaterno estimateServenty, D.L., Serventy, V.N & Warham, J. 1971. "Handbook of Australian Seabirds". A.H. and A.W. Reed, AdelaideSaint AlouarnCape LeeuwinLittle Shearwaterno estimateServenty, D.L., Serventy, V.N & Warham, J. 1971. "Handbook of Australian Seabirds". A.H. and A.W. Reed, Adelaide	Round (Recherche)			no estimate		Lane,S.G. 1981.
Round (Recherche)         Archipelago of the Recherche         Souty Oystercatcher         no estimate         Lane, S.G. 1981.           Sable         Pilbara         Wedge-tailed Shearwater         no estimate         Serventy, D.L., Serventy, V.N & Warham, J. 1971. "Handbook of Australian Seabirds". A.H. and A.W. Reed, Adelaide           Sadle         Nornalup Inlet         Flesh-footed Shearwater         no estimate         Serventy, D.L., Serventy, V.N & Warham, J. 1971. "Handbook of Australian Seabirds". A.H. and A.W. Reed, Adelaide           Saddle         Nornalup Inlet         Lifte Shearwater         no estimate         Serventy, D.L., Serventy, V.N & Warham, J. 1971. "Handbook of Australian Seabirds". A.H. and A.W. Reed, Adelaide           Saint Alouarn         Cape Leeuwin         Bridled Tern         11:100         Lane, J.AK. 1978. Corella 2, 36-37           Saint Alouarn         Cape Leeuwin         Flesh-footed Shearwater         no estimate         Serventy, D.L., Serventy, V.N & Warham, J. 1971. "Handbook of Australian Seabirds". A.H. and A.W. Reed, Adelaide           Saint Alouarn         Cape Leeuwin         Flesh-footed Shearwater         no estimate         Serventy, D.L., Serventy, V.N & Warham, J. 1971. "Handbook of Australian Seabirds". A.H. and A.W. Reed, Adelaide           Saint Alouarn         Cape Leeuwin         Little Penguin         11:100         Lane, J.AK. 1978. Corella 2, 36-37           Saint Alouarn         Cape Leeuwin         Little Shearwater </td <td></td> <td></td> <td></td> <td></td> <td></td> <td>Serventy, D.L., Serventy, V.N &amp; Warham, J. 1971. "Handbook of Australian Seabirds". A.H. and A.W. Reed, Adelaide</td>						Serventy, D.L., Serventy, V.N & Warham, J. 1971. "Handbook of Australian Seabirds". A.H. and A.W. Reed, Adelaide
Round (Recherche)         Archipelago of the Recherche         Sooty Oystercatcher         no estimate         Lane, S.G. 1981.           Sable         Pilbara         Wedge-tailed Shearwater         no estimate         Serventy, D.L., Serventy, V.N & Warham, J. 1971. "Handbook of Australian Seabirds". A.H. and A.W. Reed, Adelaide           Sadle         Nornalup Inlet         Flesh-footed Shearwater         no estimate         Serventy, D.L., Serventy, V.N & Warham, J. 1971. "Handbook of Australian Seabirds". A.H. and A.W. Reed, Adelaide           Saind         Nornalup Inlet         Lifte Shearwater         no estimate         Serventy, D.L., Serventy, V.N & Warham, J. 1971. "Handbook of Australian Seabirds". A.H. and A.W. Reed, Adelaide           Saint Alouarn         Cape Leeuwin         Bridled Tern         11:100         Lane, J.AK. 1978. Corella 2, 36-37           Saint Alouarn         Cape Leeuwin         Flesh-footed Shearwater         no estimate         Serventy, D.L., Serventy, V.N & Warham, J. 1971. "Handbook of Australian Seabirds". A.H. and A.W. Reed, Adelaide           Saint Alouarn         Cape Leeuwin         Flesh-footed Shearwater         no estimate         Serventy, D.L., Serventy, V.N & Warham, J. 1971. "Handbook of Australian Seabirds". A.H. and A.W. Reed, Adelaide           Saint Alouarn         Cape Leeuwin         Little Penguin         11:100         Lane, J.AK. 1978. Corella 2, 36-37           Saint Alouarn         Cape Leeuwin         Little Penguin	Round (Recherche)	Archipelago of the Recherche	Silver Gull	no estimate		Lane,S.G. 1981.
SablePilbaraWedge-tailed Shearwater Noralup InletIn estimateServenty, D.L., Serventy, V.N & Warham, J. 1971. "Handbook of Australian Seabirds". A.H. and A.W. Reed, AdelaideSaddeNornalup InletFlesh-footed Shearwater Noralup InletIn estimateServenty, D.L., Serventy, V.N & Warham, J. 1971. "Handbook of Australian Seabirds". A.H. and A.W. Reed, AdelaideSaddleNornalup InletLittle Shearwater In o estimateServenty, D.L., Serventy, V.N & Warham, J. 1971. "Handbook of Australian Seabirds". A.H. and A.W. Reed, AdelaideSaint AlouarnCape LeeuwinFlesh-footed Shearwater 						Lane,S.G. 1981.
SablePilbaraWedge-tailed Shearwater no estimateno estimateStorr, G.M. 1984. Birds of the Pilbara region. Rec. West. Aust. Mus. Suppl. No. 16SaddleNornalup InletFlesh-footed Shearwater no estimateServenty, D.L., Serventy, V.N. & Warham, J. 1971. "Handbook of Australian Seabirds". A.H. and A.W. Reed, AdelaideSaint AlouarnCape LeeuwinBirdled Term11-100Lane, J.A.K. 1978. Corella 2, 36-37Saint AlouarnCape LeeuwinFlesh-footed Shearwater saint AlouarnIntel Serventy, V.N. & Warham, J. 1971. "Handbook of Australian Seabirds". A.H. and A.W. Reed, AdelaideSaint AlouarnCape LeeuwinFlesh-footed Shearwater saint AlouarnIntel Serventy, D.L., Serventy, V.N. & Warham, J. 1971. "Handbook of Australian Seabirds". A.H. and A.W. Reed, AdelaideSaint AlouarnCape LeeuwinLittle Shearwater title ShearwaterIntoLane, J.A.K. 1978. Corella 2, 36-37Saint AlouarnCape LeeuwinLittle Shearwater title ShearwaterIntoLane, J.A.K. 1978. Corella 2, 36-37Saint AlouarnCape LeeuwinLittle Shearwater title ShearwaterIntoLane, J.A.K. 1978. Corella 2, 36-37Saint AlouarnCape LeeuwinNiter SeconderstructureServenty, D.L., Serventy, V.N. & Warham, J. 1971. "Handbook of Australian Seabirds". A.H. and A.W. Reed, AdelaideSaint AlouarnCape LeeuwinNiter SeconderstructureServenty, D.L., Serventy, V.N. & Warham, J. 1971. "Handbook of Australian Seabirds". A.H. and A.W. Reed, AdelaideSaint AlouarnCape LeeuwinNiter SeconderstructureServenty, D.L., Serventy, V.N. & Warham, J. 1971. "Handbook of Australian Seabirds".	Sable			no estimate		
SaddleNornalup InletFlesh-footed Shearwaterno estimateServenty, D.L., Serventy, V.N. & Warham, J. 1971. "Handbook of Australian Seabirds". A.H. and A.W. Reed, AdelaideSaddleNornalup InletLittle Shearwaterno estimateServenty, D.L., Serventy, V.N. & Warham, J. 1971. "Handbook of Australian Seabirds". A.H. and A.W. Reed, AdelaideSaint AlouarnCape LeeuwinBridled Tern11-100Lane, J.A.K. 1978. Corella 2, 36-37Saint AlouarnCape LeeuwinFlesh-footed Shearwaterno estimateServenty, D.L., Serventy, V.N. & Warham, J. 1971. "Handbook of Australian Seabirds". A.H. and A.W. Reed, AdelaideSaint AlouarnCape LeeuwinFlesh-footed Shearwaterno estimateServenty, D.L., Serventy, V.N. & Warham, J. 1971. "Handbook of Australian Seabirds". A.H. and A.W. Reed, AdelaideSaint AlouarnCape LeeuwinLittle Penguin11-100Lane, J.A.K. 1978. Corella 2, 36-37Saint AlouarnCape LeeuwinLittle Shearwaterno estimateServenty, D.L., Serventy, V.N. & Warham, J. 1971. "Handbook of Australian Seabirds". A.H. and A.W. Reed, AdelaideSaint AlouarnCape LeeuwinLittle Shearwaterno estimateServenty, D.L., Serventy, V.N. & Warham, J. 1971. "Handbook of Australian Seabirds". A.H. and A.W. Reed, AdelaideSaint AlouarnCape LeeuwinLittle Shearwaterno estimateServenty, D.L., Serventy, V.N. & Warham, J. 1971. "Handbook of Australian Seabirds". A.H. and A.W. Reed, AdelaideSaint AlouarnCape LeeuwinWhite-faced Storm-Petrelno estimateServenty, D.L., Serventy, V.N. & Warham, J. 1971. "Handbook of Australian Seabirds". A.H. and A.W. Reed, Adelaide </td <td>Sable</td> <td>Pilbara</td> <td></td> <td></td> <td></td> <td></td>	Sable	Pilbara				
Saint AlouarnCape LeeuwinBridled Tern11-100Lane, J.A.K. 1978. Corella 2, 36-37Saint AlouarnCape LeeuwinFlesh-footed Shearwater11-100Lane, J.A.K. 1978. Corella 2, 36-37Saint AlouarnCape LeeuwinFlesh-footed Shearwaterno estimateServenty, U.N. Serventy, V.N & Warham, J. 1971. "Handbook of Australian Seabirds". A.H. and A.W. Reed, AdelaideSaint AlouarnCape LeeuwinLittle Penguin11-100Lane, J.A.K. 1978. Corella 2, 36-37Saint AlouarnCape LeeuwinLittle Shearwater11-100Lane, J.A.K. 1978. Corella 2, 36-37Saint AlouarnCape LeeuwinLittle Shearwater11-100Lane, J.A.K. 1978. Corella 2, 36-37Saint AlouarnCape LeeuwinSliver Gull2-10Lane, J.A.K. 1978. Corella 2, 36-37Saint AlouarnCape LeeuwinWhite-faced Storm-Pettrelno estimateServenty, D.L., Serventy, V.N & Warham, J. 1971. "Handbook of Australian Seabirds". A.H. and A.W. Reed, AdelaideSaint AlouarnCape LeeuwinWhite-faced Storm-Pettrelno estimateServenty, D.L., Serventy, V.N & Warham, J. 1971. "Handbook of Australian Seabirds". A.H. and A.W. Reed, AdelaideSaint AlouarnCape LeeuwinWhite-faced Storm-Pettrelno estimateServenty, D.L., Serventy, V.N & Warham, J. 1971. "Handbook of Australian Seabirds". A.H. and A.W. Reed, AdelaideSaint AlouarnCape LeeuwinWhite-faced Storm-Pettrelno estimateServenty, D.L., Serventy, V.N & Warham, J. 1971. "Handbook of Australian Seabirds". A.H. and A.W. Reed, AdelaideSalisburyArchipelago of the RechercheReatif Coullno estimat	Saddle					
Saint AlouarnCape LeeuwinFlesh-footed Shearwater11-100Lane, J.A.K. 1978. Corella 2, 36-37Saint AlouarnCape LeeuwinFlesh-footed Shearwaterno estimateServenty, D.L., Serventy, V.N & Warham, J. 1971. "Handbook of Australian Seabirds". A.H. and A.W. Reed, AdelaideSaint AlouarnCape LeeuwinLittle Penguin11-100Lane, J.A.K. 1978. Corella 2, 36-37Saint AlouarnCape LeeuwinLittle Shearwater11-100Lane, J.A.K. 1978. Corella 2, 36-37Saint AlouarnCape LeeuwinLittle Shearwaterno estimateServenty, D.L., Serventy, V.N & Warham, J. 1971. "Handbook of Australian Seabirds". A.H. and A.W. Reed, AdelaideSaint AlouarnCape LeeuwinSilver Gull2-10Lane, J.A.K. 1978. Corella 2, 36-37Saint AlouarnCape LeeuwinWhite-faced Storm-Petrelno estimateServenty, D.L., Serventy, V.N & Warham, J. 1971. "Handbook of Australian Seabirds". A.H. and A.W. Reed, AdelaideSaint AlouarnCape LeeuwinWhite-faced Storm-Petrelno estimateServenty, D.L., Serventy, V.N & Warham, J. 1971. "Handbook of Australian Seabirds". A.H. and A.W. Reed, AdelaideSaint AlouarnCape LeeuwinWhite-faced Storm-Petrelno estimateServenty, D.L., Serventy, V.N & Warham, J. 1971. "Handbook of Australian Seabirds". A.H. and A.W. Reed, AdelaideSaint AlouarnCape LeeuwinGreat-winged Petrelno estimateServenty, D.L., Serventy, V.N & Warham, J. 1971. "Handbook of Australian Seabirds". A.H. and A.W. Reed, AdelaideSaint AlouarnCape LeeuwinGreat-winged Petrel1,000-10,000CALM, unpublished. Salisbury Island Report, CALM fil	Saddle	Nornalup Inlet	Little Shearwater	no estimate		Serventy, D.L., Serventy, V.N & Warham, J. 1971. "Handbook of Australian Seabirds". A.H. and A.W. Reed, Adelaide
Saint AlouarnCape LeeuwinFlesh-footed Shearwaterno estimateServenty, D.L., Serventy, V.N & Warham, J. 1971. "Handbook of Australian Seabirds". A.H. and A.W. Reed, AdelaideSaint AlouarnCape LeeuwinLittle Penguin11-100Lane, J.A.K. 1978. Corella 2, 36-37Saint AlouarnCape LeeuwinLittle Shearwaterno estimateServenty, D.L., Serventy, V.N & Warham, J. 1971. "Handbook of Australian Seabirds". A.H. and A.W. Reed, AdelaideSaint AlouarnCape LeeuwinLittle Shearwaterno estimateServenty, D.L., Serventy, V.N & Warham, J. 1971. "Handbook of Australian Seabirds". A.H. and A.W. Reed, AdelaideSaint AlouarnCape LeeuwinSilver Gull2-10Lane, J.A.K. 1978. Corella 2, 36-37Saint AlouarnCape LeeuwinWhite-faced Storm-Petreno estimateServenty, D.L., Serventy, V.N & Warham, J. 1971. "Handbook of Australian Seabirds". A.H. and A.W. Reed, AdelaideSaint AlouarnCape LeeuwinWhite-faced Storm-Petreno estimateServenty, D.L., Serventy, V.N & Warham, J. 1971. "Handbook of Australian Seabirds". A.H. and A.W. Reed, AdelaideSainsburyArchipelago of the RechercheGret-winged Petrel1,000-10,000CALM, unpublished. Salisbury Island Report, CALM file 015057F3102SalisburyArchipelago of the RecherchePacific Gullno estimateServenty, D.L., Serventy, V.N & Warham, J. 1971. "Handbook of Australian Seabirds". A.H. and A.W. Reed, AdelaideSalisburyArchipelago of the RecherchePacific Gullno estimateServenty, D.L., Serventy, V.N & Warham, J. 1971. "Handbook of Australian Seabirds". A.H. and A.W. Reed, AdelaideSalisbury <t< td=""><td>Saint Alouarn</td><td>Cape Leeuwin</td><td>Bridled Tern</td><td>11-100</td><td></td><td>Lane, J.A.K. 1978. Corella 2, 36-37</td></t<>	Saint Alouarn	Cape Leeuwin	Bridled Tern	11-100		Lane, J.A.K. 1978. Corella 2, 36-37
Saint AlouarnCape LeeuwinLittle Penguin11-100Lane, J.A.K. 1978. Corella 2, 36-37Saint AlouarnCape LeeuwinLittle Shearwater11-100Lane, J.A.K. 1978. Corella 2, 36-37Saint AlouarnCape LeeuwinLittle Shearwaterno estimateServenty, D.L., Serventy, V.N & Warham, J. 1971. "Handbook of Australian Seabirds". A.H. and A.W. Reed, AdelaideSaint AlouarnCape LeeuwinSilver Gull2-10Lane, J.A.K. 1978. Corella 2, 36-37Saint AlouarnCape LeeuwinWhite-faced Storm-Petrelno estimateServenty, D.L., Serventy, V.N & Warham, J. 1971. "Handbook of Australian Seabirds". A.H. and A.W. Reed, AdelaideSalisburyArchipelago of the RechercheGreat-winged Petrel1,000-10,000CALM, unpublished. Salisbury Island Report, CALM file 015057F3102SalisburyArchipelago of the RechercheLittle Penguin1CALM, unpublished. Salisbury Island Report, CALM file 015057F3102SalisburyArchipelago of the RecherchePacific Gullno estimateServenty, D.L., Serventy, V.N & Warham, J. 1971. "Handbook of Australian Seabirds". A.H. and A.W. Reed, AdelaideSalutationShark BayCaspian Tern1CALM, unpublished. Salisbury Island Report, CALM file 015057F3102SalutationShark BayCaspian Tern1Morris, K.D. September 1989SalutationShark BayCaspian Tern1Morris, K.D. September 1989SalutationShark BayOsprey1Morris, K.D. 1983-1991, collated field notesSalutationShark BayOspreyno estimateMorris, K.D. 1983-1991, coll	Saint Alouarn	Cape Leeuwin	Flesh-footed Shearwater	11-100		Lane, J.A.K. 1978. Corella 2, 36-37
Saint AlouarnCape LeeuwinLittle Shearwater11-100Lane, J.A.K. 1978. Corella 2, 36-37Saint AlouarnCape LeeuwinLittle Shearwaterno estimateServenty, D.L., Serventy, V.N & Warham, J. 1971. "Handbook of Australian Seabirds". A.H. and A.W. Reed, AdelaideSaint AlouarnCape LeeuwinSilver Gull2-10Lane, J.A.K. 1978. Corella 2, 36-37Saint AlouarnCape LeeuwinWhite-faced Storm-Petrelno estimateServenty, D.L., Serventy, V.N & Warham, J. 1971. "Handbook of Australian Seabirds". A.H. and A.W. Reed, AdelaideSalisburyArchipelago of the RechercheGreat-winged Petrel1,000-10,000CALM, unpublished. Salisbury Island Report, CALM file 015057F3102SalisburyArchipelago of the RechercheLittle Penguin1CALM, unpublished. Salisbury Island Report, CALM file 015057F3102SalutationShark BayCaspian Tern1Burbidge, A.A. & Fuller, P.J. September 1997SalutationShark BayCaspian Tern1Morris, K.D. September 1989SalutationShark BayOsprey1Burbidge, A.A. & Fuller, P.J. September 1997SalutationShark BayOsprey1Burbidge, A.A. & Fuller, P.J. Septem	Saint Alouarn	Cape Leeuwin	Flesh-footed Shearwater	no estimate		Serventy, D.L., Serventy, V.N & Warham, J. 1971. "Handbook of Australian Seabirds". A.H. and A.W. Reed, Adelaide
Saint AlouarnCape LeeuwinLittle Shearwater11-100Lane, J.A.K. 1978. Corella 2, 36-37Saint AlouarnCape LeeuwinLittle Shearwaterno estimateServenty, D.L., Serventy, V.N & Warham, J. 1971. "Handbook of Australian Seabirds". A.H. and A.W. Reed, AdelaideSaint AlouarnCape LeeuwinSilver Gull2-10Lane, J.A.K. 1978. Corella 2, 36-37Saint AlouarnCape LeeuwinWhite-faced Storm-Petrelno estimateServenty, D.L., Serventy, V.N & Warham, J. 1971. "Handbook of Australian Seabirds". A.H. and A.W. Reed, AdelaideSalisburyArchipelago of the RechercheGreat-winged Petrel1,000-10,000CALM, unpublished. Salisbury Island Report, CALM file 015057F3102SalisburyArchipelago of the RechercheLittle Penguin1CALM, unpublished. Salisbury Island Report, CALM file 015057F3102SalutationShark BayCaspian Tern1Burbidge, A.A. & Fuller, P.J. September 1997SalutationShark BayCaspian Tern1Morris, K.D. September 1989SalutationShark BayOsprey1Burbidge, A.A. & Fuller, P.J. September 1997SalutationShark BayOsprey1Burbidge, A.A. & Fuller, P.J. Septem	Saint Alouarn	Cape Leeuwin	Little Penguin	11-100		Lane, J.A.K. 1978. Corella 2, 36-37
Saint AlouarnCape LeeuwinLittle Shearwaterno estimateServenty, D.L., Serventy, V.N & Warham, J. 1971. "Handbook of Australian Seabirds". A.H. and A.W. Reed, AdelaideSaint AlouarnCape LeeuwinWite-faced Storm-Petrelno estimateServenty, D.L., Serventy, V.N & Warham, J. 1971. "Handbook of Australian Seabirds". A.H. and A.W. Reed, AdelaideSaint AlouarnCape LeeuwinWite-faced Storm-Petrelno estimateServenty, D.L., Serventy, V.N & Warham, J. 1971. "Handbook of Australian Seabirds". A.H. and A.W. Reed, AdelaideSalisburyArchipelago of the RechercheGreat-winged Petrel1,000-10,000CALM, unpublished. Salisbury Island Report, CALM file 015057F3102SalisburyArchipelago of the RecherchePacific Gullno estimateServenty, D.L., Serventy, V.N & Warham, J. 1971. "Handbook of Australian Seabirds". A.H. and A.W. Reed, AdelaideSalutationShark BayCaspian Tern1CALM, unpublished. Salisbury Island Report, CALM file 015057F3102SalutationShark BayCaspian Tern1Burbidge, A.A. & Fuller, P.J. September 1997SalutationShark BayCaspian Tern1Morris, K.D. September 1989SalutationShark BayOspreyno estimateMorris, K.D. September 1997SalutationShark BayOspreyno estimateMorris, K.D. 1983-1991, collated field notesSalutationShark BayOspreyno estimateMorris, K.D. 1983-1991, collated field notesSalutationShark BayPacific Gullno estimateMorris, K.D. 1983-1991, collated field notesSalutationShark Bay<	Saint Alouarn			11-100		Lane, J.A.K. 1978. Corella 2, 36-37
Saint AlouarnCape LeeuwinWhite-faced Storm-Petrelno estimateServenty, D.L., Serventy, V.N & Warham, J. 1971. "Handbook of Australian Seabirds". A.H. and A.W. Reed, AdelaideSalisburyArchipelago of the RechercheGreat-winged Petrel1,000-10,000CALM, unpublished. Salisbury Island Report, CALM file 015057F3102SalisburyArchipelago of the RechercheLittle Penguin1CALM, unpublished. Salisbury Island Report, CALM file 015057F3102SalisburyArchipelago of the RechercheLittle Penguin1CALM, unpublished. Salisbury Island Report, CALM file 015057F3102SalisburyArchipelago of the RecherchePacific Gullno estimateServenty, D.L., Serventy, V.N & Warham, J. 1971. "Handbook of Australian Seabirds". A.H. and A.W. Reed, AdelaideSalutationShark BayCaspian Tern1Burbidge, A.A. & Fuller, P.J. September 1997SalutationShark BayCaspian Tern1Morris, K.D. September 1989SalutationShark BayOsprey1Burbidge, A.A. & Fuller, P.J. September 1989SalutationShark BayOsprey1Burbidge, A.A. & Fuller, P.J. September 1989SalutationShark BayOsprey1Burbidge, A.A. & Fuller, P.J. September 1997SalutationShark BayOsprey1Burbidge, A.A. & Fuller, P.J. September 1997SalutationShark BayOspreyno estimateMorris, K.D. 1983-1991, collated field notesSalutationShark BayPacific Gullno estimateMorris, K.D. 1983-1991, collated field notesSalutationShark Bay <td< td=""><td>Saint Alouarn</td><td></td><td>Little Shearwater</td><td>no estimate</td><td></td><td>Serventy, D.L., Serventy, V.N &amp; Warham, J. 1971. "Handbook of Australian Seabirds". A.H. and A.W. Reed, Adelaide</td></td<>	Saint Alouarn		Little Shearwater	no estimate		Serventy, D.L., Serventy, V.N & Warham, J. 1971. "Handbook of Australian Seabirds". A.H. and A.W. Reed, Adelaide
Saint AlouarnCape LeeuwinWhite-faced Storm-Petrelno estimateServenty, D.L., Serventy, V.N & Warham, J. 1971. "Handbook of Australian Seabirds". A.H. and A.W. Reed, AdelaideSalisburyArchipelago of the RechercheGreat-winged Petrel1,000-10,000CALM, unpublished. Salisbury Island Report, CALM file 015057F3102SalisburyArchipelago of the RechercheLittle Penguin1CALM, unpublished. Salisbury Island Report, CALM file 015057F3102SalisburyArchipelago of the RechercheLittle Penguin1CALM, unpublished. Salisbury Island Report, CALM file 015057F3102SalisburyArchipelago of the RecherchePacific Gullno estimateServenty, D.L., Serventy, V.N & Warham, J. 1971. "Handbook of Australian Seabirds". A.H. and A.W. Reed, AdelaideSalutationShark BayCaspian Tern1Burbidge, A.A. & Fuller, P.J. September 1997SalutationShark BayCaspian Tern1Morris, K.D. September 1989SalutationShark BayOsprey1Burbidge, A.A. & Fuller, P.J. September 1989SalutationShark BayOsprey1Burbidge, A.A. & Fuller, P.J. September 1997SalutationShark BayOsprey1Burbidge, A.A. & Fuller, P.J. September 1997SalutationShark BayOsprey1Burbidge, A.A. & Fuller, P.J. September 1997SalutationShark BayOspreyno estimateMorris, K.D. 1983-1991, collated field notesSalutationShark BayOspreyno estimateMorris, K.D. 1983-1991, collated field notesSalutationShark BayPacif	Saint Alouarn	Cape Leeuwin	Silver Gull	2-10		Lane, J.A.K. 1978. Corella 2, 36-37
SalisburyArchipelago of the Recherche SalisburyGreat-winged Petrel1,00-10,000CALM, unpublished. Salisbury Island Report, CALM file 015057F3102SalisburyArchipelago of the Recherche SalisburyLittle Penguin1CALM, unpublished. Salisbury Island Report, CALM file 015057F3102SalisburyArchipelago of the Recherche SalutationPacific Gullno estimateServenty, D.L., Serventy, V.N & Warham, J. 1971. "Handbook of Australian Seabirds". A.H. and A.W. Reed, AdelaideSalutationShark BayCaspian Tern1Burbidge, A.A. & Fuller, P.J. September 1997SalutationShark BayCaspian Tern1Morris, K.D. September 1989SalutationShark BayCosprey1Burbidge, A.A. & Fuller, P.J. September 1997SalutationShark BayOsprey1Burbidge, A.A. & Fuller, P.J. September 1997SalutationShark BayOspreyno estimateMorris, K.D. 1983-1991, collated field notesSalutationShark BayOspreyno estimateMorris, K.D. 1983-1991, collated field notesSalutationShark BayPacific Gullno estimateMorris, K.D. 1983-1991, collated field notes	Saint Alouarn		White-faced Storm-Petrel	no estimate		
SalisburyArchipelago of the RechercheLittle Penguin1CALM, unpublished. Salisbury Island Report, CALM file 015057F3102SalisburyArchipelago of the RecherchePacific Gullno estimateServenty, D.L., Serventy, V.N & Warham, J. 1971. "Handbook of Australian Seabirds". A.H. and A.W. Reed, AdelaideSalutationShark BayCaspian Tern1Burbidge, A.A. & Fuller, P.J. September 1997SalutationShark BayCaspian Tern1Morris, K.D. September 1989SalutationShark BayEastern Reef Egret1Morris, K.D. September 1989SalutationShark BayOsprey1Burbidge, A.A. & Fuller, P.J. September 1997SalutationShark BayOsprey1Burbidge, A.A. & Fuller, P.J. September 1997SalutationShark BayOspreyno estimateMorris, K.D. 1983-1991, collated field notesSalutationShark BayPacific Gullno estimateMorris, K.D. 1983-1991, collated field notesSalutationShark BayPacific Gullno estimateMorris, K.D. 1983-1991, collated field notes						
SalisburyArchipelago of the RecherchePacific Gullno estimateServenty, D.L., Serventy, V.N & Warham, J. 1971. "Handbook of Australian Seabirds". A.H. and A.W. Reed, AdelaideSalutationShark BayCaspian Tern1Burbidge, A.A. & Fuller, P.J. September 1997SalutationShark BayCaspian Tern1Morris, K.D. September 1989SalutationShark BayEastern Reef Egret1Morris, K.D. September 1989SalutationShark BayOsprey1Burbidge, A.A. & Fuller, P. J. September 1997SalutationShark BayOsprey1Burbidge, A.A. & Fuller, P. J. September 1997SalutationShark BayOspreyno estimateMorris, K.D. 1983-1991, collated field notesSalutationShark BayPacific Gullno estimateMorris, K.D. 1983-1991, collated field notes						
SalutationShark BayCaspian Tern1Burbidge, A.A. & Fuller, P.J. September 1997SalutationShark BayCaspian Tern1Morris, K.D. September 1989SalutationShark BayEastern Reef Egret1Morris, K.D. September 1989SalutationShark BayOsprey1Burbidge, A.A. & Fuller, P.J. September 1997SalutationShark BayOsprey1Burbidge, A.A. & Fuller, P.J. September 1997SalutationShark BayOspreyno estimateMorris, K.D. 1983-1991, collated field notesSalutationShark BayPacific Gullno estimateMorris, K.D. 1983-1991, collated field notes		Archipelago of the Recherche	Pacific Gull	no estimate		
SalutationShark BayCaspian Tern1Morris, K.D. September 1989SalutationShark BayEastern Reef Egret1Morris, K.D. September 1989SalutationShark BayOsprey1Burbidge, A.A. & Fuller, P.J. September 1997SalutationShark BayOspreyno estimateMorris, K.D. 1983-1991, collated field notesSalutationShark BayPacific Gullno estimateMorris, K.D. 1983-1991, collated field notes						
Salutation         Shark Bay         Eastern Reef Egret         1         Morris, K.D. September 1989           Salutation         Shark Bay         Osprey         1         Burbidge, A.A. & Fuller, P.J. September 1997           Salutation         Shark Bay         Osprey         no estimate         Morris, K.D. 1983-1991, collated field notes           Salutation         Shark Bay         Pacific Gull         no estimate         Morris, K.D. 1983-1991, collated field notes						
Salutation         Shark Bay         Osprey         1         Burbidge, A.A. & Fuller, P.J. September 1997           Salutation         Shark Bay         Osprey         no estimate         Morris, K.D. 1983-1991, collated field notes           Salutation         Shark Bay         Pacific Gull         no estimate         Morris, K.D. 1983-1991, collated field notes						
Salutation         Shark Bay         Osprey         no estimate         Morris, K.D. 1983-1991, collated field notes           Salutation         Shark Bay         Pacific Gull         no estimate         Morris, K.D. 1983-1991, collated field notes						
Salutation Shark Bay Pacific Gull no estimate Morris, K.D. 1983-1991, collated field notes				no estimate		
Salutation Shark Bay Pacific Gull 9 Davies, S.J.J.F. and Chapman, G.S. Emu 75, 55-61.	Salutation	Shark Bay	Pacific Gull		9	Davies, S.J.J.F. and Chapman, G.S. Emu 75, 55-61.

ISLAND	GROUP	BIRD_NAME	ESTIMATE	NUMBER	REFTXT
Salutation	Shark Bay	Pacific Gull		2	Morris, K.D. September 1989
Salutation	Shark Bay	Pacific Gull		3	Burbidge, A.A. & Fuller, P.J. September 1997
Salutation	Shark Bay	Pied Cormorant		100	Morris, K.D. September 1989
Salutation	Shark Bay	Pied Cormorant	no estimate		Morris, K.D. 1983-1991, collated field notes
Salutation	Shark Bay	Pied Oystercatcher		1	Morris, K.D. September 1989
Salutation	Shark Bay	Pied Oystercatcher		5	Burbidge, A.A. & Fuller, P.J. September 1997
Salutation	Shark Bay	Silver Gull	11-100		Morris, K.D. September 1989
Salutation (islet to South)	Shark Bay	Pied Cormorant	11-100		Morris, K.D. September 1989
Salutation (islet to South)	Shark Bay	Silver Gull	11-100		Burbidge, A.A. & Fuller, P.J. September 1997
Sand Knoll Ledge (North)	Lancelin - Dongara	Bridled Tern	no estimate		Fuller, P.J. (unpublished - Lancelin-Dongara islands survey)
Sand Knoll Ledge (North)	Lancelin - Dongara	Osprey		1	Fuller,P.J. (unpublished - Lancelin-Dongara islands survey)
Sand Knoll Ledge (North)	Lancelin - Dongara	Osprey		1	Ford, J.R. Emu 64, 129-144 & 181-203
Sand Knoll Ledge (North)	Lancelin - Dongara	Pied Cormorant	no estimate		Ford, J.R. Emu 64, 129-144 & 181-203
Sand Knoll Ledge (North)	Lancelin - Dongara	Pied Cormorant	no estimate		Fuller,P.J. (unpublished - Lancelin-Dongara islands survey)
Sand Knoll Ledge (North)	Lancelin - Dongara	Wedge-tailed Shearwater	no estimate		Ford, J.R. Emu 64, 129-144 & 181-203
Sand Knoll Ledge (North)	Lancelin - Dongara	Wedge-tailed Shearwater	no estimate		Fuller,P.J. (unpublished - Lancelin-Dongara islands survey)
Sand Knoll Ledge (South)	Lancelin - Dongara	Bridled Tern	101-500		Ford, J.R. Emu 64, 129-144 & 181-203
Sand Knoll Ledge (South)	Lancelin - Dongara	Bridled Tern	no estimate		Fuller,P.J. (unpublished - Lancelin-Dongara islands survey)
Sand Knoll Ledge (South)	Lancelin - Dongara	Crested Tern	no estimate		Fuller,P.J. (unpublished - Lancelin-Dongara islands survey)
Sand Knoll Ledge (South)	Lancelin - Dongara	Osprey		1	Fuller,P.J. (unpublished - Lancelin-Dongara islands survey)
Sand Knoll Ledge (South)	Lancelin - Dongara	Pied Cormorant	no estimate		Fuller,P.J. (unpublished - Lancelin-Dongara islands survey)
Sand Knoll Ledge (South)	Lancelin - Dongara	Pied Cormorant	no estimate		Ford, J.R. Emu 64, 129-144 & 181-203
Sand Knoll Ledge (South)	Lancelin - Dongara	Wedge-tailed Shearwater	no estimate		Ford, J.R. Emu 64, 129-144 & 181-203
Sand Knoll Ledge (South)	Lancelin - Dongara	Wedge-tailed Shearwater	no estimate		Fuller,P.J. (unpublished - Lancelin-Dongara islands survey)
Sandland	Lancelin - Dongara	Caspian Tern		1	Fuller,P.J. (unpublished - Lancelin-Dongara islands survey)
Sandland	Lancelin - Dongara	Caspian Tern	no estimate		Ford, J.R. Emu 64, 129-144 & 181-203
Sandland	Lancelin - Dongara	Crested Tern		55	Ford, J.R. Emu 64, 129-144 & 181-203
Sandland	Lancelin - Dongara	Crested Tern		239	Fuller,P.J. (unpublished - Lancelin-Dongara islands survey)
Sandland	Lancelin - Dongara	Eastern Reef Egret		1	Ford, J.R. Emu 64, 129-144 & 181-203
Sandland	Lancelin - Dongara	Eastern Reef Egret		1	Fuller,P.J. (unpublished - Lancelin-Dongara islands survey)
Sandland	Lancelin - Dongara	Little Pied Cormorant	no estimate		Fuller,P.J. (unpublished - Lancelin-Dongara islands survey)
Sandland	Lancelin - Dongara	Little Pied Cormorant		2	Ford, J.R. Emu 64, 129-144 & 181-203
Sandland	Lancelin - Dongara	Osprey		1	Fuller,P.J. (unpublished - Lancelin-Dongara islands survey)
Sandland	Lancelin - Dongara	Osprey		1	Fuller, P.J. July 1991
Sandland	Lancelin - Dongara	Osprey		1	Ford, J.R. Emu 64, 129-144 & 181-203
Sandland	Lancelin - Dongara	Pied Cormorant	no estimate		Fuller,P.J. (unpublished - Lancelin-Dongara islands survey)
Sandland	Lancelin - Dongara	Pied Cormorant	101-500		Ford, J.R. Emu 64, 129-144 & 181-203
Sandland	Lancelin - Dongara	Pied Cormorant		51	Fuller, P.J. July 1991
Sandland	Lancelin - Dongara	Silver Gull		4	Ford, J.R. Emu 64, 129-144 & 181-203
Sandland	Lancelin - Dongara	Silver Gull		11	Fuller,P.J. (unpublished - Lancelin-Dongara islands survey)
Sandland	Lancelin - Dongara	Wedge-tailed Shearwater	no estimate		Ford, J.R. Emu 64, 129-144 & 181-203
Sandland	Lancelin - Dongara	Wedge-tailed Shearwater	no estimate		Fuller,P.J. (unpublished - Lancelin-Dongara islands survey)
Sandland	Lancelin - Dongara	White-faced Storm-Petrel	no estimate		Fuller,P.J. (unpublished - Lancelin-Dongara islands survey)
Sandland	Lancelin - Dongara	White-faced Storm-Petrel	no estimate		Ford, J.R. Emu 64, 129-144 & 181-203
Sandy (Windy Harbour)		Fairy Tern		91	Lane, S.G. 1984. Corella 8, 64-66
Sandy (Windy Harbour)			no estimate		Lane, S.G. 1982. West. Aust. Nat. 15, 76
Sandy (Windy Harbour)		Flesh-footed Shearwater	no estimate		Serventy, D.L., Serventy, V.N & Warham, J. 1971. "Handbook of Australian Seabirds". A.H. and A.W. Reed, Adelaide
Sandy (Windy Harbour)		Flesh-footed Shearwater	>100,000		Abbott, I. 1981. Corella 5, 69-70
Sandy (Windy Harbour)		Little Shearwater		1841	Abbott, I. 1981. Corella 5, 69-70
Sandy (Windy Harbour)		Silver Gull		28	Lane, S.G. 1982. West. Aust. Nat. 15, 76

Sandy (Windy Harbour)Sooty Oystercatcher2Lane, S.G. 1982. West. Aust. Nat. 15, 76Sandy HookArchipelago of the RechercheFlesh-footed Shearwaterno estimateServenty, D.L., Serventy, V.N & Warham, J. 1971. "Handbook of Australian Seabirds". A.H. and A.WSandy HookArchipelago of the RechercheFlesh-footed Shearwaterno estimateServenty, D.L., Serventy, V.N & Warham, J. 1971. "Handbook of Australian Seabirds". A.H. and A.WSandy HookArchipelago of the RechercheLittle Penguinno estimateServenty, D.L., Serventy, V.N & Warham, J. 1971. "Handbook of Australian Seabirds". A.H. and A.WSandy HookArchipelago of the RechercheLittle Penguinno estimateServenty, D.L., Serventy, V.N & Warham, J. 1971. "Handbook of Australian Seabirds". A.H. and A.WSandy HookArchipelago of the RechercheLittle Penguinno estimateWilliams, G.K. & Horan, A.F. January 1997Seal (Cape Leeuwin)Cape LeeuwinBridled Ternno estimateServenty, D.L., Serventy, V.N & Warham, J. 1971. "Handbook of Australian Seabirds". A.H. and A.WSeal (Cape Leeuwin)Cape LeeuwinCrested Ternno estimateServenty, D.L., Serventy, V.N & Warham, J. 1971. "Handbook of Australian Seabirds". A.H. and A.WSeal (Cape Leeuwin)Cape LeeuwinCrested Ternno estimateDunlop, J.N. 1985. Aust. Wild. Res. 12, 95-102Seal (Cape Leeuwin)Cape LeeuwinFairy Ternno estimateServenty, D.L., Serventy, V.N & Warham, J. 1971. "Handbook of Australian Seabirds". A.H. and A.WSeal (Cape Leeuwin)Cape LeeuwinFlesh-footed Shearwaterno estimateServenty, D	/. Reed, Adelaide /. Reed, Adelaide /. Reed, Adelaide
Sandy HookArchipelago of the RechercheFlesh-footed Shearwaterno estimateTingay, Å & Tingay, S.R. 1982. Corella 6, 63-64Sandy HookArchipelago of the RechercheLittle Penguinno estimateServenty, D.L., Serventy, V.N & Warham, J. 1971. "Handbook of Australian Seabirds". A.H. and A.WSandy HookArchipelago of the RechercheLittle Penguinno estimateTingay, A & Tingay, S.R. 1982. Corella 6, 63-64Seal (Cape Leeuwin)Cape LeeuwinBridled Ternno estimateWilliams, G.K. & Horan, A.F. January 1997Seal (Cape Leeuwin)Cape LeeuwinCrested Ternno estimateServenty, D.L., Serventy, V.N & Warham, J. 1971. "Handbook of Australian Seabirds". A.H. and A.WSeal (Cape Leeuwin)Cape LeeuwinCrested Ternno estimateServenty, D.L., Serventy, V.N & Warham, J. 1971. "Handbook of Australian Seabirds". A.H. and A.WSeal (Cape Leeuwin)Cape LeeuwinCrested Ternno estimateDunlop, J.N. 1985. Aust. Wildl. Res. 12, 95-102Seal (Cape Leeuwin)Cape LeeuwinFairy Ternno estimateServenty, D.L., Serventy, V.N & Warham, J. 1971. "Handbook of Australian Seabirds". A.H. and A.WSeal (Cape Leeuwin)Cape LeeuwinFairy Ternno estimateServenty, D.L., Serventy, V.N & Warham, J. 1971. "Handbook of Australian Seabirds". A.H. and A.WSeal (Cape Leeuwin)Cape LeeuwinFairy Ternno estimateServenty, D.L., Serventy, V.N & Warham, J. 1971. "Handbook of Australian Seabirds". A.H. and A.WSeal (Cape Leeuwin)Cape LeeuwinFlesh-footed Shearwaterno estimateServenty, D.L., Serventy, V.N & Warham, J. 1971. "Handbook of	/. Reed, Adelaide /. Reed, Adelaide /. Reed, Adelaide
Sandy HookArchipelago of the RechercheLittle Penguinno estimateServenty, D.L., Serventy, V.N & Warham, J. 1971. "Handbook of Australian Seabirds". A.H. and A.WSandy HookArchipelago of the RechercheLittle Penguinno estimateTingay, A & Tingay, S.R. 1982. Corella 6, 63-64Seal (Cape Leeuwin)Cape LeeuwinBridled Ternno estimateWilliams, G.K. & Horan, A.F. January 1997Seal (Cape Leeuwin)Cape LeeuwinCrested Ternno estimateServenty, D.L., Serventy, V.N & Warham, J. 1971. "Handbook of Australian Seabirds". A.H. and A.WSeal (Cape Leeuwin)Cape LeeuwinCrested Ternno estimateServenty, D.L., Serventy, V.N & Warham, J. 1971. "Handbook of Australian Seabirds". A.H. and A.WSeal (Cape Leeuwin)Cape LeeuwinCrested Ternno estimateDunlop, J.N. 1985. Aust. Wild. Res. 12, 95-102Seal (Cape Leeuwin)Cape LeeuwinFairy Ternno estimateServenty, D.L., Serventy, V.N & Warham, J. 1971. "Handbook of Australian Seabirds". A.H. and A.WSeal (Cape Leeuwin)Cape LeeuwinFairy Ternno estimateServenty, D.L., Serventy, V.N & Warham, J. 1971. "Handbook of Australian Seabirds". A.H. and A.WSeal (Cape Leeuwin)Cape LeeuwinFlesh-footed Shearwaterno estimateServenty, D.L., Serventy, V.N & Warham, J. 1971. "Handbook of Australian Seabirds". A.H. and A.WSeal (King George Sound)AlbanyCrested Ternno estimateServenty, D.L., Serventy, V.N & Warham, J. 1971. "Handbook of Australian Seabirds". A.H. and A.WSeal (King George Sound)AlbanyCrested Tern1Abbott, I. 1978. Corella 2, 38-39 <td><sup>/</sup>. Reed, Adelaide <sup>/</sup>. Reed, Adelaide</td>	<sup>/</sup> . Reed, Adelaide <sup>/</sup> . Reed, Adelaide
Sandy HookArchipelago of the RechercheLittle Penguinno estimateTingay, Å & Tingay, Å & Tingay, S.R. 1982. Corella 6, 63-64Seal (Cape Leeuwin)Cape LeeuwinBridled Ternno estimateWilliams, G.K. & Horan, A.F. January 1997Seal (Cape Leeuwin)Cape LeeuwinBridled Ternno estimateServenty, D.L., Serventy, V.N & Warham, J. 1971. "Handbook of Australian Seabirds". A.H. and A.WSeal (Cape Leeuwin)Cape LeeuwinCrested Tern13Williams, G.K. & Horan, A.F. January 1997Seal (Cape Leeuwin)Cape LeeuwinCrested Tern13Williams, G.K. & Horan, A.F. January 1997Seal (Cape Leeuwin)Cape LeeuwinCrested Ternno estimateDunlop, J.N. 1985. Aust. Wildl. Res. 12, 95-102Seal (Cape Leeuwin)Cape LeeuwinFairy Ternno estimateServenty, D.L., Serventy, V.N & Warham, J. 1971. "Handbook of Australian Seabirds". A.H. and A.WSeal (Cape Leeuwin)Cape LeeuwinFlesh-footed Shearwaterno estimateServenty, D.L., Serventy, V.N & Warham, J. 1971. "Handbook of Australian Seabirds". A.H. and A.WSeal (King George Sound)AlbanyCrested Tern1Abbott, I. 1978. Corella 2, 38-39Seal (King George Sound)AlbanyCrested Tern30Abbott, I. 1978. Corella 2, 38-39Seal (King George Sound)AlbanyFlesh-footed Shearwater10Lane, S.G. 1984. Corella 2, 38-66	<sup>/</sup> . Reed, Adelaide <sup>/</sup> . Reed, Adelaide
Seal (Cape Leeuwin)Cape LeeuwinBridled Ternno estimateWilliams, G.K. & Horan, A.F. January 1997Seal (Cape Leeuwin)Cape LeeuwinBridled Ternno estimateServenty, D.L., Serventy, V.N & Warham, J. 1971. "Handbook of Australian Seabirds". A.H. and A.WSeal (Cape Leeuwin)Cape LeeuwinCrested Tern13Williams, G.K. & Horan, A.F. January 1997Seal (Cape Leeuwin)Cape LeeuwinCrested Ternno estimateDunlop, J.N. 1985. Aust. Wild. Res. 12, 95-102Seal (Cape Leeuwin)Cape LeeuwinFairy Ternno estimateServenty, D.L., Serventy, V.N & Warham, J. 1971. "Handbook of Australian Seabirds". A.H. and A.WSeal (Cape Leeuwin)Cape LeeuwinFlesh-footed Shearwaterno estimateServenty, D.L., Serventy, V.N & Warham, J. 1971. "Handbook of Australian Seabirds". A.H. and A.WSeal (Cape Leeuwin)Cape LeeuwinFlesh-footed Shearwaterno estimateServenty, D.L., Serventy, V.N & Warham, J. 1971. "Handbook of Australian Seabirds". A.H. and A.WSeal (King George Sound)AlbanyCrested Tern1Abbott, I. 1978. Corella 2, 38-39Seal (King George Sound)AlbanyCrested Tern30Abbott, I. 1978. Corella 2, 38-39Seal (King George Sound)AlbanyFlesh-footed Shearwater10Lane, S.G. 1984. Corella 8, 64-66	/. Reed, Adelaide
Seal (Cape Leeuwin)Cape LeeuwinBridled Ternno estimateServenty, D.L., Serventy, V.N & Warham, J. 1971. "Handbook of Australian Seabirds". A.H. and A.WSeal (Cape Leeuwin)Cape LeeuwinCrested Tern13Williams, G.K. & Horan, A.F. January 1997Seal (Cape Leeuwin)Cape LeeuwinCrested Ternno estimateDunlop, J.N. 1985. Aust. Wild. Res. 12, 95-102Seal (Cape Leeuwin)Cape LeeuwinFairy Ternno estimateServenty, D.L., Serventy, V.N & Warham, J. 1971. "Handbook of Australian Seabirds". A.H. and A.WSeal (Cape Leeuwin)Cape LeeuwinFairy Ternno estimateServenty, D.L., Serventy, V.N & Warham, J. 1971. "Handbook of Australian Seabirds". A.H. and A.WSeal (Cape Leeuwin)Cape LeeuwinFlesh-footed Shearwaterno estimateServenty, D.L., Serventy, V.N & Warham, J. 1971. "Handbook of Australian Seabirds". A.H. and A.WSeal (King George Sound)AlbanyCaspian Tern1Abbott, I. 1978. Corella 2, 38-39Seal (King George Sound)AlbanyFlesh-footed Shearwater30Abbott, I. 1978. Corella 2, 38-39Seal (King George Sound)AlbanyFlesh-footed Shearwater10Lane, S.G. 1984. Corella 8, 64-66	/. Reed, Adelaide
Seal (Cape Leeuwin)       Cape Leeuwin       Crested Tern       13       Williams, G.K. & Horan, A.F. January 1997         Seal (Cape Leeuwin)       Cape Leeuwin       Crested Tern       no estimate       Dunlop, J.N. 1985. Aust. Wildl. Res. 12, 95-102         Seal (Cape Leeuwin)       Cape Leeuwin       Fairy Tern       no estimate       Serventy, D.L., Serventy, V.N & Warham, J. 1971. "Handbook of Australian Seabirds". A.H. and A.W         Seal (Cape Leeuwin)       Cape Leeuwin       Flesh-footed Shearwater       no estimate       Serventy, D.L., Serventy, V.N & Warham, J. 1971. "Handbook of Australian Seabirds". A.H. and A.W         Seal (King George Sound)       Albany       Caseta Tern       1       Abbott, I. 1978. Corella 2, 38-39         Seal (King George Sound)       Albany       Crested Tern       30       Abbott, I. 1978. Corella 2, 38-39         Seal (King George Sound)       Albany       Flesh-footed Shearwater       10       Lane, S.G. 1984. Corella 8, 64-66	/. Reed, Adelaide
Seal (Cape Leeuwin)         Cape Leeuwin         Crested Tern         no estimate         Dunlop, J.N. 1985. Aust. Wildl. Res. 12, 95-102           Seal (Cape Leeuwin)         Cape Leeuwin         Fairy Tern         no estimate         Serventy, D.L., Serventy, V.N & Warham, J. 1971. "Handbook of Australian Seabirds". A.H. and A.W           Seal (Cape Leeuwin)         Cape Leeuwin         Flesh-footed Shearwater         no estimate         Serventy, D.L., Serventy, V.N & Warham, J. 1971. "Handbook of Australian Seabirds". A.H. and A.W           Seal (King George Sound)         Albany         Caseted Tern         1         Abbott, I. 1978. Corella 2, 38-39           Seal (King George Sound)         Albany         Crested Tern         30         Abbott, I. 1978. Corella 2, 38-39           Seal (King George Sound)         Albany         Flesh-footed Shearwater         10         Lane, S.G. 1984. Corella 8, 64-66	,
Seal (Cape Leeuwin)         Cape Leeuwin         Fairy Tern         no estimate         Serventy, D.L., Serventy, V.N & Warham, J. 1971. "Handbook of Australian Seabirds". A.H. and A.W           Seal (Cape Leeuwin)         Cape Leeuwin         Flesh-footed Shearwater         no estimate         Serventy, D.L., Serventy, V.N & Warham, J. 1971. "Handbook of Australian Seabirds". A.H. and A.W           Seal (King George Sound)         Albany         Carseted Tern         1         Abbott, I. 1978. Corella 2, 38-39           Seal (King George Sound)         Albany         Crested Tern         30         Abbott, I. 1978. Corella 2, 38-39           Seal (King George Sound)         Albany         Flesh-footed Shearwater         10         Lane, S.G. 1984. Corella 8, 64-66	,
Seal (Cape Leeuwin)         Cape Leeuwin         Flesh-footed Shearwater         no estimate         Serventy, D.L., Serventy, V.N & Warham, J. 1971. "Handbook of Australian Seabirds". A.H. and A.W           Seal (King George Sound)         Albany         Caspian Tern         1         Abbott, I. 1978. Corella 2, 38-39           Seal (King George Sound)         Albany         Crested Tern         30         Abbott, I. 1978. Corella 2, 38-39           Seal (King George Sound)         Albany         Flesh-footed Shearwater         10         Lane, S.G. 1984. Corella 8, 64-66	,
Seal (King George Sound)       Albany       Caspian Tern       1       Abbott, I. 1978. Corella 2, 38-39         Seal (King George Sound)       Albany       Crested Tern       30       Abbott, I. 1978. Corella 2, 38-39         Seal (King George Sound)       Albany       Crested Tern       30       Abbott, I. 1978. Corella 2, 38-39         Seal (King George Sound)       Albany       Flesh-footed Shearwater       10       Lane, S.G. 1984. Corella 8, 64-66	Desite A total to
Seal (King George Sound)         Albany         Crested Tern         30         Abbott, I. 1978. Corella 2, 38-39           Seal (King George Sound)         Albany         Flesh-footed Shearwater         10         Lane, S.G. 1984. Corella 8, 64-66	. Reed, Adelaide
Seal (King George Sound) Albany Flesh-footed Shearwater 10 Lane, S.G. 1984. Corella 8, 64-66	
Seal (King George Sound) Albany Little Penguin 2-10 Abbott, I. 1978. Corella 2, 38-39	
Seal (King George Sound) Albany Silver Gull 200 Abbott, I. 1978. Corella 2, 38-39	
Seal (King George Sound) Albany Silver Gull no estimate Lane, S.G. 1984. Corella 8, 64-66	
Seal (King George Sound) Albany Sooty Oystercatcher 1 Abbott, I. 1978. Corella 2, 38-39	
Seal (Shoalwater Bay) Perth Bridled Tern no estimate Serventy, D.L., Serventy, V.N & Warham, J. 1971. "Handbook of Australian Seabirds". A.H. and A.W	. Reed, Adelaide
Seal (Shoalwater Bay) Perth Bridled Tern no estimate Abbott, I. 1977. West. Aust. Nat. 13, 196-198	
Seal (Shoalwater Bay) Perth Bridled Tern no estimate RAOU-NRS Sedgwick, E.H. 1939-47	
Seal (Shoalwater Bay) Perth Bridled Tern no estimate Storr, G.M. & Johnstone, R.E. 1988. Birds of the Swan Coastal Plain. Rec.West. Aust. Mus. Suppl. N	lo. 28
Seal (Shoalwater Bay) Perth Bridled Tern no estimate Dunlop, J.N. and Jenkins, J. 1992. Colonial Waterbirds 15, 75-82	
Seal (Shoalwater Bay) Perth Caspian Tern no estimate Serventy, D.L., Serventy, V.N & Warham, J. 1971. "Handbook of Australian Seabirds". A.H. and A.W	. Reed, Adelaide
Seal (Shoalwater Bay) Perth Caspian Tern 7 RAOU-NRS Heron, Bro.M. 1964 & 1970	
Seal (Shoalwater Bay) Perth Caspian Tern no estimate Storr, G.M. & Johnstone, R.E. 1988. Birds of the Swan Coastal Plain. Rec.West. Aust. Mus. Suppl. N	lo. 28
Seal (Shoalwater Bay) Perth Crested Tern no estimate Storr, G.M. & Johnstone, R.E. 1988. Birds of the Swan Coastal Plain. Rec.West. Aust. Mus. Suppl. N	lo. 28
Seal (Shoalwater Bay) Perth Crested Tern 90 RAOU-NRS Heron, Bro.M. 1964 & 1970	
Seal (Shoalwater Bay) Perth Crested Tern no estimate Serventy, D.L., Serventy, V.N & Warham, J. 1971. "Handbook of Australian Seabirds". A.H. and A.W	. Reed, Adelaide
Seal (Shoalwater Bay) Perth Crested Tern no estimate Dunlop, J.N. 1985. Aust. Wildl. Res. 12, 95-102	
Seal (Shoalwater Bay) Perth Little Penguin no estimate Serventy, D.L., Serventy, V.N & Warham, J. 1971. "Handbook of Australian Seabirds". A.H. and A.W	. Reed, Adelaide
Seal (Shoalwater Bay) Perth Little Penguin no estimate Storr, G.M. & Johnstone, R.E. 1988. Birds of the Swan Coastal Plain. Rec.West. Aust. Mus. Suppl. N	lo. 28
Seal (Shoalwater Bay) Perth Little Penguin no estimate Abbott, I. 1977. West. Aust. Nat. 13, 196-198	
Seal (Shoalwater Bay) Perth Pacific Gull no estimate Storr, G.M. & Johnstone, R.E. 1988. Birds of the Swan Coastal Plain. Rec.West. Aust. Mus. Suppl. N	lo. 28
Seal (Shoalwater Bay) Perth Pied Cormorant no estimate Storr, G.M. & Johnstone, R.E. 1988. Birds of the Swan Coastal Plain. Rec.West. Aust. Mus. Suppl. N	lo. 28
Seal (Shoalwater Bay) Perth Roseate Tern no estimate Goodlich, T. 1990. Landscope 8(3),9	
Seal (Shoalwater Bay) Perth Silver Gull no estimate Storr, G.M. & Johnstone, R.E. 1988. Birds of the Swan Coastal Plain. Rec.West. Aust. Mus. Suppl. N	lo. 28
Seal (Shoalwater Bay) Perth Silver Gull no estimate Abbott, I. 1977. West. Aust. Nat. 13, 196-198	
Seal (Shoalwater Bay) Perth Silver Gull no estimate Serventy, D.L., Serventy, V.N & Warham, J. 1971. "Handbook of Australian Seabirds". A.H. and A.W	. Reed, Adelaide
Seal (Shoalwater Bay) Perth White-faced Storm-Petrel no estimate Storr, G.M. & Johnstone, R.E. 1988. Birds of the Swan Coastal Plain. Rec.West. Aust. Mus. Suppl. N	Jo. 28
Seal (Shoalwater Bay) Perth White-faced Storm-Petrel no estimate Serventy, D.L., Serventy, V.N & Warham, J. 1971. "Handbook of Australian Seabirds". A.H. and A.W	. Reed, Adelaide
Second Rock (Warnbro Sound) Shoalwater Bay Bridled Tern no estimate Storr, G.M. & Johnstone, R.E. 1988. Birds of the Swan Coastal Plain. Rec.West. Aust. Mus. Suppl. N	Jo. 28
Second Rock (Warnbro Sound) Shoalwater Bay Roseate Tern 15 Dunlop, J.N. & Wooller, R.D. 1986. Rec. West. Aust. Mus. 12, 389-394	
Second Rock (Warnbro Sound) Shoalwater Bay Roseate Tern no estimate Dunlop, J.N. & Wooller, R.D. 1990. Corella 14, 107-112	
Serrurier Pilbara Eastern Reef Egret 1 Fuller, P.J. January/February 1988, FNB 82	
Serrurier Pilbara Fairy Tern 11-100 Oliver, G. August & September 1990	
Serrurier Pilbara Osprey 4 Kendrick, P. August - September 1995	
Serrurier Pilbara Osprey 3+ Kendrick, P. & Stanley, F. August 1995	
Serrurier Pilbara Osprey no estimate Tingay, A. & Tingay, S. R. n.d. South Pepper - North Herald Oil Field Project	
Serrurier Pilbara Osprey 3 Fuller, P.J. January/February 1988, FNB 82	

ISLAND	GROUP	BIRD NAME	ESTIMATE	NUMBER	REFTXT
Serrurier	Pilbara	Pied Oystercatcher	-	1	Oliver, G. August & September 1990
Serrurier		Silver Gull		4	Fuller, P.J. January/February 1988, FNB 82
Serrurier	Pilbara	Wedge-tailed Shearwater	no estimate		Kendrick, P. August - September 1995
Serrurier	Pilbara	Wedge-tailed Shearwater	no estimate		Serventy, D.L., Serventy, V.N & Warham, J. 1971. "Handbook of Australian Seabirds". A.H. and A.W. Reed, Adelaide
		Wedge-tailed Shearwater	no estimate		Storr, G.M. 1984. Birds of the Pilbara region. Rec. West. Aust. Mus. Suppl. No. 16
		Wedge-tailed Shearwater			Fuller, P.J. January/February 1988, FNB 82
Serrurier	Pilbara	Wedge-tailed Shearwater	no estimate		Kendrick, P. & Stanley, F. August 1995
Serrurier	Pilbara	Wedge-tailed Shearwater	1,000-10,000		Western Mining Corp. Ltd. Environmental Review, December 1990
Shag (Shoalwater Bay)	Perth		no estimate		Storr, G.M. & Johnstone, R.E. 1988. Birds of the Swan Coastal Plain. Rec.West. Aust. Mus. Suppl. No. 28
Shag (Shoalwater Bay)	Perth	Bridled Tern	no estimate		Serventy, D.L., Serventy, V.N & Warham, J. 1971. "Handbook of Australian Seabirds". A.H. and A.W. Reed, Adelaide
	Perth	Bridled Tern	no estimate		RAOU-NRS Sedgwick, E.H. 1939-47
3,	Perth		no estimate		Storr, G.M. & Johnstone, R.E. 1988. Birds of the Swan Coastal Plain. Rec.West. Aust. Mus. Suppl. No. 28
			no estimate		Serventy, D.L., Serventy, V.N & Warham, J. 1971. "Handbook of Australian Seabirds". A.H. and A.W. Reed, Adelaide
			no estimate		Serventy, D.L., Serventy, V.N & Warham, J. 1971. "Handbook of Australian Seabirds". A.H. and A.W. Reed, Adelaide
Shag (Shoalwater Bay)	Perth	Little Penguin	no estimate		Storr, G.M. & Johnstone, R.E. 1988. Birds of the Swan Coastal Plain. Rec.West. Aust. Mus. Suppl. No. 28
Shag (Shoalwater Bay)	Perth	Pied Cormorant	no estimate		Serventy, D.L., Serventy, V.N & Warham, J. 1971. "Handbook of Australian Seabirds". A.H. and A.W. Reed, Adelaide
Shag (Shoalwater Bay)	Perth	Pied Cormorant	no estimate		Storr, G.M. & Johnstone, R.E. 1988. Birds of the Swan Coastal Plain. Rec.West. Aust. Mus. Suppl. No. 28
Shag (Shoalwater Bay)	Perth	Silver Gull	no estimate		Serventy, D.L., Serventy, V.N & Warham, J. 1971. "Handbook of Australian Seabirds". A.H. and A.W. Reed, Adelaide
Shag (Shoalwater Bay)	Perth	Silver Gull	no estimate		Abbott, I. 1977. West. Aust. Nat. 13, 196-198
	Perth	Pied Cormorant	no estimate		Abbott, I. 1977. West. Aust. Nat. 13, 196-198
Shag, Middle (Shoalwater Bay)	Perth	Pied Cormorant	no estimate		Abbott, I. 1977. West. Aust. Nat. 13, 196-198
	Perth		no estimate		Storr, G.M. & Johnstone, R.E. 1988. Birds of the Swan Coastal Plain. Rec.West. Aust. Mus. Suppl. No. 28
	Perth	Silver Gull	no estimate		Abbott, I. 1977. West. Aust. Nat. 13, 196-198
Shag, West (Shoalwater Bay)	Perth	Silver Gull	no estimate		Storr, G.M. & Johnstone, R.E. 1988. Birds of the Swan Coastal Plain. Rec.West. Aust. Mus. Suppl. No. 28
Shelter (= Mutton Bird)	Albany	Flesh-footed Shearwater	no estimate		Serventy, D.L., Serventy, V.N & Warham, J. 1971. "Handbook of Australian Seabirds". A.H. and A.W. Reed, Adelaide
Sholl	Pilbara	Caspian Tern		1	Pendoley.K.L & Fitzpatrick.J. July 2000
Sholl	Pilbara	Eastern Reef Egret		1	Stanley, F.J. and Shields, A. October 1997
Sholl	Pilbara	Osprey		1	Pendoley.K.L & Fitzpatrick.J. July 2000
Sholl	Pilbara	Osprey	no estimate		Storr, G.M. 1984. Birds of the Pilbara region. Rec. West. Aust. Mus. Suppl. No. 16
Sholl	Pilbara	Wedge-tailed Shearwater	no estimate		Storr, G.M. 1984. Birds of the Pilbara region. Rec. West. Aust. Mus. Suppl. No. 16
Sida I	Montebello Islands	Caspian Tern		1	Fuller, P.J., Burbidge, A.A. & Lanford, D.G. June 1997
Six Mile	Archipelago of the Recherche	Caspian Tern		2	Johnstone, R.E. & Smith, L.A. 1987. Corella 11, 93-94
Six Mile	Archipelago of the Recherche	Fairy Tern		45	Johnstone, R.E. & Smith, L.A. 1987. Corella 11, 93-94
Six Mile	Archipelago of the Recherche	Little Penguin		40	Johnstone, R.E. & Smith, L.A. 1987. Corella 11, 93-94
Six Mile	Archipelago of the Recherche	Silver Gull		11	Johnstone, R.E. & Smith, L.A. 1987. Corella 11, 93-94
Slope (island to North)	Shark Bay	Caspian Tern		1	Burbidge, A.A. & Fuller, P.J. September 1997
Slope (island to North)	Shark Bay	Crested Tern		410	Fuller, P.J. and Burbidge, A.A., May 1997
Slope (island to North)	Shark Bay	Silver Gull		ca 80	Fuller, P.J. and Burbidge, A.A., May 1997
Slope (island to North)	Shark Bay	Silver Gull	11-100		Burbidge, A.A. & Fuller, P.J. September 1997
Slope (island to North)	Shark Bay	Wedge-tailed Shearwater		ca 68	Burbidge, A.A. & Fuller, P.J. September 1997
Smith (South)	Shark Bay	Eastern Reef Egret		1	Burbidge, A.A. & Fuller, P.J. September 1997
Smith (South)	Shark Bay	Osprey		1	Burbidge, A.A. & Fuller, P.J. September 1997
Smith (South)	Shark Bay	Osprey		1	Morris, K.D. September 1989
Smith (South)		Pied Cormorant		5	Morris, K.D. September 1989
Smith (South)	Shark Bay	Silver Gull	2-10		Burbidge, A.A. & Fuller, P.J. September 1997
Snag	Lancelin - Dongara	Little Pied Cormorant		1	Fuller, P.J. (unpublished - Lancelin-Dongara islands survey)
	Lancelin - Dongara	Little Pied Cormorant		1	Ford, J.R. Emu 64, 129-144 & 181-203
Snag	Lancelin - Dongara	Osprey		1	Fuller,P.J. (unpublished - Lancelin-Dongara islands survey)
Snag	Lancelin - Dongara	Osprey		1	Ford, J.R. Emu 64, 129-144 & 181-203
Snag	Lancelin - Dongara	Pied Cormorant	no estimate		Fuller,P.J. (unpublished - Lancelin-Dongara islands survey)

ISLAND	GROUP	BIRD_NAME	ESTIMATE	NUMBER	REFTXT
Snag	Lancelin - Dongara	Pied Cormorant	no estimate		Ford, J.R. Emu 64, 129-144 & 181-203
Snag	Lancelin - Dongara	Silver Gull	no estimate		Fuller,P.J. (unpublished - Lancelin-Dongara islands survey)
Snag	Lancelin - Dongara	Silver Gull	11-100		Ford, J.R. Emu 64, 129-144 & 181-203
Solitary	Passage	Crested Tern	no estimate		Pendoley.K.L & Fitzpatrick.J. July 2000
Solitary	Passage	Wedge-tailed Shearwater	no estimate		Storr, G.M. 1984. Birds of the Pilbara region. Rec. West. Aust. Mus. Suppl. No. 16
Solitary	Passage	Wedge-tailed Shearwater	no estimate		Pendoley.K.L & Fitzpatrick.J. July 2000
Solitary	Passage	Wedge-tailed Shearwater		1933	Western Mining Corp. Ltd. Environmental Review, December 1990
Solitary	Passage	Wedge-tailed Shearwater	1,000-10,000		Stanley, F. & Shields, A. October 1995
Solitary	Passage	Wedge-tailed Shearwater	no estimate		Serventy, D.L., Serventy, V.N & Warham, J. 1971. "Handbook of Australian Seabirds". A.H. and A.W. Reed, Adelaide
Solitary	Passage	White-bellied Sea-Eagle		1	Stanley, F. & Shields, A. October 1995
South East	Montebello Islands	Bridled Tern	no estimate		Fuller, P.J., Burbidge, A.A. & Blyth, J.D. May-June 1994
South East	Montebello Islands	Silver Gull	no estimate		Fuller, P.J., Burbidge, A.A. & Blyth, J.D. May-June 1994
South East	Montebello Islands	Wedge-tailed Shearwater	no estimate		Morris, K.D. February 1983, March 1983, May 1983, August 1983
South East	Montebello Islands	Wedge-tailed Shearwater	no estimate		Serventy, D.L., Serventy, V.N & Warham, J. 1971. "Handbook of Australian Seabirds". A.H. and A.W. Reed, Adelaide
South East	Montebello Islands	Wedge-tailed Shearwater		ca 1700	Fuller, P.J., Burbidge, A.A. & Blyth, J.D. May-June 1994
South East	Montebello Islands	Wedge-tailed Shearwater	no estimate		Fuller, P.J., Burbidge, A.A., Stanley, F.J., Kendrick, P. & Grenfell, S. August 1995
South East	Montebello Islands	White-bellied Sea-Eagle		1	Fuller, P.J., Burbidge, A.A. & Blyth, J.D. May-June 1994
South Guano	Shark Bay	Silver Gull		1	Burbidge, A.A. & Fuller, P.J. September 1997
South Guano	Shark Bay	Silver Gull		ca 50	Fuller, P.J. and Burbidge, A.A., May 1997
South Guano	Shark Bay	Wedge-tailed Shearwater		c 80-90	Burbidge, A.A. & Fuller, P.J. September 1997
South Guano	Shark Bay	Wedge-tailed Shearwater		6	Morris, K.D. September 1989
South Maret	Bonaparte	Osprey	no estimate		Smith, L.A. et al. 1978. Wildl. Res. Bull. W.A. No. 7
South Muiron	Muiron Islands	Osprey		1	Prince, R.I.T. June 1970
South Muiron	Muiron Islands	Osprey		2	Morris, K.D. 1983
South Muiron	Muiron Islands	Wedge-tailed Shearwater	no estimate		Storr, G.M. 1984. Birds of the Pilbara region. Rec. West. Aust. Mus. Suppl. No. 16
South Muiron	Muiron Islands	Wedge-tailed Shearwater			Morris, K.D. 1983
South Muiron	Muiron Islands	Wedge-tailed Shearwater	no estimate		Prince, R.I.T. June 1970
South Muiron	Muiron Islands	Wedge-tailed Shearwater	no estimate		Serventy, D.L., Serventy, V.N & Warham, J. 1971. "Handbook of Australian Seabirds". A.H. and A.W. Reed, Adelaide
South Passage	Passage	Crested Tern		ca 20	Pendoley.K.L & Fitzpatrick.J. July 2000
South Passage	Passage	White-bellied Sea-Eagle		1	Pendoley.K.L & Fitzpatrick.J. July 2000
South Passage	Passage	White-bellied Sea-Eagle		1	Stanley, F. & Shields, A. October 1995
South Twin Peaks	Archipelago of the Recherche	Flesh-footed Shearwater	no estimate		Serventy, D.L., Serventy, V.N & Warham, J. 1971. "Handbook of Australian Seabirds". A.H. and A.W. Reed, Adelaide
Station	Archipelago of the Recherche	Cape Barren Goose		1	Haberley, B. June 1990
Station	Archipelago of the Recherche	Flesh-footed Shearwater	no estimate		Serventy, D.L., Serventy, V.N & Warham, J. 1971. "Handbook of Australian Seabirds". A.H. and A.W. Reed, Adelaide
Station	Archipelago of the Recherche	Little Penguin	no estimate		Serventy, D.L., Serventy, V.N & Warham, J. 1971. "Handbook of Australian Seabirds". A.H. and A.W. Reed, Adelaide
Station	Archipelago of the Recherche	White-bellied Sea-Eagle		1	Haberley, B. February and June 1992
Steamboat	Pilbara	Crested Tern	101-500		Taylor, R.B. May 1995
Steamboat	Pilbara	Osprey		1	Stanley, F.J. and Shields, A. October 1997
Steamboat	Pilbara	Roseate Tern	101-500		Taylor, R.B. May 1995
Steamboat	Pilbara	Wedge-tailed Shearwater	1,000-10,000		Western Mining Corp. Ltd. Environmental Review, December 1990
Steamboat	Pilbara	Wedge-tailed Shearwater		ca 20	Stanley, F.J. and Shields, A. October 1997
Stewart	Pilbara	Silver Gull	no estimate		Morris, K.D. 1983-1991, collated field notes
Sugarloaf Rock		Red-tailed Tropicbird	no estimate		Dunlop, J.N. & Wooller, R.D. 1990. Corella 14, 107-112
Sugarloaf Rock		Red-tailed Tropicbird		1	RAOU-NRS Nilson, J. 1981
Sugarloaf Rock		Red-tailed Tropicbird		1	RAOU-NRS Garstone, R. 1976
Sugarloaf Rock		Red-tailed Tropicbird		26	Tarburton, M.K. 1977. Emu 77, 122-126
Sugarloaf Rock		Red-tailed Tropicbird		4	Watts,Ted 1967. West. Aust. Nat. 10, 122
Sugarloaf Rock		Red-tailed Tropicbird		14	Tarburton, M. 1968. West. Aust. Nat. 11, 44
Sugarloaf Rock		Red-tailed Tropicbird		32	Tarburton, M. 1971. West. Aust. Nat. 12, 24
Sugarloaf Rock		Red-tailed Tropicbird	no estimate		Serventy, D.L., Serventy, V.N & Warham, J. 1971. "Handbook of Australian Seabirds". A.H. and A.W. Reed, Adelaide

ISLAND	GROUP	BIRD_NAME	ESTIMATE	NUMBER	REFTXT
Sugarloaf Rock		Silver Gull		2	Lambert, P. January 1988
Sugarloaf Rock		Silver Gull		2	Burbidge, A.H. & Lambert, P. March 1988
Sugarloaf Rock		Silver Gull		2	Burbidge, A.H. January 1986
Sunday (Exmouth Gulf)	Exmouth Gulf	Roseate Tern		ca 2000	Stanley, F. April 1997
Sunday (Exmouth Gulf)	Exmouth Gulf	Silver Gull		ca 50	Stanley, F. April 1997
Sunday (Shark Bay)	Shark Bay	Bridled Tern	2-10		Johnstone, R.E., Kolichis, N. and Stone, P. August 1998
Sunday (Shark Bay)	Shark Bay	Bridled Tern	no estimate		Morris, K.D. 1983-1991, collated field notes
Sunday (Shark Bay)	Shark Bay	Bridled Tern	no estimate		Serventy, D.L., Serventy, V.N & Warham, J. 1971. "Handbook of Australian Seabirds". A.H. and A.W. Reed, Adelaide
Sunday (Shark Bay)	Shark Bay	Caspian Tern	no estimate		Morris, K.D. 1983-1991, collated field notes
Sunday (Shark Bay)	Shark Bay	Caspian Tern	no estimate		Serventy, D.L., Serventy, V.N & Warham, J. 1971. "Handbook of Australian Seabirds". A.H. and A.W. Reed, Adelaide
Sunday (Shark Bay)	Shark Bay	Crested Tern		1	Burbidge, A.A. & Fuller, P.J. September 1997
Sunday (Shark Bay)	Shark Bay	Crested Tern	no estimate		Morris, K.D. 1983-1991, collated field notes
Sunday (Shark Bay)	Shark Bay	Crested Tern		14	Fuller, P.J. and Burbidge, A.A., May 1997
Sunday (Shark Bay)	Shark Bay	Crested Tern	no estimate		Serventy, D.L., Serventy, V.N. & Warham, J. 1971. "Handbook of Australian Seabirds". A.H. and A.W. Reed, Adelaide
Sunday (Shark Bay)	Shark Bay	Osprey		1	Burbidge, A.A. & Fuller, P.J. September 1997
Sunday (Shark Bay)	Shark Bay	Osprey		1	Fuller, P.J. and Burblidge, A.A., May 1997
Sunday (Shark Bay)	Shark Bay	Osprey		1	Johnstone, R.E., Kolichis, N. and Stone, P. August 1998
Sunday (Shark Bay)	Shark Bay	Osprey	no estimate	· ·	Morris, K.D. 1983-1991, collated field notes
Sunday (Shark Bay)	Shark Bay	Pacific Gull	no estimate		Morris, K.D. 1983-1991, collated field notes
Sunday (Shark Bay)	Shark Bay	Pacific Gull	no estimate		Serventy, D.L., Serventy, V.N & Warham, J. 1971. "Handbook of Australian Seabirds". A.H. and A.W. Reed, Adelaide
Sunday (Shark Bay)	Shark Bay	Silver Gull	no countate	ca 70	Fuller, P.J. and Burbidge, A.A., May 1997
Sunday (Shark Bay)	Shark Bay	Silver Gull	no estimate		Burbidge, A.A. & Fuller, P.J. September 1997
Sunday (Shark Bay)	Shark Bay	Silver Gull		ca 10	Johnstone, R.E., Kolichis, N. and Stone, P. August 1998
Table	Pilbara	Bridled Tern	no estimate	ou io	Beeck, N. September 1972
Table	Pilbara	Crested Tern	no countate	ca 500	Kendrick, P. & Stanley, F. August 1995
Table	Pilbara	Osprey		2	Kendrick, P. & Stanley, F. August 1995
Table	Pilbara	Pied Cormorant		ca 30	Kendrick, P. & Stanley, F. August 1995
Taylor	Archipelago of the Recherche			2	Haberley, B. June 1990
Termination	Archipelago of the Recherche		no estimate	2	Serventy, D.L., Serventy, V.N & Warham, J. 1971. "Handbook of Australian Seabirds". A.H. and A.W. Reed, Adelaide
Termination	Archipelago of the Recherche		no estimate	-	Serventy, D.L., Serventy, V.N.& Warham, J. 1971. "Handbook of Australian Seabirds". A.H. and A.W. Reed, Adelaide
Tern	Lancelin - Dongara	Bridled Tern	no estimate	-	Fuller, P.J., Gorvens, V.N. & Waman, G. D'T. Tanbook of Additional Coubles : Art. and Art. Reed, Additide
Tern	Lancelin - Dongara	Caspian Tern	no estimate		Fuller, P.J. (unpublished - Lancelin-Dongara islands survey)
Tern	Lancelin - Dongara	Caspian Tern	no countate	1	Ford, J.R. Emu 64, 129-144 & 181-203
Tern	Lancelin - Dongara	Crested Tern	101-500		Ford, J.R. Emu 64, 129-144 & 181-203
Tern	Lancelin - Dongara	Crested Tern	no estimate		Fuller, P.J. (unpublished - Lancelin-Dongara islands survey)
Tern	Lancelin - Dongara	Eastern Reef Egret	no countate	1	Ford, J.R. Emu 64, 129-144 & 181-203
Tern	Lancelin - Dongara	Eastern Reef Egret		1	Fold, J.K. Enild 64, 129-144 & 181-203
Tern	Lancelin - Dongara	Osprey		1	Ford, J.R. Emu 64, 129-144 & 181-203
Tern	Lancelin - Dongara	Osprey		1	Fuller, P.J. (unpublished - Lancelin-Dongara islands survey)
Tern	Lancelin - Dongara	Pacific Gull		1	Ford, J.R. Emu 64, 129-144 & 181-203
Tern	Lancelin - Dongara	Pacific Gull		1	Fuller, P.J. (unpublished - Lancelin-Dongara islands survey)
Tern	Lancelin - Dongara	Pied Cormorant	no estimate	-	Fuller, P.J. (unpublished - Lancelin-Dongara islands survey)
Tern	Lancelin - Dongara	Silver Gull	no countate	13	Fuller, P.J. (unpublished - Lancelin-Dongara islands survey)
Tern	Lancelin - Dongara	Silver Gull		6	Ford, J.R. Emu 64, 129-144 & 181-203
Tern	Lancelin - Dongara	Wedge-tailed Shearwater	2-10	0	Ford, J.R. Emu 64, 129-144 & 181-203
Tern	Lancelin - Dongara	Wedge-tailed Shearwater			Fuller, P.J. (unpublished - Lancelin-Dongara islands survey)
The Sisters	Shoalwater Bay	Pied Cormorant	no estimate		Storr, G.M. & Johnstone, R.E. 1988. Birds of the Swan Coastal Plain. Rec.West. Aust. Mus. Suppl. No. 28
The Sisters	-	Pied Cormorant			Serventy, D.L., Serventy, V.N & Warham, J. 1971. "Handbook of Australian Seabirds". A.H. and A.W. Reed, Adelaide
The Sisters	Shoalwater Bay Shoalwater Bay	Silver Gull	no estimate		Serventy, D.L., Serventy, V.N & Warham, J. 1971. Handbook of Australian Seabirds'. A.H. and A.W. Reed, Adelaide Serventy, D.L., Serventy, V.N & Warham, J. 1971. "Handbook of Australian Seabirds". A.H. and A.W. Reed, Adelaide
			no estimate	-	
The Sisters (North West)	Shoalwater Bay	Pied Cormorant	no estimate		Abbott, I. 1977. West. Aust. Nat. 13, 196-198

ISLAND	GROUP	BIRD_NAME	ESTIMATE	NUMBER	REFTXT
The Sisters (North West)	Shoalwater Bay	Silver Gull	no estimate	1	Storr, G.M. & Johnstone, R.E. 1988. Birds of the Swan Coastal Plain. Rec.West. Aust. Mus. Suppl. No. 28
The Sisters (North West)	Shoalwater Bay	Silver Gull	no estimate		Abbott, I. 1977. West. Aust. Nat. 13, 196-198
The Sisters (South East)	Shoalwater Bay	Pied Cormorant	no estimate		Abbott, I. 1977. West. Aust. Nat. 13, 196-198
Thevenard	Pilbara	Caspian Tern		5	Burbidge, A.A. & Stanley, F.J. September 1997
Thevenard	Pilbara	Caspian Tern	no estimate		Beeck, N. July 1972
Thevenard	Pilbara	Caspian Tern	no estimate		Storr, G.M. 1984. Birds of the Pilbara region. Rec. West. Aust. Mus. Suppl. No. 16
Thevenard	Pilbara	Fairy Tern	no estimate		Beeck, N. July 1972
Thevenard	Pilbara	Fairy Tern	11-100		Prince, R.I.T. October 1991
Thevenard	Pilbara	Fairy Tern		ca 50	Prince, R.I.T. October-November 1991
Thevenard	Pilbara	Osprey		1	Burbidge, A.A. & Stanley, F.J. September 1997
Thevenard	Pilbara	Osprey	no estimate		Storr, G.M. 1984. Birds of the Pilbara region. Rec. West. Aust. Mus. Suppl. No. 16
Thevenard	Pilbara	Osprey		1	Morris, K.D. June 1987
Third Rocks (= Tub Rock)	Perth	Bridled Tern	no estimate		Storr, G.M. & Johnstone, R.E. 1988. Birds of the Swan Coastal Plain. Rec.West. Aust. Mus. Suppl. No. 28
Third Rocks (= Tub Rock)	Perth	Pied Cormorant	no estimate		Storr, G.M. & Johnstone, R.E. 1988. Birds of the Swan Coastal Plain. Rec.West. Aust. Mus. Suppl. No. 28
Thomas	Archipelago of the Recherche	Flesh-footed Shearwater	no estimate		Serventy, D.L., Serventy, V.N & Warham, J. 1971. "Handbook of Australian Seabirds". A.H. and A.W. Reed, Adelaide
Thomas	Archipelago of the Recherche	Pacific Gull	no estimate		Serventy, D.L., Serventy, V.N & Warham, J. 1971. "Handbook of Australian Seabirds". A.H. and A.W. Reed, Adelaide
Three Bays	Shark Bay	Caspian Tern		2	Morris, K.D. September 1989
Three Bays	Shark Bay	Caspian Tern		1	Burbidge, A.A. & Fuller, P.J. September 1997
Three Bays	Shark Bay	Crested Tern		4	Fuller, P.J. and Burbidge, A.A., May 1997
Three Bays	Shark Bay	Osprey		1	Morris, K.D. September 1989
Three Bays	Shark Bay	Osprey		1	Fuller, P.J. and Burbidge, A.A., May 1997
Three Bays	Shark Bay	Osprey		1	Burbidge, A.A. & Fuller, P.J. September 1997
Three Bays	Shark Bay	Osprey	no estimate		Morris, K.D. 1983-1991, collated field notes
Three Bays	Shark Bay	Pacific Gull		1	Morris, K.D. September 1989
Three Bays	Shark Bay	Pied Oystercatcher		1	Burbidge, A.A. & Fuller, P.J. September 1997
Three Bays	Shark Bay	Silver Gull	no estimate		Morris, K.D. 1983-1991, collated field notes
Three Bays	Shark Bay	Silver Gull		ca 40	Fuller, P.J. and Burbidge, A.A., May 1997
Three Bays	Shark Bay	Silver Gull	no estimate		Morris, K.D. September 1989
Tortoise	Pilbara	Caspian Tern		1	Fuller, P.J. January/February 1988, FNB 82
Tortoise	Pilbara	Crested Tern	101-500		Bush, Tony & Joan. May 2005
Tortoise	Pilbara	Lesser Crested Tern		ca 10	Bush, Tony & Joan. May 2005
Tortoise	Pilbara	Roseate Tern	1,000-10,000	ca 5000	Bush, Tony & Joan. May 2005
Tortoise	Pilbara	White-bellied Sea-Eagle		1	Kendrick, P. August - September 1995
Tortoise	Pilbara	White-bellied Sea-Eagle		1	Fuller, P.J. January/February 1988, FNB 82
Trimouille	Montebello Islands	Beach Stone-curlew	no estimate		Storr, G.M. 1984. Birds of the Pilbara region. Rec. West. Aust. Mus. Suppl. No. 16
Trimouille	Montebello Islands	Caspian Tern	no estimate		Storr, G.M. 1984. Birds of the Pilbara region. Rec. West. Aust. Mus. Suppl. No. 16
Trimouille	Montebello Islands	Osprey			Richardson,J., Watson,G., Burbidge,A.A., & Kregor,G. August 2000.
Trimouille	Montebello Islands	Osprey		2	Kimber, P. 1985. CALM file 030072F4130
Trimouille	Montebello Islands	Osprey	1		Fuller, P.J., Burbidge, A.A., Stanley, F.J. & Sermon, M. July 1997
Trimouille	Montebello Islands	Osprey	1		Montebello Renewal seabird data
Trimouille	Montebello Islands	Osprey			Abbott, I. 1982. Corella 6, 119-122
Trimouille	Montebello Islands	White-bellied Sea-Eagle		1	Montebello Renewal seabird data
Trimouille	Montebello Islands	White-bellied Sea-Eagle	no estimate		Storr, G.M. 1984. Birds of the Pilbara region. Rec. West. Aust. Mus. Suppl. No. 16
Trimouille	Montebello Islands	White-bellied Sea-Eagle		2	Kimber, P. 1985. CALM file 030072F4130
Varanus	Lowendal Islands	Beach Stone-curlew		1	Gardner, J. & Robinson, T. November 1990
Varanus	Lowendal Islands	Bridled Tern	2-10		Morris, K.D. 1983-1991, collated field notes
Varanus	Lowendal Islands	Bridled Tern		8	Prince, R.I.T. January 1990.
Varanus	Lowendal Islands	Caspian Tern		1	Morris, K.D. 1983-1991, collated field notes
Varanus	Lowendal Islands	Caspian Tern			Harriet Oil Field, Annual Report, June 1986
Varanus	Lowendal Islands	Crested Tern		20	Morris, K.D. 1983-1991, collated field notes

ISLAND	GROUP	BIRD_NAME	ESTIMATE	NUMBER	REFTXT
Varanus	Lowendal Islands	Osprey		3	Morris, K.D. July 1987
Varanus	Lowendal Islands	Osprey		1	Harriet Oil Field, Annual Report, June 1986
Varanus	Lowendal Islands	Osprey	1	1	Morris, K.D. 1983-1991, collated field notes
Varanus	Lowendal Islands	Osprey		2	Morris, K.D. 1983-1991, collated field notes
Varanus	Lowendal Islands	Osprey	1	1	Morris, K.D. 1983-1991, collated field notes
Varanus	Lowendal Islands	Osprey		1	Morris, K.D. 1983-1991, collated field notes
Varanus	Lowendal Islands	Osprey	1	2	Morris, K.D. 1983-1991, collated field notes
Varanus	Lowendal Islands	Osprey	no estimate		Burbidge, A.A. February 1985, FNB AAB 5
Varanus	Lowendal Islands	Osprey		1	Gardner, J. & Robinson, T. November 1990
Varanus	Lowendal Islands	Pied Cormorant		ca 100	Morris, K.D. 1983-1991, collated field notes
Varanus	Lowendal Islands	Pied Cormorant		70	Burbidge, A.A. February 1985, FNB AAB 5
Varanus	Lowendal Islands	Pied Oystercatcher		1	Morris, K.D. 1983-1991, collated field notes
Varanus	Lowendal Islands	Pied Oystercatcher		1	Gardner, J. & Robinson, T. November 1990
Varanus	Lowendal Islands	Roseate Tern	no estimate		Morris, K.D. 1983-1991, collated field notes
Varanus	Lowendal Islands	Wedge-tailed Shearwater	no estimate		Morris, K.D. 1983-1991, collated field notes
Varanus	Lowendal Islands	Wedge-tailed Shearwater			Morris, K.D. 1983-1991, collated field notes
Varanus	Lowendal Islands	Wedge-tailed Shearwater	no estimate		Burbidge, A.A. February 1985, FNB AAB 5
Varanus	Lowendal Islands	Wedge-tailed Shearwater	no estimate		Harriet Oil Field, Annual Report, June 1986
Varanus	Lowendal Islands	Wedge-tailed Shearwater	101-500		Gardner, J. & Robinson, T. November 1990
Varanus	Lowendal Islands	Wedge-tailed Shearwater		ca 100	Morris, K.D. 1983-1991, collated field notes
Varanus	Lowendal Islands	Wedge-tailed Shearwater	no estimate		Morris, K.D. 1983-1991, collated field notes
Victor (= Eva)	Exmouth Gulf	Crested Tern		ca 600	Stanley, F. April 1997
Walcott	Pilbara	Caspian Tern	11-100		Van Leeuwen, S. & Dunlop, N. May 1991
Walcott	Pilbara	Caspian Tern		36	Dunlop, J.N. & van Leeuwen, S. 1994. Corella 18(4), 122-124
Walcott	Pilbara	Caspian Tern		36	Dunlop, N. 1992. Nickol Bay Naturalists Newsletter, February 1992
Walcott	Pilbara	Crested Tern		<200	Dunlop, J.N. & van Leeuwen, S. 1994. Corella 18(4), 122-124
Walcott	Pilbara	Crested Tern		130	Dunlop, J.N. & van Leeuwen, S. 1994. Corella 18(4), 122-124
Walcott	Pilbara	Crested Tern		1200	Dunlop, N. 1992. Nickol Bay Naturalists Newsletter, February 1992
Walcott	Pilbara	Crested Tern	1,000-10,000		Van Leeuwen, S. & Dunlop, N. May 1991
Walcott	Pilbara	Crested Tern		1200	Dunlop, J.N. & van Leeuwen, S. 1994. Corella 18(4), 122-124
Walcott	Pilbara	Crested Tern	no estimate		Morris, K.D. 1983-1991, collated field notes
Walcott	Pilbara	Osprey		2	Dunlop, N. 1992. Nickol Bay Naturalists Newsletter, February 1992
Walcott	Pilbara	Osprey		2	Dunlop, J.N. & van Leeuwen, S. 1994. Corella 18(4), 122-124
Walcott	Pilbara	Pied Oystercatcher	2-10		Dunlop, N. 1992. Nickol Bay Naturalists Newsletter, February 1992
Walcott	Pilbara	Silver Gull		150-200	Dunlop, J.N. & van Leeuwen, S. 1994. Corella 18(4), 122-124
Walcott	Pilbara	Silver Gull		10	Dunlop, J.N. & van Leeuwen, S. 1994. Corella 18(4), 122-124
Walcott	Pilbara	Silver Gull		10	Dunlop, N. 1992. Nickol Bay Naturalists Newsletter, February 1992
Walcott	Pilbara	Sooty Oystercatcher		1	Dunlop, N. 1992. Nickol Bay Naturalists Newsletter, February 1992
Walcott	Pilbara	Sooty Oystercatcher			Dunlop, J.N. & van Leeuwen, S. 1994. Corella 18(4), 122-124
Waratah	Montebello Islands	Roseate Tern		4-5000	Fuller, P.J. and Burbidge, A.A. May-June 1999
Warn	Bonaparte	Bridled Tern	no estimate		Serventy, D.L., Serventy, V.N & Warham, J. 1971. "Handbook of Australian Seabirds". A.H. and A.W. Reed, Adelaide
Webb	Lancelin - Dongara	Caspian Tern		1	Fuller,P.J. (unpublished - Lancelin-Dongara islands survey)
Webb	Lancelin - Dongara	Caspian Tern			Ford, J.R. Emu 64, 129-144 & 181-203
Webb	Lancelin - Dongara	Fairy Tern			Fuller,P.J. (unpublished - Lancelin-Dongara islands survey)
Webb	Lancelin - Dongara	Fairy Tern	11-100		Fuller, P.J. January/February 1991
	Lancelin - Dongara	Little Pied Cormorant			Fuller,P.J. (unpublished - Lancelin-Dongara islands survey)
Webb	Lancelin - Dongara	Little Pied Cormorant			Ford, J.R. Emu 64, 129-144 & 181-203
	Lancelin - Dongara	Osprey			Fuller,P.J. (unpublished - Lancelin-Dongara islands survey)
Webb	Lancelin - Dongara	Osprey			Fuller, P.J. January/February 1991
Webb	Lancelin - Dongara	Pied Cormorant	no estimate		Ford, J.R. Emu 64, 129-144 & 181-203

ISLAND	GROUP	BIRD_NAME	ESTIMATE	NUMBER	REFTXT
Webb	Lancelin - Dongara	Pied Cormorant	no estimate		Fuller,P.J. (unpublished - Lancelin-Dongara islands survey)
Webb	Lancelin - Dongara	Silver Gull	2-10		Ford, J.R. Emu 64, 129-144 & 181-203
Webb	Lancelin - Dongara	Silver Gull	no estimate		Fuller,P.J. (unpublished - Lancelin-Dongara islands survey)
Wedge	Lancelin - Dongara	Osprey		1	Fuller,P.J. (unpublished - Lancelin-Dongara islands survey)
Wedge	Lancelin - Dongara	Osprey		1	Ford, J.R. Èmu 64, 129-144 & 181-203
Wedge	Lancelin - Dongara	Osprey		1	Fuller, P.J. & Rolfe, J.K. 15-18 March 1993
Wedge	Lancelin - Dongara	Pacific Gull	no estimate		Fuller,P.J. (unpublished - Lancelin-Dongara islands survey)
Wedge	Lancelin - Dongara	Pied Cormorant		12	Fuller, P.J. & Rolfe, J.K. 15-18 March 1993
Wedge	Lancelin - Dongara	Pied Oystercatcher		1	Fuller,P.J. (unpublished - Lancelin-Dongara islands survey)
Wedge	Lancelin - Dongara	Wedge-tailed Shearwater		zero	Fuller, P.J. & Rolfe, J.K. 15-18 March 1993
Wedge	Lancelin - Dongara	Wedge-tailed Shearwater	11-100		Ford, J.R. Emu 64, 129-144 & 181-203
Wedge	Lancelin - Dongara	Wedge-tailed Shearwater			Serventy, D.L., Serventy, V.N & Warham, J. 1971. "Handbook of Australian Seabirds". A.H. and A.W. Reed, Adelaide
Weld	Pilbara	Beach Stone-curlew	no estimate		Storr, G.M. 1984. Birds of the Pilbara region. Rec. West, Aust. Mus. Suppl. No. 16
Weld	Pilbara	Caspian Tern	no estimate		Beeck, N. July 1972
Weld	Pilbara	Caspian Tern	no estimate		Storr, G.M. 1984. Birds of the Pilbara region. Rec. West. Aust. Mus. Suppl. No. 16
West	Mary Anne		no estimate		Tingay, A. & Tingay, S.R. n.d. South Pepper - North Herald Oil Field Project
West Lewis	Dampier Archipelago	Beach Stone-curlew	no estimate		Storr, G.N. 1984. Birds of the Pilbara region. Rec. West, Aust. Mus. Suppl. No. 16
West Lewis	Dampier Archipelago	Brahminy Kite		1	RAOU-NRS Perry, K.D. 1977-81
West Lewis	Dampier Archipelago	Osprey	no estimate		Storr, G.M. 1984. Birds of the Pilbara region. Rec. West, Aust. Mus. Suppl. No. 16
West Lewis	Dampier Archipelago	Osprey		1	RAOU-NRS Perry, D. 1976-77
West Lewis	Dampier Archipelago	Osprey		1	RAOU-NRS Perry, K.D. 1977-81
West Rock (Carnac)	Perth	Pied Cormorant	no estimate		Abbott, I. 1977. West. Aust. Nat. 13, 196-198
West Rock (Carnac)	Perth	Silver Gull	no estimate		Storr, G.M. & Johnstone, R.E. 1988. Birds of the Swan Coastal Plain. Rec.West. Aust. Mus. Suppl. No. 28
Westall (= Combe)	Archipelago of the Recherche		no estimate		Serventy, D.L., Serventy, V.N & Warham, J. 1971. "Handbook of Australian Seabirds". A.H. and A.W. Reed, Adelaide
Westall (= Combe)	Archipelago of the Recherche		no estimate		Serventy, D.L., Serventy, V.N & Warham, J. 1971. "Handbook of Australian Seabirds". A.H. and A.W. Reed, Adelaide
Westall (= Combe)	Archipelago of the Recherche		no estimate		Serventy, D.L., Serventy, V.N & Warham, J. 1971. "Handbook of Australian Seabirds". A.H. and A.W. Reed, Adelaide
White (Shark Bay)	Shark Bay	Bridled Tern	no estimate		Morris, K.D. September 1989
White (Shark Bay)	Shark Bay	Bridled Tern	no estimate		Morris, K.D. 1983-1991, collated field notes
White (Shark Bay)	Shark Bay	Bridled Tern	no estimate		Serventy, D.L., Serventy, V.N & Warham, J. 1971. "Handbook of Australian Seabirds". A.H. and A.W. Reed, Adelaide
White (Shark Bay)	Shark Bay	Caspian Tern		1	Morris, K.D. September 1989
White (Shark Bay)	Shark Bay	Caspian Tern		1	Burbidge, A.A. & Fuller, P.J. September 1997
White (Shark Bay)	Shark Bay	Crested Tern	no estimate		Morris, K.D. September 1989
White (Shark Bay)	Shark Bay	Crested Tern	no estimate		Morris, K.D. 1983-1991, collated field notes
White (Shark Bay)	Shark Bay	Osprey		1	Burbidge, A.A. & Fuller, P.J. September 1997
White (Shark Bay)	Shark Bay	Osprey		1	Morris, K.D. September 1989
White (Shark Bay)	Shark Bay	Osprey		1	Fuller, P.J. and Burbidge, A.A., May 1997
White (Shark Bay)	Shark Bay	Osprey	no estimate		Morris, K.D. 1983-1991, collated field notes
White (Shark Bay)	Shark Bay	Pied Cormorant	no estimate		Morris, K.D. 1983-1991, collated field notes
White (Shark Bay)	Shark Bay	Silver Gull		ca 125	Fuller, P.J. and Burbidge, A.A., May 1997
White (Shark Bay)	Shark Bay	Silver Gull	no estimate		Morris, K.D. 1983-1991, collated field notes
White (Shark Bay)	Shark Bay	Silver Gull	2-10		Burbidge, A.A. & Fuller, P.J. September 1997
White (Shark Bay)	Shark Bay	Silver Gull	-	7	Morris, K.D. September 1989
Whitlock	Lancelin - Dongara	Bridled Tern	11-100		Ford, J.R. Emu 64, 129-144 & 181-203
Whitlock	Lancelin - Dongara	Bridled Tern	no estimate		Fuller, P.J. (unpublished - Lancelin-Dongara islands survey)
Whitlock	Lancelin - Dongara	Fairy Tern		150	Ford, J.R. 1977. West, Aust, Nat. 14, 53
Whitlock	Lancelin - Dongara	Osprey	1	1	Fuller, P.J. (unpublished - Lancelin-Dongara islands survey)
Whitlock	Lancelin - Dongara	Osprey		1	Ford, J.R. Emu 64, 129-144 & 181-203
Whitlock	Lancelin - Dongara	Pacific Gull	no estimate		Fuller, P.J. (unpublished - Lancelin-Dongara islands survey)
Whitlock	Lancelin - Dongara	Pied Oystercatcher		1	Fuller, P.J. (unpublished - Lancelin-Dongara islands survey)
Whitlock	Lancelin - Dongara	Wedge-tailed Shearwater	no estimate	1	Fuller, P. J. (unpublished - Lancelin-Dongara islands survey)
	Bongara				

ISLAND	GROUP	BIRD NAME	ESTIMATE	NUMBER	REFTXT
Whitlock	Lancelin - Dongara	Wedge-tailed Shearwater			Ford, J.R. Emu 64, 129-144 & 181-203
Whitlock	Lancelin - Dongara	Wedge-tailed Shearwater		600-700	Fuller, P.J., Burbidge, A.A. & Start, A.N. April 1998
Whitlock	Lancelin - Dongara	White-bellied Sea-Eagle			Ford, J.R. Emu 64, 129-144 & 181-203
Whitlock	Lancelin - Dongara	White-bellied Sea-Eagle		1	Fuller, P.J. (unpublished - Lancelin-Dongara islands survey)
Whitlock	Lancelin - Dongara	White-faced Storm-Petrel	no estimate		Fuller, P.J. (unpublished - Lancelin-Dongara islands survey)
Whitlock	Lancelin - Dongara	White-faced Storm-Petrel			Ford, J.R. Emu 64, 129-144 & 181-203
Whittell	Lancelin - Dongara	Bridled Tern	11-100		Ford, J.R. Emu 64, 129-144 & 181-203
Whittell	Lancelin - Dongara	Bridled Tern	no estimate		Fuller, P.J. (unpublished - Lancelin-Dongara islands survey)
Whittell	Lancelin - Dongara	Eastern Reef Egret		1	Fuller, P.J. (unpublished - Lancelin-Dongara islands survey)
Whittell	Lancelin - Dongara	Eastern Reef Egret		2	Ford, J.R. Emu 64, 129-144 & 181-203
Whittell	Lancelin - Dongara	Little Shearwater	no estimate		Ford, J.R. Emu 64, 129-144 & 181-203
Whittell	Lancelin - Dongara	Little Shearwater	no estimate		Fuller,P.J. (unpublished - Lancelin-Dongara islands survey)
Whittell	Lancelin - Dongara	Osprey		1	Ford, J.R. Emu 64, 129-144 & 181-203
Whittell	Lancelin - Dongara	Osprey	no estimate		Fuller,P.J. (unpublished - Lancelin-Dongara islands survey)
Whittell	Lancelin - Dongara	Pacific Gull	no estimate		Fuller,P.J. (unpublished - Lancelin-Dongara islands survey)
Whittell	Lancelin - Dongara	Pied Cormorant	no estimate		Fuller,P.J. (unpublished - Lancelin-Dongara islands survey)
Whittell	Lancelin - Dongara	Pied Cormorant	101-500		Ford, J.R. Emu 64, 129-144 & 181-203
Whittell	Lancelin - Dongara	Roseate Tern	no estimate		Dunlop, J.N. & Wooller, R.D. 1990. Corella 14, 107-112
Whittell	Lancelin - Dongara	Roseate Tern	101-500		Fuller,P.J. (unpublished - Lancelin-Dongara islands survey)
Whittell	Lancelin - Dongara	Silver Gull	2-10		Ford, J.R. Emu 64, 129-144 & 181-203
Whittell	Lancelin - Dongara	Silver Gull	2-10		Fuller,P.J. (unpublished - Lancelin-Dongara islands survey)
Whittell	Lancelin - Dongara	Wedge-tailed Shearwater	no estimate		Ford, J.R. Emu 64, 129-144 & 181-203
Whittell	Lancelin - Dongara	Wedge-tailed Shearwater	no estimate		Fuller,P.J. (unpublished - Lancelin-Dongara islands survey)
Wickham (= Stanley)	Archipelago of the Recherche	Cape Barren Goose		1	Haberley, B. June 1990
Wickham (= Stanley)	Archipelago of the Recherche	Caspian Tern		1	Lane, S.G. 1984. Corella 8, 64-66, 69-70, 121-122
Wickham (= Stanley)	Archipelago of the Recherche	Flesh-footed Shearwater	1,000-10,000		Lane, S.G. 1984. Corella 8, 64-66, 69-70, 121-122
Wickham (= Stanley)	Archipelago of the Recherche	Flesh-footed Shearwater	no estimate		Serventy, D.L., Serventy, V.N & Warham, J. 1971. "Handbook of Australian Seabirds". A.H. and A.W. Reed, Adelaide
Wickham (= Stanley)	Archipelago of the Recherche	Little Penguin	11-100		Lane, S.G. 1984. Corella 8, 64-66, 69-70, 121-122
Wickham (= Stanley)	Archipelago of the Recherche	Pacific Gull		2	Lane, S.G. 1984. Corella 8, 64-66, 69-70, 121-122
Wickham (= Stanley)	Archipelago of the Recherche	Silver Gull	2-10		Lane, S.G. 1984. Corella 8, 64-66, 69-70, 121-122
Wickham (= Stanley)	Archipelago of the Recherche	Sooty Oystercatcher		2	Lane, S.G. 1984. Corella 8, 64-66, 69-70, 121-122
Wilds	Shark Bay	Caspian Tern		1	Burbidge, A.A. & Fuller, P.J. September 1997
Wilds	Shark Bay	Osprey		1	Burbidge, A.A. & Fuller, P.J. September 1997
Wilds	Shark Bay	Osprey			Fuller, P.J. and Burbidge, A.A., May 1997
Wilds	Shark Bay	Pied Cormorant	101-500		Morris, K.D. September 1989
Wilds	Shark Bay	Pied Cormorant	no estimate		Serventy, D.L., Serventy, V.N & Warham, J. 1971. "Handbook of Australian Seabirds". A.H. and A.W. Reed, Adelaide
Wilds	Shark Bay	Pied Cormorant	no estimate		Morris, K.D. 1983-1991, collated field notes
Wilds	Shark Bay	Pied Oystercatcher			Burbidge, A.A. & Fuller, P.J. September 1997
Wilds	Shark Bay	Silver Gull			Fuller, P.J. and Burbidge, A.A., May 1997
Wilds	Shark Bay	Silver Gull	no estimate		Morris, K.D. September 1989
Wilds	Shark Bay	Silver Gull	no estimate		Burbidge, A.A. & Fuller, P.J. September 1997
Wilds	Shark Bay	Silver Gull	2-10		Burbidge, A.A. & Fuller, P.J. September 1997
Wilds (islet to South West)	Shark Bay	Pacific Gull			Fuller, P.J. and Burbidge, A.A., May 1997
Wilds (islet to South West)	Shark Bay	Silver Gull			Fuller, P.J. and Burbidge, A.A., May 1997
Wilds (islet to South)	Shark Bay	Crested Tern			Fuller, P.J. and Burbidge, A.A., May 1997
Wilds (islet to South)	Shark Bay	Osprey			Burbidge, A.A. & Fuller, P.J. September 1997
Wilds (islet to South)	Shark Bay	Osprey			Fuller, P.J. and Burbidge, A.A., May 1997
Wilds (islet to South)	Shark Bay	Pacific Gull			Burbidge, A.A. & Fuller, P.J. September 1997
Wilds (islet to South)	Shark Bay	Silver Gull			Fuller, P.J. and Burbidge, A.A., May 1997
Wilds (islets to West, South)	Shark Bay	Caspian Tern		1	Burbidge, A.A. & Fuller, P.J. September 1997

ISLAND	GROUP	BIRD_NAME	ESTIMATE	NUMBER	REFTXT
Wilds (islets to West, South)	Shark Bay	Eastern Reef Egret		1	Burbidge, A.A. & Fuller, P.J. September 1997
Wilds (islets to West, South)	Shark Bay	Osprey		1	Burbidge, A.A. & Fuller, P.J. September 1997
Wilds (islets to West, South)	Shark Bay	Pied Cormorant		50	Morris, K.D. September 1989
Wilds (islets to West, South)	Shark Bay	Silver Gull		20	Morris, K.D. September 1989
Wilds (islets to West, South)	Shark Bay	Silver Gull	2-10		Burbidge, A.A. & Fuller, P.J. September 1997
Wilds (islets to West, South)	Shark Bay	Silver Gull	11-100		Morris, K.D. September 1989
Woody	Archipelago of the Recherche	Flesh-footed Shearwater			Lane, S.G. 1984. Corella 8, 64-66
Woody	Archipelago of the Recherche	Flesh-footed Shearwater	no estimate		Serventy, D.L., Serventy, V.N & Warham, J. 1971. "Handbook of Australian Seabirds". A.H. and A.W. Reed, Adelaide
Woody	Archipelago of the Recherche	Flesh-footed Shearwater	no estimate		Abbott, I. 1978. J. Roy. Soc. West. Aust. 60, 115-128
Woody	Archipelago of the Recherche	Little Penguin	no estimate		Abbott, I. 1981. Corella 5, 60-61
Woody	Archipelago of the Recherche	Pacific Gull	no estimate		Serventy, D.L., Serventy, V.N & Warham, J. 1971. "Handbook of Australian Seabirds". A.H. and A.W. Reed, Adelaide
Woody	Archipelago of the Recherche	Pacific Gull		1	Abbott, I. 1981. Corella 5, 60-61
Woody	Archipelago of the Recherche	White-faced Storm-Petrel	no estimate		Serventy, D.L., Serventy, V.N & Warham, J. 1971. "Handbook of Australian Seabirds". A.H. and A.W. Reed, Adelaide
Woody	Archipelago of the Recherche	White-faced Storm-Petrel		4	Lane, S.G. 1984. Corella 8, 64-66
Woody	Archipelago of the Recherche	White-faced Storm-Petrel	no estimate		Abbott, I. 1978. J. Roy. Soc. West. Aust. 60, 115-128
Woody	Archipelago of the Recherche	White-faced Storm-Petrel		7	Abbott, I. 1981. Corella 5, 60-61
Y	Exmouth Gulf	Crested Tern		2000+	Start, A.N. and Fuller, P.J. 1989, 1990 and 1993
Y	Exmouth Gulf	Lesser Crested Tern		20+	Start, A.N. and Fuller, P.J. 1989, 1990 and 1993
Y	Exmouth Gulf	Osprey		1	Tyson, D. 1993. Wingspan No. 9, pp 1-2
Y	Exmouth Gulf	Silver Gull		300-500	Fitzhardinge, J. & Fitzhardinge, B. September - October 1992
Y	Exmouth Gulf	Silver Gull		400+	Start, A.N. and Fuller, P.J. 1989, 1990 and 1993

LOCATION_CODE	PLACE_NAME	ROOKERY	DATUM_CODE	LATITUDE	LONGITUDE	COMMENTS
						WAMTP - Aer Ent flight 9 Dec 1987: Slide #32_33. Perimeter - all
Browse Island	Browse I - general	Y		-14.1086	123.5484	
Lacepede Islands	West Island	Y		-16.8529381		WAMTP. Predominantly N side - mid & on to E end
Lacepede Islands	Middle Island	Y		-16.8538586		WAMTP. Predominantly N side - NW section
Montebello Islands	Trimouille I	Y		-20.3892401	115.5630379	WAMTP
Dampier Archipelago	Legendre Island - general	Y		-20.4105992	116.932207	WAMTP
Rosemary Island	Bch1 NW coast	Y		-20.4563112	116.6010207	WAMTP
Rosemary Island	Chookie Bay (N)	Y		-20.4575474	116.604332	WAMTP
Rosemary Island	Bch2 NW coast	Y		-20.4582244	116.5983275	WAMTP
Rosemary Island	Bch3 NW coast	Y		-20.4607557	116.595443	WAMTP
Rosemary Island	Bch4 NW coast	Y		-20.4634784	116.5924849	WAMTP
Dampier Archipelago	Delambre I - general	Y		-20.4647123	117.0751904	WAMTP. Perimeter - all round
Montebello Islands	Hermite Island - Wilsons beach	Y		-20.464877	115.5210142	WAMTP & Apache: Kellie Pendoley
Rosemary Island	Bch5 NW coast	Y		-20.4656859	116.5910426	WAMTP
Rosemary Island	Chookie Bay (W)	Y		-20.4660538	116.6051268	WAMTP
Rosemary Island	Chookie Bay (gen)	Y		-20.4675045	116.6065945	WAMTP
Rosemary Island	Bch6 NW coast	Y		-20.4685018	116.5886143	WAMTP
Rosemary Island	Chookie Bay (E)	Y		-20.4689531	116.6074962	WAMTP
Rosemary Island	Bch7 NW coast	Y		-20.4763835	116.584172	WAMTP
Rosemary Island	Norbill Bay	Y		-20.4764824	116.6140166	WAMTP
Rosemary Island	Bch8, =NW coast ?far 7	Y		-20.4844914	116.5706705	WAMTP. Incomplete field notes
Dampier Archipelago	Malus Island complex	Y		-20.5185074	116.6713669	WAMTP
Dampier Archipelago	Enderby Island - general	Y		-20.6010658	116.5235479	WAMTP
Lowendal Islands	Parakeelya I - E end	Y		-20.6313816	115.5251445	WAMTP & Apache: Kellie Pendoley
Lowendal Islands	Beacon I - general	Y		-20.6344974	115.5712449	WAMTP & Apache: Kellie Pendoley
Lowendal Islands	Bridled I - NW beach	Y		-20.6361106	115.5574874	WAMTP & Apache: Kellie Pendoley
Varanus Island	Cooks Beach	Y		-20.6426541	115.5672097	WAMTP
Varanus Island	Tanny's Beach	Y		-20.6494416	115.5739711	WAMTP
Varanus Island	Pipeline Beach	Y		-20.6500315	115.5784471	WAMTP
Varanus Island	Mangrove Beach	Y		-20.651957	115.5756481	WAMTP
Varanus Island	N Mangrove Beach	Y		-20.6524652	115.5760038	WAMTP
Varanus Island	S Mangrove Beach	Y		-20.6539388	115.575521	
Varanus Island	Amenity Beach	Y		-20.6555102	115.5788829	WAMTP
Varanus Island	Harriet Beach	Y		-20.6573156	115.5792564	WAMTP
Varanus Island	Anderson Beach	Y		-20.6588461	115.5807325	WAMTP
Lowendal Islands	Abutilon I - NE beach	Y		-20.6652424	115.5815358	WAMTP & Apache: Kellie Pendoley
Barrow Island	Tortuga Beach (KP)	Y		-20.666		K Pendoley defined
Barrow Island	Ti Tree	Y			115.4437984	
Barrow Island	Surf Point	Y		-20.6808148	115.4687071	WAMTP
Barrow Island	White's Beach	Y		-20.6998433	115.412656	WAMTP

LOCATION_CODE	PLACE_NAME	ROOKERY	DATUM_CODE	LATITUDE	LONGITUDE	COMMENTS
Barrow Island	Obe's Beach	Y		-20.7056694	115.4056426	WAMTP
Barrow Island	Flacourt Bay	Y		-20.7464341	115.3765791	WAMTP
Barrow Island	John Wayne Beach	Y		-20.7587728	115.3550807	WAMTP
Barrow Island	Mushroom Beach (KP)	Y		-20.771	115.468	K Pendoley defined
Barrow Island	Turtle Bay	Y		-20.7711332	115.3525528	WAMTP
Barrow Island	Terminal Beach	Y	GDA94	-20.7850876		K Pendoley defined
Barrow Island	Bivalve Beach	Y	GDA94	-20.7921024		K Pendoley defined
Barrow Island	Yacht Club N beach (KP)	Y	GDA94			K Pendoley YC North section - Camp Creek to Airport Creek
Barrow Island	Yacht Club Beach (All)	Y				WAMTP. Includes K Pendoley YC North & South sections
Barrow Island	Yacht Club S beach (KP)	Y	GDA94	-20.8196361	115.4480707	K Pendoley YC South section - Camp to Camp Creek
Barrow Island	A07 Beach (KP)	Y		-20.8465		K Pendoley defined
Barrow Island	Eagle Nest	Y		-20.8657307	115.3082101	WAMTP
Airlie Island	W Reefy beach	Y		-21.321141	115.1652277	Apache: Kellie Pendoley
Airlie Island	Black Tip Bay	Y				Apache: Kellie Pendoley
Airlie Island	E Lighthouse beach	Y		-21.3248042	115.1689989	Check Kellie Pendoley - ground truth observations?
Thevenard Island	North side Beach	Y		-21.4539909	115.0158686	WAMTP
Thevenard Island	East end Beach	Y		-21.4601542	115.0241045	WAMTP
Muiron Islands	N Muiron I, East Bch	Y		-21.6462198	114.3738864	WAMTP
Muiron Islands	Sth M I, NW Cove 1	Y		-21.6592634	114.3493208	WAMTP
Muiron Islands	Sth M I, NW Cove 2	Y		-21.6596791	114.3473079	WAMTP
Muiron Islands	Sth M I, NW Cove 3	Y		-21.6616264	114.3441791	WAMTP
Muiron Islands	Sth M I, NW Cove 4	Y			114.3423631	
Muiron Islands	Sth M I, NW Cove 5	Y		-21.6650615	114.3410722	WAMTP
Muiron Islands	Sth M I, North Bch	Y		-21.665144	114.3500233	WAMTP
Muiron Islands	Sth M I, NW Cove 6	Y		-21.6668195	114.339186	WAMTP
Muiron Islands	Sth M I, NW Cove 7	Y		-21.6677872	114.3378866	WAMTP
Muiron Islands	Sth M I, NW Cove 8	Y		-21.6681414	114.3371185	WAMTP
Muiron Islands	Sth M I, East Bch	Y		-21.6696046	114.3475249	WAMTP
Muiron Islands	Sth M I, W side unspec beach	Y		-21.6751969	114.331334	WAMTP. Incomplete field notes
Muiron Islands	Sth M I, Long Bch - W side	Y		-21.6789581	114.3271732	WAMTP & Astron
Dorre Island	Dorre Island - Low Point beach	Y		-25.0664026	113.0904838	WAMTP: Paul Donda [donda@wn.com.au] email
Airlie Island	North Spit	Y				Apache: Kellie Pendoley
Dampier Archipelago	East Lewis I area	?				Recovery point. Feeding ground
Muiron Islands	Sth M I, NE corner unspec beach	Y				WAMTP. Incomplete field notes
Rosemary Island	NW coast: beach unspec	Y				WAMTP. Incomplete field notes
Rosemary Island	SE coast: beach unspec	Y				WAMTP: Warren Richards family records
Varanus Island	Cliff Beach	Y				WAMTP

Island, group	Reference
isiana, group	(1952-1954) The Archipelago of the Recherche 1 v. (various pagings) : ill., maps Australian Geographical Society,
Archipelago of the Recherche	Melbourne
Archipelago of the Recherche	(1976) Potoroo search : a continuing saga In: Swans Vol. 6 (1976) p. 38 : ill. (1976) Submission by the Esperance Shire Council to the Environmental Protection Authority [11], 6 leaves : maps
Archipelago of the Recherche	Shire of Esperance Council, [Esperance, W.A.] (1981) Botanical studies on Middle Island, Recherche Archipelago, Western Australia / J.M. Brown [et al.] In:
Archipelago of the Recherche	Abstracts: XIII International Botanical Congress, Sydney, Australia, 21-28 August, 1981 p. 265 Australian Academy of Science, Canberra
Archipelago of the Recherche	(1982) Biological survey to Salisbury Island In: Swans Vol. 12 (1982) p. 3-7 : col. ill., 1 map
Archipelago of the Recherche	(1982) The wildlife of Salisbury Island, Archipelago of the Recherche, Western Australia / by A.A. Burbidge [et al.] [48] leaves : col. ill. Dept. of Fisheries & Wildlife, Perth
	(1991) Navigation (marine casualty) regulations report under regulation 8 grounding of the Panama registered ship
Archipelago of the Recherche	Sanko Harvest in the Recherche Archipelago off Esperance, Western Australia on 14 February 1991/ [Department of Transport and Communications] v, [27] leaves : map Dept. of Transport & Communications, [Perth?]
Archipelago of the Recherche	(1993) How many geese are enough? / by Andrew Burbidge [et al.] In: Landscope Vol. 9, no. 1 (1993) p. 28- 33 : col. ill.
Archipelago of the Recherche	(1993) Report on a survey of the Recherche Cape Barren goose, April 1993 : final report to Australian Nature Conservation Agency, under consultancy agreement no. 372 / by Andrew Burbidge [et al.] 13 p. Dept. of Conservation & Land Management, [Woodvale, W.A.]
· •	(1995) Size of the Cape Barren goose population in Western Australia / S.A. Halse [et al.] In: Emu Vol. 95
Archipelago of the Recherche	(1995) p. 77-83 : 1 map (2000) Aquaculture plan for the Recherche Archipelago / Fisheries Western Australia xi, 122 p. : col. maps
Archipelago of the Recherche	
	(2001) Ecological notes on crowned snakes Elapognathus coronatus from the Archipelago of the Recherche in
Archipelago of the Recherche Archipelago of the Recherche	southwestern Australia / D. Pearson [et al.] In: Australian zoologist Vol. 31 (2001) p. 610-617 (2004) Fire in the arc / by David Pearson [et al.] In: Landscope Vol. 20, no. 1 (2004) p. 10-17 : col. ill.
Archipelago of the Recherche	[Black Jack Anderson - articles on the American negro who was Western Australia's only pirate] 1959-1992.
Archipelago of the Recherche	Weekend mail, 13 June 1959, p.6. The West Australian, 20 July 1974, p.21 ABBOTT, IAN (1978) An ecological reconnaissance of four islands in the Archipelago of the Recherche, Western
Archipelago of the Recherche	Australia / by Ian Abbott and Robert Black In: Journal of the Royal Society of Western Australia Vol. 60 (1978) p.
Archipelago of the Recherche	ABBOTT, IAN (1981) Mondrain Island, Archipelago of the Recherche, Western Australia : seabird islands In:
Archipelago of the Recherche	Corella Vol. 5 (1981) p. 60-61 ABBOTT, IAN (1981) Woody Island, Archipelago of the Recherche, Western Australia : seabird islands In: Corella.
Archipelago of the Recherche	
	30/5/1959-25/6/1959 : also an extract of account of life on Middle Island, Recherche Archipelago c1899- 1900
Archipelago of the Recherche	25 leaves [A. Thomas?], [Perth?] Andrews, Thomas Clarence, b. 1872. (19??). Correspondence with Athol Thomas (Weekend mail), 30 May 1959-
Archipelago of the Recherche	25 June 1959. 3rd FI, Battye Microfilm ACC 802A BAGLIN, DOUGLASS (1972) Islands of Australia / Douglass Baglin and Barbara Mullins 2nd ed. 144 p. : col. ill.,
Archipelago of the Recherche	maps Ure Smith, Sydney
	BAMBER, ROGER N. (2005) Pycnogonids (Arthropoda: Pycnogonida) from the Recherche Archipelago, Esperance, Western Australia, Australia / Roger N. Bamber In: Proceedings of the twelfth International Marine Biological Workshop : the marine flora and fauna of Esperance, Western Australia : held in Esperance from 3 to 21 February 2003. Volume 2 / edited by Fred E. Wells, Diana I. Walker and Gary A. Kendrick p. 325-341 Western
Archipelago of the Recherche	Australian Museum, Perth
Archipelago of the Recherche	BANCROFT, K. P. (2001) Establishing a marine protected area in the Recherche Archipelago region. Year 1, physical and biological requirements : Marine Reserve Implementation, W.A. south coast : a collaborative project between the Department of Conservation and Land Management's Marine Conservation Branch and South Coast Regional Office / prepared by K.P. Bancroft Review of the climate and physical oceanography of the Recherché Archipelago and adjacent waters / Jonathon van Hazel, Charitha Pattiaratchi and Nick D'Adamo ii, 162 p. : col. maps + 1 CD-ROM Dept. of Conservation & Land Management, Marine Conservation Branch, Fremantle, W.A.
Archipelago of the Recherche	<ul> <li>BANCROFT, K. P. (2002) Establishing a marine protected area in the Recherche Archipelago region. Year 1, the physical and biological information requirements : Marine Reserve Implementation, W.A. south coast &amp; Eucla : a collaborative project between the Department of Conservation and Land Management's Marine Conservation</li> <li>Branch and Esperance District Office / prepared by K.P. Bancroft iv, 196 p. : col. maps + 1 CD-ROM Dept. of Conservation &amp; Land Management, Marine Conservation Branch, Fremantle, W.A.</li> <li>BANCROFT, K. P. (2002) Marine wildlife distribution in the Recherche Archipelago region (Stokes Inlet to Israelite Bay) : Marine Reserve Implementation, W.A. south coast / prepared by K.P. Bancroft, J.A. Davidson and B.J.</li> </ul>
Archipelago of the Recherche	Lamb iv, 36 p. : col. maps + 1 CD-ROM Dept. of Conservation & Land Management, Marine Conservation Branch, Fremantle, W.A.
Archipelago of the Recherche	BASSET HULL, A. F. (1922) A visit to the archipelago of the Recherche S.W. Australia / by A.F. Basset Hull In: Emu Vol. 21 (1922) p. 277-289
· *	Bindon, Peter. (1996). Report on a visit to Middle Island Recherche Archipelago, February, 1996. Western Australian Museum. Anthropology Dept.
Archipelago of the Recherche	המשמותו ואמשפעווו. הוועווטףטוטעץ שפףו.

Island, group Archipelago of the Recherche Archipelago of the Recherche	
· · ·	Reference BURBIDGE, A. A. (1980) Recherche Archipelago / A.A. Burbidge Reprinted from: Fisheries Research Seminar,
Archipelago of the Recherche	Esperance, April 16 : summary of addresses (1980) p. 1
	Burbidge, Andrew, Bernie Haberley, Stuart Halse, Jim Lane and Grant Pearson (1993). How many geese are enough? Landscope 9(1), 27-33.
Archipelago of the Recherche	COCHRANE, ANNE (2005) Voyage to the Bay of Isles / by Anne Cochrane and Brent Barrett In: Landscope Vol. 20, no. 4 (2005) p. 32-39 : col. ill.
	DAW, A. K. (1982) Birds of Canning Island, Archipelago of the Recherche, Western Australia / A.K. Daw In:
Archipelago of the Recherche	Western Australian naturalist Vol. 15 (1982) p. 75
Archipelago of the Recherche	DULFER, J. C. (1943) A report on a visit to the islands of the Recherche Archipelago, Western Australia / by J.C.
Archipelago of the Recherche	Dulfer 4 leaves Geological Survey of W.A., Perth
	GOLDBERG, N. A. (2004) Effects of island groups, depth, and exposure to ocean waves on subtidal macroalgal assemblages in the Recherche Archipelago, Western Australia / N.A. Goldberg Reprinted from: Journal of
Archipelago of the Recherche	phycology Vol. 40 (2004) p. 631-641 GOLDBERG, NISSE A. (2005) A catalogue of the marine macroalgae found in the western islands of the
	Recherche Archipelago, Western Australia, with notes on their distribution in relation to island location, depth and exposure to wave energy / Nisse A. Goldberg & Gary A. Kendrick In: Proceedings of the twelfth International Marine Biological Workshop : the marine flora and fauna of Esperance, Western Australia : held in Esperance
	from 3 to 21 February 2003. Volume 1 / edited by Fred E. Wells, Diana I. Walker and Gary A. Kendrick p. 25-89
Archipelago of the Recherche	
Archinelago of the Pecherche	GOLDBERG, NISSE A. (2006) Do surrogates describe patterns in marine macroalgal diversity in the Recherche Archipelago, temperate Australia? / Nisse A. Goldberg, Gary A. Kendrick and Diana I. Walker Reprinted from: Aquatic conservation : marine and freshwater ecosystems Vol. 16 (2006) p. 313-327
Archipelago of the Recherche	GOODSELL, J. (1976) A resource survey of Woody Island, Archipelago of the Recherche / by J. Goodsell, A.
Archipelago of the Recherche	Tingay and S.R. Tingay 31 p. : ill., maps Dept. of Fisheries & Wildlife, Perth Goodsell, J., Tingay, A. and Tingay, S. (1976). A resource survey of Woody Island, Archipelago of the Recherche.
Archipelago of the Recherche	
Archipelago of the Recherche	
	Halse, S.A., Burbidge, A.A., Lane, J.A.K., Haberley, B., Pearson, G.B. and Clarke, A. (1995). Size of the Cape
Archipelago of the Recherche	Barren Goose population in Western Australia. Emu 95, 77-83.
Archipelago of the Recherche	Harvey, Clare. (2001). Archaeologists unravel mysteries of Middle Island. Esperance express, 14 Aug. 2001, p.7 HOPKINS, A. J. M. (1981) Studies on Middle Island in the Recherche Archipelago / by A.J.M. Hopkins In: Swans
Archipelago of the Recherche	Vol. 11 (1981) p. 6-10 : col. ill., 1 map
Archipelago of the Recherche	HOPKINS, A. J. M. Results of research on Middle Island (Recherche Archipelago), 1973-1976
Archipelago of the Recherche	JOHNSTONE, R. E. (1987) Two new breeding islands for short-tailed shearwater (Puffinus tenuirostris) in Archipelago of the Recherche, Western Australia / R.E. Johnstone & L.A. Smith In: Western Australian naturalist
Archipelago of the Recherche	Vol. 16 (1987) p. 188-189
Archipelago of the Recherche	KEIGHERY, G. (1991) Flora of the Recherche Archipelago : the 1991 Australian Geographic Expedition / G. Keighery In: Department of Conservation and Land Management, Western Australia, Research News p. 1-2 KEIGHERY, G. J. (1991) Flora of the Recherche Archipelago : the 1991 Australian Geographic Expedition / Greg
Archipelago of the Recherche	Keighery 8 leaves Dept. of Conservation & Land Management, [Woodvale, W.A.]
Archipelago of the Recherche	KEIGHERY, G. J. (1995) Additions to the flora of the Recherche Archipelago / by Greg Keighery In: Western Australian naturalist Vol. 20 (1995) p. 133-138
Archipelago of the Recherche	LANE, S. G. (1983) Short-tailed shearwater on Figure of Eight Island, Archipelago of Recherche, Western Australia / S.G. Lane In: Emu Vol. 83 (1983) p. 37-38
	LAZAROW, NEIL (2005) Recherche Archipelago socio-economic study : a profile of users of the Recherche
Archipelago of the Recherche	
	LEE, S. (2001) Review of existing ecological information for the proposed Recherche Archipelago marine
	conservation reserve : Marine Reserve Implementation, W.A. south coast & Eucla / prepared by S. Lee & K.P. Bancroft vi, 99 p. : col. maps + 1 CD-ROM Dept. of Conservation & Land Management, Marine Conservation
Archipelago of the Recherche	Branch, Fremantle, W.A.
	MARYAN, B. (1987) Notes on the herpetofauna of Woody Island, Archipelago of the Recherche / B. Maryan & D.
Archipelago of the Recherche	MCDONALD, JERRY N. (2005) Solitary Ascidiacea from shallow waters of the Archipelago of the Recherche, Western Australia / Justin I. McDonald In: Proceedings of the twelfth International Marine Biological Workshop :
	the marine flora and fauna of Esperance, Western Australia : held in Esperance from 3 to 21 February 2003. Volume 2 / edited by Fred E. Wells, Diana I. Walker and Gary A. Kendrick p. 451-461 Western Australian Museum, Perth
Archipelago of the Recherche	

Appendix 5 is a limited	
Island, group	Reference Pearson, D.J. and Kinnear, J.E. (1997). A review of distribution, status and conservation of rock-wallabies in Western Australia, Australia, Mammalogy 10, 137, 152
Archipelago of the Recherche	Western Australia. Australian Mammalogy 19, 137-152. SCOTT, A. (1920) Report by A. Scott, 26 Thomas Street, Perth, 1920 on sealing in the Recherche Archipelago p.
Archipelago of the Recherche	Serventy, D. L. (1947) Notes from the Recherche Archipelago, Western Australia. p. 44-49. 3rd Fl, Battye Stack
	SHAUGHNESSY, P. D. (1994) Surveys of Cape Barren geese, Cereopsis novaehollandiae, in Western Australia,
Archipelago of the Recherche	
Archipelago of the Recherche	SMITH, L. A. (1996) Biogeography of the herpetofauna of the Archipelago of the Recherche, Western Australia / L.A. Smith & R.E. Johnstone In: Journal of the Royal Society of Western Australia Vol. 79 (1996) p. 165-173 Smith, L.A., Johnstone, R.E. and Dell, J. (2005). Vertebrate fauna of the Eastern Group, Archipelago of the
Archipelago of the Recherche	Recherche, Western Australia. Western Australian Naturalist, Vol.24, no.4 TAYLOR, JAN (1990) Australia's southwest and our future / Jan Taylor 176 p. : ill. (chiefly col.) Kangaroo Press,
Archipelago of the Recherche	Kenthurst, N.S.W. The Archipelago of the Recherche. Australian Geographical Society. Expedition to the Archipelago of the
Archipelago of the Recherche	Recherche, Western Australia. Australian Geographical Society reports ; no. 1. THOMSON-DANS, CAROLYN (2003) Researching the Recherche / by Carolyn Thomson-Dans, Gary Kendrick
Archipelago of the Recherche	and Kevin Bancroft In: Landscope Vol. 18, no. 4 (2003) p. 10-17 : col. ill. Thomson-Dans, Carolyn, Kendrick, Gary and Bancroft, Kevin. (2003). Researching the Recherche. Landscope
Archipelago of the Recherche	(Como, W.A), Winter 2003, p. 6-8.
	VAN HAZEL, JONATHAN (2001) Review of the climate and physical oceanography of the Recherché Archipelago and adjacent waters : a report prepared for the Department of Conservation and Land Management of Western Australia / by Jonathon van Hazel, Charitha Pattiaratchi and Nick D'Adamo 42 p. : col. ill., maps University of
Archipelago of the Recherche	W.A., Centre for Water Research, Crawley, W.A. WACE, NIGEL (1973) Yankee maritime activities and the early history of Australia / Nigel Wace and Bessie Lovett
Archipelago of the Recherche	xiv, 131 p. : maps Australian National University, Canberra WATSON, JEANETTE E. (2005) Hydroids of the Archipelago of the Recherche and Esperance, Western Australia
	: annotated list, redescription of species, and description of new species / Jeanette E. Watson In: Proceedings of the twelfth International Marine Biological Workshop : the marine flora and fauna of Esperance, Western Australia : held in Esperance from 3 to 21 February 2003. Volume 2 / edited by Fred E. Wells, Diana I. Walker and Gary A.
Archipelago of the Recherche	Kendrick p. 495-611 Western Australian Museum, Perth
Archipelago of the Recherche	WELLS, FRED E. (2005) The marine molluscs of Esperance Bay, and the Recherche Archipelago, Western Australia / Fred E. Wells, Alan F.Longbottom & Joy Longbottom In: Proceedings of the twelfth International Marine Biological Workshop : the marine flora and fauna of Esperance, Western Australia : held in Esperance from 3 to 21 February 2003. Volume 1 / edited by Fred E. Wells, Diana I. Walker and Gary A. Kendrick p. 289-313 Western Australian Museum, Perth
Archipelago of the Recherche	WESTON, A. (1989) Survey of the Eastern Group islands of the Recherche Archipelago (funded under the National Estate Program 1986/87/3) : report submitted to the W.A. Heritage Committee / [A. Weston] [43] p. : ill., 1 map Dept. of Conservation & Land Management, [Perth]
	WESTON, A. (1989) Vascular plant species of the Recherche Archipelago / A. Weston, M. Trudgen and A. Hopkins In: Survey of the Eastern Group Islands of the Recherche Archipelago (Funded Under the National Estate Program 1986/87/3): Report Submitted to the W.A. Heritage Committee p. 1-9 Western Australian Heritage
Archipelago of the Recherche	
Archipelago of the Recherche	Vol. 22, no. 1 (2006) p. 44-50 : col. ill. WILLIAMS, ANDREW A. E. (2006) The butterflies (Lepidoptera) of Middle, Mondrain, Sandy Hook Woody and
Archipelago of the Recherche	Goose islands in the Recherche Archipelago, Western Australia / Andrew A.E. Williams and Robert J. Powell
Archipelago of the Recherche	WILLIAMS, J. (1958-1968) [Selected reports on the islands of the Recherche Archipelago] / J. Williams, T. Spence, S.W. Bowler [12] leaves [Dept. of Fisheries & Fauna], [Perth]
Archipelago of the Recherche	Woodward, Harry P. (1917). The phosphatic deposits of Western Australia. Bulletin (Geological Survey of
Archipelage of the Recherche	Morris, K.D. (2002). The eradication of the black rat (Rattus rattus) on Barrow and adjacent islands off the north- west coast of Western Australia. In: Turning the Tide: the Eradication of Invasive Species: Proceedings of the
Barrow group	International Conference on Eradication of Island Invasives (eds C.R. Veitch & M.N. Clout). IUCN, Gland. pp. 219- 225.
<b>z</b>	([1989]) Barrow Island Oilfield (petroleum lease I.H.) : environmental review, 1963 to 1988 / West Australian
Barrow Island	Petroleum Pty Limited 191 p., 10 leaves : col. ill., col. maps West Australian Petroleum, Perth ([1989]) Barrow Island Oilfield (petroleum lease I.H.) : environmental review, appendices / West Australian
Barrow Island	Petroleum Pty Limited 115 p. : maps West Australian Petroleum, Perth ([2004?]) Protection of Barrow Island groundwater / Western Australian Petroleum 10 leaves West Australian
Barrow Island	Petroleum, [Perth?]
Barrow Island	(1966) Unique wildlife on Barrow Island Reprinted from: South African journal of science Vol. 60 (1966) p. 330 (1967) Cinderella Island : the traditional rags to riches theme closely fits Barrow Island, the once unwanted, uninhabited, reef-girt land speck which has now become Australia's largest oilfield Reprinted from: Petroleum
Barrow Island	gazette Jun. 1967 p. 182-185 (1976) Where the earth moves at sundown Reprinted from: Texaco star Vol. 63 (1976) p. 18-19
Barrow Island	(1970) Where the earth moves at sundown replined nom. Texaco star VOI. 05 (1970) p. 10-19

Island, group	Reference
Barrow Island	(1977) Barrow Island In: Wapet journal 1977 p. 20-24
Barrow Island	(1977) Wapet journal 1977 1 v. West Australian Petroleum, Perth (1981) Barrow Island marine animals much the same : after 15 million years Reprinted from: Your museum Vol.
Barrow Island	Nov/Dec (1981) p. 1-2
Dallow Islallu	(1985) Harriet oilfield development : notice of intent. Supplementary report / prepared by Bond Corporation Pty Ltd
Barrow Island	56 leaves : maps Bond Corp., Perth
Barrow Island	(1985) Harriet oilfield development : notice of intent. Supplementary report, appendices / prepared by Bond
Barrow Island	Corporation Pty Ltd 1 v. (various leaves) : col. ill., maps Bond Corp., Perth
Barrow Iolana	(1985) Harriet oilfield development : notice of intent. Volume 1, report / prepared by Kinhill Stearns 72 leaves : col.
Barrow Island	ill., maps Kinhill Stearns, Perth
	(1985) Harriet oilfield development : notice of intent. Volume 2, appendices / prepared by Kinhill Stearns 1 v.
Barrow Island	(various leaves) : col. ill., maps Kinhill Stearns, Perth
	(1985) Harriet oilfield development : supplementary notice of intent : Harriet field extension / prepared by Bond
Barrow Island	Corporation Pty Ltd 22 leaves : ill. Bond Corporation Holdings, Perth
	(1989) Australian and New Zealand islands : nature conservation values and management : proceedings of a
	technical workshop, Barrow Island, Western Australia, 1985 / edited by Andrew Burbidge vi, 233 p. : plans Dept. of
Barrow Island	Conservation & Land Management, [Como, W.A.]
	(1989) Barrow [videorecording] : the resourceful island / West Australian Petroleum 1 videocassette (28 min.) :
Barrow Island	sd., col. Western Images, [Perth]
	(1989) Serpents [videorecording] / BBC Natural History Unit 1 videocassette (ca. 30 min.) : si., col. British
Barrow Island	Broadcasting Corp., Natural History Unit, Bristol, England
Barrow Island	(1990) Barrow under scrutiny In: Landscope Vol. 6, no. 2 (1990/91) p. 8
	(1991) Barrow Island Oilfield (petroleum lease 1.H) : environmental review update, 1989-1991 / West Australian
Barrow Island	Petroleum Pty Limited 64 p., 3 leaves : col. ill., col. maps West Australian Petroleum, [Perth]
	(1991) Shallow marine habitats and biotic assemblages of Barrow Island : report / to West Australian Petroleum
	Pty Ltd by LeProvost Environmental Consultants [102] leaves, [16] p. : col. ill., col. maps West Australian
Barrow Island	Petroleum, Como, W.A.
Barrow Island	(1992) Barrow Island, Wapet [videorecording] 1 videocassette (47 sec.) : sd., col. TCN Channel 9, [Perth]
	(1992) Proposed 1993 Barrow Island 3-D seismic survey : presentation to National Parks and Nature
	Conservation Authority / by West Australian Petroleum Pty Limited [44] leaves : col. ill., col. maps West Australian
Barrow Island	Petroleum, [Perth]
Barrow Island	(1993) Barrow Island 32 p. : col. ill. West Australian Petroleum, Perth
De la lata e l	(1993) Flora and vegetation, Barrow Island / prepared for West Australian Petroleum Pty. Ltd.; prepared by E.M.
Barrow Island	Mattiske & Associates 48, [115] p. : ill. E.M. Mattiske & Associates, [Perth?]
Dense later t	(1994) Assessment of vegetation on 1994 3-D seismic lines Barrow Island / prepared by E.M. Mattiske and
Barrow Island	Associates ; prepared for West Australian Petroleum Pty Ltd [67] leaves : col. ill., maps Mattiske, [Perth] (1994) Close-out environmental report : 1994 north Barrow 3D seismic program, project 482 / West Australian
Barrow Island	Petroleum Pty Ltd [28] leaves : ill., maps West Australian Petroleum, [Perth]
Dallow Islallu	(1994) Field metabolism and turnover in the golden bandicoot (Isoodon auratus) and other small mammals from
	Barrow Island, Western Australia / S.D. Bradshaw [et al.] In: Australian journal of zoology Vol. 42 (1994) p. 29-
Barrow Island	41
Barrow Island	(1996) Barrow Island intertidal survey : 1995 / prepared for West Australian Petroleum ; prepared by Bowman
Barrow Island	Bishaw Gorham 98 p. West Australian Petroleum, West Perth
	(1996) Final factual report Gorgon LNG preliminary geotechnical site evaluation Exmouth and Barrow Island 160
Barrow Island	leaves
	(1996) Water and energy balance of captive and free-ranging spinifexbirds (Eremiornis carteri) North (Aves:
	Sylviidae) on Barrow Island, Western Australia / S.J. Ambrose [et al.] In: Australian journal of zoology Vol. 44
Barrow Island	(1996) p. 107-117
	(1997) 1996 assessment of revegetation on seismic lines, Barrow Island / prepared by Mattiske Consulting Pty Ltd
Barrow Island	; prepared for West Australian Petroleum Pty Ltd 40, [81] p. : ill., map Mattiske, [Perth]
	(1997) Barrow Island Oilfield environmental review, 1992-1996 / West Australian Petroleum Pty Limited 72 leaves
Barrow Island	: col. ill., col. maps West Australian Petroleum, [Perth]
	(1997) Survey of the intertidal shores of the eastern side of Barrow Island / prepared for West Australian
	Petroleum Pty. Limited ; prepared by Bowman Bishaw Gorham iv, 112 p. : map Bowman Bishaw Gorham, West
Barrow Island	Perth
Barrow Island	(1997) The 1997/98 drilling program on Barrow Island- environmental appraisal and management 33 leaves
	(1999) Barrow Island annual environmental report, 1998 / West Australian Petroleum Pty Limited iii, 54, [34] p. :
Barrow Island	col. ill., maps West Australian Petroleum, [Perth?]
	(1999) Interim management guidelines for necessary operations : Barrow Island group (A 11648 and C 38728) /
	Department of Conservation and Land Management iv, 20, [90] leaves : maps Dept. of Conservation & Land
Barrow Island	Management, [Perth]
	(1999) Review of Triodia angusta communities on Barrow Island / prepared by Mattiske Consulting Pty Ltd ;
Barrow Island	prepared for West Australian Petroleum Pty Ltd 22 leaves. Mattiske, [Perth]
Barrow Island	(2000) Barrow Island [videorecording] 1 videocassette (50 min.) : sd., col. ABC Natural History Unit, Melbourne
	(2000) Barrow Island annual environmental report, 1999 / Chevron Australia Pty Ltd v, 54, [56] p. : col. ill., maps
Barrow Island	Chevron Australia, [Perth?]
	(2000) Montebello/Barrow Islands : regional perspective 2000 / Sue Osborne [et al.] x, 60 p. : ill., maps (some
Barrow Island	col.) Dept. of Conservation & Land Management, Marine Conservation Branch, Fremantle, W.A.

Island, group	Reference
	(2000) Subterranean ecosystems / edited by Horst Wilkens, David C. Culver, William F. Humphreys xiv, 791 p. :
Barrow Island	ill., maps Elsevier, Amsterdam
	(2001) Barrow Island annual environmental report, 2000 / Chevron Australia Pty Ltd vi, xi, 73, [84] p. : col. ill.,
Barrow Island	maps Chevron Australia, [Perth?]
	(2001) Mammal monitoring, Barrow Island Nature Reserve, October 2001 / Keith Morris [et al.] [30] leaves Dept
Barrow Island	of Conservation & Land Management, Wanneroo, W.A.
S	(2002) Barrow Island operations : annual environmental report, 2001 / prepared by Chevron Australia Pty Ltd [230
Barrow Island	p. : col. ill., maps Chevron Australia, [Perth?]
	(2002) Mammal monitoring, Barrow Island Nature Reserve, October 2002 / Keith Morris [et al.] [36] leaves Dept of Conservation & Land Management, Wanneroo, W.A.
Barrow Island	(2002) The Gorgon Gas development : environmental, social and economic review. Appendix G, the terrestrial
	vertebrate fauna of Barrow Island in relation to the Gorgon Gas Development / Bamford Consulting Ecologists 33
Barrow Island	leaves Bamford Consulting Ecologists, Perth
	(2003) Barrow Island operations : annual environmental report, 2002 / ChevronTexaco Australia Pty Ltd [258] p. :
Barrow Island	col. ill., maps ChevronTexaco Australia, [Perth?]
	(2003) Biodiversity conservation values on Barrow Island nature reserve and the Gorgon gas development Advice
Barrow Island	to government from the conservation commission of Western Australia 20 p.
	(2003) Consideration of access to Barrow Island for gas development : advice for Government's environmental,
	social, economic and strategic deliberations : information pack Environmental advice on the principle of locating a
	gas processing complex on Barrow Isalnd Nature Reserve Proposed access to Barrow Island for gas
	development Biodiversity conservation values on Barrow Island Nature Reserve and the Gorgon gas
Barrow Island	development. 4 v. Dept. of Environment, Perth
	(2003) Environmental advice on the principle of locating a gas processing complex on Barrow Island Nature
	Reserve : Gorgon Venture : section 16 report and recommendations of the Environmental Protection Authority ii,
Barrow Island	60 p. : maps Environmental Protection Authority, Perth
	(2003) Environmental, social and economic review of the Gorgon gas development on Barrow Island : executive
Barrow Island	summary / ChevronTexaco Australia Pty Ltd [12], 36 p. : col. ill ; col. maps ChevronTexaco Australia, Perth
	(2003) Environmental, social and economic review of the Gorgon Gas Development on Barrow Island : response
	to submissions (prepared for the Environmental Protection Authority) / ChevronTexaco Australia 118 p.
Barrow Island	ChevronTexaco Australia, Perth (2002) Environmental assistant approximation of the Corresponder Development on Perrow Joland, Echryony
Parrow Jaland	(2003) Environmental, social and economic review of the Gorgon Gas Development on Barrow Island, February 2003 / ChevronTexaco Australia 328 p. : col. ill. ChevronTexaco Australia, Perth
Barrow Island	(2003) Environmental, social and economic review of the Gorgon Gas Development on Barrow Island.
Barrow Island	Appendices / ChevronTexaco Australia 1v. (various pagings) : col. ill. ChevronTexaco Australia, Perth
Sanow Island	(2003) Environmental, social and economic review of the Gorgon Gas Development on Barrow Island. Appendix I,
	Barrow Island Gorgon gas development subterranean fauna survey, August 2002 / Biota Environmental Services
Barrow Island	40 leaves : col. ill., maps [ChevronTexaco Australia], [Perth]
	(2003) Mammal monitoring, Barrow Island Nature Reserve, October 2003 / Andrew A. Burbidge [et al.] 30, [2]
Barrow Island	leaves Dept. of Conservation & Land Management, Woodvale, W.A.
	(2004) " How to guide " for Conducting Risk-based Assessments of Quarantine Hazerds on Barrow Island.
Barrow Island	Revision 3. Released for risk assessment workshop support 12 March 2004 26 p.
	(2004) Environmental, social and economic review of the Gorgon Gas Development on Barrow Island /
	submission prepared by the Department of Conservation and Land Management 64 p. Dept. of Conservation &
Barrow Island	Land Management, [Woodvale, W.A.]
	(2004) Indicative management plan for the proposed Montebello/Barrow Islands marine conservation reserves /
	Department of Conservation and Land Management, Marine Parks & Reserves Authority viii, 101 p. : maps (some
Barrow Island	col.) Dept. of Conservation & Land Management, [Kensington, W.A.]
	(2006) BiblioBarrowIsland : an annotated bibliography of the natural history of Barrow Island, 1622-2004 /
	compiled by Joanne A. Smith, Lisa J. Wright and Keith D. Morris In: Conservation science Western Australia
Barrow Island	Vol. 5, no. 3 (2006) p. 38-106
	(2007) A regionally significant reef complex within the Montebello and Barrow Islands Marine Conservation
	Reserves, northwest Western Australia / Kevin Bancroft [et al.] Reprinted from: Australian Coral Reef Society, 83rd Annual Conference, Fremantle, Western Australia, 9-11th October, 2007 p. 17 Conference Organising
Barrow Island	Committee, Perth
Sanuw Islanu	(2007) Management plan for the Montebello/Barrow Islands marine conservation reserves 2007- 2017 : including
	the Montebello Islands Marine Park, Barrow Island Marine Park and Barrow Island Marine Management Area /
	prepared by the Department of Environment and Conservation vi, 125 p. : maps (some col.) Dept. of Environment
Barrow Island	& Conservation, [Kensington, W.A.]
Sanow Island	AMBROSE, S. J. (1994) Synchronous breeding of land birds on Barrow Island, Western Australia, after cyclonic
Barrow Island	summer rains / S.J. Ambrose & D.P. Murphy In: Emu Vol. 94 (1994) p. 55-58
	BAGLIN, DOUGLASS (1972) Islands of Australia / Douglass Baglin and Barbara Mullins 2nd ed. 144 p. : col. ill.,
	maps Ure Smith, Sydney
Barrow Island	
Barrow Island	BANCROF I, K. P. (1999) Planning and bre-declaration brocesses for a marine brotected area in Dampier
Barrow Island	BANCROFT, K. P. (1999) Planning and pre-declaration processes for a marine protected area in Dampier Archipelago region : Marine Reserve Implementation, Pilbara : a collaborative project between CALM Marine
Barrow Island	Archipelago region : Marine Reserve Implementation, Pilbara : a collaborative project between CALM Marine
Barrow Island	

Island, group	Reference
Barrow Island	BANCROFT, K. P. (1999) Planning and pre-declaration processes for a marine protected area in the Montebello/Barrow islands region : Marine Reserve Implementation, Pilbara : a collaborative project between CALM Marine Conservation Branch and the Pilbara Regional Office / prepared by K.P. Bancroft ii, 8, 73 p. : col. maps Dept. of Conservation & Land Management, Marine Conservation Branch, Fremantle, W.A.
Barrow Island	BANCROFT, K. P. (1999) Resource assessment field survey of the Montebello/Barrow Islands and the Dampier Archipelago/Cape Preston regions, 14-25 June 1999 : Marine Reserve Implementation, Pilbara : a collaborative project between CALM Marine Conservation Branch and the Pilbara Regional Office / prepared by K.P. Bancroft v 24 leaves : col. maps Dept. of Conservation & Land Management, Marine Conservation Branch, Fremantle, W.A.
	<ul> <li>BANCROFT, K. P. (2000) Developing a broadscale habitat map for the Montebello/Barrow islands and the Dampier Archipelago/Cape Preston regions : Marine Reserve Implementation, Pilbara : a collaborative project between CALM Marine Conservation Branch and the Pilbara Regional Office / prepared by K.P. Bancroft, M.W. Sheridan and J.A. Davidson iv, 59 p. : col. maps Dept. of Conservation &amp; Land Management, Marine Conservation</li> </ul>
Barrow Island	Branch, Fremantle, W.A. BANCROFT, K. P. (2000) Marine wildlife distribution in the proposed Montebello/Barrow Islands and Dampier Archipelago/Cape Preston marine conservation reserves : Marine Reserve Implementation, Pilbara / prepared by K.P. Bancroft, J.A. Davidson and O. Looker iv, 26 p. : 2 col. maps + 1 CD-ROM Dept. of Conservation & Land
Barrow Island	Management, Marine Conservation Branch, Fremantle, W.A. BANCROFT, K. P. (2000) The major marine habitats of the proposed Montebello/Barrow Islands Marine Conservation Reserve : Marine Reserve Implementation, Pilbara / prepared by K.P. Bancroft and M.W. Sheridan iii, 32 p. : 2 col. maps + 1 CD-ROM Dept. of Conservation & Land Management, Marine Conservation Branch,
Barrow Island	Fremantle, W.A. BANCROFT, KEVIN (2006) Establishing baseline benthic community monitoring sites in the Montebello/Barrow islands marine protected areas, 7-22 December 2006 : a collaborative project between the Department of Environment and Conservation and the Department of Fisheries / prepared by Kevin Bancroft & Shannon Armstrong iv, 36 p. : col. maps + 1 CD-ROM Dept. of Environment & Conservation, Marine Science Program,
Barrow Island	Kensington, W.A.
	BANCROFT, KEVIN (2006) Long-term monitoring program in the Montebello/Barrow Islands marine protected areas: scoping field trip, 8-11 August 2006: a collaborative project between the Department of Environment and Conservation and the Department of Fisheries / prepared by Kevin Bancroft, Chris Simpson & Suzanne Long 9 p.
Barrow Island	Dept. of Environment & Conservation, Marine Science Program, Kensington, W.A.
Barrow Island	Barrow Island - The Decades. 40th Anniversary 1964-2004 96 p.
Barrow Island	<ul> <li>BLACK, P. G. (1999) Tropical cyclone eyewall mesovortex : a physical mechanism explaining extreme peak gust occurrence in TC Olivia, 4 April 1996 on Barrow Island, Australia / P.G. Black Reprinted from: Offshore Technology Conference '99, Houston TX (1999) p. 1-5</li> <li>BUCKLEY, R. C. (1983) The flora and vegetation of Barrow Island, Western Australia / by R.C. Buckley In: Journa</li> </ul>
Barrow Island	of the Royal Society of Western Australia Vol. 66 (1983) p. 91-105 : ill. BURBIDGE, A. (1998) Mammal monitoring : Barrow Island Nature Reserve / A. Burbidge In: WATSNU Vol. 5,
Barrow Island	no. 2 (1998) p. 6-7 BURBIDGE, A. A. ([2004]) Field note book, 1971-1987 : Barrow Island and adjacent islands. Volume 1 / Andrew
Barrow Island	Burbidge [143] leaves : maps [Dept. of Conservation & Land Management], [Woodvale, W.A.]           BURBIDGE, A. A. ([2004]) Field note book, 1975-1991 : Barrow Island and adjacent islands. Volume 2 / Andrew
Barrow Island	Burbidge [31] leaves [Dept. of Conservation & Land Management], [Woodvale, W.A.] BURBIDGE, A. A. ([2004]) Field note book, 1977-1987 : Barrow Island and adjacent islands. Volume 3 / Andrew
Barrow Island	Burbidge [64] leaves [Dept. of Conservation & Land Management], [Woodvale, W.A.] BURBIDGE, A. A. ([2004]) Field note book, 1981-1989 : Barrow Island and adjacent islands. Volume 4 / Andrew
Barrow Island	Burbidge [52] leaves [Dept. of Conservation & Land Management], [Woodvale, W.A.] BURBIDGE, A. A. ([2004]) Field note book, 1991 : Barrow Island and adjacent islands. Volume 5 / Andrew
Barrow Island	Burbidge [8] leaves [Dept. of Conservation & Land Management], [Woodvale, W.A.] BURBIDGE, ANDREW A. (1971) Report on a visit to Barrow Island / by A.A. Burbidge and A.R. Main 25 p. : ill.,
Barrow Island	maps Dept. of Fisheries & Fauna, Perth
Barrow Island	BURBIDGE, ANDREW A. (1998) Mammal monitoring, Barrow Island Nature Reserve, November 1998 / Andrew Burbidge, Keith Morris and Warren Boggs [12] p. Dept. of Conservation & Land Management, [Woodvale, W.A.] BURBIDGE, ANDREW A. (2000) Mammal monitoring, Barrow Island Nature Reserve, October 2000 / Andrew A.
Barrow Island	Burbidge, Keith Morris and Michelle Drew 15, [12] p. Dept. of Conservation & Land Management, [Woodvale, W.A.]
Barrow Island	BURBIDGE, ANDREW A. (2004) Barrow Island Nature Reserve rock-wallaby survey, November 2004 / Andrew A. Burbidge and Michelle Drew 16 p. : col. ill. Dept. of Conservation & Land Management, Woodvale, W.A.
Barrow Island	BURBIDGE, ANDREW A. (2005) Barrow Island Nature Reserve rock-wallaby survey, August 2005 / Andrew A. Burbidge and Neil Thomas 16 p. : col. ill. Dept. of Conservation & Land Management, Woodvale, W.A.
Barrow Island	BURBIDGE, ANDREW A. Towards monitoring rock-wallabies on Barrow Island BURDETT, J. W. (1970) Evaluation of the Windalia Sand, Barrow Island / J.W. Burdett Reprinted from: APEA
Barrow Island	journal Vol. 10 (1970) p. 91-96
Barrow Island	BUTLER, H. (1973) Lesson of Barrow Island / H. Butler Reprinted from: Reader's digest Aug. 1973 p. 105- 110

	initial wa island bibliography
Island, group	Reference
Barrow Island	BUTLER, HARRY (1975) Barrow Island / written by Harry Butler ; compiled by Jacqueline Cox 16 p. : ill. West Australian Petroleum, Perth
Barrow Island	BUTLER, HARRY (1982) Barrow Island / written by Harry Butler ; compiled by Jacqueline Cox 16 p. : col. ill. West Australian Petroleum, Perth
	BUTLER, W. H. ([1967?]) Report to Explorers Club, New York : a report on the flora and fauna of Barrow Island,
Barrow Island	W.A. / [W.H. Butler] [118] p. : maps W. Butler, [Perth]
Barrow Island	BUTLER, W. H. (1965) Field notes : Barrow Island 1964/65 / W.H. Butler [38] leaves : ill., map W. Butler, [Perth] BUTLER, W. H. (1970) A formal report on conservation and industry based entirely on Barrow Island Oilfield / by
Barrow Island	W.H. Butler for West Australian Petroleum Pty Limited [112] leaves W. Butler, [Perth] BUTLER, W. H. (1970) A summary of the vertebrate fauna of Barrow Island, W.A. / W.H. Butler In: Western
Barrow Island	Australian naturalist Vol. 11 (1970) p. 149-160
Barrow Island	BUTLER, W. H. (1975) Additions to the fauna of Barrow Island, W.A. / W.H. Butler In: Western Australian naturalist Vol. 13 (1975) p. 78-80 BUTLER, W. H. (1987) Management of disturbance in an arid remnant,, the Barrow Island experience / W.H. Butler In: Nature conservation : the role of remnants of native vegetation / edited by Denis A. Saunders [et al.] p.
Barrow Island	279-285 Surrey Beatty, Chipping Norton, N.S.W.
Barrow Island	BUTLER, W. H. (1989) Management of Barrow Island / W.H. Butler In: Occasional paper (Western Australia. Dept. of Conservation and Land Management) 2/89 p. 193-199
Perrow Jolond	CALLAN, SHAE K. (2007) Documenting Barrow Island's invertebrates : an essential prerequisite for quarantine surveillance and environmental monitoring / Shae K. Callan, Jonathan D. Majer, Dorian Moro In: ESA 2007, program and abstracts : Ecological Society of Australia, Perth 2007 : Perth Convention and Exhibition Centre, Perth, Australia, 2007, Monday 26th November to Friday 30th November 2007 p. 71-72 Conference Organising Committee, Parth
Barrow Island Barrow Island	Committee, Perth CAMPBELL, I. R. (1956) Survey of Barrow Island. WAPET unpublished report / I.R. Campbell p. 1-5
Barrow Iolana	CAMPBELL, I. R. (1984) Barrow Island oilfield, revisited / I.R. Campbell Reprinted from: APEA journal Vol. 24
Barrow Island	(1984) p. 289-298 CHEVRON AUSTRALIA (2005) Draft environmental impact statement /environmental review and management
Barrow Island	programme for the proposed Gordon development. Technical Appendices C6 -C9 Ecological Assessments Gordon Development on Barrow Island. Technical Report. Protected Marine Species C 6 - C9 p.
Barrow Island	COX, J. M. (1977) Barrow Island : an historical documentation / J.M. Cox ii, 51 leaves : ill. (some col.), 1 map + 6
Barrow Island	maps J. Cox, [Perth?] CRANK, K. A. (1973) Geology of Barrow Island oil field / K.A. Crank Reprinted from: APEA journal Vol. 13
Barrow Island	(1973) p. 49-57
	DEVINE, W. T. (1985) Report on participation at a workshop on offshore island management : held on Barrow
Barrow Island	Island, Western Australia, November 1985 / W.T. Devine 26 p. Dept. of Lands & Surveys, Wellington FURNIVAL, G. M. (1967) The Wapet story from Rough Range to Barrow Island / G.M. Furnival Reprinted from:
Barrow Island	Australian mining Vol. 59, no. 7 (1967) p. 11-15, 17, 19-21, 23 GARTH HUMPHREYS, LEE MOULD, DOUG BLANDFORD , (2005) Barrow Island Gordon Gas Development.
Barrow Island	Subterranean Fauna Survey 34 p.
Barrow Island	GEE, D. (1981) Barrow Island / D. Gee Reprinted from: Aviary bird and wildlife magazine Aug. 1981 p. 11, 15
	GOODALL, DAVID W. ([1973]) Species distribution maps for Barrow Island / [David W. Goodall] 112 folded leaves
Barrow Island	+ 5 leaves D. Goodall, [Perth] HALL, GRAHAM (1993) A survey of Barrow Island for the black-flanked rock-wallaby (Petrogale lateralis lateralis)
Barrow Island	by Graham Hall, Mike Onus & Jack Kinnear [6] leaves Perth Zoo, South Perth
Barrow Island	HARVEY, M. (1999) Barrow Island draculoides (Draculoides bramstokeri) / M. Harvey Reprinted from: Information sheet (Western Australian Museum). (1999) p. 1
	HILL, A. J. (2000) Planning and pre-declaration processes for a marine protected area in the Montebello/Barrow islands region : Marine Reserve Implementation, Pilbara : a collaborative project between CALM Marine Conservation Branch and the Pilbara Regional Office / prepared by A.K. Hill & L.J. Jonker vi, 189 p. : col. maps +
Barrow Island	3 pamphlets + 1 CD-ROM Dept. of Conservation & Land Management, Marine Conservation Branch, Fremantle, W.A.
	HILL, A. K. (2001) Community participation in the declaration processes for the proposed Dampier Archipelago/Cape Preston and Montebello/Barrow Islands marine protected areas : Marine Reserve
	Implementation, Pilbara region : a collaborative project between Marine Conservation Branch and the Pilbara Regional Office of the Department of Conservation and Land Management / prepared by A.K. Hill ii, 7, [18] leaves
Barrow Island	+ 1 CD-ROM Dept. of Conservation & Land Management, Marine Conservation Branch, Fremantle, W.A. HILL, ANDREW (2004) Montebello and Barrow islands marine conservation reserves / by Andrew Hill and Carolyn
Barrow Island	Thomson-Dans In: Landscope Vol. 19, no. 4 (2004) p. 32-39 : col. ill. HOFFMAN, R. L. (1994) Studies on spiroboloid millipedes. XVIII, Speleostrophus nesiotes, the first known
	troglobitic spiroboloid milliped from Barrow island, Western Australia (Diplopoda: Pachybolidae: Trigoniulinae) /
Barrow Island	R.L. Hoffman Reprinted from: Myriapodologica Vol. 3 (1994) p. 19-24 HORE-LACY, I. (1995) Enhancing nature conservation through complementary land uses / by Ian Hore-Lacy and
	Geoff Parr-Smith Nature conservation & land use 79 p. : ill., maps Australian Mining Industry Council, Dickson,
Barrow Island	A.C.T.

Island, group	Reference
isiana, group	HUMPHREYS, B. (2001) The subterranean fauna of Barrow Island, northwestern Australia, and its environment /
Barrow Island	B. Humphreys Reprinted from: Mémoires de biospéologie Vol. 28 (2001) p. 107-127 HUMPHREYS, W. F. (1991) The caves of Barrow Island and their fauna : a report to West Australian Petroleum
Barrow Island	Pty. Ltd. / W.F. Humphreys & B. Vine 22 leaves : maps West Australian Petroleum, [Perth]
	HUMPHREYS, W. F. (2000) The Pilbara stygofauna : a synopsis : a report to the Water and Rivers Commission /
Barrow Island	W.F. Humphreys 46, 14 leaves : maps Western Australian Museum, Perth
Dense lateral	JELLEY, P. A. (1988) Seismic exploration on Barrow Island / P.A. Jelley Reprinted from: Proceedings of the North
Barrow Island	West Shelf Symposium, Perth, 1988 (1988) p. 479-487
	KING, D. (1989) The activity pattern, temperature regulation and diet of Varanus giganteus on Barrow Island,
Barrow Island	Western Australia / D. King, B. Green & H. Butler In: Australian wildlife research Vol. 16 (1989) p. 41-47
	KING, JULIET (1998) Indicators of stress in island populations of macropodid marsupials : the implications for
Barrow Island	conservation / by Juliet King iv, 160 p.; maps J. King, Nedlands, W.A.
Barrow Island	LIMPUS, COLIN JAMES (2006) Marine Turtle Conservation and Gorgon Gas Development, Barrow Island, Western Australia 20 p.
Dartow Island	MAIN, A. R. (1971) Conservation of macropods in reserves in Western Australia / A.R. Main and M. Yadav
Barrow Island	Reprinted from: Biological conservation Vol. 3 (1971) p. 123-133
	MCKAY, B. A. (1966) Barrow Island no. 1 : capillary pressure tests on samples from the Windalia (Cretaceous)
Barrow Island	and Jurassic reservoir sandstones - BMRG&G / B.A. McKay 1-36
	MCNAMADA KENNETH L (4002) Middle Missens schingide and melluses of Devrey Jaland Mestern Australia -
	MCNAMARA, KENNETH J. (1983) Middle Miocene echinoids and molluscs of Barrow Island Western Australia : a report to West Australian Petroleum Pty Ltd and the Western Australian Wildlife Authority / Kenneth J. McNamara
Barrow Island	& George W. Kendrick 118, [5] p., 9p. of plates : ill. Western Australian Museum, Perth
	MCNAMARA, KENNETH J. (1994) Cenozoic molluscs and echinoids of Barrow Island, Western Australia /
Barrow Island	Kenneth J. McNamara and George W. Kendrick 50 p. : ill. Western Australian Museum, Perth
Barrow Island	Moro, D. and Stanley, F. (2001). Pearls of the Pilbara. Landscope, Winter 2001, p. 34-41
Demons Jaland	MORO, DORIAN (2001) Pearls of the Pilbara / by Dorian Moro and Fran Stanley In: Landscope Vol. 16, no. 4
Barrow Island	(2001) p. 34-40 : col. ill. MORRIS, K. (1989) The Barrow Island green turtle rookery / K. Morris In: Department of Conservation and Land
Barrow Island	Management, Western Australia, Research News p. 4
	MORRIS, K. D. (1987) Turtle egg predation by the golden bandicoot (Isoodon auratus) on Barrow Island / K.D.
Barrow Island	Morris In: Western Australian naturalist Vol. 17 (1987) p. 18-19
	MORDIC K. D. (4004) Status and ecology of the golden handisect leader surgius on Parrow Jaland / K.D. Marrie
Barrow Island	MORRIS, K. D. (1991) Status and ecology of the golden bandicoot Isoodon auratus on Barrow Island / K.D. Morris and C.R. Dickman Reprinted from: Newsletter of the Australian Mammal Society Autumn 1991 p. 40
Darrow Island	MORRIS, KEITH ([2004]) Barrow Island field note book. Volume 2, May 1985-Jan. 1989 / Keith Morris [50] leaves
Barrow Island	[Dept. of Conservation & Land Management], [Woodvale, W.A.]
	MORRIS, KEITH ([2004]) Barrow Island field note book. Volume 3, Mar. 1990-Oct. 1990 / Keith Morris [58] leaves
Barrow Island	[Dept. of Conservation & Land Management], [Woodvale, W.A.]
Demons Jalan d	MORRIS, KEITH ([2004]) Barrow Island field note book. Volume 4, Apr. 1990-Nov. 1990 : small mammal data /
Barrow Island	Keith Morris [49] leaves [Dept. of Conservation & Land Management], [Woodvale, W.A.] MORRIS, KEITH ([2004]) Barrow Island field note book. Volume 5, Nov. 1990 / Keith Morris [48] leaves [Dept. of
Barrow Island	Conservation & Land Management], [Woodvale, W.A.]
	MORRIS, KEITH ([2004]) Barrow Island field note book. Volume 6, Oct. 1990-Jun. 1991 / Keith Morris [49] leaves
Barrow Island	[Dept. of Conservation & Land Management], [Woodvale, W.A.]
	MORRIS, KEITH ([2004]) Barrow Island field note book. Volume 7, Apr. 1991-May 1992 / Keith Morris [37] leaves
Barrow Island	[Dept. of Conservation & Land Management], [Woodvale, W.A.] MORRIS, KEITH ([2004]) Barrow Island field note book. Volume 8, Apr. 1991-May 1992 : small mammal data /
Barrow Island	Keith Morris [26] leaves [Dept. of Conservation & Land Management], [Woodvale, W.A.]
Barrow Ioland	MORRIS, KEITH ([2004]) Barrow Island field note book. Volume 9, Sep. 1991-May 1992 / Keith Morris [37] leaves
Barrow Island	[Dept. of Conservation & Land Management], [Woodvale, W.A.]
	MORRIS, KEITH ([2006]) Barrow Island field note book. Volume 1, Mar. 1983-May 1985 / Keith Morris [57] leaves
Barrow Island	[Dept. of Conservation & Land Management], [Woodvale, W.A.]
Derrow Joland	MORRIS, KEITH ([2006]) Barrow Island field note book. Volume 10, Nov. 1998-Aug. 2003 / Keith Morris [62]
Barrow Island	leaves [Dept. of Conservation & Land Management], [Woodvale, W.A.]
	MORRIS, KEITH (1999) Mammal monitoring, Barrow Island Nature Reserve, October, 1999 / Keith Morris,
Barrow Island	Andrew Burbidge and Fran Stanley [24] leaves Dept. of Conservation & Land Management, [Woodvale, W.A.]
	MORRIS, KEITH (2002) Bountiful Barrow / by Keith Morris and Andrew Burbidge In: Landscope Vol. 17, no. 3
	(2002) p. 18-24 : col. ill
Barrow Island	
Barrow Island	MORTON, S. R. (1995) Refugia for biological diversity in arid and semi-arid Australia : a report to the Biodiversity
Barrow Island	Unit of the Department of Environment, Sport and Territories / S.R. Morton, J. Short and R.D. Barker ; with an
	Unit of the Department of Environment, Sport and Territories / S.R. Morton, J. Short and R.D. Barker ; with an appendix by G.A. Griffin and G. Pearce 171 p. : col. ill., maps Dept. of the Environment, Sport & Territories.
Barrow Island Barrow Island	Unit of the Department of Environment, Sport and Territories / S.R. Morton, J. Short and R.D. Barker ; with an

Island, group	Reference
Barrow Island	OSBORNE, SUE (2000) An analysis of issues relating to the proposed Montebello/Barrow Islands Marine Conservation Reserve : Marine Reserve Implementation, Pilbara : a collaborative project between CALM Marine Conservation Branch and CALM Karratha Regional Office / Sue Osborne and Lauren Monks iii, 27 leaves : 1 map + 1 CD-ROM Dept. of Conservation & Land Management, Marine Conservation Branch, Fremantle, W.A.
Barrow Island	PARRY, J. C. (1967) The Barrow Island oilfield / J.C. Parry Reprinted from: APEA journal Vol. 7 (1967) p. 130- 133
	PERRY, D. H. (1972) Some notes on the termites (Isoptera) of Barrow Island and a check list of species / D.H.
Barrow Island	Perry In: Western Australian naturalist Vol. 12 (1972) p. 52-55 PRUETT-JONES, S. (2001) Aspects of the ecology and behaviour of white-winged fairy-wrens on Barrow Island /
Barrow Island	S. Pruett-Jones & K.A. Tarvin In: Emu Vol. 101 (2001) p. 73-78
Damas Island	SEDGWICK, E. H. (1978) A population study of the Barrow Island avifauna / E.H. Sedgwick In: Western Australian
Barrow Island	naturalist Vol. 14 (1978) p. 85-108 SERVENTY, D. L. (1964) A natural history reconnaissance of Barrow and Montebello islands, 1958 / by D.L.
Barrow Island	Serventy and A.J. Marshall 23 p. CSIRO, Melbourne
Barrow Island	SERVENTY, VINCENT (1970) The barbarians of Barrow Island / by Vincent Serventy 7 leaves V. Serventy, [Perth
	SHORT, J. (1991) Distribution and abundance of spectacled hare-wallabies and euro on Barrow Island, Western
Barrow Island	Australia / J. Short & B. Turner In: Wildlife research Vol. 18 (1991) p. 421- 429 SHORT, JEFF (1988) The distribution and relative abundance of rare macropods and bandicoots on Barrow and
	Dorre Islands : final report to the National Kangaroo Monitoring Unit, Australian National Parks and Wildlife
	Service / Jeff Short, Bruce Turner, Peter Cale 51, [20] p. : maps CSIRO Division of Wildlife & Ecology, Midland,
Barrow Island	W.A.
	SHORT, JEFF (1989) A test of the habitat mosaic theory : bettongs, bandicoots and possums on Barrow Island /
Barrow Island	Jeff Short, Bruce Turner iv, 26, [55] leaves : maps CSIRO Division of Wildlife & Ecology, Midland, W.A. SHORT, JEFF (1989) The distribution, relative abundance and habitat preferences of rare macropods and
	bandicoots on Barrow, Boodie, Bernier and Dorre Islands / Jeff Short, Bruce Turner, Christopher Majors viii, 64 p.
Barrow Island	ill. maps CSIRO Division of Wildlife & Ecology, Midland, W.A.
	SHORT, JEFF (1990) P102: the experimental reintroduction of the burrowing bettong to mainland Australia. Part II, the importance of a vegetation mosaic to the burrowing bettong : final report to World Wide Fund for Nature
	Australia, June 1990 / Jeff Short and Bruce Turner v, 50 leaves, 82 p. : maps CSIRO Division of Wildlife &
Barrow Island	Ecology, Midland, W.A. SLACK-SMITH, S. M. (2002) The Gorgon Gas development : environmental, social and economic review.
Barrow Island	Appendix H, a preliminary survey of the terrestrial molluscan fauna of areas within and adjacent to the land-based component of the proposed Gorgon development, Barrow Island, Western Australia, September 2002 / S.M. Slack Smith ii, 26 leaves : col. maps Western Australian Museum, Perth
Barrow Island	SMITH, D. N. (1962) Barrow Island geological survey, Carnarvon Basin, W.A. / D.N. Smith 71 leaves : ill. (some col.) + 7 maps West Australian Petroleum, [Perth]
Darrow Island	SMITH, JOANNE A. (2005) BiblioBarrowIsland : an annotated bibliography of the natural history of Barrow Island,
Deman Island	1622-2004 / compiled by Joanne A. Smith, Lisa J. Wright and Keith D. Morris 83 leaves : col. ill. Dept. of
Barrow Island	Conservation & Land Management, Wanneroo, W.A. SMITH, L. A. (1976) The reptiles of Barrow Island / L.A. Smith In: Western Australian naturalist Vol. 13 (1976) p.
Barrow Island	125-136
Barrow Island	SMITHERS, C. N. (1984) The Psocoptera of Barrow Island and Boodie Island / C.N. Smithers Reprinted from: Entomologica scandinavica Vol. 15 (1984 p. 215-226
Darrow Island	START, A. N. (1997) Barrow Island feral cat sighting : report to WAPET Pty Ltd / A.N. Start Dept. of Conservation
Barrow Island	& Land Management, Como, W.A.
Barrow Island	TAGGART, I. (1993) Procedures for characterising reservoir heterogeneities / I. Taggart 145 p. : ill. Energy Research & Development Corp., Canberra
	THOMAS, B. M. (1974) Carnarvon Basin : the Neocomin and Tithonian of Barrow Island : a review / by B.M.
Barrow Island	Thomas [66] p., [8] folded : maps West Australian Petroleum,
	THOMAS, B. M. (1975) The Aptian to Miocene geology of Barrow Island : a review / by B.M. Thomas ; [for] West
Barrow Island	Australian Petroleum Pty. Ltd. 14, [25] leaves, [4] folded leaves : map West Australian Petroleum, [Perth]
	THOMAS, OLDFIELD, 1858-1929 (1901) On some kangaroos and bandicoots from Barrow Island, NW Australia,
Barrow Island	and the adjoining mainland / by Oldfield Thomas Reprinted from: Novitates zoologicae Vol. 8 (1901) p. 394-396
	TRUDGEN, MALCOLM (1989) A report on the progress of the regeneration of vegetation on areas disturbed during oil production on Barrow Island / prepared for West Australian Petroleum Pty. Ltd. by Malcolm Trudgen
Barrow Island	101, [14] p. : maps M. Trudgen, [Perth]
Barrow Island	WHITE, H. L. (1918) Black and white wren on Barrow Island, W.A. / H.L. White In: Emu Vol. 17 (1918) p. 179
	WHITE, R. L. (1918) Black and white with on Barrow Island, W.A. / R.L. White In: End Vol. 17 (1918) p. 179 WHITLEY, G. P. (1945) Monday, September 17 / G.P. Whitley Reprinted from: Cruise of M.V. Isobel, July 13 to
Barrow Island	December 14, 1945 : biologists log (1945) p. 57-60
Barrow Island	WILLIAMS, C. T. (1974) Barrow Island : Windalia Pool : geological review / by C.T. Williams & K.A. Crank 3 v. (various pagings) West Australian Petroleum, [Perth]
	WOOLLER, R. D. (1981) Consistent individuality in the calls of spinifexbirds Eremiornis cateri on Barrow Island,
Barrow Island	W.A. / R.D. Wooller & J.S. Bradley In: Emu Vol. 81 (1981) p. 40

Island, group	Reference
	WOOLLER, R. D. (1981) Diet of three insectivorous birds on Barrow Island, W.A. / R.D. Wooller & M.C. Calver In:
Barrow Island	Emu Vol. 81 (1981) p. 48-50
	YOUNG, RICHARD (1995) Population differentiation in the burrowing bettong, Bettongia lesueur : determined
Barrow Island	using restriction fragment length polymorphisms (RFLP'S) of the mitochondrial genome / Richard Young 50 leaves : ill. R. Young, [Bundoora, Vic.]
Darrow Islanu	([2003]) Turquoise Coast island nature reserves : analysis of public submissions, 2003 / Department of
	Conservation and Land Management, Conservation Commission of Western Australia 22 leaves Dept. of
Beagle Islands	Conservation & Land Management, Kensington, W.A.
	(2001) Turquoise Coast island nature reserves : draft management plan, 2001 / Department of Conservation and
	Land Management, Conservation Commission Western Australia vi, 59 p. : 2 maps Dept. of Conservation & Land
Beagle Islands	Management, Kensington, W.A.
	(2004) Turquoise Coast island nature reserves : management plan, 2004 / Department of Conservation and Land Management, Conservation Commission of Western Australia v, 86 p. : 2 maps Dept. of Conservation & Land
Beagle Islands	Management, Kensington, W.A.
Beagle Islands	GARDINER, R. (1975) Wildlife survey of Beagle Islands / R. Gardiner In: Swans Vol. 5 (1975) p. 14
Beagle Islands	MORY, A. J. (1994) Geology of the Arrowsmith - Beagle Islands 1 :100 000 26 p.
	(1902) Field notes of Jno.T. Tunny, Western Australian Museum, made on Bedout Island, 30 miles NW of
Bedout Island	Condon, April, 1901 In: Emu Vol. 1 (1902) p. 73
De la chala a l	Birds of Redout Island : a visit in May 1975 / N. Kolichis In: Western Australian naturalist Vol. 13 (1977) p. 191-
Bedout Island	194 Burbidge, A.A., Fuller, P.J., Lane, J.A.K. and Moore, S.A. 1987. Counts of nesting boobies and Lesser Frigate-
Bedout Island	birds in Western Australia. Emu 87, 128-129.
	BUSH, T. E. (1977) Birds of Bedout Island : a visit in May 1972 / T.E. Bush & G.A. Lodge In: Western Australian
Bedout Island	naturalist Vol. 13 (1977) p. 189-190
	Fuller, P.J. and Burbidge, A.A. (1999). Bedout Island, Pilbara Region, Western Australia. Seabird Islands No. 241.
Bedout Island	Corella 22(4), 118-122.
	FULLER, PHILLIP J. (1998) Bedout Island, Pilbara Region, Western Australia : seabird islands, no. 239 / Phillip J.
Bedout Island	Fuller and Andrew A. Burbidge Reprinted from: Corella Vol. 22 (1998) p. 113-115 : 1 map Kolichis, N. 1977. Birds of Bedout Island - a visit in May 1975. West. Aust. Nat. 13: 191-194.
Bedout Island	Tunney, J.T. 1901. Field notes of Jno. T. Tunney, Western Australian Museum, made on Bedout Islands, 30 miles
Bedout Island	N.W. of Condon, April, 1901. Emu 1, 73.
Decode località	Abbott, I. (1977). New or interesting records of sixteen bird species from Bernier Island, Dirk Hartog Island, or
Bernier and Dorre Islands	Peron Peninsula, Shark Bay, Western Australia. Western Australian Naturalist 14, 21-22.
	Alexander Library Building. Sharks Bay Islands. (1896). [Good description of the islands by the Inspector of Pearl
Bernier and Dorre Islands	Shell Fisheries.] The West Australian, 8 June 1896, p.2
	Alexander Library Building. Western Australia. Aborigines Dept. [Collection of typed copies of annual and other
Bernier and Dorre Islands	reports by and to the Chief Protector of Aborigines in Western Australia dated 1910 and 1911] 3rd Fl, Battye Rare Book1 Q 301.451 WES
Bernier and Dorre Islands	Cale, P.G. (1992). Annotated list of the birds of Dorre Island. Western Australian Naturalist 19, 43-48.
	Eldridge, M.D.B., Kinnear, J.E., Zenger, K.R., McKenzie, L.M. and Spencer, P.B.S. (2004). Genetic diversity in
	remnant mainland and pristine island populations of three endemic Australian macropodids (Marsupialia):
Bernier and Dorre Islands	Macropus eugenii, Lagorchestes hirsutus and Petrogale lateralis. Conservation Genetics 5, 325-338.
	Dide W.D.L. Mass. C.E. Deutles, A.M. and Tundels Disease, C.L. 1962. The results of an expedition to Detries
Bernier and Dorre Islands	Ride, W.D.L., Mees, G.F., Douglas, A.M., and Tyndale-Biscoe, C.H. 1962. The results of an expedition to Bernier and Dorre Island Shark Bay, Western Australia. Fauna Bulletin No. 1. Perth: Fisheries Department.
Bernier and Dorre Islands	see Alexander Library extraxct for early hotos of Lock Hospitals
Bonnor and Bonro Iolando	Short, J. and Turner, B. 1993. The distribution and abundance of the burrowing bettong (Marsupialia:
Bernier and Dorre Islands	Macropodoidea). Wildlife Research 20, 525-534.
	Short, J., Turner, B. and Cale, P. (1988). The distribution and relative abundance of rare macropods and
	bandicoots on Barrow and Dorre Islands. Report to National Kangaroo Monitoring Unit, Australian National Parks
Bernier and Dorre Islands	and Wildlife Service. CSIRO Division of Wildlife and Ecology, Midland.
Pornior Jolond	([2003]) World Heritage Area : Shark Bay / Department of Conservation and Land Management 27 pamphlets
Bernier Island	Dept. of Conservation & Land Management, [Denham, W.A.] (1962) The results of an expedition to Bernier and Dorre Islands, Shark Bay, Western Australia in July 1959 / by
Bernier Island	W.D.L. Ride [et al] ; editor, A.J. Fraser 131 p. : ill., maps Fisheries Dept., Perth
Donnor Iolana	(1969) Bernier Island / Department of Fisheries and Fauna, Western Australia In: Department of Fisheries and
Bernier Island	Fauna, Western Australia, Fauna Bulletin p. 35
Bernier Island	(1970) Bernier and Dorre Islands management plan for conservation of fauna In: Swans Vol. 1, no. 1 (1970) p. 4
Bernier Island	(1971) Goat eradication : Bernier Island In: Swans Vol. 2 (1971) p. 60-61 : ill.
Bernier Island	(1975) Forest soils and forest land management : proceedings of the fourth North American / edited by B. Bernier and C.H. Winget x, 675 p. : ill. Presses de L'Universite Laval, Quebec
	(1976) The Shark Bay mouse Pseudomys praeconis and other mammals on Bernier Island, Western Australia /
Bernier Island	A.C. Robinson [et al.] In: Western Australian naturalist Vol. 13 (1976) p. 149-155
B	(1000) Shark How Wide proporting 1 wide proposite (AF min ); ad and Australian Sproon Appropriates Barth
Bernier Island	(1990) Shark Bay [videorecording] 1 videocassette (46 min.) : sd., col. Australian Screen Associates, Perth
Bernier Island	(1995) Marine biological survey of Bernier and Dorre Islands, Shark Bay : prepared for the Ocean Rescue 2000 Program (project number G009/93) / J.B. Hutchins [et al.] 117 p. Western Australian Museum, [Perth]

Appendix 5 is a li	
Island, group	Reference
	(1997) The fluctuating abundance of endangered mammals on Bernier and Dorre Island, Western Australia:
Bernier Island	conservation implications / Jeff Short [et al.] In: Australian mammalogy Vol. 20 (1997) p. 53-61
	(1998) Shark Bay terrestrial reserves draft management plan / Department of Conservation and Land
Bernier Island	Management vi, 85 p. : maps Dept. of Conservation & Land Management, Como, W.A.
	(1000) Beansnes to the draft management plan 1009 for Chark Bay terrestrial reserves / Association of Mining
Pernier Joland	(1999) Response to the draft management plan 1998 for Shark Bay terrestrial reserves / Association of Mining and Exploration Companies (Inc) 7 leaves : 1 map Association of Mining and Exploration Companies, [Perth?]
Bernier Island	
	(2000) Shark Bay terrestrial reserves management plan : analysis of public submissions to the draft management
Pornior Island	plan / Department of Conservation and Land Management for the National Parks and Nature Conservation Authority v, 13 p. Dept. of Conservation & Land Management, Como, W.A.
Bernier Island	ABBOTT, I. (1977) New or interesting records of sixteen bird species from Bernier Island, Dirk Hartog Island, or
	Peron Peninsula, Shark Bay, Western Australia / I. Abbott In: Western Australian naturalist Vol. 14 (1977) p. 21-
Bernier Island	22
	APPS, M. J. (2006) Forests in the global carbon cycle : implications of climate change / M.J. Apps, P. Bernier and
	J.S. Bhatti Reprinted from: Climate change and managed ecosystems / edited by J.S. Bhatti [et al.] p. 175-200
Bernier Island	CRC, Boca Raton, Fla.
	BAGLIN, DOUGLASS (1972) Islands of Australia / Douglass Baglin and Barbara Mullins 2nd ed. 144 p. : col. ill.,
Bernier Island	maps Ure Smith, Sydney
	CLAYMORE, S. J. (1999) A floristic survey of the Shark Bay World Heritage Area : an interim report on surveys of
	Peron Peninsula, Edel Land, Bernier Island and Dorre Island / by S.J. Claymore and A.J. Markey 59, [8] leaves :
Bernier Island	col. ill., 1 map Dept. of Conservation & Land Management, Woodvale, W.A.
Bernier Island	Grant Watson, E.L. (1946). But to what purpose. (decription of visit to Bernier Island in 1910s) (with Daisy Bates?)
Bernier Island	HALL, G. (1992) Bernier Island : the ultimate field trip / G. Hall In: CALM News p. 8
B to . I al I	HANCOCK, SUE (2000) Shark Bay terrestrial reserves management plan 2000-2009 / planning team, Sue
Bernier Island	Hancock, Paul Brown, Burke Stephens vii, 84 p. : maps Dept. of Conservation & Land Management, Como, W.A.
Demaine Internet	Howard, M. (1977). Birds observed on a visit to Bernier Island in September 1977. Western Australian Naturalist
Bernier Island	14, 50-51 HOWARD, M. (1978) Birds observed on a visit to Bernier Island in September 1978 / M. Howard In: Western
Pornior Island	
Bernier Island	Australian naturalist Vol. 14 (1978) p. 50-51 LIPFERT, O. (1910) A visit to Bernier and Dorre Islands during August and September 1910 / O. Lipfert In:
Bernier Island	Records of the Western Australian Museum and Art Gallery Vol. 1 (1910) p. 98-101
	MORRIS, K. (1994) A new bird record for Bernier Island, Shark Bay / K. Morris, P. Speldewinde & P. Orell In:
Bernier Island	Western Australian naturalist Vol. 19 (1994) p. 351-352
	MORTON, S. R. (1995) Refugia for biological diversity in arid and semi-arid Australia : a report to the Biodiversity
	Unit of the Department of Environment, Sport and Territories / S.R. Morton, J. Short and R.D. Barker ; with an
	appendix by G.A. Griffin and G. Pearce 171 p. : col. ill., maps Dept. of the Environment, Sport & Territories.
Bernier Island	Biodiversity Unit, Canberra
	NOAKES, NICOLE (2007) Report on western barred bandicoots from the Peron Captive Breeding Centre and
	Bernier and Dorre islands / Nicole Noakes Reprinted from: Proceedings of the Western Barred Bandicoot
	Symposium, 2007: Senate Conference Room, Murdoch University, 2nd February 2007 / editor, Mark Bennett p. 29
Bernier Island	31 Conference Organising Committee, Murdoch, W.A.
	PRINCE, R. I. T. (1969-1980) [Various papers of Bernier and Dorre Island / [collected by R.I.T. Prince] Various
Bernier Island	papers [Dept. of Fisheries & Fauna], [Perth]
	REINHOLD, LINDA (2007) Bernier and Dorre : of marsupials, mice and men / by Linda Reinhold and Neil Thomas
Bernier Island	Reprinted from: Landscope Vol. 22, no. 4 (2007) p. 46-52
	RICHARDS, J. D. (2001) Biology of banded (Lagostrophus fasciatus ) and rufous (Lagorchestes hirsutus) hare-
Pornior Island	wallabies (Diprotodontia: Macropodidae) on Dorre and Bernier Islands, Western Australia / J.D. Richards
Bernier Island	Reprinted from: Wildlife research Vol. 28 (2001) p. 311-322 SHORT, J. C. (1998) Ecology of the western barred bandicoot (Perameles bougainville) (Marsupialia:
	Peramelidae) on Dorre and Bernier Islands, Western Australia / J.C. Short, J.D. Richards & B. Turner In: Wildlife
Bernier Island	research Vol. 25 (1998) p. 567-568
	research Vol. 25 (1990) p. 307-306
	SHORT, J. C. (1999) Ecology of burrowing bettongs, Bettongia lesueur (Marsupialia: Potoroidae) on Dorre and
Bernier Island	Bernier Islands, Western Australia / J.C. Short & B. Turner In: Wildlife research Vol. 26 (1999) p. 651-669
	SHORT, JEFF (1989) The distribution, relative abundance and habitat preferences of rare macropods and
	bandicoots on Barrow, Boodie, Bernier and Dorre Islands / Jeff Short, Bruce Turner, Christopher Majors viii, 64 p.
Bernier Island	ill. maps CSIRO Division of Wildlife & Ecology, Midland, W.A.
Bernier Island	SHORTRIDGE, G. (1906) Letter to Mr Thomas, 24 July 1906, Carnarvon / G. Shortridge p. 1-11
	THOMAS, NEIL (2003) The western barred bandicoot : warts and all! / by Neil Thomas and Tony Friend In:
Bernier Island	Landscope Vol. 19, no. 1 (2003) p. 50-56 : col. ill., map
	THOMAS, OLDFIELD, 1858-1929 (1906) List of further collections of mammals from Western Australia : including
	a series from Bernier Island / Oldfield Thomas Reprinted from: Proceedings of the Zoological Society of London
Bernier Island	Vol. 75 (1906) p. 763-777
	WILLIAMS, ANDREW A. E. (1993) New records of butterflies (Lepidoptera: Hesperioidea and Papilionoidea) from
	Bernier Island, Western Australia / Andrew A.E. Williams and Graham P. Hall In: Australian entomologist Vol. 20

PF	
Island, group	Reference
	YOUNG, RICHARD (1995) Population differentiation in the burrowing bettong, Bettongia lesueur : determined
	using restriction fragment length polymorphisms (RFLP'S) of the mitochondrial genome / Richard Young 50 leaves
Bernier Island	: ill. R. Young, [Bundoora, Vic.]
	([2003]) Turquoise Coast island nature reserves : analysis of public submissions, 2003 / Department of
	Conservation and Land Management, Conservation Commission of Western Australia 22 leaves Dept. of
Boullanger Island	Conservation & Land Management, Kensington, W.A.
Boulianger Island	(2001) Turquoise Coast island nature reserves : draft management plan, 2001 / Department of Conservation and
	Land Management, Conservation Commission Western Australia vi, 59 p. : 2 maps Dept. of Conservation & Land
Boullanger Island	Management, Kensington, W.A.
	(2004) Turquoise Coast island nature reserves : management plan, 2004 / Department of Conservation and Land
	Management, Conservation Commission of Western Australia v, 86 p. : 2 maps Dept. of Conservation & Land
Boullanger Island	Management, Kensington, W.A.
	(2006) Dunnarts from Boullanger Island : new evidence and reassessment of a taxonomic issue with resource
Boullanger Island	implications / Antony N. Start [et al.] Reprinted from: Australian Mammalogy Vol. 28 (2006) p. 51-58
Ŭ	Abbott, I. (1980). The floras of 37 south-western Australian islands. WA Herbarium Research Notes No. 3, Feb
Boullanger Island	1980, pp 19-37
Beallanger Iolana	CHENG, JENNY CHIH-HSUAN (2000) Estimation of population size of the dibbler (Parantechinus apicalis) during
	1997-1999 on two islands in Jurien Bay, Western Australia / Jenny, Chih-Hsuan, Cheng v, 51 leaves : col. ill. J.
Devillen ven lelen d	· · · ·
Boullanger Island	Cheng, Nedlands, W.A.
	CROWTHER, M. S. (1999) Sminthopsis griseoventer boullangerensis (Marsupialia: Dasyuridae), a new
	subspecies in the S. murina complex from Boullanger Island, Western Australia / M.S. Crowther, C.R. Dickman &
Boullanger Island	A.J. Lynam In: Australian journal of zoology Vol. 47 (1999) p. 215-243
	CROWTHER, MATHEW (1998) The taxonomic status of the Boullanger Island dunnart / Mathew Crowther In:
	Australian Mammal Society : program and abstracts : Perth, Western Australia, 6-8 July 1998 / [organising
Boullanger Island	committee, Keith Morris, Ric How, Phil Withers] p. 30 Promaco Conventions, Perth
5	
	DICKMAN, CHRIS (1998) House mice versus the Boullanger dunnart : interspecific competition in an island
	ecosystem / Chris Dickman In: Australian Mammal Society : program and abstracts : Perth, Western Australia, 6-8
Poullongor Island	
Boullanger Island	July 1998 / [organising committee, Keith Morris, Ric How, Phil Withers] p. 31 Promaco Conventions, Perth
	MCCULLOCH, CALLUM (1998) The demography and habitat use of the dibbler (Parantechinus apicalis) on two
Boullanger Island	islands in Jurien Bay, Western Australia / Callum McCulloch 60 leaves : col. ill. C. McCulloch, Nedlands, W.A.
	MILLER, SUSAN (2000) Food availability on Boullanger and Whitlock islands for the dibblers, (Paratechinus
Boullanger Island	apicalis) / Susan Miller v, 37 leaves : ill. S. Miller, Nedlands, W.A.
-	MORO, DORIAN (1999) A re-appraisal of the taxonomy and conservation significance of a population of grey-
	bellied dunnart on Boullanger Island, Western Australia / Dorian Moro 7 leaves Dept. of Conservation & Land
Boullanger Island	Management, [Woodvale, W.A.]
Beallanger lelana	WOOLLEY, P. A. (1991) Reproductive pattern of captive Boullanger Island dibblers, Parantechinus apicalis
Boullanger Island	(Marsupialia: Dasyuridae) / P.A. Woolley In: Wildlife research Vol. 18 (1991) p. 157- 163
Boullariger Islariu	
	(2000) Breaksea Island, Albany, Western Australia : the Australian Maritime Safety Authority lighthouse
	conservation assessment / Considine and Griffiths Architects Pty Ltd, McDonald Hales and Associates, Muir
Breaksea Island	Environmental 54 leaves : ill., maps Considine and Griffiths Architects, Subiaco, W.A.
	ABBOTT, IAN (1981) Vegetation maps of four large islands near Albany, Western Australia / by Ian Abbott In:
Breaksea Island	Western Australian Herbarium research notes No. 5 (1981) p. 5-18 : maps
Breaksea Island	see Alexander Library extract for lighthouse history and photos
	Woodward, Harry P. (1917). The phosphatic deposits of Western Australia. Bulletin (Geological Survey of
Browse Island	Western Australia), No. 74, Report 61, 1919
	(1969) Rabbit problem on Carnac Island / Department of Fisheries and Fauna, Western Australia In: Department
Carnac Island	of Fisheries and Fauna, Western Australia, Fauna Bulletin p. 34-35
Carriad Island	(1969) Report on Carnac Island, Reserve no. 26646 / Department of Fisheries and Fauna, Western Australia In:
Cornee Joland	
Carnac Island	Department of Fisheries and Fauna, Western Australia, Fauna Bulletin p. 36-37
	(1978) System 6 Study : Conservation Reserves and National Parks Committee report [471] leaves : maps Dept.
Carnac Island	of Conservation & Environment, [Perth]
	(1981) The Darling System : Western Australia : proposals for parks and reserves : the system 6 study report to
Carnac Island	the Environmental Protection Authority xii, 347 p. : maps, plans Dept. of Conservation & Environment, Perth
	(1983) Conservation reserves for Western Australia as recommended by the Environmental Protection Authority.
	1983 : the Darling System, System 6. Part II, recommendations for specific localities p. 36-344 : maps Dept. of
Carnac Island	Conservation & Environment, Perth
Carriac Islanu	
	(1988) Interim guidelines for necessary operations for the Carnac Island Nature Reserve / Department of
<b>.</b>	Conservation and Land Management Draft [28] leaves Dept. of Conservation & Land Management, [Como,
Carnac Island	W.A.]
	(1990) Interim guidelines : Carnac Island Nature Reserve 38 p. : maps [Dept. of Conservation & Land
Carnac Island	Management], [Como, W.A.]
	(1995) Dive & snorkel sites in Western Australia 168 p. : ill. (some col.), maps Dept. of Conservation & Land
Carnac Island	Management, Como, W.A.
	(1997) Dive & snorkel sites in Western Australia 2nd ed. 176 p. : ill. (some col.), maps Dept. of Conservation &
Carnac Island	Land Management, Como, W.A.

Island, group	Reference
<b>.</b>	(1998) More dive & snorkel sites in Western Australia 160 p. : ill., maps Dept. of Conservation & Land
Carnac Island	Management, Como, W.A.
<b>A</b>	(1998) Perth's bushplan. Volume two, part B / prepared by Environmental Protection Authority [et al.] iii, 435 p. :
Carnac Island	col. map Dept. of Environmental Protection, Perth
	(2000) Bush forever : keeping the bush in the city. Volume 2, directory of Bush forever sites / Government of
Carnac Island	Western Australia ix, 530 p. : ill., col. map Dept. of Environmental Protection, Perth
	(2001) Carnac Island Nature Reserve : draft management plan, 2001 / Conservation Commission Western
	Australia, Department of Conservation and Land Management [24] p. : maps Dept. of Conservation & Land
Carnac Island	Management, Kensington, W.A.
	(2002) Dive & snorkel sites in Western Australia 3rd ed. 160 p. : ill. (some col.), maps Dept. of Conservation &
Carnac Island	Land Management, Como, W.A.
	(2002) Heaven for serpents? : a mark-recapture study of tiger snakes (Notechis scutatus) on Carnac Island,
Carnac Island	Western Australia / X. Bonnet [et al.] In: Austral ecology Vol. 27 (2002) p. 442
Carnac Island	(2002) Public input sought on plan for Carnac Island In: Landscope Vol. 17, no. 3 (2002) p. 6 : col. ill.
	(2003) Carnac Island Nature Reserve : analysis of public submissions to the draft management plan / Department
	of Conservation and Land Management for the Conservation Commission [23] leaves Dept. of Conservation &
Carnac Island	Land Management, Kensington, W.A.
	(2003) Carnac Island Nature Reserve : management plan, 2003 / Conservation Commission Western Australia,
	Department of Conservation and Land Management [17] p. : maps Dept. of Conservation & Land Management,
Carnac Island	Kensington, W.A.
ournao iolana	ABBOTT, I. (1978) Ecological notes on Carnac Island tiger snakes / I. Abbott In: Western Australian naturalist
Carnac Island	Vol. 14 (1978) p. 79-80
	ABBOTT, I. (2000) Long-term change in the floristic composition and vegetation structure of Carnac Island,
	Western Australia / Ian Abbott, Neville Marchant and Ray Cranfield Reprinted from: Journal of biogeography Vol.
Carnac Island	27 (2000) p. 333-346
Carriac Islanu	ABBOTT, IAN (1980) The distribution and cover of plant species on Carnac Island, Western Australia / by Ian
Corpos Island	Abbott In: Journal of the Royal Society of Western Australia Vol. 63 (1980) p. 39-45 : ill.
Carnac Island	Abbolt III. Journal of the Royal Society of Western Australia Vol. 65 (1960) p. 59-45 . III.
	Alexander Library Building & Ship Index. The small-pox scare. (1897). Quarantined passengers from the Bulimba
Carnac Island	complain about their living conditions at Carnac Island. The West Australian, 20 February 1897, p.6
<b>.</b>	BYFIELD, KYLIE (1989) Island interludes / Kylie Byfield In: Landscope Vol. 5, no. 1 (1989) p. 10-16 : col. ill., 1
Carnac Island	map
_	Graham, Gordon. (1980). Interim guidelines, Carnac Island Nature Reserve. Perth, W.A. : Department of
Carnac Island	Conservation and Land Management.
	IVESON, J. B. (1979) Salmonella and E. coli in the Owen Anchorage Cockburn Sound environment : a report on
	Public Health Department and Cockburn Sound Study Team investigations in coastal waters, effluents and fauna
	in the Owen Anchorage Cockburn Sound area including Carnac Island / by J.B. Iveson 14, [17] p. : 1 map Dept. of
Carnac Island	Health and Medical Services, Perth
	Ladyman, Mitchell. (2002). Did the showman's wife cause snakes to appear at Carnac? Subiaco Post, 19 Oct.
Carnac Island	2002, p.16,
	LANE, J. A. K. (1994) Report on count of silver gulls on Carnac and Penguin Islands on 18 May 1994 / J.A.K.
Carnac Island	Lane Dept. of Conservation & Land Management, Como, W.A.
	LANE, S. G. (1979) Breeding seabirds on Carnac Island, Western Australia / S.G. Lane In: Western Australian
Carnac Island	naturalist Vol. 14 (1979) p. 134-135
	MARSH, LOISETTE M. (1962) A survey of the fauna and flora of rocky shores of Carnac Island, Western Australia
Carnac Island	/ by Loisette M. Marsh and E.P. Hodgkin In: Western Australian naturalist Vol. 8 (1962) p. 62-72 : ill.
	MCARTHUR, W. M. (1957) Plant ecology of the coastal islands near Fremantle, W.A. / by W.M. McArthur In:
Carnac Island	Journal of the Royal Society of Western Australia Vol. 40 (1957) p. 46-64 : ill.
Carnac Island	NICHOLLS, LEXIE (1972) Oiling of fairy penguins / Lexie Nicholls In: Swans Vol. 3 (1972) p. 94
Carriac Island	ORSINI, JEAN-PAUL (2004) Human impacts on Australian sea lions, Neophoca cinerea, hauled out on Carnac
	Island (Perth, Western Australia) : implications for wildlife and tourism management / Jean- Paul Orsini xii, 134
Corpos Island	
Carnac Island	leaves : col. ill. J. Orsini, Murdoch, W.A.
<b>•</b> • • •	PEARSON, DAVID (2007) L'île des serpents : a twisted tale of tigers, Frenchmen and seagulls / by David Pearson
Carnac Island	and Xavier Bonnet In: Landscope Vol. 22, no. 3 (2007) p. 40-47 : col. ill.
	Phillips, Bruce F. (1959). Report on Carnac Island survey, 1955-1956. Perth : Author. 3rd Fl, Battye Stack Q
Carnac Island	574.9941 REP MISSING
	RIPPEY, ELIZABETH (1995) Plants of the Perth coast and islands / by Elizabeth Rippey ; with descriptions of the
Carnac Island	plants by Barbara Rowland xii, 292 p. : ill. (chiefly col.) ; col. maps University of W.A. Press, Nedlands, W.A.
	WATSON, J. A. L. (1959) The birds of Carnac Island, Western Australia / J.A.L. Watson In: Western Australian
Carnac Island	naturalist Vol. 6 (1959) p. 185-190
	WOOLLER, R. D. (1979) Multiple laying by the silver gull, Larus novaehollandiae Stephens, on Carnac Island,
Carnac Island	Western Australia / R.D. Wooller & J.N. Dunlop In: Australian wildlife research Vol. 6 (1979) p. 325-335
	ABBOTT, IAN (1978) The soils, flora, vegetation and vertebrate fauna of Chatham Island, Western Australia / by
Chatham Island	Ian Abbott and J.R. Watson In: Journal of the Royal Society of Western Australia Vol. 60 (1978) p. 65-70 : ill.

The second second	
Island, group	Reference (2004) Report on the results of the Western Australian Museum/Woodside Energy Ltd. Partnership to explore the
Dampier Archipelago	marine biodiversity of the Dampier Archipelago, Western Australia, 1998-2002 / edited by Diana S. Jones xv, 401 p., 28 p. of plates : col. ill., maps (some col.) Western Australian Museum, Perth
Dampier Archipelago	([1978?]) Environmental assessment of Nickol Bay, Dampier Archipelago : a proposal for trial bitterns discharge / Dampier Salt Limited 46 leaves : maps Dampier Salt, [Dampier, W.A.?]
Dampier Archipelago	([1979?]) Marine environment of Dampier Archipelago / Meagher and Le Provost 242 p. : ill., maps (some col.) Meagher & LeProvost, Perth
Dampier Archipelago	([1988]) Woodside's guide to fishing on the Dampier Archipelago. Volume 2 80 p. Woodside Offshore Petroleum, Perth
Dampier Archipelago	([1992?]) Woodside's guide to fishing on the Dampier Archipelago. Vol. III 80 p. : col. ill., 1 map Woodside Offshore Petroleum, [Perth]
Dampier Archipelago	(1978) Report on the marine fauna and flora of the Dampier Archipelago 1 v. Western Australian Museum, Perth
Dampier Archipelago	(1981) The report of the Dampier Archipelago recreation advisory committee : A Report to the Minister for Conservation and the Environment 11 p.
Dampier Archipelago	(1985) Scleractinian corals in the Dampier Archipelago and the implications for management of coral reefs in Western Australia 34 p. : ill., 1 map Dept. of Conservation & Environment, Perth
Dampier Archipelago	(1985) Woodside's guide to fishing on the Dampier Archipelago 80 p. Woodside Offshore Petroleum, Perth (1990) Interim guidelines for operations : Serrurier Island Nature reserve, July 1990 / compiled by G.A. Oliver 13,
Dampier Archipelago	[11] p. : maps Dept. of Conservation & Land Management, [Karratha, W.A.?]
Dampier Archipelago	(1990) The Dampier Archipelago : islands in the sun 1 pamphlet Dept. of Conservation & Land Management, [Como, W.A.]
Dampier Archipelago	(2000) Dampier Archipelago/Cape Preston : regional perspective 2000 / Sue Osborne [et al.] x, 74 p. : ill., maps (some col.) Dept. of Conservation & Land Management, Marine Conservation Branch, Fremantle, W.A.
	(2003) Proceedings of the twelfth International Marine Biological Workshop : the marine flora and fauna of Dampier, Western Australia : held in Dampier from 24 July to 11 August 2000. Volume 1 / edited by Fred E. Wells, Diana I. Walker and Diana S. Jones x, 289 p., [4] p. of plates : ill. (some col.), maps Western Australian Museum,
Dampier Archipelago	Perth
	(2003) Proceedings of the twelfth International Marine Biological Workshop : the marine flora and fauna of Dampier, Western Australia : held in Dampier from 24 July to 11 August 2000. Volume 2 / edited by Fred E. Wells,
Dampier Archipelago	Diana I. Walker and Diana S. Jones p. 291-587 : ill. (some col.), maps Western Australian Museum, Perth (2005) Assets of the marine and coastal environment of the Dampier Archipelago, Western Australia : a register :
Dampier Archipelago	July 2005 iii, 20 p. : ill. Maps Dept. of Industry & Resources, East Perth
Dampior Archinologo	(2005) Indicative management plan for the proposed Dampier Archipelago Marine Park and Cape Preston Marine Management Area, 2005 / Department of Conservation and Land Management, Marine Parks & Reserves
Dampier Archipelago	Authority viii, 146 p. : maps (some col.) Dept. of Conservation & Land Management, [Kensington, W.A.] ARMSTRONG, SHANNON (2007) Establishment of a long-term monitoring program for the proposed Dampier Archipelago Marine Park : marine science project plan / prepared by Shannon Armstrong 77 p. : col. ill., col. maps
Dampier Archipelago	+ 1 CD-ROM Dept. of Environment & Conservation, [Kensington, W.A.] BANCROFT, K. P. (1999) Planning and pre-declaration processes for a marine protected area in Dampier
	Archipelago region : Marine Reserve Implementation, Pilbara : a collaborative project between CALM Marine Conservation Branch and the Pilbara Regional Office : Marine Reserve Implementation, Pilbara / prepared by K.P. Bancroft ii, 8, 73 p. : col. Maps Dept. of Conservation & Land Management, Marine Conservation Branch,
Dampier Archipelago	Fremantle, W.A.
Dampier Archipelago	BANCROFT, K. P. (1999) Planning and pre-declaration processes for a marine protected area in the Montebello/Barrow islands region : Marine Reserve Implementation, Pilbara : a collaborative project between CALM Marine Conservation Branch and the Pilbara Regional Office / prepared by K.P. Bancroft ii, 8, 73 p. : col. maps Dept. of Conservation & Land Management, Marine Conservation Branch, Fremantle, W.A.
	BANCROFT, K. P. (1999) Resource assessment field survey of the Montebello/Barrow Islands and the Dampier
Dampier Archipelago	Archipelago/Cape Preston regions, 14-25 June 1999 : Marine Reserve Implementation, Pilbara : a collaborative project between CALM Marine Conservation Branch and the Pilbara Regional Office / prepared by K.P. Bancroft v, 24 leaves : col. maps Dept. of Conservation & Land Management, Marine Conservation Branch, Fremantle, W.A.
	BANCROFT, K. P. (2000) Developing a broadscale habitat map for the Montebello/Barrow islands and the Dampier Archipelago/Cape Preston regions : Marine Reserve Implementation, Pilbara : a collaborative project between CALM Marine Conservation Branch and the Pilbara Regional Office / prepared by K.P. Bancroft, M.W. Sheridan and J.A. Davidson iv, 59 p. : col. maps Dept. of Conservation & Land Management, Marine Conservation
Dampier Archipelago	Branch, Fremantle, W.A.
	BANCROFT, K. P. (2000) Marine wildlife distribution in the proposed Montebello/Barrow Islands and Dampier Archipelago/Cape Preston marine conservation reserves : Marine Reserve Implementation, Pilbara / prepared by K.P. Bancroft, J.A. Davidson and O. Looker iv, 26 p. : 2 col. maps + 1 CD-ROM Dept. of Conservation & Land
Dampier Archipelago	Management, Marine Conservation Branch, Fremantle, W.A. BANCROFT, K. P. (2000) The major marine habitats of the proposed Dampier Archipelago/Cape Preston Marine Conservation Reserve : Marine Reserve Implementation, Pilbara / prepared by K.P. Bancroft and M.W. Sheridan
Dampier Archipelago	iv, 32 p. : 2 col. maps + 1 CD-ROM Dept. of Conservation & Land Management, Marine Conservation Branch, Fremantle, W.A.

Island, group	Reference
isiana, group	BRADSHAW, E. (1995) Dates from archaeological excavations on the Pilbara coastline and islands of the
	Dampier Archipelago, Western Australia / E. Bradshaw Reprinted from: Australian archaeology Vol. 41 (1995) p
Dompior Archinologo	37-38
Dampier Archipelago	
	Burbidge, A.A. and Prince, R.I.T. (1972). The flora, fauna and planned usage of the Dampier Archipelago.
Dampier Archipelago	Department of Fisheries and Fauna Report. No. 11. Department of Fisheries and Fauna, Perth.
	BURBIDGE, ANDREW A. (1972) The fauna, flora and planned usage of the Dampier Archipelago / by A.A.
Dampier Archipelago	Burbidge and R.I.T. Prince 27 p. : ill., maps Dept. of Fisheries & Fauna, Perth
	CALE, PETER ([1984?]) Habitat selection in the two rodents Rattus tunneyii [i.e. tunneyi] and Pseudomys
	hermannsburgensis on islands of the Dampier Archipelago, Western Australia / by Peter Cale 46 p. : ill. P. Cale,
Dampier Archipelago	[Nedlands, W.A.?]
	CALM (2002). Dampier Archipelago island nature reserves and section 5(g) reserves management plan : issues
Dampier Archipelago	paper.
	CHAPPLE, ROBIN (2007) The Dampier Archipelago and the Burrup Peninsula : the values of indigenous heritage
	/ Robin Chapple In: Parks & Protected Areas Forum : a sense of place, for all people, for all time : program and
	proceedings (includes papers and abstracts), 23-26 September 2007 Esplanade Hotel, Fremantle, Western
Dampier Archipelago	Australia p. 65-68 Promaco Conventions, Canning Bridge, W.A.
Dampion / Tompolago	CHITTLEBOROUGH, R. G. (1983) The Dampier Archipelago marine study : a progress report / by R.G.
Dampier Archipelago	Chittleborough 12 p. : col. ill. Dept. of Conservation & Environment, [Perth]
	Chittleborough, R. G., (1983). The Dampier Archipelago marine study : a progress report. Dept. of Conservation
Domaior Archinologo	
Dampier Archipelago	and Environment. 3rd FI, Battye Shelves Q 574.52636 CHI CONNELL, G. W. (1983) Biogeography and community structure of insular herpetofaunas / by G.W. Connell i,
Dampier Archipelago	[142] leaves : col ill., maps G. Connell, Nedlands, W.A.
	DAVIDSON, J. A. (2003) Biological data from a habitat and spatial groundtruthing survey of the proposed Dampier
	Archipelago/Cape Preston Marine Conservation Reserve, 3-5 February 2003 / prepared by J.A. Davidson and
	A.K. Hill 11 leaves ; 1 CD-ROM Dept. of Conservation & Land Management, Marine Conservation Branch,
Dampier Archipelago	Fremantle, W.A.
	DRISCOLL, PETER (1996) A report on the issues affecting the use of the Dampier Archipelago / prepared by
Dampier Archipelago	Peter Driscoll 48 p. : maps Fisheries Dept., Perth
	Driscoll, Peter V. (1996). A report on the issues affecting the use of the Dampier Archipelago / prepared by Peter
	Driscoll, principal planning consultant LANDVISION Pty. Ltd. Perth, W.A. : Fisheries Department of Western
Dampier Archipelago	Australia. Fisheries management paper, 0819-4327 ; no. 90.
	FORDE, M. J. (1985) Technical report on suspended matter in Mermaid Sound, Dampier Archipelago / M.J. Forde
Dampier Archipelago	vi, 102 p. : ill., maps Dept. of Conservation & Environment, Perth
Dampier / tempelage	FRASER BEN (1996) Pearling and Aquaculture in the Dampier Archipelago. Existing and Proposed Operations. A
Dampier Archipelago	report for public comment 31 p.
	report of public confinent of p.
	Freeze Den (1996) Desting and equality in the Demain Archivelers , evicting and proceed exceptions a
Domoior Archinologo	Fraser, Ben. (1996). Pearling and aquaculture in the Dampier Archipelago : existing and proposed operations, a
Dampier Archipelago	report for public comment. Fisheries management paper ; no. 92. Fisheries Dept. of Western Australia,
	FROMONT, JANE (2004) Porifera (sponges) of the Dampier Archipelago, Western Australia : habitats and
	distribution / Jane Fromont In: Records of the Western Australian Museum. Supplement Vol. 66 (2004) p. 69-
Dampier Archipelago	100
	Gara, Tom. (199?) The aborigines of the Dampier Archipelago. Contact history of the Yaburara : an ethnohistory
Dampier Archipelago	of the Yaburara. 3rd FI, Battye Stack, Alexander Library Q 5.89915 GAR
	GRIFFITH, JANE K. (2004) Scleractinian corals collected during 1998 from the Dampier Archipelago, Western
Dampier Archipelago	Australia / Jane K. Griffith In: Records of the Western Australian Museum. Supplement
Dampier Archipelago	Hagan, Roz. (2006). Making their mark : Pilbara rock art. Landscope, Autumn 2006, p.6-10
	HEWITT, MELISSA A. (2004) Crustacea (excluding Cirripedia) of the Dampier Archipelago, Western Australia /
Dampier Archipelago	Melissa A. Hewitt In: Records of the Western Australian Museum. Supplement Vol. 66 (2004) p. 169-219
	HILL, A. K. (2000) Planning and pre-declaration processes for a marine protected area in Dampier
	Archipelago/Cape Preston region : Marine Reserve Implementation, Pilbara : a collaborative project between
	CALM Marine Conservation Branch and the Pilbara Regional Office / prepared by A.K. Hill & L.J. Jonker viii, 208
	p. : col. maps + 3 pamphlets + 1 CD-ROM Dept. of Conservation & Land Management, Marine Conservation
Dampier Archipelago	Branch, Fremantle, W.A.
Dampier Arompelago	branon, rionanao, w.x.
	HILL, A. K. (2001) Community participation in the declaration processes for the proposed Dampier
	Archipelago/Cape Preston and Montebello/Barrow Islands marine protected areas : Marine Reserve
	Implementation, Pilbara region : a collaborative project between Marine Conservation Branch and the Pilbara
Demoise And to the st	Regional Office of the Department of Conservation and Land Management / prepared by A.K. Hill ii, 7, [18] leaves
Dampier Archipelago	+ 1 CD-ROM Dept. of Conservation & Land Management, Marine Conservation Branch, Fremantle, W.A.
	HUISMAN, JOHN M. (2004) Marine benthic flora of the Dampier Archipelago, Western Australia / John M.
Dampier Archipelago	Huisman In: Records of the Western Australian Museum. Supplement Vol. 66 (2004) p. 61-68
	HUTCHINS, J. BARRY (2004) Fishes of the Dampier Archipelago, Western Australia / J. Barry Hutchins In:
Dampier Archipelago	Records of the Western Australian Museum. Supplement Vol. 66 (2004) p. 343-398
	JOHNSON, D. B. (1988) Report on surveys of the distribution, abundance and impact of Acanthaster planci on
	reefs within the Dampier Archipelago (Western Australia) April 1987 / D.B. Johnson and J.A. Stoddart 15 p. 1
Dampier Archipelago	reefs within the Dampier Archipelago (Western Australia) April 1987 / D.B. Johnson and J.A. Stoddart 15 p. : maps Australian Institute of Marine Science. Townsville. Old.
Dampier Archipelago	maps Australian Institute of Marine Science, Townsville, Qld.
Dampier Archipelago Dampier Archipelago	

, appoindint o lo a linit	
Island, group	Reference
Dampier Archipelago	JONES, DIANA S. (2004) Barnacles (Cirripedia: Thoracica) of the Dampier Archipelago, Western Australia / Diana S. Jones In: Records of the Western Australian Museum. Supplement Vol. 66 (2004) p. 121-157
	JONES, DIANA S. (2004) The Burrup Peninsula and Dampier Archipelago, Western Australia : an introduction to the history of its discovery and study, marine habitats and their flora and fauna / Diana S. Jones In: Records of the
Dampier Archipelago	Western Australian Museum. Supplement Vol. 66 (2004) p. 27-49 Kojan, C. J. (1994). The geology and mineral resources of the proposed Dampier Archipelago National Park.
Dampier Archipelago	Dept. of Minerals and Energy, Perth.
Dampier Archipelago	LeProvost, Semeniuk & Chalmer. (1982). A surveillance of birds utilising the intertidal flats of King Bay, Dampier Archipelago, Western Australia in February 1982 : prepared for Woodside Offshore Petroleum Pty. Ltd.
Dampier Archipelago	LONG, V. L. (1988) Dampier Archipelago flora survey 1987 : report prepared for Department of Conservation and Land Management / by V.L. Long 1 v. (various pagings) Dept. of Conservation & Land Management, [Perth?]
Dampier Archipelago	MACILROY, JACK (1979) Dampier Archipelago historic sites survey, 1979 : report prepared for the Australian Heritage Commission / Jack Macilroy 88, [18] leaves : ill. J. Macilroy, [Perth?]
Dampier Archipelago	Macilroy, Jack. (1980?). Dampier Archipelago historic sites survey 1979. Report prepared for the Australian Heritage Commission. 3rd FI, Battye Shelves Q 994.13 MCI
Dampier Archipelago	MARSH, LOISETTE M. (2004) Echinoderms of the Dampier Archipelago, Western Australia / Loisette M. Marsh & Susan M. Morrison In: Records of the Western Australian Museum. Supplement Vol. 66 (2004) p. 293-342 MILLS, D. A. (1985) A numerical hydrodynamic model applied to tidal dynamics in the Dampier Archipelago / D.A.
Dampier Archipelago	Mills 30 p. : ill., maps Dept. of Conservation & Environment, Perth
Dampier Archipelago	Moro, D. and Stanley, F. (2001). Pearls of the Pilbara. Landscope, Winter 2001, p. 34-40 MORO, DORIAN (2001) Pearls of the Pilbara / by Dorian Moro and Fran Stanley In: Landscope Vol. 16, no. 4
Dampier Archipelago	(2001) p. 34-40 : col. ill. MORRIS, K. (1985) The Dampier Archipelago, history, Cossack Reprinted from: Woodside's Guide to Fishing on
Dampier Archipelago	the Dampier Archipelago (1985) p. 6-7 MORRIS, K. (1985) Turtles of the Dampier Archipelago Reprinted from: Woodside's Guide to Fishing on the
Dampier Archipelago	Dampier Archipelago (1985) p. 20-22
Dampier Archipelago	MORRIS, K. (1988) The Dampier Archipelago, conservation values, guidelines for public use / K. Morris Reprinted from: Woodside's Guide to Fishing on the Dampier Archipelago. Volume 2 (1988) p. 6-7
Dampier Archipelago	MORRIS, K. D. (1989) The Dampier Archipelago : managing people in a nature reserve / K.D. Morris In: Occasional paper (Western Australia. Dept. of Conservation and Land Management) 2/89 p. 183-192 : 1 map MORRIS, KEITH ([1990]) Dampier Archipelago Nature Reserves : management plan 1990-2000 / prepared by
Dampier Archipelago	Keith Morris vi, 86 p. : maps Dept. of Conservation & Land Management, [Como, W.A.] MORRIS, KEITH (1984) Turtles of the Dampier Archipelago / by Keith Morris Reprinted from: Robe River roundup.
Dampier Archipelago	- Jun. 1984 p. 4-5 : col. ill.
Dampier Archipelago	MORRIS, KEITH (1985) The Dampier Archipelago / Keith Morris Reprinted from: Robe River roundup Mar. 1985 p. 6, 13 : col. ill.
Dampier Archipelago	MORRIS, KEITH (1987) Rodents of the Dampier Archipelago / by Keith Morris Reprinted from: Newsletter of the Australian Mammal Society Winter 1987 p. 23
· · · ·	MORRIS, KEITH (1989) Dampier Archipelago nature reserves : draft management plan, June 1989 / prepared by
Dampier Archipelago	Keith Morris 72 p. : 3 maps Dept. of Conservation & Land Management, Como, W.A. MORRISON, PETER F. (2004) A general description of the subtidal habitats of the Dampier Archipelago, Western
	Australia / Peter F. Morrison In: Records of the Western Australian Museum. Supplement Vol. 66 (2004) p. 51-
Dampier Archipelago	59 MORTON, S. R. (1995) Refugia for biological diversity in arid and semi-arid Australia : a report to the Biodiversity
	Unit of the Department of Environment, Sport and Territories / S.R. Morton, J. Short and R.D. Barker ; with an
Dampier Archipelago	appendix by G.A. Griffin and G. Pearce 171 p. : col. ill., maps Dept. of the Environment, Sport & Territories. Biodiversity Unit, Canberra
	Osborne, S. (2000). Dampier Archipelago/Cape Preston : regional perspective 2000. Marine Conservation Branch,
Dampier Archipelago	Dept. of Conservation and Land Management. 3rd Fl, Battye Shelves Q 333.9164 DAM OSBORNE, SUE (2000) An analysis of issues relating to the proposed Dampier Archipelago/Cape Preston Marine
	Conservation Reserve : Marine Reserve Implementation, Pilbara / prepared by Sue Osborne and Lauren Monks
Dampier Archipelago	iii, 29 leaves + 1 CD-ROM Dept. of Conservation & Land Management, Marine Conservation Branch, Fremantle, W.A.
Dampier Archipelago	PADGETT, ALLAN (1990) Dampier Archipelago nature reserves : summary of public submissions / Allan Padgett ii, 32 p. Dept. of Conservation & Land Management, [Como, W.A.]
· · · ·	PALING, E. I. (1986) Analysis of coral community data using multivariate techniques and their application to other
Dampier Archipelago	community data 28 p. Dept. of Conservation & Environment, Perth Paling, E. I. (1986). Analysis of coral community data using multivariate techniques, and their application to other
Dampier Archipelago	community data : Dampier Archipelago marine study. Perth : W.A. Dept. of Conservation and Environment. 3rd Fl, Battye Stack Q 593.6 PAL
	PALING, E. I. (1989) Nitrogen fixation (acetylene reduction) in nonheterocystous cyanobacterial mats from the Dampier Archipelago, Western Australia / E.I. Paling, A.J. McComb & J.S. Pate In: Australian journal of marine
Dampier Archipelago	and freshwater research Vol. 40 (1989) p. 147-153

Island, group	Reference
Dampier Archipelago	PATERSON, ALISTAIR (2004) Cultural heritage assessment & management proposal for historical archaeological sites : Dampier Archipelago, Western Australia / for Conservation and Land Management (Karratha) by Alistair Paterson, Corioli Souter 29 leaves : ill. [Dept. of Conservation & Land Management], Crawley, W.A.
	· · · · · · · · · · · · · · · · · · ·
Dampier Archipelago	PEART, RACHAEL A. (2004) Amphipoda (Crustacea) collected from the Dampier Archipelago, Western Australia / Rachael A. Peart In: Records of the Western Australian Museum. Supplement Vol. 66 (2004) p. 159-167
Dampier Archipelago	PRINCE, B. (2000) Turtle research in the Dampier Archipelago / B. Prince In: Marine Conservation Matters p. 11 REITSEMA, T. J. (1999) Imposex in Morula granulata as bioindicator of tributyltin (TBT) contamination in the Dampier Archipelago, Western Australia / T.J. Reitsema Reprinted from: Marine pollution bulletin Vol. 39 (1999)
Dampier Archipelago	p. 280-284 Rundle, Graeme (1994). Ecology and future of the Dampier Archipelago. WANPARA news, Aug/Sept 1994, p. 6-
Dampier Archipelago	13 SALOTTI, MARK (2004) Other marine invertebrates collected by the diving expedition DA1/98 in the Dampier
Dampier Archipelago	Archipelago, Western Australia / Mark Salotti, Jane K. Griffith & Jane Fromont In: Records of the Western Australian Museum. Supplement Vol. 66 (2004) p. 399-401 SEMENIUK, V. (1982) The marine environments of Dampier Archipelago / V. Semeniuk, P.N. Chalmer & I. le
Dampier Archipelago	Provost In: Journal of the Royal Society of Western Australia Vol. 65 (1982) p. 97-114 SEMENIUK, V. (1987) Mangroves of the Dampier Archipelago, Western Australia / V. Semeniuk & P.A.S. Wurm
Dampier Archipelago	In: Journal of the Royal Society of Western Australia Vol. 69 (1986) p. 29-87
Dampier Archipelago	Semeniuk, V. (1987). Mangroves of Dampier Archipelago .Journal of the Royal Society of Western Australia, 69(2), 29-87.
Dampier Archipelago	SIMPSON, C. J. (1989) Survey of crown-of-thorns starfish and coral communities in the Dampier Archipelago, Western Australia / C.J. Simpson and K.A. Grey 24 p. : maps Environmental Protection Authority, Perth
Dampier Archipelago	SIMPSON, CHRISTOPHER J. (1988) Ecology of scleractinian corals in the Dampier Archipelago, Western Australia 238 p. Environmental Protection Authority, Perth SLACK-SMITH, SHIRLEY M. (2004) A survey of the benthic molluscs of the Dampier Archipelago, Western Australia / Shirley M. Slack-Smith & Clay W. Bryce In: Records of the Western Australian Museum. Supplement
Dampier Archipelago	Vol. 66 (2004) p. 221-245 TALBOT, V. (1984) Heavy metal concentration in the oysters Saccostrea cuccullata and Saccostrea sp. (probably S. commercialis) from the Dampier Archipelago, Western Australia / V. Talbot 13 p. : ill., 1 map Dept. of
Dampier Archipelago	Conservation & Environment, Perth TALBOT, V. (1985) Heavy metal concentrations in the oysters Saccostrea cuccullata and Saccostrea sp. from the
Dampier Archipelago	Dampier Archipelago, Western Australia / V. Talbot In: Australian journal of marine and freshwater research Vol. 36 (1985) p. 169-175
Dampier Archipelago	TAYLOR, JOHN D. (2004) Diversity and distribution of subtidal benthic molluscs from the Dampier Archipelago, Western Australia : results of the 1999 dredge survey (DA2/99) / John D. Taylor & Emily A. Glover In: Records of the Western Australian Museum. Supplement Vol. 66 (2004) p. 247-291
	THOMSON, CAROLYN (1991) Islands in the sun / by Carolyn Thomson In: Landscope Vol. 6, no. 3 (1991) p. 48-
Dampier Archipelago Dampier Archipelago	52 : col. ill., maps Thomson, Carolyn. (1991). Dampier Archipelago. Landscope Autumn 1991, pp. 48-52.
Dampier Archipelago	TRUDGEN, MALCOLM (2001) Floristic analysis of vegetation site data from the Burrup Peninsula, Dolphin, Angel and Gidley islands with data from Cape Preston, the Chichester Ranges and other localities. Volume 2 of A flora, vegetation and floristic survey of the Burrup Peninsula, some adjoining areas and part of the Dampier Archipelago, with comparisons to the floristics of areas on the adjoining mainland / prepared by Malcolm Trudgen & E.A. Griffin for the Department of Mineral & Petroleum Resources [3], 51, 99 leaves M.E. Trudgen & Associates, Perth
Dampier Archipelago	TRUDGEN, MALCOLM (2002) A flora, vegetation and floristic survey of the Burrup Peninsula, some adjoining areas and part of the Dampier Archipelago, with comparisons to the floristics of areas on the adjoining mainland. Volume 1 / prepared by Malcolm Trudgen for the Department of Mineral & Petroleum Resources a-i, v, [283] leaves : ill., maps (some col.) + 3 maps M. Trudgen, Perth
	Virili, F.L. (1977). Aboriginal sites and rock art of the Dampier Archipelago, Western Australia : a preliminary
Dampier Archipelago	<ul> <li>vinin, F.L. (1977). Aboriginal sites and lock art of the Dampler Archipelago, western Australia and prehistoric Europe / edited by Peter J. Ucko, pp439-451. Alexander Library Q709.011 FOR (monograph), .b12873172.</li> <li>Western Australian Museum (1998). A survey for aboriginal sites in the Dampier Archipelago area : interim report.</li> </ul>
Dampier Archipelago	Consultancy report by Western Australian Museum to Maunsell and Partners, co-ordinators, for an environmental input study for Woodside Petroleum Development.
Dampier Archipelago	WHITELOCK, F. L. (1919) Notes on birds breeding in Dampier Archipelago, NW coast of Australia / F.L. Whitelock In: Emu Vol. 18 (1919) p. 240-253
Dampier Archipelago	WILSON, B. R. (1972) Western Australian coral reefs with preliminary notes on a study at Kendrew Island, Dampier Archipelago / by B.R. Wilson p. 47-58
	WOODS, PETER J. (1980) A report to the Dampier Archipelago Recreation Advisory Committee on the suitability of certain sites on Malus and West Lewis Islands for shack development / by Peter J. Woods 19, [7] leaves : maps
Dampier Archipelago Dampier Archipelago	P. Woods, Perth

Island, group	Reference
Dirk Hartog Island	(1999) Loggerhead turtles nesting [videorecording] 1 videocassette (ca. 5 min.) : sd., col. M. Dyson, [Perth] ABBOTT, I. (1977) New or interesting records of sixteen bird species from Bernier Island, Dirk Hartog Island, or Peron Peninsula, Shark Bay, Western Australia / I. Abbott In: Western Australian naturalist Vol. 14 (1977) p. 21-
Dirk Hartog Island	22
Dirk Hartog Island	Abbott, I. (1977). New or interesting records of sixteen bird species from Bernier Island, Dirk Hartog Island, or Peron Peninsula, Shark Bay, Western Australia. Western Australian Naturalist 14, 21-22.
Dirk Hartog Island	ALLENDER, B. M. (1969) The ghost crabs (Ocypode) of Dirk Hartog Island / B.M. Allender In: Western Australian naturalist Vol. 11 (1969) p. 59-65
Dirk Hartog Island	ASHBY, E. (1929) Notes on the fauna of Dirk Hartog Island, Western Australia. No. 2, Aves / E. Ashby Reprinted from: Transactions and proceedings of the Royal Society of South Australia Vol. 53 (1929) p. 54-61
Dirk Hartog Island	BAGLIN, DOUGLASS (1972) Islands of Australia / Douglass Baglin and Barbara Mullins 2nd ed. 144 p. : col. ill., maps Ure Smith, Sydney
	BURBIDGE, A. (????) Owl - Pellet remains from west coast wells. (25 degree 45 minutes South, 112 degree 57
Dirk Hartog Island	minutes East) Dirk Hartog Island 1 p. BURBIDGE, A. A. (1973) Here is a list of species from the deposits on Dirk Hartog Island, based on tooth- bearing
Dirk Hartog Island	specimens. 2 p.
Dirk Hartog Island	Burbidge, A. A. (2002). Our largest island. Landscope Summer 2001/02, p. 16-22.
Dirk Hartog Island	Burbidge, A.A. and George, A.S. (1978). The flora and fauna of Dirk Hartog Island, Western Australia. Journal of the Royal Society of Western Australia 60, 71-90.
	BURBIDGE, ANDREW (2001) Our largest island / by Andrew Burbidge In: Landscope Vol. 17, no. 2 (2001/02)
Dirk Hartog Island	p. 16- 22 : col. ill. BURBIDGE, ANDREW A. (1973) Report on a visit to Dirk Hartog Island with recommendations on the re-
	establishment of marsupials / by Andrew A. Burbidge and A.S. George 19, [10] leaves : maps [Dept. of Fisheries 8
Dirk Hartog Island	Fauna], [Perth]
	BURBIDGE, ANDREW A. (1978) The flora and fauna of Dirk Hartog Island, Western Australia / by A.A. Burbidge
Dirk Hartog Island	and A.S. George In: Journal of the Royal Society of Western Australia Vol. 60 (1977) p. 71-90 : ill.
Dirly Lloreton Jolond	Charles, David and Hall, Richard. (2003). Loggerhead turtles of Dirk Hartog Island, Shark Bay 2002. Report of
Dirk Hartog Island	Landscope expedition. Landscope expeditions, No. 47. DAVIES, S. J. J. F. (1975) The status of birds on Peron Peninsula and Dirk Hartog Island, Shark Bay, W.A. /
Dirk Hartog Island	S.J.J.F. Davies & G.S. Chapman In: Emu Vol. 75 (1975) p. 55-61
	MARYAN, B. (1984) New records of reptiles on Dirk Hartog Island, Western Australia / B. Maryan, D. Robinson &
Dirk Hartog Island	R. Browne-Cooper In: Western Australian naturalist Vol. 16 (1984) p. 8-10 McCaughan, K. (1943). [Dirk Hartog Island - experiences of a stockman on the island 14 years ago ie ca.1930].
Dirk Hartog Island	Walkabout, March 1943, p.25+,
Dirk Hartog Island	Morris, Keith. (1991-2). Landscope Summer 1991/1992, p. 28-33.
	MORTON, S. R. (1995) Refugia for biological diversity in arid and semi-arid Australia : a report to the Biodiversity Unit of the Department of Environment, Sport and Territories / S.R. Morton, J. Short and R.D. Barker ; with an
Dirk Hartog Island	appendix by G.A. Griffin and G. Pearce 171 p. : col. ill., maps Dept. of the Environment, Sport & Territories. Biodiversity Unit, Canberra
JIK Hartog Island	Pictorial Collection & Alexander Library Building. Collection of photographs of a seismic survey on Dirk Hartog
Dirk Hartog Island	Island [picture] (1970s?). 15 photoprints : b&w. 3rd FI, Battye Pictorial BA814 Vol. 356 PRINCE, R. I. T. (1997) Dirk Hartog Island loggerhead turtle nesting population study : report on the 1996/97
Dirk Hartog Island	seasonal work program 2 p.
	PRINCE, R. I. T. (1998) Dirk Hartog Island loggerhead turtle nesting population study : report on the 1997/98
Dirk Hartog Island	seasonal work program 5 p. PRINCE, R. I. T. (2000) Dirk Hartog island loggerhead turtle nesting population study : report on the 1999/2000
Dirk Hartog Island	seasonal work program Draft 9 p.
Dirk Hartog Island	PRINCE, R. I. T. Capture of dasyurids on Dirk Hartog Island
Dirk Llartan Jaland	PRINCE, R. I. T. Reintroduction of the banded hare wallaby (Lagostrophus fasciatus) to Dirk Hartog Island,
Dirk Hartog Island	Western Australia
	Private Archives Collection & Alexander Library Building. Daybook of Dirk Hartog Island station 1904 [microform].
Dirk Hartog Island	PUBLISHED [19]. 1 microfilm reel. Available for reference; not for Ioan. 3rd FI, Battye Microfilm ACC 2013A
Dirk Hartog Island	R.I.T. PRINCE (1999) Dirk Hartog Island loggerhead turtle nesting population study: report on the 1998/99 seasonal work program 6 p.
Sint hanog Island	SEDGWICK, L. E. (1968) Bird observations from Dirk Hartog Island / L.E. Sedgwick In: Western Australian
Dirk Hartog Island	naturalist Vol. 11 (1968) p. 21
Dirk Hartog Island	Short, J. and Turner, B. 1993. The distribution and abundance of the burrowing bettong (Marsupialia: Macropodoidea). Wildlife Research 20, 525-534.
	WELLS B. A. (1074) Deport on a visit to Dirk Harton Jaland August Contember 1072 with some above starting or
Dirk Hartog Island	WELLS, B. A. (1974) Report on a visit to Dirk Hartog Island, August-September 1973, with some observations on the fauna and flora / by B.A. and A.G. Wells In: Western Australian naturalist Vol. 13 (1974) p. 19-23
	Wells, B.A. and Wells, A.G. (1974) Report on a visit to Dirk Hartog Island August - September 1973 with some
Dirk Hartog Island	observations on the flora and fauna. Western Australian Naturalist 13, 19-23.
Dirk Hartog Island	WHITE, H. L. (1921) Description of new Australian eggs collected by F. Lawson Whitlock, R.A.O.U., at Dirk Hartog
MUK Harrod leiand	Island, Western Australia / by H.L. White In: Emu Vol. 20 (1921) p. 186-189

Island, group	Reference
	WHITLOCK, F. LAWSON (1921) Notes on Dirk Hartog Island and Peron Peninsula, Shark Bay, Western Australia
Dirk Hartog Island	/ by F. Lawson Whitlock In: Emu Vol. 20 (1921) p. 168-186
0	([2003]) World Heritage Area : Shark Bay / Department of Conservation and Land Management 27 pamphlets
Doole Island	Dept. of Conservation & Land Management, [Denham, W.A.]
	(1946) Regional studies of Dorre Island and Point Cloates area, Western Australia / Ministry of Post-War
De ele Jaland	
Doole Island	Reconstruction, Regional Planning Division 7 leaves Ministry of Post-War Reconstruction, [Canberra]
	(1962) The results of an expedition to Bernier and Dorre Islands, Shark Bay, Western Australia in July 1959 / by
Doole Island	W.D.L. Ride [et al] ; editor, A.J. Fraser 131 p. : ill., maps Fisheries Dept., Perth
Doole Island	(1970) Bernier and Dorre Islands management plan for conservation of fauna In: Swans Vol. 1, no. 1 (1970) p. 4
Doole Island	(1990) Shark Bay [videorecording] 1 videocassette (46 min.) : sd., col. Australian Screen Associates, Perth
	(1995) Marine biological survey of Bernier and Dorre Islands, Shark Bay : prepared for the Ocean Rescue 2000
Doole Island	Program (project number G009/93) / J.B. Hutchins [et al.] 117 p. Western Australian Museum, [Perth]
	(1997) The fluctuating abundance of endangered mammals on Bernier and Dorre Island, Western Australia :
Doole Island	conservation implications / Jeff Short [et al.] In: Australian mammalogy Vol. 20 (1997) p. 53-61
	(1998) Shark Bay terrestrial reserves draft management plan / Department of Conservation and Land
Doole Island	Management vi, 85 p. : maps Dept. of Conservation & Land Management, Como, W.A.
	(1999) Response to the draft management plan 1998 for Shark Bay terrestrial reserves / Association of Mining
Doole Island	and Exploration Companies (Inc) 7 leaves : 1 map Association of Mining and Exploration Companies, [Perth?]
	(2000) Shark Bay terrestrial reserves management plan : analysis of public submissions to the draft management
	plan / Department of Conservation and Land Management for the National Parks and Nature Conservation
Deele Jelend	
Doole Island	Authority v, 13 p. Dept. of Conservation & Land Management, Como, W.A.
	BAGLIN, DOUGLASS (1972) Islands of Australia / Douglass Baglin and Barbara Mullins 2nd ed. 144 p. : col. ill.,
Doole Island	maps Ure Smith, Sydney
	CALE, P. G. (1992) Annotated list of the birds of Dorre Island / P.G. Cale In: Western Australian naturalist Vol.
Doole Island	19 (1992) p. 43-48
	CLAYMORE, S. J. (1999) A floristic survey of the Shark Bay World Heritage Area : an interim report on surveys of
	Peron Peninsula, Edel Land, Bernier Island and Dorre Island / by S.J. Claymore and A.J. Markey 59, [8] leaves :
Doole Island	col. ill., 1 map Dept. of Conservation & Land Management, Woodvale, W.A.
	FRIEND, J. A. (1990) The water-rat, Hydromys chrysogaster (Muridae) on Dorre Island, W.A. / by J. Anthony
Doole Island	Friend and Neil D. Thomas In: Western Australian naturalist Vol. 18 (1990) p. 92-93
	FRIEND, J. ANTHONY (1987) The western barred bandicoot on Dorre Island, W.A. / J. Anthony Friend Reprinted
Doole Island	from: Newsletter of the Australian Mammal Society Winter 1987 p. 23
	HANCOCK, SUE (2000) Shark Bay terrestrial reserves management plan 2000-2009 / planning team, Sue
Doole Island	Hancock, Paul Brown, Burke Stephens vii, 84 p. : maps Dept. of Conservation & Land Management, Como, W.A.
	LIPFERT, O. (1910) A visit to Bernier and Dorre Islands during August and September 1910 / O. Lipfert In:
Doole Island	Records of the Western Australian Museum and Art Gallery Vol. 1 (1910) p. 98-101
	MORTON, S. R. (1995) Refugia for biological diversity in arid and semi-arid Australia : a report to the Biodiversity
	Unit of the Department of Environment, Sport and Territories / S.R. Morton, J. Short and R.D. Barker ; with an
	appendix by G.A. Griffin and G. Pearce 171 p. : col. ill., maps Dept. of the Environment, Sport & Territories.
Doole Island	Biodiversity Unit, Canberra
	NOAKES, NICOLE (2007) Report on western barred bandicoots from the Peron Captive Breeding Centre and
	Bernier and Dorre islands / Nicole Noakes Reprinted from: Proceedings of the Western Barred Bandicoot
	Symposium, 2007: Senate Conference Room, Murdoch University, 2nd February 2007 / editor, Mark Bennett p. 29-
Doole Island	31 Conference Organising Committee, Murdoch, W.A.
	PRINCE, R. I. T. (1969-1980) [Various papers of Bernier and Dorre Island / [collected by R.I.T. Prince] Various
Doole Island	papers [Dept. of Fisheries & Fauna], [Perth]
	REINHOLD, LINDA (2007) Bernier and Dorre : of marsupials, mice and men / by Linda Reinhold and Neil Thomas
Doole Island	Reprinted from: Landscope Vol. 22, no. 4 (2007) p. 46-52
	RICHARDS, J. D. (2001) Biology of banded (Lagostrophus fasciatus ) and rufous (Lagorchestes hirsutus) hare-
	wallabies (Diprotodontia: Macropodidae) on Dorre and Bernier Islands, Western Australia / J.D. Richards
Doole Island	Reprinted from: Wildlife research Vol. 28 (2001) p. 311-322
	SHORT, J. C. (1998) Ecology of the western barred bandicoot (Perameles bougainville) (Marsupialia:
	Peramelidae) on Dorre and Bernier Islands, Western Australia / J.C. Short, J.D. Richards & B. Turner In: Wildlife
Doole Island	research Vol. 25 (1998) p. 567-568
	SHORT, J. C. (1999) Ecology of burrowing bettongs, Bettongia lesueur (Marsupialia: Potoroidae) on Dorre and
Doole Island	Bernier Islands, Western Australia / J.C. Short & B. Turner In: Wildlife research Vol. 26 (1999) p. 651-669
	SHORT, JEFF (1988) The distribution and relative abundance of rare macropods and bandicoots on Barrow and
	Dorre Islands : final report to the National Kangaroo Monitoring Unit, Australian National Parks and Wildlife
	Service / Jeff Short, Bruce Turner, Peter Cale 51, [20] p. : maps CSIRO Division of Wildlife & Ecology, Midland,
Doole Island	W.A.
	SHORT, JEFF (1989) The distribution, relative abundance and habitat preferences of rare macropods and
	bandicoots on Barrow, Boodie, Bernier and Dorre Islands / Jeff Short, Bruce Turner, Christopher Majors viii, 64 p. :
Doole Island	ill. maps CSIRO Division of Wildlife & Ecology, Midland, W.A.

Island, group	Reference
	START, A. N. (1992) Conservation values of islands in Exmouth Gulf : a preliminary report / by A.N. Start and N.L.
Doole Island	McKenzie 11, [12] leaves : maps Dept. of Conservation & Land Management, [Woodvale, W.A.]
	THOMAS, N. Predation of loggerhead turtle hatchlings by the boodie (Bettongia lesueur) on Dorre Island, Western
Doole Island	Australia
Doole Island	THOMAS, NEIL (2003) The western barred bandicoot : warts and all! / by Neil Thomas and Tony Friend In:
Doole Island	Landscope Vol. 19, no. 1 (2003) p. 50-56 : col. ill., map
	WILLIAMS, ANDREW A. E. (1998) New records of butterflies (Lepidoptera) from Dorre Island, Western Australia /
	Andrew A.E. Williams, Michael D. Scanlon & Kathy J. Himbeck Reprinted from: Victorian entomologist Vol. 28
Doole Island	(1998) p. 55-58
	YOUNG, RICHARD (1995) Population differentiation in the burrowing bettong, Bettongia lesueur : determined
	using restriction fragment length polymorphisms (RFLP'S) of the mitochondrial genome / Richard Young 50 leaves
Deele Joland	
Doole Island	: ill. R. Young, [Bundoora, Vic.]
Dorre Island	?author (1992). Annotated list of the birds of Dorre Island. Western Australian Naturalist, 30 March 1992, p.43-48
	(1991) Application for exploration licences 70/823, 70/824, Doubtful Island Bay : Eucla Mining NL : report and
Doubtful Islands	recommendations of the Environmental Protection Authority 3, [4] p. Environmental Protection Authority, Perth
	(1994) Doubtful Islands area coastal plan. Stage 1, management of the coastal zone, Jerramungup Shire /
	Department of Planning and Urban Development, Shire of Jerramungup viii, 37 p. : ill., maps Dept. of Planning &
Doubtful Islands	Urban Development, Perth
	Abbott, I. (1980). The floras of 37 south-western Australian islands. WA Herbarium Reseaerch Notes No. 3, Feb
Doubtful Islands	1980, pp 19-46
	COCHRANE, ANNE (2005) Voyage to the Bay of Isles / by Anne Cochrane and Brent Barrett In: Landscope Vol.
Doubtful Islands	20, no. 4 (2005) p. 32-39 : col. ill.
Doubtful Islands	Craig, G. 1995). Jerramungup coastal management plan. Jerramungup, W.A : Shire of Jerramungup.
	Western Australia. Dept. of Planning and Urban Development. (1994). Management of the coastal zone -
	Jerramungup Shire. Stage 1. Doubtful Islands Area coastal plan. Department of Planning and Urban
Doubtful Islands	Development, Shire of Jerramungup.
	(2000) Eclipse Island, Albany, Western Australia : the Australian Maritime Safety Authority lighthouse conservation
	assessment / Considine and Griffiths Architects Pty Ltd, McDonald Hales and Associates, Muir Environmental 51
Colinea Joland	
Eclipse Island	leaves : ill., maps Considine and Griffiths Architects, Subiaco, W.A.
	ABBOTT, IAN (1981) Vegetation maps of four large islands near Albany, Western Australia / by Ian Abbott In:
Eclipse Island	Western Australian Herbarium research notes No. 5 (1981) p. 5-18 : maps
	FULLAGAR, P. J. (1976) Bird notes from a winter visit to Eclipse Island, Western Australia / P.J. Fullagar & G.F.
Eclipse Island	van Tets In: Western Australian naturalist Vol. 13 (1976) p. 136-144
Eclipse Island	see Alexander Library extract for lighthouse history and photos
Eclipse Island	WARHAM, J. (1955) The birds of Eclipse Island / J. Warham In: Emu Vol. 55 (1955) p. 165-169
•	
Eclipse Island	WARHAM, J. (1957) Eclipse Island birds / J. Warham In: Emu Vol. 57 (1957) p. 64
	Abbott, I. (1980). The floras of 37 south-western Australian islands. WA Herbarium Reseaerch Notes No. 3, Feb
Edwards Island	1980, рр 19-44
	([2003]) Turquoise Coast island nature reserves : analysis of public submissions, 2003 / Department of
	Conservation and Land Management, Conservation Commission of Western Australia 22 leaves Dept. of
Escape Island	Conservation & Land Management, Kensington, W.A.
Escape Island	
Escape Island	(1999) Dibblers released on Escape Island In: Landscope Vol. 15, no. 2 (1999/2000) p. 5 : col. ill.
	(2000) Escape Island, Jurien Bay, Western Australia : the Australian Maritime Safety Authority lighthouse
	conservation assessment / Considine and Griffiths Architects Pty Ltd, McDonald Hales and Associates, Muir
Escape Island	Environmental 41 leaves : ill., maps Considine and Griffiths Architects, Subiaco, W.A.
•	Environmental 41 leaves : ill., maps Considine and Griffiths Architects, Subiaco, W.A.
	Environmental 41 leaves : ill., maps Considine and Griffiths Architects, Subiaco, W.A. (2001) Dibblers escape to island In: Landscope Vol. 17, no. 1 (2001) p. 4 : col. ill.
•	Environmental 41 leaves : ill., maps Considine and Griffiths Architects, Subiaco, W.A. (2001) Dibblers escape to island In: Landscope Vol. 17, no. 1 (2001) p. 4 : col. ill. (2001) Turquoise Coast island nature reserves : draft management plan, 2001 / Department of Conservation and
Escape Island	Environmental 41 leaves : ill., maps Considine and Griffiths Architects, Subiaco, W.A.         (2001) Dibblers escape to island In: Landscope Vol. 17, no. 1 (2001) p. 4 : col. ill.         (2001) Turquoise Coast island nature reserves : draft management plan, 2001 / Department of Conservation and Land Management, Conservation Commission Western Australia vi, 59 p. : 2 maps Dept. of Conservation & Land
Escape Island	Environmental 41 leaves : ill., maps Considine and Griffiths Architects, Subiaco, W.A. (2001) Dibblers escape to island In: Landscope Vol. 17, no. 1 (2001) p. 4 : col. ill. (2001) Turquoise Coast island nature reserves : draft management plan, 2001 / Department of Conservation and Land Management, Conservation Commission Western Australia vi, 59 p. : 2 maps Dept. of Conservation & Land Management, Kensington, W.A.
Escape Island	Environmental 41 leaves : ill., maps Considine and Griffiths Architects, Subiaco, W.A.         (2001) Dibblers escape to island In: Landscope Vol. 17, no. 1 (2001) p. 4 : col. ill.         (2001) Turquoise Coast island nature reserves : draft management plan, 2001 / Department of Conservation and Land Management, Conservation Commission Western Australia vi, 59 p. : 2 maps Dept. of Conservation & Land Management, Kensington, W.A.         (2004) Turquoise Coast island nature reserves : management plan, 2004 / Department of Conservation and Land Management, Kensington, W.A.
Escape Island	Environmental 41 leaves : ill., maps Considine and Griffiths Architects, Subiaco, W.A. (2001) Dibblers escape to island In: Landscope Vol. 17, no. 1 (2001) p. 4 : col. ill. (2001) Turquoise Coast island nature reserves : draft management plan, 2001 / Department of Conservation and Land Management, Conservation Commission Western Australia vi, 59 p. : 2 maps Dept. of Conservation & Land Management, Kensington, W.A.
Escape Island Escape Island	<ul> <li>Environmental 41 leaves : ill., maps Considine and Griffiths Architects, Subiaco, W.A.</li> <li>(2001) Dibblers escape to island In: Landscope Vol. 17, no. 1 (2001) p. 4 : col. ill.</li> <li>(2001) Turquoise Coast island nature reserves : draft management plan, 2001 / Department of Conservation and Land Management, Conservation Commission Western Australia vi, 59 p. : 2 maps Dept. of Conservation &amp; Land Management, Kensington, W.A.</li> <li>(2004) Turquoise Coast island nature reserves : management plan, 2004 / Department of Conservation and Land Management, Conservation Commission of Western Australia v, 86 p. : 2 maps Dept. of Conservation &amp; Land Management, Conservation Commission of Western Australia v, 86 p. : 2 maps Dept. of Conservation &amp; Land</li> </ul>
Escape Island Escape Island	<ul> <li>Environmental 41 leaves : ill., maps Considine and Griffiths Architects, Subiaco, W.A.</li> <li>(2001) Dibblers escape to island In: Landscope Vol. 17, no. 1 (2001) p. 4 : col. ill.</li> <li>(2001) Turquoise Coast island nature reserves : draft management plan, 2001 / Department of Conservation and Land Management, Conservation Commission Western Australia vi, 59 p. : 2 maps Dept. of Conservation &amp; Land Management, Kensington, W.A.</li> <li>(2004) Turquoise Coast island nature reserves : management plan, 2004 / Department of Conservation and Land Management, Conservation Commission of Western Australia v, 86 p. : 2 maps Dept. of Conservation &amp; Land Management, Conservation Commission of Western Australia v, 86 p. : 2 maps Dept. of Conservation &amp; Land Management, Kensington, W.A.</li> </ul>
Escape Island Escape Island Escape Island	<ul> <li>Environmental 41 leaves : ill., maps Considine and Griffiths Architects, Subiaco, W.A.</li> <li>(2001) Dibblers escape to island In: Landscope Vol. 17, no. 1 (2001) p. 4 : col. ill.</li> <li>(2001) Turquoise Coast island nature reserves : draft management plan, 2001 / Department of Conservation and Land Management, Conservation Commission Western Australia vi, 59 p. : 2 maps Dept. of Conservation &amp; Land Management, Kensington, W.A.</li> <li>(2004) Turquoise Coast island nature reserves : management plan, 2004 / Department of Conservation and Land Management, Conservation Commission of Western Australia v, 86 p. : 2 maps Dept. of Conservation and Land Management, Conservation Commission of Western Australia v, 86 p. : 2 maps Dept. of Conservation &amp; Land Management, Kensington, W.A.</li> <li>Abbott, I. (1980). The floras of 37 south-western Australian islands. WA Herbarium Research Notes No. 3, Feb</li> </ul>
Escape Island Escape Island Escape Island	<ul> <li>Environmental 41 leaves : ill., maps Considine and Griffiths Architects, Subiaco, W.A.</li> <li>(2001) Dibblers escape to island In: Landscope Vol. 17, no. 1 (2001) p. 4 : col. ill.</li> <li>(2001) Turquoise Coast island nature reserves : draft management plan, 2001 / Department of Conservation and Land Management, Conservation Commission Western Australia vi, 59 p. : 2 maps Dept. of Conservation &amp; Land Management, Kensington, W.A.</li> <li>(2004) Turquoise Coast island nature reserves : management plan, 2004 / Department of Conservation and Land Management, Conservation Commission of Western Australia v, 86 p. : 2 maps Dept. of Conservation and Land Management, Conservation Commission of Western Australia v, 86 p. : 2 maps Dept. of Conservation &amp; Land Management, Kensington, W.A.</li> <li>Abbott, I. (1980). The floras of 37 south-western Australian islands. WA Herbarium Research Notes No. 3, Feb 1980, pp 19-41</li> </ul>
Escape Island Escape Island Escape Island	<ul> <li>Environmental 41 leaves : ill., maps Considine and Griffiths Architects, Subiaco, W.A.</li> <li>(2001) Dibblers escape to island In: Landscope Vol. 17, no. 1 (2001) p. 4 : col. ill.</li> <li>(2001) Turquoise Coast island nature reserves : draft management plan, 2001 / Department of Conservation and Land Management, Conservation Commission Western Australia vi, 59 p. : 2 maps Dept. of Conservation &amp; Land Management, Kensington, W.A.</li> <li>(2004) Turquoise Coast island nature reserves : management plan, 2004 / Department of Conservation and Land Management, Conservation Commission of Western Australia v, 86 p. : 2 maps Dept. of Conservation and Land Management, Conservation Commission of Western Australia v, 86 p. : 2 maps Dept. of Conservation &amp; Land Management, Kensington, W.A.</li> <li>Abbott, I. (1980). The floras of 37 south-western Australian islands. WA Herbarium Reseaerch Notes No. 3, Feb 1980, pp 19-41</li> <li>MORO, D. (2003) Translocation of captive-bred dibblers Parantechinus apicalis (Marsupialia : Dasyuridae) to</li> </ul>
Escape Island Escape Island Escape Island Escape Island	<ul> <li>Environmental 41 leaves : ill., maps Considine and Griffiths Architects, Subiaco, W.A.</li> <li>(2001) Dibblers escape to island In: Landscope Vol. 17, no. 1 (2001) p. 4 : col. ill.</li> <li>(2001) Turquoise Coast island nature reserves : draft management plan, 2001 / Department of Conservation and Land Management, Conservation Commission Western Australia vi, 59 p. : 2 maps Dept. of Conservation &amp; Land Management, Kensington, W.A.</li> <li>(2004) Turquoise Coast island nature reserves : management plan, 2004 / Department of Conservation and Land Management, Kensington, W.A.</li> <li>(2004) Turquoise Coast island nature reserves : management plan, 2004 / Department of Conservation and Land Management, Conservation Commission of Western Australia v, 86 p. : 2 maps Dept. of Conservation &amp; Land Management, Kensington, W.A.</li> <li>Abbott, I. (1980). The floras of 37 south-western Australian islands. WA Herbarium Reseaerch Notes No. 3, Feb 1980, pp 19-41</li> <li>MORO, D. (2003) Translocation of captive-bred dibblers Parantechinus apicalis (Marsupialia : Dasyuridae) to Escape Island, Western Australia / D. Moro In: Biological conservation</li> </ul>
Escape Island Escape Island Escape Island Escape Island	<ul> <li>Environmental 41 leaves : ill., maps Considine and Griffiths Architects, Subiaco, W.A.</li> <li>(2001) Dibblers escape to island In: Landscope Vol. 17, no. 1 (2001) p. 4 : col. ill.</li> <li>(2001) Turquoise Coast island nature reserves : draft management plan, 2001 / Department of Conservation and Land Management, Conservation Commission Western Australia vi, 59 p. : 2 maps Dept. of Conservation &amp; Land Management, Kensington, W.A.</li> <li>(2004) Turquoise Coast island nature reserves : management plan, 2004 / Department of Conservation and Land Management, Conservation Commission of Western Australia v, 86 p. : 2 maps Dept. of Conservation and Land Management, Conservation Commission of Western Australia v, 86 p. : 2 maps Dept. of Conservation &amp; Land Management, Kensington, W.A.</li> <li>Abbott, I. (1980). The floras of 37 south-western Australian islands. WA Herbarium Reseaerch Notes No. 3, Feb 1980, pp 19-41</li> <li>MORO, D. (2003) Translocation of captive-bred dibblers Parantechinus apicalis (Marsupialia : Dasyuridae) to</li> </ul>
Escape Island Escape Island Escape Island Escape Island	<ul> <li>Environmental 41 leaves : ill., maps Considine and Griffiths Architects, Subiaco, W.A.</li> <li>(2001) Dibblers escape to island In: Landscope Vol. 17, no. 1 (2001) p. 4 : col. ill.</li> <li>(2001) Turquoise Coast island nature reserves : draft management plan, 2001 / Department of Conservation and Land Management, Conservation Commission Western Australia vi, 59 p. : 2 maps Dept. of Conservation &amp; Land Management, Kensington, W.A.</li> <li>(2004) Turquoise Coast island nature reserves : management plan, 2004 / Department of Conservation and Land Management, Kensington, W.A.</li> <li>(2004) Turquoise Coast island nature reserves : management plan, 2004 / Department of Conservation and Land Management, Conservation Commission of Western Australia v, 86 p. : 2 maps Dept. of Conservation &amp; Land Management, Kensington, W.A.</li> <li>Abbott, I. (1980). The floras of 37 south-western Australian islands. WA Herbarium Research Notes No. 3, Feb 1980, pp 19-41</li> <li>MORO, D. (2003) Translocation of captive-bred dibblers Parantechinus apicalis (Marsupialia : Dasyuridae) to Escape Island, Western Australia / D. Moro In: Biological conservation</li> <li>MORO, D. (2003) Translocation of captive-bred marsupial dibblers, Parantechinus apicalis (Marsupialia :</li> </ul>
Escape Island Escape Island Escape Island Escape Island Escape Island	<ul> <li>Environmental 41 leaves : ill., maps Considine and Griffiths Architects, Subiaco, W.A.</li> <li>(2001) Dibblers escape to island In: Landscope Vol. 17, no. 1 (2001) p. 4 : col. ill.</li> <li>(2001) Turquoise Coast island nature reserves : draft management plan, 2001 / Department of Conservation and Land Management, Conservation Commission Western Australia vi, 59 p. : 2 maps Dept. of Conservation &amp; Land Management, Kensington, W.A.</li> <li>(2004) Turquoise Coast island nature reserves : management plan, 2004 / Department of Conservation and Land Management, Kensington, W.A.</li> <li>(2004) Turquoise Coast island nature reserves : management plan, 2004 / Department of Conservation and Land Management, Conservation Commission of Western Australia v, 86 p. : 2 maps Dept. of Conservation &amp; Land Management, Kensington, W.A.</li> <li>Abbott, I. (1980). The floras of 37 south-western Australian islands. WA Herbarium Research Notes No. 3, Feb 1980, pp 19-41</li> <li>MORO, D. (2003) Translocation of captive-bred dibblers Parantechinus apicalis (Marsupialia : Dasyuridae) to Escape Island, Western Australia / D. Moro In: Biological conservation</li> <li>MORO, D. (2003) Translocation of captive-bred marsupial dibblers, Parantechinus apicalis (Marsupialia : Dasyuridae) to Escape Island, Western Australia / D. Moro Reprinted from: Newsletter of the Australian Mammal</li> </ul>
Escape Island Escape Island Escape Island Escape Island Escape Island	<ul> <li>Environmental 41 leaves : ill., maps Considine and Griffiths Architects, Subiaco, W.A.</li> <li>(2001) Dibblers escape to island In: Landscope Vol. 17, no. 1 (2001) p. 4 : col. ill.</li> <li>(2001) Turquoise Coast island nature reserves : draft management plan, 2001 / Department of Conservation and Land Management, Conservation Commission Western Australia vi, 59 p. : 2 maps Dept. of Conservation &amp; Land Management, Kensington, W.A.</li> <li>(2004) Turquoise Coast island nature reserves : management plan, 2004 / Department of Conservation and Land Management, Kensington, W.A.</li> <li>(2004) Turquoise Coast island nature reserves : management plan, 2004 / Department of Conservation and Land Management, Conservation Commission of Western Australia v, 86 p. : 2 maps Dept. of Conservation &amp; Land Management, Kensington, W.A.</li> <li>Abbott, I. (1980). The floras of 37 south-western Australian islands. WA Herbarium Research Notes No. 3, Feb 1980, pp 19-41</li> <li>MORO, D. (2003) Translocation of captive-bred dibblers Parantechinus apicalis (Marsupialia : Dasyuridae) to Escape Island, Western Australia / D. Moro In: Biological conservation</li> <li>MORO, D. (2003) Translocation of captive-bred marsupial dibblers, Parantechinus apicalis (Marsupialia : Dasyuridae) to Escape Island, Western Australia / D. Moro Reprinted from: Newsletter of the Australian Mammal Society Oct. 2003 p. 27-28</li> </ul>
Escape Island Escape Island Escape Island Escape Island Escape Island	<ul> <li>Environmental 41 leaves : ill., maps Considine and Griffiths Architects, Subiaco, W.A.</li> <li>(2001) Dibblers escape to island In: Landscope Vol. 17, no. 1 (2001) p. 4 : col. ill.</li> <li>(2001) Turquoise Coast island nature reserves : draft management plan, 2001 / Department of Conservation and Land Management, Conservation Commission Western Australia vi, 59 p. : 2 maps Dept. of Conservation &amp; Land Management, Kensington, W.A.</li> <li>(2004) Turquoise Coast island nature reserves : management plan, 2004 / Department of Conservation and Land Management, Kensington, W.A.</li> <li>(2004) Turquoise Coast island nature reserves : management plan, 2004 / Department of Conservation and Land Management, Conservation Commission of Western Australia v, 86 p. : 2 maps Dept. of Conservation &amp; Land Management, Kensington, W.A.</li> <li>Abbott, I. (1980). The floras of 37 south-western Australian islands. WA Herbarium Research Notes No. 3, Feb 1980, pp 19-41</li> <li>MORO, D. (2003) Translocation of captive-bred dibblers Parantechinus apicalis (Marsupialia : Dasyuridae) to Escape Island, Western Australia / D. Moro In: Biological conservation</li> <li>MORO, D. (2003) Translocation of captive-bred marsupial dibblers, Parantechinus apicalis (Marsupialia : Dasyuridae) to Escape Island, Western Australia / D. Moro Reprinted from: Newsletter of the Australian Mammal Society Oct. 2003 p. 27-28</li> <li>START, A. N. (1998) Dibbler translocation : Escape Island : an assessment of its suitability as a recipient location</li> </ul>
Escape Island Escape Island Escape Island Escape Island Escape Island	<ul> <li>Environmental 41 leaves : ill., maps Considine and Griffiths Architects, Subiaco, W.A.</li> <li>(2001) Dibblers escape to island In: Landscope Vol. 17, no. 1 (2001) p. 4 : col. ill.</li> <li>(2001) Turquoise Coast island nature reserves : draft management plan, 2001 / Department of Conservation and Land Management, Conservation Commission Western Australia vi, 59 p. : 2 maps Dept. of Conservation &amp; Land Management, Kensington, W.A.</li> <li>(2004) Turquoise Coast island nature reserves : management plan, 2004 / Department of Conservation and Land Management, Kensington, W.A.</li> <li>(2004) Turquoise Coast island nature reserves : management plan, 2004 / Department of Conservation and Land Management, Conservation Commission of Western Australia v, 86 p. : 2 maps Dept. of Conservation &amp; Land Management, Kensington, W.A.</li> <li>Abbott, I. (1980). The floras of 37 south-western Australian islands. WA Herbarium Research Notes No. 3, Feb 1980, pp 19-41</li> <li>MORO, D. (2003) Translocation of captive-bred dibblers Parantechinus apicalis (Marsupialia : Dasyuridae) to Escape Island, Western Australia / D. Moro In: Biological conservation</li> <li>MORO, D. (2003) Translocation of captive-bred marsupial dibblers, Parantechinus apicalis (Marsupialia : Dasyuridae) to Escape Island, Western Australia / D. Moro Reprinted from: Newsletter of the Australian Mammal Society Oct. 2003 p. 27-28</li> </ul>
Escape Island Escape Island Escape Island Escape Island Escape Island	<ul> <li>Environmental 41 leaves : ill., maps Considine and Griffiths Architects, Subiaco, W.A.</li> <li>(2001) Dibblers escape to island In: Landscope Vol. 17, no. 1 (2001) p. 4 : col. ill.</li> <li>(2001) Turquoise Coast island nature reserves : draft management plan, 2001 / Department of Conservation and Land Management, Conservation Commission Western Australia vi, 59 p. : 2 maps Dept. of Conservation &amp; Land Management, Kensington, W.A.</li> <li>(2004) Turquoise Coast island nature reserves : management plan, 2004 / Department of Conservation and Land Management, Kensington, W.A.</li> <li>(2004) Turquoise Coast island nature reserves : management plan, 2004 / Department of Conservation and Land Management, Conservation Commission of Western Australia v, 86 p. : 2 maps Dept. of Conservation &amp; Land Management, Kensington, W.A.</li> <li>Abbott, I. (1980). The floras of 37 south-western Australian islands. WA Herbarium Research Notes No. 3, Feb 1980, pp 19-41</li> <li>MORO, D. (2003) Translocation of captive-bred dibblers Parantechinus apicalis (Marsupialia : Dasyuridae) to Escape Island, Western Australia / D. Moro In: Biological conservation</li> <li>MORO, D. (2003) Translocation of captive-bred marsupial dibblers, Parantechinus apicalis (Marsupialia : Dasyuridae) to Escape Island, Western Australia / D. Moro Reprinted from: Newsletter of the Australian Mammal Society Oct. 2003 p. 27-28</li> <li>START, A. N. (1998) Dibbler translocation : Escape Island : an assessment of its suitability as a recipient location</li> </ul>
Escape Island Escape Island Escape Island Escape Island Escape Island	<ul> <li>Environmental 41 leaves : ill., maps Considine and Griffiths Architects, Subiaco, W.A.</li> <li>(2001) Dibblers escape to island In: Landscope Vol. 17, no. 1 (2001) p. 4 : col. ill.</li> <li>(2001) Turquoise Coast island nature reserves : draft management plan, 2001 / Department of Conservation and Land Management, Conservation Commission Western Australia vi, 59 p. : 2 maps Dept. of Conservation &amp; Land Management, Kensington, W.A.</li> <li>(2004) Turquoise Coast island nature reserves : management plan, 2004 / Department of Conservation and Land Management, Conservation Commission of Western Australia v, 86 p. : 2 maps Dept. of Conservation and Land Management, Conservation Commission of Western Australia v, 86 p. : 2 maps Dept. of Conservation &amp; Land Management, Kensington, W.A.</li> <li>Abbott, I. (1980). The floras of 37 south-western Australian islands. WA Herbarium Reseaerch Notes No. 3, Feb 1980, pp 19-41</li> <li>MORO, D. (2003) Translocation of captive-bred dibblers Parantechinus apicalis (Marsupialia : Dasyuridae) to Escape Island, Western Australia / D. Moro In: Biological conservation</li> <li>MORO, D. (2003) Translocation of captive-bred marsupial dibblers, Parantechinus apicalis (Marsupialia : Dasyuridae) to Escape Island, Western Australia / D. Moro Reprinted from: Newsletter of the Australian Mammal Society Oct. 2003 p. 27-28</li> <li>START, A. N. (1998) Dibbler translocation : Escape Island : an assessment of its suitability as a recipient location for dibblers / A.N. Start, A.A. Burbidge and P.J. Fuller [8] p. Dept. of Conservation &amp; Land Management, Wanneroo, W.A.</li> </ul>
Escape Island Escape Island Escape Island Escape Island Escape Island	<ul> <li>Environmental 41 leaves : ill., maps Considine and Griffiths Architects, Subiaco, W.A.</li> <li>(2001) Dibblers escape to island In: Landscope Vol. 17, no. 1 (2001) p. 4 : col. ill.</li> <li>(2001) Turquoise Coast island nature reserves : draft management plan, 2001 / Department of Conservation and Land Management, Conservation Commission Western Australia vi, 59 p. : 2 maps Dept. of Conservation &amp; Land Management, Kensington, W.A.</li> <li>(2004) Turquoise Coast island nature reserves : management plan, 2004 / Department of Conservation and Land Management, Conservation Commission of Western Australia v, 86 p. : 2 maps Dept. of Conservation and Land Management, Kensington, W.A.</li> <li>(2004) Turquoise Coast island nature reserves : management plan, 2004 / Department of Conservation and Land Management, Kensington, W.A.</li> <li>Abbott, I. (1980). The floras of 37 south-western Australian islands. WA Herbarium Research Notes No. 3, Feb 1980, pp 19-41</li> <li>MORO, D. (2003) Translocation of captive-bred dibblers Parantechinus apicalis (Marsupialia : Dasyuridae) to Escape Island, Western Australia / D. Moro In: Biological conservation</li> <li>MORO, D. (2003) Translocation of captive-bred marsupial dibblers, Parantechinus apicalis (Marsupialia : Dasyuridae) to Escape Island, Western Australia / D. Moro Reprinted from: Newsletter of the Australian Mammal Society Oct. 2003 p. 27-28</li> <li>START, A. N. (1998) Dibbler translocation : Escape Island : an assessment of its suitability as a recipient location for dibblers / A.N. Start, A.A. Burbidge and P.J. Fuller [8] p. Dept. of Conservation &amp; Land Management, Wanneroo, W.A.</li> <li>START, A. N. (1998) Translocation proposal : dibbler (Parantechinus apicalis) from Perth Zoo to Escape Island,</li> </ul>
Escape Island Escape Island Escape Island Escape Island Escape Island Escape Island	<ul> <li>Environmental 41 leaves : ill., maps Considine and Griffiths Architects, Subiaco, W.A.</li> <li>(2001) Dibblers escape to island In: Landscope Vol. 17, no. 1 (2001) p. 4 : col. ill.</li> <li>(2001) Turquoise Coast island nature reserves : draft management plan, 2001 / Department of Conservation and Land Management, Conservation Commission Western Australia vi, 59 p. : 2 maps Dept. of Conservation &amp; Land Management, Kensington, W.A.</li> <li>(2004) Turquoise Coast island nature reserves : management plan, 2004 / Department of Conservation and Land Management, Kensington, W.A.</li> <li>(2004) Turquoise Coast island nature reserves : management plan, 2004 / Department of Conservation and Land Management, Conservation Commission of Western Australia v, 86 p. : 2 maps Dept. of Conservation &amp; Land Management, Kensington, W.A.</li> <li>Abbott, I. (1980). The floras of 37 south-western Australian islands. WA Herbarium Research Notes No. 3, Feb 1980, pp 19-41</li> <li>MORO, D. (2003) Translocation of captive-bred dibblers Parantechinus apicalis (Marsupialia : Dasyuridae) to Escape Island, Western Australia / D. Moro In: Biological conservation</li> <li>MORO, D. (2003) Translocation of captive-bred marsupial dibblers, Parantechinus apicalis (Marsupialia : Dasyuridae) to Escape Island, Western Australia / D. Moro Reprinted from: Newsletter of the Australian Mammal Society Oct. 2003 p. 27-28</li> <li>START, A. N. (1998) Dibbler translocation : Escape Island : an assessment of its suitability as a recipient location for dibblers / A.N. Start, A.A. Burbidge and P.J. Fuller [8] p. Dept. of Conservation &amp; Land Management, Wanneroo, W.A.</li> <li>START, A. N. (1998) Translocation proposal : dibbler (Parantechinus apicalis) from Perth Zoo to Escape Island, Jurien Bay, October 1998 / by A.N. Start for the Dibbler Recovery Team 9, [13] p. Dept. of Conservation &amp; Land</li> </ul>
Escape Island	<ul> <li>Environmental 41 leaves : ill., maps Considine and Griffiths Architects, Subiaco, W.A.</li> <li>(2001) Dibblers escape to island In: Landscope Vol. 17, no. 1 (2001) p. 4 : col. ill.</li> <li>(2001) Turquoise Coast island nature reserves : draft management plan, 2001 / Department of Conservation and Land Management, Conservation Commission Western Australia vi, 59 p. : 2 maps Dept. of Conservation &amp; Land Management, Kensington, W.A.</li> <li>(2004) Turquoise Coast island nature reserves : management plan, 2004 / Department of Conservation and Land Management, Kensington, W.A.</li> <li>(2004) Turquoise Coast island nature reserves : management plan, 2004 / Department of Conservation and Land Management, Kensington, W.A.</li> <li>Abbott, I. (1980). The floras of 37 south-western Australia v, 86 p. : 2 maps Dept. of Conservation &amp; Land Management, Kensington, W.A.</li> <li>Abbott, I. (1980). The floras of 37 south-western Australian islands. WA Herbarium Reseaerch Notes No. 3, Feb 1980, pp 19-41</li> <li>MORO, D. (2003) Translocation of captive-bred dibblers Parantechinus apicalis (Marsupialia : Dasyuridae) to Escape Island, Western Australia / D. Moro In: Biological conservation</li> <li>MORO, D. (2003) Translocation of captive-bred marsupial dibblers, Parantechinus apicalis (Marsupialia : Dasyuridae) to Escape Island, Western Australia / D. Moro Reprinted from: Newsletter of the Australian Mammal Society Oct. 2003 p. 27-28</li> <li>START, A. N. (1998) Dibbler translocation : Escape Island : an assessment of its suitability as a recipient location for dibblers / A.N. Start, A.A. Burbidge and P.J. Fuller [8] p. Dept. of Conservation &amp; Land Management, Wanneroo, W.A.</li> <li>START, A. N. (1998) Translocation proposal : dibbler (Parantechinus apicalis) from Perth Zoo to Escape Island, Jurien Bay, October 1998 / by A.N. Start for the Dibbler Recovery Team 9, [13] p. Dept. of Conservation &amp; Land Management, Wanneroo, W.A.</li> </ul>
	<ul> <li>Environmental 41 leaves : ill., maps Considine and Griffiths Architects, Subiaco, W.A.</li> <li>(2001) Dibblers escape to island In: Landscope Vol. 17, no. 1 (2001) p. 4 : col. ill.</li> <li>(2001) Turquoise Coast island nature reserves : draft management plan, 2001 / Department of Conservation and Land Management, Conservation Commission Western Australia vi, 59 p. : 2 maps Dept. of Conservation &amp; Land Management, Kensington, W.A.</li> <li>(2004) Turquoise Coast island nature reserves : management plan, 2004 / Department of Conservation and Land Management, Kensington, W.A.</li> <li>(2004) Turquoise Coast island nature reserves : management plan, 2004 / Department of Conservation and Land Management, Kensington, W.A.</li> <li>(2004) Turquoise Coast island nature reserves : management plan, 2004 / Department of Conservation and Land Management, Kensington, W.A.</li> <li>(2004) Turquoise Coast island nature reserves : management plan, 2004 / Department of Conservation and Land Management, Kensington, W.A.</li> <li>(2004) Turquoise Coast island nature reserves : management plan, 2004 / Department of Conservation and Land Management, Kensington, W.A.</li> <li>Abbott, I. (1980). The floras of 37 south-western Australia v, 86 p. : 2 maps Dept. of Conservation &amp; Land Management, Kensington of captive-bred dibblers Parantechinus apicalis (Marsupialia : Dasyuridae) to Escape Island, Western Australia / D. Moro In: Biological conservation</li> <li>MORO, D. (2003) Translocation of captive-bred marsupial dibblers, Parantechinus apicalis (Marsupialia : Dasyuridae) to Escape Island, Western Australia / D. Moro Reprinted from: Newsletter of the Australian Mammal Society Oct. 2003 p. 27-28</li> <li>START, A. N. (1998) Dibbler translocation : Escape Island : an assessment of its suitability as a recipient location for dibblers / A.N. Start, A.A. Burbidge and P.J. Fuller [8] p. Dept. of Conservation &amp; Land Management, Wanneroo, W.A.</li> <li>START, A. N. (1998) Translocation proposal : dibbler (Parantechinus a</li></ul>
Escape Island	<ul> <li>Environmental 41 leaves : ill., maps Considine and Griffiths Architects, Subiaco, W.A.</li> <li>(2001) Dibblers escape to island In: Landscope Vol. 17, no. 1 (2001) p. 4 : col. ill.</li> <li>(2001) Turquoise Coast island nature reserves : draft management plan, 2001 / Department of Conservation and Land Management, Conservation Commission Western Australia vi, 59 p. : 2 maps Dept. of Conservation &amp; Land Management, Kensington, W.A.</li> <li>(2004) Turquoise Coast island nature reserves : management plan, 2004 / Department of Conservation and Land Management, Kensington, W.A.</li> <li>(2004) Turquoise Coast island nature reserves : management plan, 2004 / Department of Conservation and Land Management, Kensington, W.A.</li> <li>Abbott, I. (1980). The floras of 37 south-western Australia v, 86 p. : 2 maps Dept. of Conservation &amp; Land Management, Kensington, W.A.</li> <li>Abbott, I. (1980). The floras of 37 south-western Australian islands. WA Herbarium Reseaerch Notes No. 3, Feb 1980, pp 19-41</li> <li>MORO, D. (2003) Translocation of captive-bred dibblers Parantechinus apicalis (Marsupialia : Dasyuridae) to Escape Island, Western Australia / D. Moro In: Biological conservation</li> <li>MORO, D. (2003) Translocation of captive-bred marsupial dibblers, Parantechinus apicalis (Marsupialia : Dasyuridae) to Escape Island, Western Australia / D. Moro Reprinted from: Newsletter of the Australian Mammal Society Oct. 2003 p. 27-28</li> <li>START, A. N. (1998) Dibbler translocation : Escape Island : an assessment of its suitability as a recipient location for dibblers / A.N. Start, A.A. Burbidge and P.J. Fuller [8] p. Dept. of Conservation &amp; Land Management, Wanneroo, W.A.</li> <li>START, A. N. (1998) Translocation proposal : dibbler (Parantechinus apicalis) from Perth Zoo to Escape Island, Jurien Bay, October 1998 / by A.N. Start for the Dibbler Recovery Team 9, [13] p. Dept. of Conservation &amp; Land Management, Wanneroo, W.A.</li> </ul>

Island, group	
Favorite Island	Abbott, I. (1980). The floras of 37 south-western Australian islands. WA Herbarium Reseaerch Notes No. 3, Feb 1980, pp 19-36
	([2003]) Turquoise Coast island nature reserves : analysis of public submissions, 2003 / Department of
	Conservation and Land Management, Conservation Commission of Western Australia 22 leaves Dept. of
Fisherman Islands	Conservation & Land Management, Kensington, W.A.
	(2001) Turquoise Coast island nature reserves : draft management plan, 2001 / Department of Conservation and
	Land Management, Conservation Commission Western Australia vi, 59 p. : 2 maps Dept. of Conservation & Land
Fisherman Islands	Management, Kensington, W.A.
	(2004) Turquoise Coast island nature reserves : management plan, 2004 / Department of Conservation and Land
Ciele e mar e a de la male	Management, Conservation Commission of Western Australia v, 86 p. : 2 maps Dept. of Conservation & Land
Fisherman Islands	Management, Kensington, W.A.
Fisherman Islands	LING, J. K. (1980) Sea lions breeding on North Fisherman Island, Western Australia / J.K. Ling In: Western Australian naturalist Vol. 14 (1980) p. 203-204
General	Abbott, I. (2007). The islands of Western Australia. Changes over time in human use. Early Days 12(6), 635-653.
	Abbott, I. and Burbidge, A.A. (1995). The occurrence of mammal species on the islands of Australia: a summary
General	of existing knowledge. CALMScience 1(3), 259-324.
	Burbidge, A.A. (1999). Conservation values and management of Australian islands for non-volant mammal
General	conservation. Australian Mammalogy 21(1), 67-74.
	Burbidge, A.A. and Fuller, P.J. (1996). The Western Australian Department of Conservation and Land
	Management Seabird Breeding Islands Database. Pp. 73-137 in The status of Australia's seabirds: Proceedings c
	the National Seabird Workshop, Canberra, 1-2 November 1993, ed by G. Ross, K. Weaver and J. Greig.
General	Biodiversity Group, Environment Australia, Canberra.
	Burbidge, A.A. and Manly, B.F.J. (2002). Mammal extinctions on Australian islands: causes and conservation
General	implications. Journal of Biogeography 29, 465-474.
	Burbidge, A.A. and Morris, K.D. (2002). Introduced mammal eradications for nature conservation on Western
<b>.</b> .	Australian islands: a review. In: Veitch, C. R.; Clout, M. N. (eds) Turning the tide: the eradication of invasive
General	species. Auckland, IUCN SSC Invasive Species Specialist Group, pp. 64-70.
	Burbidge, A.A., Williams, M.R. and Abbott, I. (1997). Mammals of Australian islands: factors influencing species
General	richness. Journal of Biogeography 24, 703-715.
	Burbidge, Andrew A. (1989). The value of Western Australian islands as biological reservoirs and the
	development of management priorities. In: Australian and New Zealand islands: nature conservation values and
	management, ed by Andrew Burbidge. Occasional paper 2/89. Department of Conservation and Land
General	Management, Perth.
	Dunlop, J.N. and Wooller, R.D. 1990. The breeding seabirds of southwestern Australia: trends in species,
General	populations and colonies. Corella 14: 107-112.
•	Serventy, D.L., Serventy, V.N & Warham, J. (1971). Handbook of Australian Seabirds. A.H. and A.W. Reed,
General	Adelaide
	Fuller, P.J. and Burbidge, Andrew A. (1987). Discovery of the Dibbler Parantechinus apicalis on islands at Jurien
Jurien Bay	Bay. Western Australian Naturalist 16, 177-181.
	(1992) Survey of the aquatic fauna of the Kimberley islands and reefs, Western Australia report of the Western
	Australian Museum Kimberley Island and Reef Expedition August 1991 / edited by Gary J. Morgan 113 leaves : ill.
Lacepede Islands	maps Western Australian Museum, Perth
Lacepede Islands	[Collection of material relating to the locality of Lacepedes Island]. N.d. 3rd FI, Battye PR Stack PR8679/LAC
	Burbidge, A.A., Fuller, P.J., Lane, J.A.K. and Moore, S.A. 1987. Counts of nesting boobies and Lesser Frigate-
Lacepede Islands	birds in Western Australia. Emu 87, 128-129.
	Burbidge, Andrew A. (1991) Nature conservation reserves in the Kimberley, Western Australia / by Andrew A.
	Burbidge, N.L. McKenzie and Kevin F. Kenneally xiii, 117 p. : ill., maps Dept. of Conservation & Land
Lacepede Islands	Management, Como, W.A.
Lacepede Islands	Edinger, D.C. (1995). Lacepede Islands. Boab bulletin, Apr. 1995.
	Kenneally, K.F. (1996-7). Report of a maritime expedition by CALM to survey the Kimberley coast, including
Lacepede Islands	Lacepede Islands, Bald Rock and Cone Bay. Landscope Vol. 12, No. 2 (Summer 1996-97), p. 10-16
Lacepede Islands	Little E. J. (1971) Lacepede Islands report / E.J. Little In: Swans Vol. 2 (1971) p. 33-34 : ill.
Lacepede Islands	Turtle tinning [Lacepede Island] Reprinted from: Western Mail Sep. 22 (1900) p. 33
	Williams Andrew (1987) Lacepede Islands, July 1987 / Andrew Williams [26] leaves : col. ill. Dept. of Conservatior
Lacepede Islands	& Land Management, [Woodvale, W.A.]
	Willing, T. 2006. A history of guano mining on the Lacepede Islands. Tim Willing's research notes for a talk on
	guano mining on the Lacepede Islands which lie some 20 km. off the Peninsula Coast. Boab bulletin, Kimberley
Lacepede Islands	Society (Incorporated), Dec. 2006, p. 3-4.
	Woodward, Harry P. (1917). The phosphatic deposits of Western Australia. Bulletin (Geological Survey of
Lacepede Islands	Western Australia), No. 74, Report 61, 1917
	([2003]) Turquoise Coast island nature reserves : analysis of public submissions, 2003 / Department of
	Conservation and Land Management, Conservation Commission of Western Australia 22 leaves Dept. of
Lancelin Island	Conservation & Land Management, Kensington, W.A.
	(1995) Lancelin Island skink In: WATSNU Vol. 2, no. 1 (1995) p. 3
I ancelin Island	
Lancelin Island Lancelin Island	(1996) Lancelin Island skink In: WATSNU Vol. 3, no. 1 (1996) p. 4

Island, group	
	Reference
l an actin talan d	(2001) Final plan of management for the Lancelin Island Lagoon fish habitat protection area / Fisheries Western
Lancelin Island	Australia, Friends of Lancelin Island 18 p. : maps Dept. of Fisheries, Perth
	(2001) Turquoise Coast island nature reserves : draft management plan, 2001 / Department of Conservation and Land Management, Conservation Commission Western Australia vi, 59 p. : 2 maps Dept. of Conservation & Land
_ancelin Island	Management, Kensington, W.A.
	(2004) Turquoise Coast island nature reserves : management plan, 2004 / Department of Conservation and Land
	Management, Conservation Commission of Western Australia v, 86 p. : 2 maps Dept. of Conservation & Land
_ancelin Island	Management, Kensington, W.A.
	Abbott, I. (1980). The floras of 37 south-western Australian islands. WA Herbarium Reseaerch Notes No. 3, Feb
ancelin Island	1980, pp 19-43
	BROUN, GINA (2004) Preliminary report Bankwest Landscope Conservation Visa Card Fund : undertake
	monitoring of the Lancelin Island skink / by Gina Broun [2] leaves : col. ill. Dept. of Conservation & Land
ancelin Island	Management, [Kensington, W.A.]
	BROWNE-COOPER, R. (1992) Notes on the status of the skink lizard, Ctenotus lancelini, on Lancelin Island / R.
ancelin Island	Browne-Cooper & B. Maryan In: Western Australian naturalist Vol. 19 (1992) p. 63-65
Longolin Jolond	BURBIDGE, A. A. (1993) Interim wildlife management guidelines no. 2 for the Lancelin Island skink (Ctenotus
_ancelin Island	lancelini) / prepared by Andrew Burbidge [7] leaves Dept. of Conservation & Land Management, [Woodvale, W.A.] DUNLOP, J. N. (1979) The occurrence of breeding roseate tern, Sterna dougalli, at Lancelin Island, Western
ancelin Island	Australia / J.N. Dunlop In: Western Australian naturalist Vol. 14 (1979) p. 118-119
	JONES, B. (1996) Report : a field study of the Lancelin Island skink, Ctenotus lancelini / B. Jones Dept. of
Lancelin Island	Conservation & Land Management, Como, W.A.
	JONES, BARBARA (1996) Report : a field study of the Lancelin Island skink Ctenotus lancelini / prepared by
	Barbara Jones ; prepared for the Department of Conservation and Land Management, Western Australia 69 p. : ill
Lancelin Island	Dept. of Conservation & Land Management, [Como, W.A.]
	Keighery, G. J., Alford, J.J. and Longman V.M. (2002). A vegetation survey of the islands of the Turquoise Coast
ancelin Island	from Dongara to Lancelin, south-western Australia. Conservation science Western Australia, Vol. 4, No. 1, 13-62.
	MARYAN, B. (1995) Discovery of the Lancelin Island skink (Ctenotus lancelini) on the mainland / B. Maryan & R.
Lancelin Island	Browne-Cooper In: Western Australian naturalist Vol. 20 (1995) p. 13-14
Lancelin Island	PEARSON, D. (1994) Lancelin Island skink Recovery Team report / D. Pearson In: WATSNU No. 3 (1994) p. 2
	PEARSON, D. (1996) Lancelin Island Skink Project final report, 1996 : report to ANCA / D. Pearson and B. Jones
Lancelin Island	Dept. of Conservation & Land Management, Como, W.A.
	PEARSON, D. (1998) When an idyllic sun-drenched island may not be enough : a recovery plan for the Lancelin
	Island skink (Ctenotus Iancelini) / D. Pearson In: Proceedings of February 1998 meeting of Australian Society of
Lancelin Island	Herpetologists
ancolin Island	REARSON D. (2000) Langelin Island skipk receivery plan / D. Rearson In: WATSNUL, Mal. 7, no. 1 (2000) p. 0.10
Lancelin Island	PEARSON, D. (2000) Lancelin Island skink recovery plan / D. Pearson In: WATSNU Vol. 7, no. 1 (2000) p. 9-10 PEARSON, D. (2001) Lancelin Island Skink Recovery Team / D. Pearson In: WATSNU Vol. 8, no. 1 (2001) p.
ancelin Island	
	15
	15 PEARSON, D. (2003) Lancelin Island skink / D. Pearson In: WATSNU Vol. 10, no. 1 (2003) p. 11
Lancelin Island Lancelin Island Lancelin Island	15 PEARSON, D. (2003) Lancelin Island skink / D. Pearson In: WATSNU Vol. 10, no. 1 (2003) p. 11 PEARSON, DAVID ([1995]) Lancelin Island Skink Recovery Team : annual report, 1994 / by David Pearson and
Lancelin Island	15 PEARSON, D. (2003) Lancelin Island skink / D. Pearson In: WATSNU Vol. 10, no. 1 (2003) p. 11 PEARSON, DAVID ([1995]) Lancelin Island Skink Recovery Team : annual report, 1994 / by David Pearson and Barbara Jones [68] p. Dept. of Conservation & Land Management, Wanneroo, W.A.
_ancelin Island _ancelin Island	15 PEARSON, D. (2003) Lancelin Island skink / D. Pearson In: WATSNU Vol. 10, no. 1 (2003) p. 11 PEARSON, DAVID ([1995]) Lancelin Island Skink Recovery Team : annual report, 1994 / by David Pearson and Barbara Jones [68] p. Dept. of Conservation & Land Management, Wanneroo, W.A. PEARSON, DAVID ([1996]) Lancelin Island Skink Recovery Team : annual report, 1995 / by David Pearson and
Lancelin Island Lancelin Island	15 PEARSON, D. (2003) Lancelin Island skink / D. Pearson In: WATSNU Vol. 10, no. 1 (2003) p. 11 PEARSON, DAVID ([1995]) Lancelin Island Skink Recovery Team : annual report, 1994 / by David Pearson and Barbara Jones [68] p. Dept. of Conservation & Land Management, Wanneroo, W.A.
ancelin Island	<ul> <li>15</li> <li>PEARSON, D. (2003) Lancelin Island skink / D. Pearson In: WATSNU Vol. 10, no. 1 (2003) p. 11</li> <li>PEARSON, DAVID ([1995]) Lancelin Island Skink Recovery Team : annual report, 1994 / by David Pearson and Barbara Jones [68] p. Dept. of Conservation &amp; Land Management, Wanneroo, W.A.</li> <li>PEARSON, DAVID ([1996]) Lancelin Island Skink Recovery Team : annual report, 1995 / by David Pearson and Barbara Jones 7 p. Dept. of Conservation &amp; Land Management, Wanneroo, W.A.</li> </ul>
	15         PEARSON, D. (2003) Lancelin Island skink / D. Pearson In: WATSNU Vol. 10, no. 1 (2003) p. 11         PEARSON, DAVID ([1995]) Lancelin Island Skink Recovery Team : annual report, 1994 / by David Pearson and Barbara Jones [68] p. Dept. of Conservation & Land Management, Wanneroo, W.A.         PEARSON, DAVID ([1996]) Lancelin Island Skink Recovery Team : annual report, 1995 / by David Pearson and Barbara Jones 7 p. Dept. of Conservation & Land Management, Wanneroo, W.A.         PEARSON, DAVID ([2003]) Lancelin Island Skink Recovery Team : annual report, 2002 / by David Pearson for the Lancelin Island Skink Recovery Team 22, 3 leaves Dept. of Conservation & Land Management, Wanneroo, W.A.
_ancelin Island _ancelin Island _ancelin Island	<ul> <li>15</li> <li>PEARSON, D. (2003) Lancelin Island skink / D. Pearson In: WATSNU Vol. 10, no. 1 (2003) p. 11</li> <li>PEARSON, DAVID ([1995]) Lancelin Island Skink Recovery Team : annual report, 1994 / by David Pearson and Barbara Jones [68] p. Dept. of Conservation &amp; Land Management, Wanneroo, W.A.</li> <li>PEARSON, DAVID ([1996]) Lancelin Island Skink Recovery Team : annual report, 1995 / by David Pearson and Barbara Jones 7 p. Dept. of Conservation &amp; Land Management, Wanneroo, W.A.</li> <li>PEARSON, DAVID ([2003]) Lancelin Island Skink Recovery Team : annual report, 2002 / by David Pearson for the Lancelin Island Skink Recovery Team 22, 3 leaves Dept. of Conservation &amp; Land Management, Wanneroo, W.A.</li> <li>PEARSON, DAVID (1994) The Lancelin Island skink / David Pearson and Barbara Jones In: Landscope Vol. 9,</li> </ul>
_ancelin Island _ancelin Island _ancelin Island _ancelin Island	15         PEARSON, D. (2003) Lancelin Island skink / D. Pearson In: WATSNU Vol. 10, no. 1 (2003) p. 11         PEARSON, DAVID ([1995]) Lancelin Island Skink Recovery Team : annual report, 1994 / by David Pearson and Barbara Jones [68] p. Dept. of Conservation & Land Management, Wanneroo, W.A.         PEARSON, DAVID ([1996]) Lancelin Island Skink Recovery Team : annual report, 1995 / by David Pearson and Barbara Jones 7 p. Dept. of Conservation & Land Management, Wanneroo, W.A.         PEARSON, DAVID ([2003]) Lancelin Island Skink Recovery Team : annual report, 2002 / by David Pearson for the Lancelin Island Skink Recovery Team 22, 3 leaves Dept. of Conservation & Land Management, Wanneroo, W.A.         PEARSON, DAVID ([2003]) Lancelin Island Skink Recovery Team : annual report, 2002 / by David Pearson for the Lancelin Island Skink Recovery Team 22, 3 leaves Dept. of Conservation & Land Management, Wanneroo, W.A.         PEARSON, DAVID (1994) The Lancelin Island skink / David Pearson and Barbara Jones In: Landscope Vol. 9, no. 3 (1994) p. 39 : col. ill.
ancelin Island ancelin Island ancelin Island ancelin Island ancelin Island	15         PEARSON, D. (2003) Lancelin Island skink / D. Pearson In: WATSNU Vol. 10, no. 1 (2003) p. 11         PEARSON, DAVID ([1995]) Lancelin Island Skink Recovery Team : annual report, 1994 / by David Pearson and Barbara Jones [68] p. Dept. of Conservation & Land Management, Wanneroo, W.A.         PEARSON, DAVID ([1996]) Lancelin Island Skink Recovery Team : annual report, 1995 / by David Pearson and Barbara Jones 7 p. Dept. of Conservation & Land Management, Wanneroo, W.A.         PEARSON, DAVID ([2003]) Lancelin Island Skink Recovery Team : annual report, 2002 / by David Pearson for the Lancelin Island Skink Recovery Team 22, 3 leaves Dept. of Conservation & Land Management, Wanneroo, W.A.         PEARSON, DAVID ([2003]) Lancelin Island Skink Recovery Team : annual report, 2002 / by David Pearson for the Lancelin Island Skink Recovery Team 22, 3 leaves Dept. of Conservation & Land Management, Wanneroo, W.A.         PEARSON, DAVID (1994) The Lancelin Island skink / David Pearson and Barbara Jones In: Landscope Vol. 9, no. 3 (1994) p. 39 : col. ill.         PEARSON, DAVID (1999) Lancelin Island Skink Recovery Team : annual report, 1998 / by David Pearson [13]
_ancelin Island _ancelin Island _ancelin Island _ancelin Island _ancelin Island	15         PEARSON, D. (2003) Lancelin Island skink / D. Pearson In: WATSNU Vol. 10, no. 1 (2003) p. 11         PEARSON, DAVID ([1995]) Lancelin Island Skink Recovery Team : annual report, 1994 / by David Pearson and Barbara Jones [68] p. Dept. of Conservation & Land Management, Wanneroo, W.A.         PEARSON, DAVID ([1996]) Lancelin Island Skink Recovery Team : annual report, 1995 / by David Pearson and Barbara Jones 7 p. Dept. of Conservation & Land Management, Wanneroo, W.A.         PEARSON, DAVID ([2003]) Lancelin Island Skink Recovery Team : annual report, 2002 / by David Pearson for the Lancelin Island Skink Recovery Team 22, 3 leaves Dept. of Conservation & Land Management, Wanneroo, W.A.         PEARSON, DAVID ([2003]) Lancelin Island Skink Recovery Team : annual report, 2002 / by David Pearson for the Lancelin Island Skink Recovery Team 22, 3 leaves Dept. of Conservation & Land Management, Wanneroo, W.A.         PEARSON, DAVID (1994) The Lancelin Island skink / David Pearson and Barbara Jones In: Landscope Vol. 9, no. 3 (1994) p. 39 : col. ill.
_ancelin Island _ancelin Island _ancelin Island _ancelin Island _ancelin Island	<ul> <li>15</li> <li>PEARSON, D. (2003) Lancelin Island skink / D. Pearson In: WATSNU Vol. 10, no. 1 (2003) p. 11</li> <li>PEARSON, DAVID ([1995]) Lancelin Island Skink Recovery Team : annual report, 1994 / by David Pearson and Barbara Jones [68] p. Dept. of Conservation &amp; Land Management, Wanneroo, W.A.</li> <li>PEARSON, DAVID ([1996]) Lancelin Island Skink Recovery Team : annual report, 1995 / by David Pearson and Barbara Jones 7 p. Dept. of Conservation &amp; Land Management, Wanneroo, W.A.</li> <li>PEARSON, DAVID ([2003]) Lancelin Island Skink Recovery Team : annual report, 2002 / by David Pearson for the Lancelin Island Skink Recovery Team 22, 3 leaves Dept. of Conservation &amp; Land Management, Wanneroo, W.A.</li> <li>PEARSON, DAVID (1994) The Lancelin Island skink / David Pearson and Barbara Jones In: Landscope Vol. 9, no. 3 (1994) p. 39 : col. ill.</li> <li>PEARSON, DAVID (1999) Lancelin Island Skink Recovery Team : annual report, 1998 / by David Pearson [13] leaves : 1 map Dept. of Conservation &amp; Land Management, Wanneroo, W.A.</li> </ul>
Lancelin Island Lancelin Island Lancelin Island Lancelin Island Lancelin Island Lancelin Island	<ul> <li>15</li> <li>PEARSON, D. (2003) Lancelin Island skink / D. Pearson In: WATSNU Vol. 10, no. 1 (2003) p. 11</li> <li>PEARSON, DAVID ([1995]) Lancelin Island Skink Recovery Team : annual report, 1994 / by David Pearson and Barbara Jones [68] p. Dept. of Conservation &amp; Land Management, Wanneroo, W.A.</li> <li>PEARSON, DAVID ([1996]) Lancelin Island Skink Recovery Team : annual report, 1995 / by David Pearson and Barbara Jones 7 p. Dept. of Conservation &amp; Land Management, Wanneroo, W.A.</li> <li>PEARSON, DAVID ([2003]) Lancelin Island Skink Recovery Team : annual report, 2002 / by David Pearson for the Lancelin Island Skink Recovery Team 22, 3 leaves Dept. of Conservation &amp; Land Management, Wanneroo, W.A.</li> <li>PEARSON, DAVID (1994) The Lancelin Island skink / David Pearson and Barbara Jones In: Landscope Vol. 9, no. 3 (1994) p. 39 : col. ill.</li> <li>PEARSON, DAVID (1999) Lancelin Island Skink Recovery Team : annual report, 1998 / by David Pearson [13] leaves : 1 map Dept. of Conservation &amp; Land Management, Wanneroo, W.A.</li> <li>PEARSON, DAVID (2000) Lancelin Island skink recovery plan / by David Pearson and Barbara Jones for the</li> </ul>
Lancelin Island Lancelin Island Lancelin Island Lancelin Island Lancelin Island	<ul> <li>15</li> <li>PEARSON, D. (2003) Lancelin Island skink / D. Pearson In: WATSNU Vol. 10, no. 1 (2003) p. 11</li> <li>PEARSON, DAVID ([1995]) Lancelin Island Skink Recovery Team : annual report, 1994 / by David Pearson and Barbara Jones [68] p. Dept. of Conservation &amp; Land Management, Wanneroo, W.A.</li> <li>PEARSON, DAVID ([1996]) Lancelin Island Skink Recovery Team : annual report, 1995 / by David Pearson and Barbara Jones 7 p. Dept. of Conservation &amp; Land Management, Wanneroo, W.A.</li> <li>PEARSON, DAVID ([2003]) Lancelin Island Skink Recovery Team : annual report, 2002 / by David Pearson for the Lancelin Island Skink Recovery Team 22, 3 leaves Dept. of Conservation &amp; Land Management, Wanneroo, W.A.</li> <li>PEARSON, DAVID (1994) The Lancelin Island skink / David Pearson and Barbara Jones In: Landscope Vol. 9, no. 3 (1994) p. 39 : col. ill.</li> <li>PEARSON, DAVID (1999) Lancelin Island Skink Recovery Team : annual report, 1998 / by David Pearson [13] leaves : 1 map Dept. of Conservation &amp; Land Management, Wanneroo, W.A.</li> </ul>
Lancelin Island Lancelin Island Lancelin Island Lancelin Island Lancelin Island	<ul> <li>15</li> <li>PEARSON, D. (2003) Lancelin Island skink / D. Pearson In: WATSNU Vol. 10, no. 1 (2003) p. 11</li> <li>PEARSON, DAVID ([1995]) Lancelin Island Skink Recovery Team : annual report, 1994 / by David Pearson and Barbara Jones [68] p. Dept. of Conservation &amp; Land Management, Wanneroo, W.A.</li> <li>PEARSON, DAVID ([1996]) Lancelin Island Skink Recovery Team : annual report, 1995 / by David Pearson and Barbara Jones 7 p. Dept. of Conservation &amp; Land Management, Wanneroo, W.A.</li> <li>PEARSON, DAVID ([2003]) Lancelin Island Skink Recovery Team : annual report, 2002 / by David Pearson for the Lancelin Island Skink Recovery Team : annual report, 2002 / by David Pearson for the Lancelin Island Skink Recovery Team 22, 3 leaves Dept. of Conservation &amp; Land Management, Wanneroo, W.A.</li> <li>PEARSON, DAVID (1994) The Lancelin Island Skink / David Pearson and Barbara Jones In: Landscope Vol. 9, no. 3 (1994) p. 39 : col. ill.</li> <li>PEARSON, DAVID (1999) Lancelin Island Skink Recovery Team : annual report, 1998 / by David Pearson [13] leaves : 1 map Dept. of Conservation &amp; Land Management, Wanneroo, W.A.</li> <li>PEARSON, DAVID (2000) Lancelin Island skink recovery plan / by David Pearson and Barbara Jones for the Lancelin Island Skink Recovery Team : annual report, 1998 / by David Pearson [13] leaves : 1 map Dept. of Conservation &amp; Land Management, Wanneroo, W.A.</li> </ul>
ancelin Island	<ul> <li>15</li> <li>PEARSON, D. (2003) Lancelin Island skink / D. Pearson In: WATSNU Vol. 10, no. 1 (2003) p. 11</li> <li>PEARSON, DAVID ([1995]) Lancelin Island Skink Recovery Team : annual report, 1994 / by David Pearson and Barbara Jones [68] p. Dept. of Conservation &amp; Land Management, Wanneroo, W.A.</li> <li>PEARSON, DAVID ([1996]) Lancelin Island Skink Recovery Team : annual report, 1995 / by David Pearson and Barbara Jones 7 p. Dept. of Conservation &amp; Land Management, Wanneroo, W.A.</li> <li>PEARSON, DAVID ([2003]) Lancelin Island Skink Recovery Team : annual report, 2002 / by David Pearson for the Lancelin Island Skink Recovery Team : annual report, 2002 / by David Pearson for the Lancelin Island Skink Recovery Team 22, 3 leaves Dept. of Conservation &amp; Land Management, Wanneroo, W.A.</li> <li>PEARSON, DAVID (1994) The Lancelin Island Skink / David Pearson and Barbara Jones In: Landscope Vol. 9, no. 3 (1994) p. 39 : col. ill.</li> <li>PEARSON, DAVID (1999) Lancelin Island Skink Recovery Team : annual report, 1998 / by David Pearson [13] leaves : 1 map Dept. of Conservation &amp; Land Management, Wanneroo, W.A.</li> <li>PEARSON, DAVID (2000) Lancelin Island skink recovery plan / by David Pearson and Barbara Jones for the Lancelin Island Skink Recovery Team : annual report, 2000 / by David Pearson [13] leaves : 1 map Dept. of Conservation &amp; Land Management, Wanneroo, W.A.</li> <li>PEARSON, DAVID (2000) Lancelin Island skink recovery plan / by David Pearson and Barbara Jones for the Lancelin Island Skink Recovery Team : annual report, 2000 / by David Pearson for the Lancelin Island Skink Recovery Team : annual report, 2000 / by David Pearson for the Lancelin Island Skink Recovery Team : annual report, 2000 / by David Pearson for the Lancelin Island Skink Recovery Team : annual report, 2000 / by David Pearson for the Lancelin Island Skink Recovery Team : annual report, 2000 / by David Pearson for the Lancelin Island Skink Recovery Team : annual report, 2000 / by David Pearson for the Lancelin Island Skink</li></ul>
Lancelin Island Lancelin Island Lancelin Island Lancelin Island Lancelin Island Lancelin Island	<ul> <li>15</li> <li>PEARSON, D. (2003) Lancelin Island skink / D. Pearson In: WATSNU Vol. 10, no. 1 (2003) p. 11</li> <li>PEARSON, DAVID ([1995]) Lancelin Island Skink Recovery Team : annual report, 1994 / by David Pearson and Barbara Jones [68] p. Dept. of Conservation &amp; Land Management, Wanneroo, W.A.</li> <li>PEARSON, DAVID ([1996]) Lancelin Island Skink Recovery Team : annual report, 1995 / by David Pearson and Barbara Jones 7 p. Dept. of Conservation &amp; Land Management, Wanneroo, W.A.</li> <li>PEARSON, DAVID ([2003]) Lancelin Island Skink Recovery Team : annual report, 2002 / by David Pearson for the Lancelin Island Skink Recovery Team : annual report, 2002 / by David Pearson for the Lancelin Island Skink Recovery Team 22, 3 leaves Dept. of Conservation &amp; Land Management, Wanneroo, W.A.</li> <li>PEARSON, DAVID (1994) The Lancelin Island skink / David Pearson and Barbara Jones In: Landscope Vol. 9, no. 3 (1994) p. 39 : col. ill.</li> <li>PEARSON, DAVID (1999) Lancelin Island Skink Recovery Team : annual report, 1998 / by David Pearson [13] leaves : 1 map Dept. of Conservation &amp; Land Management, Wanneroo, W.A.</li> <li>PEARSON, DAVID (2000) Lancelin Island skink recovery plan / by David Pearson and Barbara Jones for the Lancelin Island Skink Recovery Team : annual report, 2000 / by David Pearson [13] leaves : 1 map Dept. of Conservation &amp; Land Management, Como, W.A.</li> <li>PEARSON, DAVID (2000) Lancelin Island skink recovery plan / by David Pearson and Barbara Jones for the Lancelin Island Skink Recovery Team vi, 14 p. Dept. of Conservation &amp; Land Management, Como, W.A.</li> <li>PEARSON, DAVID (2001) Lancelin Island Skink Recovery Team : annual report, 2000 / by David Pearson for the Lancelin Island Skink Recovery Team 5, 15 leaves Dept. of Conservation &amp; Land Management, Wanneroo, W.A.</li> </ul>
Lancelin Island Lancelin Island Lancelin Island Lancelin Island Lancelin Island Lancelin Island	<ul> <li>15</li> <li>PEARSON, D. (2003) Lancelin Island skink / D. Pearson In: WATSNU Vol. 10, no. 1 (2003) p. 11</li> <li>PEARSON, DAVID ([1995]) Lancelin Island Skink Recovery Team : annual report, 1994 / by David Pearson and Barbara Jones [68] p. Dept. of Conservation &amp; Land Management, Wanneroo, W.A.</li> <li>PEARSON, DAVID ([1996]) Lancelin Island Skink Recovery Team : annual report, 1995 / by David Pearson and Barbara Jones 7 p. Dept. of Conservation &amp; Land Management, Wanneroo, W.A.</li> <li>PEARSON, DAVID ([2003]) Lancelin Island Skink Recovery Team : annual report, 2002 / by David Pearson for the Lancelin Island Skink Recovery Team : annual report, 2002 / by David Pearson for the Lancelin Island Skink Recovery Team 22, 3 leaves Dept. of Conservation &amp; Land Management, Wanneroo, W.A.</li> <li>PEARSON, DAVID (1994) The Lancelin Island skink / David Pearson and Barbara Jones In: Landscope Vol. 9, no. 3 (1994) p. 39 : col. ill.</li> <li>PEARSON, DAVID (1999) Lancelin Island Skink Recovery Team : annual report, 1998 / by David Pearson [13] leaves : 1 map Dept. of Conservation &amp; Land Management, Wanneroo, W.A.</li> <li>PEARSON, DAVID (2000) Lancelin Island skink recovery plan / by David Pearson and Barbara Jones for the Lancelin Island Skink Recovery Team : annual report, 2000 / by David Pearson [13] leaves : 1 map Dept. of Conservation &amp; Land Management, Como, W.A.</li> <li>PEARSON, DAVID (2000) Lancelin Island skink recovery plan / by David Pearson and Barbara Jones for the Lancelin Island Skink Recovery Team : annual report, 2000 / by David Pearson for the Lancelin Island Skink Recovery Team : annual report, 2000 / by David Pearson for the Lancelin Island Skink Recovery Team 5, 15 leaves Dept. of Conservation &amp; Land Management, Wanneroo, W.A.</li> <li>PEARSON, David J. and Jones, Barbara (2000). Lancelin Island skink recovery plan. Western Australian wildlife</li> </ul>
Lancelin Island Lancelin Island Lancelin Island	<ul> <li>15</li> <li>PEARSON, D. (2003) Lancelin Island skink / D. Pearson In: WATSNU Vol. 10, no. 1 (2003) p. 11</li> <li>PEARSON, DAVID ([1995]) Lancelin Island Skink Recovery Team : annual report, 1994 / by David Pearson and Barbara Jones [68] p. Dept. of Conservation &amp; Land Management, Wanneroo, W.A.</li> <li>PEARSON, DAVID ([1996]) Lancelin Island Skink Recovery Team : annual report, 1995 / by David Pearson and Barbara Jones 7 p. Dept. of Conservation &amp; Land Management, Wanneroo, W.A.</li> <li>PEARSON, DAVID ([2003]) Lancelin Island Skink Recovery Team : annual report, 2002 / by David Pearson for the Lancelin Island Skink Recovery Team 22, 3 leaves Dept. of Conservation &amp; Land Management, Wanneroo, W.A.</li> <li>PEARSON, DAVID (1994) The Lancelin Island skink / David Pearson and Barbara Jones In: Landscope Vol. 9, no. 3 (1994) p. 39 : col. ill.</li> <li>PEARSON, DAVID (1999) Lancelin Island Skink Recovery Team : annual report, 1998 / by David Pearson [13] leaves : 1 map Dept. of Conservation &amp; Land Management, Wanneroo, W.A.</li> <li>PEARSON, DAVID (2000) Lancelin Island skink recovery plan / by David Pearson and Barbara Jones for the Lancelin Island Skink Recovery Team : annual report, 2000 / by David Pearson [13] leaves : 1 map Dept. of Conservation &amp; Land Management, Como, W.A.</li> <li>PEARSON, DAVID (2000) Lancelin Island skink recovery plan / by David Pearson and Barbara Jones for the Lancelin Island Skink Recovery Team : annual report, 2000 / by David Pearson for the Lancelin Island Skink Recovery Team : annual report, 2000 / by David Pearson for the Lancelin Island Skink Recovery Team : annual report, 2000 / by David Pearson for the Lancelin Island Skink Recovery Team 5, 15 leaves Dept. of Conservation &amp; Land Management, Wanneroo, W.A.</li> <li>PEARSON, DAVID (2001) Lancelin Island Skink Recovery Team : annual report, 2000 / by David Pearson for the Lancelin Island Skink Recovery Team 5, 15 leaves Dept. of Conservation &amp; Land Management, Wanneroo, W.A.</li> <li>Pearson, David J. and Jones, Ba</li></ul>
Lancelin Island Lancelin Island Lancelin Island Lancelin Island Lancelin Island Lancelin Island	<ul> <li>15</li> <li>PEARSON, D. (2003) Lancelin Island skink / D. Pearson In: WATSNU Vol. 10, no. 1 (2003) p. 11</li> <li>PEARSON, DAVID ([1995]) Lancelin Island Skink Recovery Team : annual report, 1994 / by David Pearson and Barbara Jones [68] p. Dept. of Conservation &amp; Land Management, Wanneroo, W.A.</li> <li>PEARSON, DAVID ([1996]) Lancelin Island Skink Recovery Team : annual report, 1995 / by David Pearson and Barbara Jones 7 p. Dept. of Conservation &amp; Land Management, Wanneroo, W.A.</li> <li>PEARSON, DAVID ([2003]) Lancelin Island Skink Recovery Team : annual report, 2002 / by David Pearson for the Lancelin Island Skink Recovery Team 22, 3 leaves Dept. of Conservation &amp; Land Management, Wanneroo, W.A.</li> <li>PEARSON, DAVID (1994) The Lancelin Island skink / David Pearson and Barbara Jones In: Landscope Vol. 9, no. 3 (1994) p. 39 : col. ill.</li> <li>PEARSON, DAVID (1999) Lancelin Island Skink Recovery Team : annual report, 1998 / by David Pearson [13] leaves : 1 map Dept. of Conservation &amp; Land Management, Wanneroo, W.A.</li> <li>PEARSON, DAVID (2000) Lancelin Island skink recovery plan / by David Pearson and Barbara Jones for the Lancelin Island Skink Recovery Team : annual report, 2002 / by David Pearson [13] leaves : 1 map Dept. of Conservation &amp; Land Management, Wanneroo, W.A.</li> <li>PEARSON, DAVID (2000) Lancelin Island skink recovery plan / by David Pearson and Barbara Jones for the Lancelin Island Skink Recovery Team is annual report, 2000 / by David Pearson for the Lancelin Island Skink Recovery Team is annual report, 2000 / by David Pearson for the Lancelin Island Skink Recovery Team is annual report, 2000 / by David Pearson for the Lancelin Island Skink Recovery Team 5, 15 leaves Dept. of Conservation &amp; Land Management, Wanneroo, W.A.</li> <li>PEARSON, DAVID (2001) Lancelin Island Skink Recovery Team : annual report, 2000 / by David Pearson for the Lancelin Island Skink Recovery Team 5, 15 leaves Dept. of Conservation &amp; Land Management, Wanneroo, W.A.</li> <li>PEARSON, DAVID (2001) La</li></ul>
Lancelin Island Lancelin Island Lancelin Island Lancelin Island Lancelin Island Lancelin Island Lancelin Island Lancelin Island	<ul> <li>15</li> <li>PEARSON, D. (2003) Lancelin Island skink / D. Pearson In: WATSNU Vol. 10, no. 1 (2003) p. 11</li> <li>PEARSON, DAVID ([1995]) Lancelin Island Skink Recovery Team : annual report, 1994 / by David Pearson and Barbara Jones [68] p. Dept. of Conservation &amp; Land Management, Wanneroo, W.A.</li> <li>PEARSON, DAVID ([1996]) Lancelin Island Skink Recovery Team : annual report, 1995 / by David Pearson and Barbara Jones 7 p. Dept. of Conservation &amp; Land Management, Wanneroo, W.A.</li> <li>PEARSON, DAVID ([2003]) Lancelin Island Skink Recovery Team : annual report, 2002 / by David Pearson for the Lancelin Island Skink Recovery Team 22, 3 leaves Dept. of Conservation &amp; Land Management, Wanneroo, W.A.</li> <li>PEARSON, DAVID (1994) The Lancelin Island skink / David Pearson and Barbara Jones In: Landscope Vol. 9, no. 3 (1994) p. 39 : col. ill.</li> <li>PEARSON, DAVID (1999) Lancelin Island Skink Recovery Team : annual report, 1998 / by David Pearson [13] leaves : 1 map Dept. of Conservation &amp; Land Management, Wanneroo, W.A.</li> <li>PEARSON, DAVID (2000) Lancelin Island Skink recovery Team : annual report, 1998 / by David Pearson [13] leaves : 1 map Dept. of Conservation &amp; Land Management, Wanneroo, W.A.</li> <li>PEARSON, DAVID (2000) Lancelin Island skink recovery plan / by David Pearson and Barbara Jones for the Lancelin Island Skink Recovery Team is annual report, 2000 / by David Pearson [13] leaves : 1 map Dept. of Conservation &amp; Land Management, Como, W.A.</li> <li>PEARSON, DAVID (2001) Lancelin Island Skink Recovery Team : annual report, 2000 / by David Pearson for the Lancelin Island Skink Recovery Team : annual report, 2000 / by David Pearson for the Lancelin Island Skink Recovery Team 5, 15 leaves Dept. of Conservation &amp; Land Management, Wanneroo, W.A.</li> <li>PEARSON, DAVID (2001) Lancelin Island Skink Recovery Team : annual report, 2000 / by David Pearson for the Lancelin Island Skink Recovery Team 5, 15 leaves Dept. of Conservation &amp; Land Management, Wanneroo, W.A.</li> <li>Pearson, Dav</li></ul>
Lancelin Island Lancelin Island Lancelin Island Lancelin Island Lancelin Island Lancelin Island	<ul> <li>15</li> <li>PEARSON, D. (2003) Lancelin Island skink / D. Pearson In: WATSNU Vol. 10, no. 1 (2003) p. 11</li> <li>PEARSON, DAVID ([1995]) Lancelin Island Skink Recovery Team : annual report, 1994 / by David Pearson and Barbara Jones [68] p. Dept. of Conservation &amp; Land Management, Wanneroo, W.A.</li> <li>PEARSON, DAVID ([1996]) Lancelin Island Skink Recovery Team : annual report, 1995 / by David Pearson and Barbara Jones 7 p. Dept. of Conservation &amp; Land Management, Wanneroo, W.A.</li> <li>PEARSON, DAVID ([2003]) Lancelin Island Skink Recovery Team : annual report, 2002 / by David Pearson for the Lancelin Island Skink Recovery Team 22, 3 leaves Dept. of Conservation &amp; Land Management, Wanneroo, W.A.</li> <li>PEARSON, DAVID (1994) The Lancelin Island skink / David Pearson and Barbara Jones In: Landscope Vol. 9, no. 3 (1994) p. 39 : col. ill.</li> <li>PEARSON, DAVID (1999) Lancelin Island Skink Recovery Team : annual report, 1998 / by David Pearson [13] leaves : 1 map Dept. of Conservation &amp; Land Management, Wanneroo, W.A.</li> <li>PEARSON, DAVID (2000) Lancelin Island skink recovery plan / by David Pearson and Barbara Jones for the Lancelin Island Skink Recovery Team : annual report, 2002 / by David Pearson [13] leaves : 1 map Dept. of Conservation &amp; Land Management, Wanneroo, W.A.</li> <li>PEARSON, DAVID (2000) Lancelin Island skink recovery plan / by David Pearson and Barbara Jones for the Lancelin Island Skink Recovery Team is annual report, 2000 / by David Pearson for the Lancelin Island Skink Recovery Team is annual report, 2000 / by David Pearson for the Lancelin Island Skink Recovery Team is annual report, 2000 / by David Pearson for the Lancelin Island Skink Recovery Team 5, 15 leaves Dept. of Conservation &amp; Land Management, Wanneroo, W.A.</li> <li>PEARSON, DAVID (2001) Lancelin Island Skink Recovery Team : annual report, 2000 / by David Pearson for the Lancelin Island Skink Recovery Team 5, 15 leaves Dept. of Conservation &amp; Land Management, Wanneroo, W.A.</li> <li>PEARSON, DAVID (2001) La</li></ul>
Lancelin Island	<ul> <li>15</li> <li>PEARSON, D. (2003) Lancelin Island skink / D. Pearson In: WATSNU Vol. 10, no. 1 (2003) p. 11</li> <li>PEARSON, DAVID ([1995]) Lancelin Island Skink Recovery Team : annual report, 1994 / by David Pearson and Barbara Jones [68] p. Dept. of Conservation &amp; Land Management, Wanneroo, W.A.</li> <li>PEARSON, DAVID ([1996]) Lancelin Island Skink Recovery Team : annual report, 1995 / by David Pearson and Barbara Jones 7 p. Dept. of Conservation &amp; Land Management, Wanneroo, W.A.</li> <li>PEARSON, DAVID ([2003]) Lancelin Island Skink Recovery Team : annual report, 2002 / by David Pearson for the Lancelin Island Skink Recovery Team 22, 3 leaves Dept. of Conservation &amp; Land Management, Wanneroo, W.A.</li> <li>PEARSON, DAVID (1994) The Lancelin Island skink / David Pearson and Barbara Jones In: Landscope Vol. 9, no. 3 (1994) p. 39 : col. ill.</li> <li>PEARSON, DAVID (1999) Lancelin Island Skink Recovery Team : annual report, 1998 / by David Pearson [13] leaves : 1 map Dept. of Conservation &amp; Land Management, Wanneroo, W.A.</li> <li>PEARSON, DAVID (2000) Lancelin Island Skink recovery Team : annual report, 1998 / by David Pearson [13] leaves : 1 map Dept. of Conservation &amp; Land Management, Wanneroo, W.A.</li> <li>PEARSON, DAVID (2000) Lancelin Island skink recovery plan / by David Pearson and Barbara Jones for the Lancelin Island Skink Recovery Team : annual report, 2000 / by David Pearson for the Lancelin Island Skink Recovery Team : annual report, 2000 / by David Pearson for the Lancelin Island Skink Recovery Team : annual report, 2000 / by David Pearson for the Lancelin Island Skink Recovery Team : annual report, 2000 / by David Pearson for the Lancelin Island Skink Recovery Team 5, 15 leaves Dept. of Conservation &amp; Land Management, Wanneroo, W.A.</li> <li>PEARSON, DAVID (2001) Lancelin Island Skink Recovery Team : annual report, 2000 / by David Pearson for the Lancelin Island Skink Recovery Team 5, 15 leaves Dept. of Conservation &amp; Land Management, Wanneroo, W.A.</li> <li>Pearson, David J. and J</li></ul>
Lancelin Island	<ul> <li>15</li> <li>PEARSON, D. (2003) Lancelin Island skink / D. Pearson In: WATSNU Vol. 10, no. 1 (2003) p. 11</li> <li>PEARSON, DAVID ([1995]) Lancelin Island Skink Recovery Team : annual report, 1994 / by David Pearson and Barbara Jones [68] p. Dept. of Conservation &amp; Land Management, Wanneroo, W.A.</li> <li>PEARSON, DAVID ([1996]) Lancelin Island Skink Recovery Team : annual report, 1995 / by David Pearson and Barbara Jones 7 p. Dept. of Conservation &amp; Land Management, Wanneroo, W.A.</li> <li>PEARSON, DAVID ([2003]) Lancelin Island Skink Recovery Team : annual report, 2002 / by David Pearson for the Lancelin Island Skink Recovery Team 22, 3 leaves Dept. of Conservation &amp; Land Management, Wanneroo, W.A.</li> <li>PEARSON, DAVID (1994) The Lancelin Island skink / David Pearson and Barbara Jones In: Landscope Vol. 9, no. 3 (1994) p. 39 : col. ill.</li> <li>PEARSON, DAVID (1999) Lancelin Island Skink Recovery Team : annual report, 1998 / by David Pearson [13] leaves : 1 map Dept. of Conservation &amp; Land Management, Wanneroo, W.A.</li> <li>PEARSON, DAVID (2000) Lancelin Island Skink recovery Team : annual report, 1998 / by David Pearson [13] leaves : 1 map Dept. of Conservation &amp; Land Management, Wanneroo, W.A.</li> <li>PEARSON, DAVID (2000) Lancelin Island skink recovery plan / by David Pearson and Barbara Jones for the Lancelin Island Skink Recovery Team : annual report, 2000 / by David Pearson for the Lancelin Island Skink Recovery Team : annual report, 2000 / by David Pearson for the Lancelin Island Skink Recovery Team : annual report, 2000 / by David Pearson for the Lancelin Island Skink Recovery Team : annual report, 2000 / by David Pearson for the Lancelin Island Skink Recovery Team 5, 15 leaves Dept. of Conservation &amp; Land Management, Wanneroo, W.A.</li> <li>PEARSON, DAVID (2001) Lancelin Island Skink Recovery Team : annual report, 2000 / by David Pearson for the Lancelin Island Skink Recovery Team 5, 15 leaves Dept. of Conservation &amp; Land Management, Wanneroo, W.A.</li> <li>Pearson, David J. and J</li></ul>
Lancelin Island	<ul> <li>15</li> <li>PEARSON, D. (2003) Lancelin Island skink / D. Pearson In: WATSNU Vol. 10, no. 1 (2003) p. 11</li> <li>PEARSON, DAVID ([1995]) Lancelin Island Skink Recovery Team : annual report, 1994 / by David Pearson and Barbara Jones [68] p. Dept. of Conservation &amp; Land Management, Wanneroo, W.A.</li> <li>PEARSON, DAVID ([1996]) Lancelin Island Skink Recovery Team : annual report, 1995 / by David Pearson and Barbara Jones 7 p. Dept. of Conservation &amp; Land Management, Wanneroo, W.A.</li> <li>PEARSON, DAVID ([2003]) Lancelin Island Skink Recovery Team : annual report, 2002 / by David Pearson for the Lancelin Island Skink Recovery Team 22, 3 leaves Dept. of Conservation &amp; Land Management, Wanneroo, W.A.</li> <li>PEARSON, DAVID (1994) The Lancelin Island skink / David Pearson and Barbara Jones In: Landscope Vol. 9, no. 3 (1994) p. 39 : col. ill.</li> <li>PEARSON, DAVID (1999) Lancelin Island Skink Recovery Team : annual report, 1998 / by David Pearson [13] leaves : 1 map Dept. of Conservation &amp; Land Management, Wanneroo, W.A.</li> <li>PEARSON, DAVID (2000) Lancelin Island Skink recovery Team : annual report, 1998 / by David Pearson [13] leaves : 1 map Dept. of Conservation &amp; Land Management, Wanneroo, W.A.</li> <li>PEARSON, DAVID (2000) Lancelin Island skink recovery plan / by David Pearson and Barbara Jones for the Lancelin Island Skink Recovery Team : annual report, 2000 / by David Pearson for the Lancelin Island Skink Recovery Team 5, 15 leaves Dept. of Conservation &amp; Land Management, Wanneroo, W.A.</li> <li>PEARSON, DAVID (2001) Lancelin Island Skink Recovery Team : annual report, 2000 / by David Pearson for the Lancelin Island Skink Recovery Team 5, 15 leaves Dept. of Conservation &amp; Land Management, Wanneroo, W.A.</li> <li>PEARSON, DAVID (2001) Lancelin Island Skink Recovery Team : annual report, 2000 / by David Pearson for the Lancelin Island Skink Recovery Team 5, 15 leaves Dept. of Conservation &amp; Land Management, Wanneroo, W.A.</li> <li>Pearson, David J. and Jones, Barbara (2000). Lancelin Isl</li></ul>

Island, group	Reference
<b>.</b>	(1986) Harriet oilfield development : environmental management programme for Varanus Island, Lowendal Group
	/ prepared by Kinhill Stearns in conjunction with Dinara Pty Ltd and Bond Corporation Pty Ltd 19 p. : ill., 2 maps
Lowendal Islands	Kinhill Stearns, [Perth]
	(1988) Harriet field development : triennial environmental report, June 1988 / compiled by LeProvost, Semeniuk &
Lowendal Islands	Chalmer 1 v. (various pagings) : col. ill., maps, plans Bond Corp. (Petroleum Division), [Perth?]
	(1989) Harriet field development : fourth annual environmental report, June 1989 / compiled by LeProvost,
	Semeniuk & Chalmer Harriet field development, Varanus Island 1 v. (various pagings) : col. ill., maps, plans Bond
Lowendal Islands	Energy Resources, [Perth?]
l avvan del lalan de	(1991) Harriet field development : second triennial environmental report, June 1991 / compiled by LeProvost
Lowendal Islands	Environmental Consultants 1 v. (various pagings) : col. ill., col. maps Hadson Energy, Como, W.A.
Lawandal Jalanda	(1994) Seventh environmental report, October 1991-December 1993 / Hadson Energy Limited 21 leaves : col. ill.,
Lowendal Islands	col. maps Hadson Energy, [Perth?] (2001) Application for a land lease on the Lowendal Islands : application to Department of Conservation & Land
Lowendal Islands	Management / Cossack Pearls Pty Ltd 12, 5 leaves : col. ill., col. maps Cossack Pearls, [Perth?]
	(2001) Simpson Oil Field development, offshore Abutilon Island, Lowendal Islands, North West Shelf : Apache
	Northwest Pty Ltd : report and recommendations of the Environmental Protection Authority ii, 19, [50] p. : ill., maps
Lowendal Islands	Environmental Protection Authority, Perth
Lowendarisianus	BUTLER, H. (1992) Minimizing impact of petroleum development on a north-west Australian island / H. Butler In:
Lowendal Islands	Advances in nature conservation Vol. 1, no. 1 (1992) p. 3-6
Lowendarisiando	
	DEEGAN, P. M. (1992) Monte Bello and Lowendal Islands : bibliography : report prepared as part a study of the
	Monte Bello Islands and surrounding waters with funds provided through the Great Barrier Reef Marine Park
	Authority from the Ocean Rescue 2000 Program / prepared by P.M. Deegan for the Department of Conservation
Lowendal Islands	and Land Management 11 leaves Dept. of Conservation & Land Management, [Perth]
	DEEGAN, P. M. (1992) Monte Bello and Lowendal Islands : summary report of marine resources : report prepared
	as part a study of the Monte Bello Islands and surrounding waters with funds provided through the Great Barrier
	Reef Marine Park Authority from the Ocean Rescue 2000 Program / prepared by P.M. Deegan for the Department
Lowendal Islands	of Conservation and Land Management 16 leaves Dept. of Conservation & Land Management, [Perth]
	Environmental Protection Authority. (1985). Bond Oil Pty. Harriet oilfield development : report and
Lowendal Islands	recommendation. Bulletin 221.
	LeProvost, Semeniuk & Chalmer. (1987). The debility of mangroves on Varanus Island, in the Lowendal Islands
Lowendal Islands	Group : report to Bond Corporation Pty. Ltd., Petroleum Division
	MAXWELL, FIONA CLAIRE Nesting Attendance and Population Dynamics of Marine Turtles in The Lowendal
Lowendal Islands	Islands Western Australia. Thesis 154 p.
Lowendal Islands	Moro, D. and Stanley, F. (2001). Pearls of the Pilbara. Landscope, Winter 2001, p. 34-43
	MORO, DORIAN (2001) Pearls of the Pilbara / by Dorian Moro and Fran Stanley In: Landscope Vol. 16, no. 4
Lowendal Islands	(2001) p. 34-40 : col. ill.
	NICHOLSON, L. (1998) A new breeding record for the lesser crested tern, Sterna bengalensis in the Lowendal
	Islands, northwestern Australia / L. Nicholson In: Records of the Western Australian Museum Vol. 19 (1998) p.
Lowendal Islands	241
	Nicholson, Lisa. (1998). A new breeding record for the Lesser Crested Tern Sterna bengalensis in the Lowendal
Lowendal Islands	Islands, northwestern Australia. Records of the Western Australian Museum, 2(2), 241.
Lowendal Islands	Wildman Andy. (2002). Nesting with flare. Wildlife Australia, Autumn 2002, p. 38-41
	(1007) Caladia Oilfield developments, any irregeneratel review and management programme. Valume 2, technical
	(1987) Saladin Oilfield development : environmental review and management programme. Volume 2, technical
Manarova Islands	appendices : report to West Australian Petroleum Pty Ltd / by LeProvost Semeniuk & Chalmer [236] p. : col. ill.,
Mangrove Islands	appendices : report to West Australian Petroleum Pty Ltd / by LeProvost Semeniuk & Chalmer [236] p. : col. ill., maps LeProvost, Semeniuk & Chalmer, Subiaco, W.A.
	appendices : report to West Australian Petroleum Pty Ltd / by LeProvost Semeniuk & Chalmer [236] p. : col. ill., maps LeProvost, Semeniuk & Chalmer, Subiaco, W.A. ABBOTT, IAN (1981) Vegetation maps of four large islands near Albany, Western Australia / by Ian Abbott In:
	<ul> <li>appendices : report to West Australian Petroleum Pty Ltd / by LeProvost Semeniuk &amp; Chalmer [236] p. : col. ill., maps LeProvost, Semeniuk &amp; Chalmer, Subiaco, W.A.</li> <li>ABBOTT, IAN (1981) Vegetation maps of four large islands near Albany, Western Australia / by Ian Abbott In: Western Australian Herbarium research notes No. 5 (1981) p. 5-18 : maps</li> </ul>
Michaelmas Island	<ul> <li>appendices : report to West Australian Petroleum Pty Ltd / by LeProvost Semeniuk &amp; Chalmer [236] p. : col. ill., maps LeProvost, Semeniuk &amp; Chalmer, Subiaco, W.A.</li> <li>ABBOTT, IAN (1981) Vegetation maps of four large islands near Albany, Western Australia / by Ian Abbott In: Western Australian Herbarium research notes No. 5 (1981) p. 5-18 : maps</li> <li>([1996]) Montebello renewal : a Western Shield project 1 sticker Dept. of Conservation &amp; Land Management,</li> </ul>
Mangrove Islands Michaelmas Island Montebello Islands	<ul> <li>appendices : report to West Australian Petroleum Pty Ltd / by LeProvost Semeniuk &amp; Chalmer [236] p. : col. ill., maps LeProvost, Semeniuk &amp; Chalmer, Subiaco, W.A.</li> <li>ABBOTT, IAN (1981) Vegetation maps of four large islands near Albany, Western Australia / by Ian Abbott In: Western Australian Herbarium research notes No. 5 (1981) p. 5-18 : maps</li> <li>([1996]) Montebello renewal : a Western Shield project 1 sticker Dept. of Conservation &amp; Land Management, [Como, W.A.]</li> </ul>
Michaelmas Island	<ul> <li>appendices : report to West Australian Petroleum Pty Ltd / by LeProvost Semeniuk &amp; Chalmer [236] p. : col. ill., maps LeProvost, Semeniuk &amp; Chalmer, Subiaco, W.A.</li> <li>ABBOTT, IAN (1981) Vegetation maps of four large islands near Albany, Western Australia / by Ian Abbott In: Western Australian Herbarium research notes No. 5 (1981) p. 5-18 : maps</li> <li>([1996]) Montebello renewal : a Western Shield project 1 sticker Dept. of Conservation &amp; Land Management, [Como, W.A.]</li> <li>(1932) Monte Bello Sea Products Ltd 14 p. : ill. Monte Bello Sea Products, Perth</li> </ul>
Michaelmas Island Montebello Islands Montebello Islands	<ul> <li>appendices : report to West Australian Petroleum Pty Ltd / by LeProvost Semeniuk &amp; Chalmer [236] p. : col. ill., maps LeProvost, Semeniuk &amp; Chalmer, Subiaco, W.A.</li> <li>ABBOTT, IAN (1981) Vegetation maps of four large islands near Albany, Western Australia / by Ian Abbott In: Western Australian Herbarium research notes No. 5 (1981) p. 5-18 : maps</li> <li>([1996]) Montebello renewal : a Western Shield project 1 sticker Dept. of Conservation &amp; Land Management, [Como, W.A.]</li> <li>(1932) Monte Bello Sea Products Ltd 14 p. : ill. Monte Bello Sea Products, Perth</li> <li>(1979) Radiological safety and future land use in the Monte Bello Islands / the Australian Ionising Radiation</li> </ul>
Michaelmas Island Montebello Islands	<ul> <li>appendices : report to West Australian Petroleum Pty Ltd / by LeProvost Semeniuk &amp; Chalmer [236] p. : col. ill., maps LeProvost, Semeniuk &amp; Chalmer, Subiaco, W.A.</li> <li>ABBOTT, IAN (1981) Vegetation maps of four large islands near Albany, Western Australia / by Ian Abbott In: Western Australian Herbarium research notes No. 5 (1981) p. 5-18 : maps</li> <li>([1996]) Montebello renewal : a Western Shield project 1 sticker Dept. of Conservation &amp; Land Management, [Como, W.A.]</li> <li>(1932) Monte Bello Sea Products Ltd 14 p. : ill. Monte Bello Sea Products, Perth</li> <li>(1979) Radiological safety and future land use in the Monte Bello Islands / the Australian Ionising Radiation Advisory Council ix, 25 p. : ill. Australian Govt. Pub. Service, Canberra</li> </ul>
Michaelmas Island Montebello Islands Montebello Islands Montebello Islands	<ul> <li>appendices : report to West Australian Petroleum Pty Ltd / by LeProvost Semeniuk &amp; Chalmer [236] p. : col. ill., maps LeProvost, Semeniuk &amp; Chalmer, Subiaco, W.A.</li> <li>ABBOTT, IAN (1981) Vegetation maps of four large islands near Albany, Western Australia / by Ian Abbott In: Western Australian Herbarium research notes No. 5 (1981) p. 5-18 : maps</li> <li>([1996]) Montebello renewal : a Western Shield project 1 sticker Dept. of Conservation &amp; Land Management, [Como, W.A.]</li> <li>(1932) Monte Bello Sea Products Ltd 14 p. : ill. Monte Bello Sea Products, Perth</li> <li>(1979) Radiological safety and future land use in the Monte Bello Islands / the Australian Ionising Radiation</li> </ul>
Michaelmas Island Montebello Islands Montebello Islands Montebello Islands	<ul> <li>appendices : report to West Australian Petroleum Pty Ltd / by LeProvost Semeniuk &amp; Chalmer [236] p. : col. ill., maps LeProvost, Semeniuk &amp; Chalmer, Subiaco, W.A.</li> <li>ABBOTT, IAN (1981) Vegetation maps of four large islands near Albany, Western Australia / by Ian Abbott In: Western Australian Herbarium research notes No. 5 (1981) p. 5-18 : maps</li> <li>([1996]) Montebello renewal : a Western Shield project 1 sticker Dept. of Conservation &amp; Land Management, [Como, W.A.]</li> <li>(1932) Monte Bello Sea Products Ltd 14 p. : ill. Monte Bello Sea Products, Perth</li> <li>(1979) Radiological safety and future land use in the Monte Bello Islands / the Australian Ionising Radiation Advisory Council ix, 25 p. : ill. Australian Govt. Pub. Service, Canberra</li> <li>(1980) Monte Bello Islands : proposed outline working plan / National Parks Authority 14 leaves : maps + notes</li> </ul>
Michaelmas Island Montebello Islands Montebello Islands Montebello Islands	<ul> <li>appendices : report to West Australian Petroleum Pty Ltd / by LeProvost Semeniuk &amp; Chalmer [236] p. : col. ill., maps LeProvost, Semeniuk &amp; Chalmer, Subiaco, W.A.</li> <li>ABBOTT, IAN (1981) Vegetation maps of four large islands near Albany, Western Australia / by Ian Abbott In: Western Australian Herbarium research notes No. 5 (1981) p. 5-18 : maps</li> <li>([1996]) Montebello renewal : a Western Shield project 1 sticker Dept. of Conservation &amp; Land Management, [Como, W.A.]</li> <li>(1932) Monte Bello Sea Products Ltd 14 p. : ill. Monte Bello Sea Products, Perth</li> <li>(1979) Radiological safety and future land use in the Monte Bello Islands / the Australian Ionising Radiation Advisory Council ix, 25 p. : ill. Australian Govt. Pub. Service, Canberra</li> <li>(1980) Monte Bello Islands : proposed outline working plan / National Parks Authority 14 leaves : maps + notes National Parks Authority, [Perth]</li> <li>(1982) Management proposals for the Monte Bello Islands / [Department of Conservation and Environment].</li> </ul>
Michaelmas Island Montebello Islands Montebello Islands Montebello Islands Montebello Islands	<ul> <li>appendices : report to West Australian Petroleum Pty Ltd / by LeProvost Semeniuk &amp; Chalmer [236] p. : col. ill., maps LeProvost, Semeniuk &amp; Chalmer, Subiaco, W.A.</li> <li>ABBOTT, IAN (1981) Vegetation maps of four large islands near Albany, Western Australia / by Ian Abbott In: Western Australian Herbarium research notes No. 5 (1981) p. 5-18 : maps</li> <li>([1996]) Montebello renewal : a Western Shield project 1 sticker Dept. of Conservation &amp; Land Management, [Como, W.A.]</li> <li>(1932) Monte Bello Sea Products Ltd 14 p. : ill. Monte Bello Sea Products, Perth</li> <li>(1979) Radiological safety and future land use in the Monte Bello Islands / the Australian Ionising Radiation Advisory Council ix, 25 p. : ill. Australian Govt. Pub. Service, Canberra</li> <li>(1980) Monte Bello Islands : proposed outline working plan / National Parks Authority 14 leaves : maps + notes National Parks Authority, [Perth]</li> <li>(1982) Management proposals for the Monte Bello Islands / [Department of Conservation and Environment].</li> </ul>
Michaelmas Island Montebello Islands Montebello Islands Montebello Islands Montebello Islands	<ul> <li>appendices : report to West Australian Petroleum Pty Ltd / by LeProvost Semeniuk &amp; Chalmer [236] p. : col. ill., maps LeProvost, Semeniuk &amp; Chalmer, Subiaco, W.A.</li> <li>ABBOTT, IAN (1981) Vegetation maps of four large islands near Albany, Western Australia / by Ian Abbott In: Western Australian Herbarium research notes No. 5 (1981) p. 5-18 : maps</li> <li>([1996]) Montebello renewal : a Western Shield project 1 sticker Dept. of Conservation &amp; Land Management, [Como, W.A.]</li> <li>(1932) Monte Bello Sea Products Ltd 14 p. : ill. Monte Bello Sea Products, Perth</li> <li>(1979) Radiological safety and future land use in the Monte Bello Islands / the Australian Ionising Radiation Advisory Council ix, 25 p. : ill. Australian Govt. Pub. Service, Canberra</li> <li>(1980) Monte Bello Islands : proposed outline working plan / National Parks Authority 14 leaves : maps + notes National Parks Authority, [Perth]</li> <li>(1982) Management proposals for the Monte Bello Islands / [Department of Conservation and Environment]. Monte Bello Islands working plan / National Parks Authority. Hermite island draft management plan / by Andrew A. Burbidge [26] leaves Dept. of Conservation &amp; Environment, Perth</li> </ul>
Michaelmas Island Montebello Islands Montebello Islands Montebello Islands Montebello Islands	<ul> <li>appendices : report to West Australian Petroleum Pty Ltd / by LeProvost Semeniuk &amp; Chalmer [236] p. : col. ill., maps LeProvost, Semeniuk &amp; Chalmer, Subiaco, W.A.</li> <li>ABBOTT, IAN (1981) Vegetation maps of four large islands near Albany, Western Australia / by Ian Abbott In: Western Australian Herbarium research notes No. 5 (1981) p. 5-18 : maps</li> <li>([1996]) Montebello renewal : a Western Shield project 1 sticker Dept. of Conservation &amp; Land Management, [Como, W.A.]</li> <li>(1932) Monte Bello Sea Products Ltd 14 p. : ill. Monte Bello Sea Products, Perth</li> <li>(1979) Radiological safety and future land use in the Monte Bello Islands / the Australian Ionising Radiation Advisory Council ix, 25 p. : ill. Australian Govt. Pub. Service, Canberra</li> <li>(1980) Monte Bello Islands : proposed outline working plan / National Parks Authority 14 leaves : maps + notes National Parks Authority, [Perth]</li> <li>(1982) Management proposals for the Monte Bello Islands / [Department of Conservation and Environment]. Monte Bello Islands working plan / National Parks Authority. Hermite island draft management plan / by Andrew A. Burbidge [26] leaves Dept. of Conservation &amp; Environment, Perth</li> <li>(1982) Monte Bello Islands working plan / National Parks Authority of Western Australia 17 p. National Parks</li> </ul>
Michaelmas Island Montebello Islands Montebello Islands Montebello Islands Montebello Islands	<ul> <li>appendices : report to West Australian Petroleum Pty Ltd / by LeProvost Semeniuk &amp; Chalmer [236] p. : col. ill., maps LeProvost, Semeniuk &amp; Chalmer, Subiaco, W.A.</li> <li>ABBOTT, IAN (1981) Vegetation maps of four large islands near Albany, Western Australia / by Ian Abbott In: Western Australian Herbarium research notes No. 5 (1981) p. 5-18 : maps</li> <li>([1996]) Montebello renewal : a Western Shield project 1 sticker Dept. of Conservation &amp; Land Management, [Como, W.A.]</li> <li>(1932) Monte Bello Sea Products Ltd 14 p. : ill. Monte Bello Sea Products, Perth</li> <li>(1979) Radiological safety and future land use in the Monte Bello Islands / the Australian Ionising Radiation Advisory Council ix, 25 p. : ill. Australian Govt. Pub. Service, Canberra</li> <li>(1980) Monte Bello Islands : proposed outline working plan / National Parks Authority 14 leaves : maps + notes National Parks Authority, [Perth]</li> <li>(1982) Management proposals for the Monte Bello Islands / [Department of Conservation and Environment]. Monte Bello Islands working plan / National Parks Authority and Environment].</li> <li>Monte Bello Islands working plan / National Parks Authority of Western Australia 17 p. National Parks Authority of Western Australia 17 p. National Parks Authority of Western Australia, Crawley, W.A.</li> </ul>
Michaelmas Island Montebello Islands Montebello Islands Montebello Islands Montebello Islands Montebello Islands Montebello Islands	<ul> <li>appendices : report to West Australian Petroleum Pty Ltd / by LeProvost Semeniuk &amp; Chalmer [236] p. : col. ill., maps LeProvost, Semeniuk &amp; Chalmer, Subiaco, W.A.</li> <li>ABBOTT, IAN (1981) Vegetation maps of four large islands near Albany, Western Australia / by Ian Abbott In: Western Australian Herbarium research notes No. 5 (1981) p. 5-18 : maps</li> <li>([1996]) Montebello renewal : a Western Shield project 1 sticker Dept. of Conservation &amp; Land Management, [Como, W.A.]</li> <li>(1932) Monte Bello Sea Products Ltd 14 p. : ill. Monte Bello Sea Products, Perth</li> <li>(1979) Radiological safety and future land use in the Monte Bello Islands / the Australian Ionising Radiation Advisory Council ix, 25 p. : ill. Australian Govt. Pub. Service, Canberra</li> <li>(1980) Monte Bello Islands : proposed outline working plan / National Parks Authority 14 leaves : maps + notes National Parks Authority, [Perth]</li> <li>(1982) Management proposals for the Monte Bello Islands / [Department of Conservation and Environment]. Monte Bello Islands working plan / National Parks Authority. Hermite island draft management plan / by Andrew A. Burbidge [26] leaves Dept. of Conservation &amp; Environment, Perth</li> <li>(1982) Monte Bello Islands working plan / National Parks Authority of Western Australia 17 p. National Parks Authority of Western Australia, Crawley, W.A.</li> <li>(1983) The radiological status of the Monte Bello Islands, May 1983 / by Malcom B. Cooper [et al.] 7, [9] p. :</li> </ul>
Michaelmas Island Montebello Islands Montebello Islands Montebello Islands Montebello Islands Montebello Islands Montebello Islands	<ul> <li>appendices : report to West Australian Petroleum Pty Ltd / by LeProvost Semeniuk &amp; Chalmer [236] p. : col. ill., maps LeProvost, Semeniuk &amp; Chalmer, Subiaco, W.A.</li> <li>ABBOTT, IAN (1981) Vegetation maps of four large islands near Albany, Western Australia / by Ian Abbott In: Western Australian Herbarium research notes No. 5 (1981) p. 5-18 : maps</li> <li>([1996]) Montebello renewal : a Western Shield project 1 sticker Dept. of Conservation &amp; Land Management, [Como, W.A.]</li> <li>(1932) Monte Bello Sea Products Ltd 14 p. : ill. Monte Bello Sea Products, Perth</li> <li>(1979) Radiological safety and future land use in the Monte Bello Islands / the Australian Ionising Radiation Advisory Council ix, 25 p. : ill. Australian Govt. Pub. Service, Canberra</li> <li>(1980) Monte Bello Islands : proposed outline working plan / National Parks Authority 14 leaves : maps + notes National Parks Authority, [Perth]</li> <li>(1982) Management proposals for the Monte Bello Islands / [Department of Conservation and Environment]. Monte Bello Islands working plan / National Parks Authority of Western Australia 17 p. National Parks Authority of Western Australia, Crawley, W.A.</li> <li>(1983) The radiological status of the Monte Bello Islands, May 1983 / by Malcom B. Cooper [et al.] 7, [9] p. : maps Australian Radiation Laboratory, Yallambie, Vic.</li> </ul>
Michaelmas Island Montebello Islands Montebello Islands	<ul> <li>appendices : report to West Australian Petroleum Pty Ltd / by LeProvost Semeniuk &amp; Chalmer [236] p. : col. ill., maps LeProvost, Semeniuk &amp; Chalmer, Subiaco, W.A.</li> <li>ABBOTT, IAN (1981) Vegetation maps of four large islands near Albany, Western Australia / by Ian Abbott In: Western Australian Herbarium research notes No. 5 (1981) p. 5-18 : maps</li> <li>([1996]) Montebello renewal : a Western Shield project 1 sticker Dept. of Conservation &amp; Land Management, [Como, W.A.]</li> <li>(1932) Monte Bello Sea Products Ltd 14 p. : ill. Monte Bello Sea Products, Perth</li> <li>(1979) Radiological safety and future land use in the Monte Bello Islands / the Australian Ionising Radiation Advisory Council ix, 25 p. : ill. Australian Govt. Pub. Service, Canberra</li> <li>(1980) Monte Bello Islands : proposed outline working plan / National Parks Authority 14 leaves : maps + notes National Parks Authority, [Perth]</li> <li>(1982) Management proposals for the Monte Bello Islands / [Department of Conservation and Environment]. Monte Bello Islands working plan / National Parks Authority. Hermite island draft management plan / by Andrew A. Burbidge [26] leaves Dept. of Conservation &amp; Environment, Perth</li> <li>(1982) Monte Bello Islands working plan / National Parks Authority of Western Australia 17 p. National Parks Authority of Western Australia 17 p. National Parks Authority of Western Australia, Crawley, W.A.</li> <li>(1983) The radiological status of the Monte Bello Islands, May 1983 / by Malcom B. Cooper [et al.] 7, [9] p. :</li> </ul>
Michaelmas Island Montebello Islands Montebello Islands Montebello Islands Montebello Islands Montebello Islands Montebello Islands Montebello Islands	<ul> <li>appendices : report to West Australian Petroleum Pty Ltd / by LeProvost Semeniuk &amp; Chalmer [236] p. : col. ill., maps LeProvost, Semeniuk &amp; Chalmer, Subiaco, W.A.</li> <li>ABBOTT, IAN (1981) Vegetation maps of four large islands near Albany, Western Australia / by Ian Abbott In: Western Australian Herbarium research notes No. 5 (1981) p. 5-18 : maps</li> <li>([1996]) Montebello renewal : a Western Shield project 1 sticker Dept. of Conservation &amp; Land Management, [Como, W.A.]</li> <li>(1932) Monte Bello Sea Products Ltd 14 p. : ill. Monte Bello Sea Products, Perth</li> <li>(1979) Radiological safety and future land use in the Monte Bello Islands / the Australian Ionising Radiation Advisory Council ix, 25 p. : ill. Australian Govt. Pub. Service, Canberra</li> <li>(1980) Monte Bello Islands : proposed outline working plan / National Parks Authority 14 leaves : maps + notes National Parks Authority, [Perth]</li> <li>(1982) Management proposals for the Monte Bello Islands / [Department of Conservation and Environment]. Monte Bello Islands working plan / National Parks Authority 14 leaves conservation A. Burbidge [26] leaves Dept. of Conservation &amp; Environment, Perth</li> <li>(1982) Monte Bello Islands working plan / National Parks Authority of Western Australia 17 p. National Parks Authority of Western Australia, Crawley, W.A.</li> <li>(1983) The radiological status of the Monte Bello Islands, May 1983 / by Malcom B. Cooper [et al.] 7, [9] p. : maps Australian Radiation Laboratory, Yallambie, Vic.</li> <li>(1990) Radiological hazard assessment of the Monte Bello Islands / by Malcom B. Cooper [et al.] 41 p. : maps</li> </ul>

Island, group         Reference           (1992)         Marine biological survey of the waters surrounding the Montebello Islands for the Department of Conservation and Land Managemen / Halpern Glick Mauneall (Pert)           Montebello Islands         (1992)         Montebello Islands (1992)         Montebello Islands (1992)           Montebello Islands         (1992)         Montebello Islands (1992)         Montebello Islands (1992)           Montebello Islands         (1992)         Montebello Islands (1992)         Montebello Islands (1992)           Montebello Islands         (1992)         Montebello Islands (1992)         Montebello Islands (1992)           Montebello Islands         (1992)         Rometal (1992)         Montebello Islands (1992)         Montebello Islands (1992)           Montebello Islands         (1993)         Rowan Islanaw Contan (1994)         Montebello Islands, Jeperard by Western Radiation Services for the Western Australian Moseum; cellida by P.F. Berry 104 p. : col + 1 map Western Australian Museum; (Perth)         (1993)         Singland (1994)         Montebello Islands (1995)         Montebello Islands (1997)         Proteoim exploration vell, nar Montebello Islands; Ampolex Ltd : report and recommendations of the Environmental Protection Authority 1. v. (various pagings): col. maps Environmental Protection Authority, Perth           Montebello Islands         (1997)         Montebello Islands         (1997)         Montebello Islands         (1997)         Monte
<ul> <li>(1992) Marine biological survey of the waters surrounding the Montebello Islands for the Department of Conservation and Land Management / Halpern Glick Maunsell (Pt Ld1 v. (various pagings) Halpern Glick Maunsell (Perth)</li> <li>(1992) Montebello Islands (videorecording) : helicopter survey, 8 January, 1992; Montebello Islands : underwa survey, 8-10 January, 1992; / LeProvost Environmental Consultants 1 Video</li> <li>(1992) Proposal to conduct a marine biological survey of the waters surrounding the Montebello Islands : prepared by 2 (Perpared by Consuma Bishaw Gorham, Perth)</li> <li>(1993) Radiation hazard assessment and monitoring programme for the Monte Bello Islands / prepared by Western Radiation Services for the Western Austicalian Department of Conservation and Land Management / Perth</li> <li>(1993) Survey of the marine fauna and habitats of the Montebello Islands, August 1993: report to the Departm of Conservation and Land Management / by the Western Australian Museum; edited by P.F. Berry 104 p.: col + 1 map Western Australian Museum, Perth</li> <li>(1993) Survey of the marine fauna and habitats of the Montebello Islands : Anguet 1993: report to the Departm of Conservation and Land Management / by the Western Australian Museum; edited by P.F. Berry 104 p.: col + 1 map Western Australian Museum, IPerth]</li> <li>Montebello Islands</li> <li>(1995) Monnich 1 petroleum exploration well, near Montebello Islands : Anguet 1993: report and recommendations of the Environmental Protection Authority / v. (various pagings) : 0.01. maps Environmental Protection Authority, Perth</li> <li>Montebello Islands</li> <li>(1997) Montebello renewal prograss In: Landscope - Vol. 13, nor (1997) p. 8: col. ill. Montebello Islands (1997) Montebello renewal Avestern shired adgeent to pera Ind recommendations of the Environmental Protection Authority, Perth</li> <li>Montebello Islands</li> <li>(1997) Montebello renewal Avestern stirad and the Montebello Islands : report</li></ul>
Conservation and Land Management / Halpern Glick Maunsell Pby Ltd 1 v. (various pagings) Halpern Glick Maunsell, Perth Montebello Islands (1992) Montebello Islands (videorecording) : helicopter survey, 8 January, 1992, LPC vost. Environmental Consultants 1 Video (1992) Proposal to conduct a marine biological survey of the waters surrounding the Montebello Islands : underwa survey, 8-10 January, 1992, LPC vost. Environmental Consultants 1 Video (1992) Proposal to conduct a marine biological survey of the waters surrounding the Montebello Islands / prepared by (1993) Radiation hazard assessment and monitoring programme for the Monte Bello Islands / prepared by Western Radiation Services for the Western Australian Department of Conservation and Land Management / Perth (1993) Survey of the marine fauna and habitats of the Montebello Islands, August 1993 : report to the Departm of Conservation and Land Management. Perth (1993) Survey of the marine fauna and habitats of the Montebello Islands : Ampolex Ltd : report and recommendations of the Environmental Protection Authority 1. V. (various pagings) : 1 map Environmental Protection Authority 1. V. (various pagings) : 1 map Environmental Protection Authority 1. V. (various pagings) : 1 map Environmental Protection Authority 1. V. (various pagings) : 1 map Environmental Protection Authority in (Various pagings) : 1 map Environmental Protection Authority in (Various pagings) : 1 map Environmental Protection Authority in (Various pagings) : 1 map Environmental Protection Authority in (Various pagings) : 1 map Environmental Protection Authority in (Various pagings) : 1 map Environmental Protection Authority in (Various pagings) : 1 map Environmental Protection Authority in (Various pagings) : 1 map Environmental Protection Authority, Perth Montebello Islands (1997) Montebello renewal Argerises in: Landscope Vol. 13, no 1 (1997) p. 9-10 (Montebello Islands (1997) Montebello renewal Argerises in: Landscope Vol. 14, no 1, 1997 p. 8 - col. III. Montebello Islands (1997)
Montebello Islands Maunsell, [Perh] (1992) Montebello Islands [ulderrecording] : helicopter survey, 8 January, 1992; Montebello Islands : underwa survey, 8-10 January, 1992; /LeProvost Environmental Consultants 1 Video (1992) Proposal to conduct a markine biological survey of the waters surrounding the Montebello Islands : prepared for Department of Conservation and Land Management / prepared by Bowman Bishaw Gorham 1 v. (various pagings) Bowman Bishaw Gorham, [Perth] (1993) Radiation hazard assessment and monitoring programme for the Monte Bello Islands / prepared by Western Radiation Services for the Western Australian Department of Conservation and Land Management / 24 leaves : maps Dept of Conservation & Land Management, Psth (1993) Survey of the marine fauna and habitast of the Montebello Islands, August 1993 : report to the Departm of Conservation and Land Management / by the Western Australian Museum ; edited by P.F. Berry 104 p. : col + 1 map Western Australian Museum, [Perth] (1995) Wonnich T petroleum exploration well, near Montebello Islands : Ampolex Ltd : report and recommentations of the Environmental Protection Authority 1 v. (various pagings) : onap Environmental Protection Authority, Perth Montebello Islands (1996) Montebello renewal In: WATSNU - Vol. 3, no. 2 (1996) p. 1-2 (1997) Montebello renewal aprogress In: Landscope Vol. 13, no 1 (1997) p. 2 -0.0 montebello Islands (1997) Montebello renewal aprogress In: Landscope Vol. 13, no 1 (1997), p. 2 -0.0 montebello Islands (1997) Montebello renewal aprogress In: Landscope Vol. 13, no 1 (1997), p. 1-0 montebello Islands (1997) Montebello renewal aprogress In: Landscope Vol. 13, no 1 (1997), p. 2 -0.0 montebello Islands (1997) Montebello renewal Aprotect form: E+P Vol. 11 (1997), p. 4-10 (1997) Montebello renewal Aprotect Mowten Hore Montebello Islands : report and recommendations of the Environmental Protection Authority iii. 3 P. : -Coi
(1992) Monitebello Islands (videorecording): helicopter survey, 6 January, 1992, Zery, Monitebello Islands : underwa           Montebello Islands         (1992) Proposal to conduct a marine biological survey of the waters surrounding the Montebello Islands : underwa           Montebello Islands         (1992) Proposal to conduct a marine biological survey of the waters surrounding the Montebello Islands / prepared by           Montebello Islands         (1993) Radiation Aszard assessment and monitoring programme for the Monte Bello Islands / prepared by           Western Radiation Services for the Western Australian Department of Conservation and Land Management / Ferth         (1993) Survey of the marine fauna and habitats of the Montebello Islands, August 1993 : report to the Departm           Montebello Islands         (1995) Survey of the marine fauna and habitats of the Montebello Islands : Ampolex Ltd : report and           (1996) Monnich 1 petroleum exploration & Land Management / Preto         (1996) Monnich 1 petroleum exploration Authority 1, vulnicuus pagings) : 1 map Environmental           Montebello Islands         (1996) Monnich 1 petroleum exploration Authority in (1, vulnicuus pagings) : col. maps Environmental           Montebello Islands         (1997) Appraisal drilling programme for Wonnich field south-west of the Montebello Islands : report and           Montebello Islands         (1997) Montebello renewal in: VATSINU Vol. 3, no. 2 (1996) p. 1-2           Montebello Islands         (1997) Montebello renewal progress in: Landscope Vol. 13, no 1 (1997) p. 6 : col. ill.           Montebello Isla
Montebello Islands         survey, 8-10 January, 1992 / LeProvost Environmental Consultants 1 Video           (1992) Proposation conduct a marine biological survey of the waters surrounding the Montebello Islands : preprint of Department of Conservation and Land Management / prepared by Bowman Bishaw Gorham 1, v. (various pagings) Bowman Bishaw Gorham, [Perth]           (1993) Radiation Nazard assessment and monitoring programme for the Monte Bello Islands / prepared by Western Radiation Services for the Western Australian Department of Conservation and Land Management, Perth           (1993) Radiation Nazard assessment and monitoring programme for the Monte Bello Islands, August 1993 : report to the Departm of Conservation and Land Management / Yeth Western Australian Museum; elidea by P.F. Berry 104 p. : col + 1 may Western Australian Museum, [Perth]           Montebello Islands         (1993) Wonnich 1 petroleum exploration well, near Montebello Islands; August 1993 : report and recommendations of the Environmental Protection Authority 1 v. (various pagings) : 1 map Environmental Protection Authority, Perth           Montebello Islands         (1999) Monitobello renewal Reporters In: Landscope Vol. 13, no 1 (1997), p. 8 : col. III.           Montebello Islands         (1997) Montebello renewal Reprinted from: E+ v Vol. 11 (1997), p. 9 : 10           Montebello Islands         (1997) Montebello renewal Reprinted from: E+ v Vol. 11 (1997), p. 9 : 10           Montebello Islands         (1997) Montebello renewal Reprinted from: E+ v Vol. 11 (1997), p. 9 : 00           (1997) Montebello renewal Reprinted from: E+ v Vol. 11 (1997), p. 8 : col. III.           Montebell
<ul> <li>(1992) Proposal to conduct a marine biological survey of the waters surrounding the Montebello Islands: prepreprepreprepreprepreprepreprepreprep</li></ul>
for Department of Conservation and Land Management / prepared by Bowman Bishaw Gorham 1 v. (various Montebello Islands         prepared by Western Radiation Nearoid Strein Western Australian Department of Conservation and Land Management 45 (1993) Buryer of the marine Guna and habitato of the Montebello Islands, August 1993 : report to the Departm of Conservation and Land Management / by the Western Australian Museum : edited by P.F. Berry 104 p. : col + 1 map Western Australian Museum. [Perth]           Montebello Islands         (1993) Survey of the marine Guna and habitato of the Montebello Islands, August 1993 : report to the Departm of Conservation and Land Management / by the Western Australian Museum : edited by P.F. Berry 104 p. : col + 1 map Western Australian Museum. [Perth]           Montebello Islands         (1993) Wonnich 1 petroleum exploration well, near Montebello Islands : Ampolex Ltd : report and recommendations of the Environmental Protection Authority 1 v. (various pagings) : 1 map Environmental Protection Authority, Perth           Montebello Islands         (1997) Montebello renewal Reprinted from: E+ PVol.11 (1997) p. 9: col. III.           Montebello Islands         (1997) Montebello renewal Reprinted from: E+ PVol.11 (1997) p. 9: col. III.           Montebello Islands         (1997) Montebello renewal Reprinted from: E+ PVol.11 (1977) p. 9: col. III.           Montebello Islands         (1997) Montebello renewal Reprinted from: E+ PVol.11 (1977) p. 9: col. III.           Montebello Islands         (1997) Montebello renewal Reprinted from: E+ PVol.11 (1977) p. 9: col. III.           Montebello Islands         (1997) Montebello renewal Reprinted from: E+ PVol.11 (
for Department of Conservation and Land Management / prepared by Bowman Bishaw Gorham 1 v. (various pagings) Bowman Bishaw Gorham, [Perth]           Montebello Islands         (1993) Radiation Nazard assessment and monitoring programme for the Monte Bello Islands / prepared by Western Radiation Services for the Western Australian Department of Conservation and Land Management. Perth (1993) Survey of the marine fauna and habitato of the Montebello Islands, August 1993 : report to the Departm of Conservation and Land Management / by the Western Australian Museum : edited by P.F. Berry 104 p. : col + 1 map Western Australian Museum. [Perth]           Montebello Islands         + 1 map Western Australian Museum. [Perth]           Montebello Islands         (1995) Wonnich 1 petroleum exploration well, near Montebello Islands : Ampolex Ltd : report and recommendations of the Environmental Protection Authority 1 v. (various pagings) : 1 map Environmental Protection Authority, Perth           Montebello Islands         (1997) Montebello renewal Reprime for Wonnich field south-west of the Montebello Islands : report and recommendations of the Environmental Protection Authority ii, 1 v. (various pagings) : col. maps Environmental Protection Authority, Perth           Montebello Islands         (1997) Montebello renewal Reprinted from: E+ - Vol. 11 (1977) p. 9-10           (1997) Montebello renewal Reprimed from: E+ - Vol. 11 (1977) p. 9-10           (1997) Montebello renewal Reprinted from: E+ - Vol. 11 (1977) p. 9-10           (1997) Montebello renewal Reprimed from: E+ - Vol. 11 (1977) p. 9-10           (1997) Montebello renewal Reprinted from: E+ - Vol. 11 (1977) p. 9-10           (1997) Montebel
Montebello Islands         pagings] Bowman Bishaw Gorham, [Perth]           (1993) Radiation Services for the Western Australian Department of Conservation and Land Management 45 leaves : maps Dept, of Conservation & Land Management, Perth           (1993) Radiation Services for the Western Australian Museum, is edited by P.F. Berry 104 p. : col + 1 map Western Australian Museum, [Perth]           Montebello Islands         (1993) Survey of the marine fauna and habitas of the Montebello Islands, August 1993 : report to the Departm of Conservation and Land Management / by the Western Australian Museum, is edited by P.F. Berry 104 p. : col + 1 map Western Australian Museum, [Perth]           Montebello Islands         (1995) Montebello report and recommendations of the Environmental Protection Authority V. (various pagings) : 1 map Environmental Protection Authority, Perth           Montebello Islands         (1997) Montebello report in Warnich field south-west of the Montebello Islands : report and recommendations of the Environmental Protection Authority III, 1 v. (various pagings) : col. maps Environmental Protection Authority, Perth           Montebello Islands         (1997) Montebello renewal Protection Authority III, 3 p. : col. III.           Montebello Islands         (1997) Montebello renewal Protection Authority III, 3 p. : col. maps Environmental Protection Authority, III, 3 p. : col. maps Environmental Protection Authority III, 3 p. : col. maps Environmental Protection Authority, Perth           Montebello Islands         (1997) Wonnich gas development, south-west of the Montebello Islands : report and recommendations of the Environmental Protection Authority III, 3 p. : col. III.
(1993) Radiation hazard assessment and monitoring programme for the Monte Bello Islands / prepared by Western Radiation Services for the Western Australian Department of Conservation and Land Management, Perth         (1993) Survey of the marine fauna and habitats of the Montebello Islands, August 1993 : report to the Departm of Conservation and Land Management, Py the Western Australian Museum ; edited by P.F. Berry 164 p. : col 4 1 map Western Australian Museum ; Perth)         (1995) Wonnich 1 petroleum exploration well, near Montebello Islands : Ampolex Ltd : report and recommendations of the Environmental Protection Authority 1 v. (various pagings) : 1 map Environmental Protection Authority, Perth         Montebello Islands       (1996) Montebello renewal In: WATSNU Vol. 3, no. 2 (1996) p. 1-2         (1997) Appriasi drilling programme for Wonnich field south-west of the Montebello Islands : report and recommendations of the Environmental Protection Authority iii, 1 v. (various pagings) : col. maps Environmental Montebello Islands         (1997) Montebello renewal Reprinted from: E + P Vol. 11 (1997) p. 8 : col. iiil.         Montebello Islands       (1997) Montebello renewal Reprinted from: E + P Vol. 11 (1997) p. 8 : col. iiil.         Montebello Islands       (1997) Montebello renewal Repained from: E + P Vol. 11 (1997) p. 8 : col. iiil.         Montebello Islands       (1999) Wontebello renewal Repained from: E + P Vol. 11 (1997) P. 8 : col. iiil.         Montebello Islands       (1997) Montebello renewal Repained from: E + P Vol. 11 (1997) P. 8 : col. iiil.         Montebello Islands       (1999) Wontebello renewal Repained forpicet Diary and tr
Western Radiation Services for the Western Australian Department of Conservation and Land Management 45           Montebello Islands         [1993) Survey of the marine fauna and habitats of the Montebello Islands, August 1993 : report to the Departm of Conservation and Land Management / by the Western Australian Museum ; edited by P.F. Berry 104 p. : col + 1 map Western Australian Museum, [Perth]           Montebello Islands         + 1 map Western Australian Museum, 19 by the Western Australian Museum ; edited by P.F. Berry 104 p. : col + 1 map Western Australian Museum, [Perth]           Montebello Islands         Protection Authority, Perth           Montebello Islands         Protection Authority, Perth           Montebello Islands         (1996) Montebello reneval In: WATSNU Vol. 3, no. 2 (1996) p. 1-2           Montebello Islands         (1997) Montebello reneval In: WATSNU Vol. 3, no. 2 (1996) p. 1-2           Montebello Islands         (1997) Montebello reneval Reprinted from: E + P Vol. 13, no 1 (1997) p. 8 : col. iii.           Montebello Islands         (1997) Montebello reneval Reprinted from: E + P Vol. 11 (1997) p. 9 : 01           Montebello Islands         (1997) Montebello reneval Reprinted from: E + P Vol. 11 (1997) p. 9 : 01           Montebello Islands         (1997) Montebello reneval Reprinted from: E + P Vol. 11 (1997) p. 9 : 01           Montebello Islands         (1997) Montebello reneval Reprinted from: E + P Vol. 11 (1997) p. 9 : 01           Montebello Islands         (1999) Visual surveys of sand habitats within and adjacent t
Montebello Islands         leaves : maps Dept. of Conservation & Land Management, Perth           (1993) Survey of the marine fauna and habitatis of the Montebello Islands, August 1993 : report to the Departm           Montebello Islands         (1995) Worvey of the marine fauna and habitatis of the Montebello Islands : Ampolex Ltd : report and           Interbello Islands         (1995) Wornich 1 petroleum exploration well, near Montebello Islands : Ampolex Ltd : report and           recommendations of the Environmental Protection Authority 1 v. (various pagings): 1 map Environmental           Montebello Islands         (1996) Montebello reneval In: WATSNU Vol. 3, no. 2 (1996) p. 1-2           Montebello Islands         (1997) Appriasid dilling programme for Wonnich field south-west of the Montebello Islands : report and recommendations of the Environmental Protection Authority iii, 1 v. (various pagings) : col. maps Environmental Protection Islands           Montebello Islands         (1997) Montebello reneval progress In: Landscope Vol. 13, no 1 (1997) p. 8 : col. iii.           Montebello Islands         (1997) Montebello reneval aprogress In: Landscope Vol. 13, no 1 (1997) p. 6 : col. iii.           Montebello Islands         (1997) Montebello reneval aprogress In: Landscope Vol. 13, no 1 (1997) p. 6 : col. iii.           Montebello Islands         (1997) Montebello reneval aproject Diary and trip log 16 1 p.           Montebello Islands         (1997) Visual Surveys of sand habitats within and adjacent to pearl opxite leases. Monte bello Islands : report and recommendations of the Montebello Islands
(1993) Survey of the marine fauna and habitats of the Montebello Islands, August 1993: report to the Departm of Conservation and Land Management / by the Western Australian Museum; edited by P.F. Berry 104 p. : col + 1 map Western Australian Museum, [Perth]         (1995) Wonnich 1 petroleum exploration well, near Montebello Islands : Ampolex Ltd : report and recommendations of the Environmental Protection Authority 1 v. (Various pagings) : 1 map Environmental Protection Authority, Perth         Montebello Islands       [1996] Montebello renewal In: WATSNU Vol. 3, no. 2 (1996) p. 1-2         (1997) Appraisal drilling programme for Wonnich field south-west of the Montebello Islands : report and recommendations of the Environmental Protection Authority iii, 1 v. (various pagings) : col. maps Environmental Protection Authority, Perth         Montebello Islands       (1997) Montebello renewal Reprinted from: E + P Vol. 11 (1997) p. 8 : col. iiil.         Montebello Islands       (1997) Wonnich gas development, south-west of the Montebello Islands : report and recommendations of the Environmental Protection Authority ii. 3 pp. : col. maps Environmental Protection Authority, Ferth         Montebello Islands       (1997) Wonnich gas development, south-west of the Montebello Islands : report and recommendations of the Environmental Protection Authority ii. 3 pp. : col. maps Environmental Protection Authority ii. 3 pp. 2 (2002)         Montebello Islands       (1997) Wontebello renewal A western shield project Diary and trip 10161 p. (1999) Yisual surveys of sand habitats within and adjacent to pand cyster leases, Monte bello Islands : report and recommendations of the Environmental Protection Authority, Perth         (2000) Montebello
of Conservation and Land Management / by the Western Australian Museum ; edited by P.F. Berry 104 p. : col         Montebello Islands       + 1 map Western Australian Museum, [Perth]         (1995) Wonnich 1 petroleum exploration well, near Montebello Islands : Ampolex Ltd : report and recommendations of the Environmental Protection Authority 1 + . (various pagings) : 1 map Environmental Protection Authority, Perth         Montebello Islands       (1996) Montebello renewal In: WATSNU Vol. 3, no. 2 (1996) p. 1-2         (1997) Appraisal drilling programme for Wonnich field south-west of the Montebello Islands : report and recommendations of the Environmental Protection Authority, iii, 1 v. (various pagings) : col. maps Environmental Protection Authority, Perth         Montebello Islands       (1997) Montebello renewal Reprinted from: E + P Vol. 11 (1997) p. 8 : col. iil.         Montebello Islands       (1997) Montebello renewal Reprinted from: E + P Vol. 11 (1997) p. 9 : 10         (1997) Wontich gas development, south-west of the Montebello Islands : report and recommendations of the Environmental Protection Authority iii, 39 p. : col. maps Environmental Protection Authority, Perth         Montebello Islands       (1997) Montebello renewal A western Shield project Diard and trip log 161 p.         (1998) Nisual surveys of sand habitats within and adjacent to pearl oyster leases, Monte bello Islands : prepart for Morgan and Company / prepared by Bowman Bishaw and Gorham i. 7, 11 leaves : col. iii. Bowman Bishaw Gorham, West Perth         (2000) Montebellos magic : sailing the Pilbara coast, 2000 / Kevin Kenneally [et al.] x, 60 p. : iii., maps (sor Gorham Vest Perth
Montebello Islands         + 1 map Western Australian Museum, [Perth]           (1995) Wonrich 1 petroleum exploration well, near Montebello Islands : Ampolex Ltd : report and recommendations of the Environmental Protection Authority 1 v. (various pagings) : 1 map Environmental Protection Authority, Perth           Montebello Islands         (1996) Montebello renewal In: WATSNU Vol. 3, no. 2 (1996) p. 1-2 (1997) Appraisal drilling programme for Wonnich field south-west of the Montebello Islands : report and recommendations of the Environmental Protection Authority iii, 1 v. (various pagings) : col. maps Environmental Montebello Islands           Montebello Islands         (1997) Montebello renewal progress In: Landscope Vol. 13, no 1 (1997) p. 8 : col. iii.           Montebello Islands         (1997) Wonnich gas development, south-west of the Montebello Islands : report and recommendations of the Environmental Protection Authority, iii, 39 p. : col. maps Environmental Protection Authority, error (1999) Visual surveys of sand habitats within and adjacent to pearl oyster leases, Monte bello Islands : prepare for Morgan and Company / prepared by Bowman Bishaw and Gorham i, 7, 11 leaves : col. iii. Bowman Bishaw Montebello Islands           Montebello Islands         (2000) Montebello/Barrow Islands : regional perspective 2000 / Suc Osborn [et al.] X, 60 p. : iii., maps (som col.) Dept. of Conservation & Land Management, Kensington, W.A.           (2000) Montebello/Barrow Islands : regional perspective 2000 / Suc Osborn [et al.] 24 p. Dept. of Conservation & Land Management, Kensington, W.A.           (2000) Montebello Stands         (2000) Montebello Rangement, Kensington, W.A.           (2000) Montebello Stands
(1995) Wonnich 1 petroleum exploration well, near Montebello Islands : Ampolex Ltd : report and recommendations of the Environmental Protection Authority 1 v. (various pagings) : 1 map Environmental Protection Authority, Perth           Montebello Islands         (1996) Montebello renewal In: WATSNU Vol. 3, no. 2 (1996) p. 1-2           (1997) Appraisal drilling programme for Wonnich field south-west of the Montebello Islands : report and recommendations of the Environmental Protection Authority iii, 1 v. (various pagings) : col. maps Environmental Protection Authority, Perth           Montebello Islands         (1997) Montebello renewal progress In: Landscope Vol. 13, no 1 (1997) p. 8 : col. iil.           Montebello Islands         (1997) Montebello renewal Reprinted from: E + P Vol. 11 (1997) p. 9 : 10           (1997) Montebello renewal Reprinted from: E + P Vol. 11 (1997) p. 6 : col. iil.           Montebello Islands         (1997) Montebello renewal Reprinted from: E + P Vol. 11 (1997) p. 6 : col. iil.           Montebello Islands         (1997) Montebello renewal A western Shield project Diary and trip log 16 p.           (1999) Visual surveys of sand habitats within and adjacent to pearl oyster leases, Monte bello Islands : report and company / prepared by Bowman Bishaw and Gontam i, 7, 11 leaves : col. iil. Bowman Bishaw           Montebello Islands         (2000) Montebellos magic : sailing the Pilbara coast, 2000 / Sue Osborne [et al.] 24 p. Dept. of Conservation & Land Management, Kansington, W.A.           (2000) Montebellos magic : sailing the Pilbara coast, October 21-29, 2000 : expedition brinefing / Kevin Kenneal (2000) Montebellos magic : saili
recommendations of the Environmental Protection Authority 1 v. (various pagings) : 1 map Environmental Montebello Islands (1996) Montebello renewal In: WATSNU Vol. 3, no. 2 (1996) p. 1-2 (1997) Appraisal d'illing programme for Wonnich field south-west of the Montebello Islands : report and recommendations of the Environmental Protection Authority iii, 1 v. (various pagings) : col. maps Environmental Montebello Islands (1997) Montebello renewal progress In: Landscope Vol. 13, no 1 (1997) p. 8 : col. ill. Montebello Islands (1997) Montebello renewal Reprinted from: E + P Vol. 11 (1997) p. 8 : col. ill. Montebello Islands (1997) Montebello renewal Reprinted from: E + P Vol. 11 (1997) p. 9 = 10 (1997) Wonnich gas development, south-west of the Montebello Islands : report and recommendations of the Environmental Protection Authority iii, 3 p. : col. maps Environmental Protection Authority, Perth Montebello Islands (1997) Wontebello renewal A western shield project Diary and trip log 161 p. (1999) Visual surveys of sand habitats within and adjacent to pearl oyster leases, Monte bello Islands : prepare tor Morgan and Company / prepared by Bowman Bishaw and Gorham, i, 7, 11 leaves : col. ill. Bowman Bishaw Montebello Islands (2000) Montebello Rarrow Islands : regional perspective 2000 / Sue Osborne [et al.] x, 60 p. : ill., maps (som Montebello Islands (2000) Montebellos magic : sailing the Pilbara coast, 2000 / Kevin Kenneally [et al.] 24 p. Dept. of Conservation & Land Management, Kensington, W.A. (2000) Montebellos magic : sailing the Pilbara coast, October 21-29, 2000 : expedition briefing / Kevin Kenneal Montebello Islands (Land Management, Kensington, W.A. (2000) Survey of the marine fauna of the Montebello Islands, Western Australia and Christmas Island, Indian Ocean / edited by P.F. Berry and F.E. Wells x, 127 p. : maps Western Australia / Andrew A. Burbidge [e Montebello Islands In zerseration & Land Management, Kensington, W.A. (2001) The terrestrial veretorate fauna of the Montebello
recommendations of the Environmental Protection Authority 1 v. (various pagings) : 1 map Environmental Montebello Islands (1996) Montebello renewal In: WATSNU Vol. 3, no. 2 (1996) p. 1-2 (1997) Appraisal d'illing programme for Wonnich field south-west of the Montebello Islands : report and recommendations of the Environmental Protection Authority iii, 1 v. (various pagings) : col. maps Environmental Montebello Islands (1997) Montebello renewal progress In: Landscope Vol. 13, no 1 (1997) p. 8 : col. ill. Montebello Islands (1997) Montebello renewal Reprinted from: E + P Vol. 11 (1997) p. 8 : col. ill. Montebello Islands (1997) Montebello renewal Reprinted from: E + P Vol. 11 (1997) p. 9 = 10 (1997) Wonnich gas development, south-west of the Montebello Islands : report and recommendations of the Environmental Protection Authority iii, 3 p. : col. maps Environmental Protection Authority, Perth Montebello Islands (1997) Wontebello renewal A western shield project Diary and trip log 161 p. (1999) Visual surveys of sand habitats within and adjacent to pearl oyster leases, Monte bello Islands : prepare tor Morgan and Company / prepared by Bowman Bishaw and Gorham, i, 7, 11 leaves : col. ill. Bowman Bishaw Montebello Islands (2000) Montebello Rarrow Islands : regional perspective 2000 / Sue Osborne [et al.] x, 60 p. : ill., maps (som Montebello Islands (2000) Montebellos magic : sailing the Pilbara coast, 2000 / Kevin Kenneally [et al.] 24 p. Dept. of Conservation & Land Management, Kensington, W.A. (2000) Montebellos magic : sailing the Pilbara coast, October 21-29, 2000 : expedition briefing / Kevin Kenneal Montebello Islands (Land Management, Kensington, W.A. (2000) Survey of the marine fauna of the Montebello Islands, Western Australia and Christmas Island, Indian Ocean / edited by P.F. Berry and F.E. Wells x, 127 p. : maps Western Australia / Andrew A. Burbidge [e Montebello Islands In zerseration & Land Management, Kensington, W.A. (2001) The terrestrial veretorate fauna of the Montebello
Montebello Islands         Protection Authority, Perth           Montebello Islands         (1996) Montebello renewal In: WATSNU Vol. 3, no. 2 (1996) p. 1-2           Montebello Islands         (1997) Appraisal drilling programme for Wonnich field south-west of the Montebello Islands : report and recommendations of the Environmental Protection Authority iii, 1 v. (various pagings) : col. maps Environmental Montebello Islands           Montebello Islands         (1997) Montebello renewal Reprinted from: E + P Vol. 11 (1997) p. 9 : 10           Montebello Islands         (1997) Montebello renewal Reprinted from: E + P Vol. 11 (1997) p. 9 : 10           Montebello Islands         (1997) Montebello renewal Reprinted from: E + P Vol. 11 (1997) p. 9 : 10           Montebello Islands         (1997) Montebello renewal A western shield project Diary and trip log 161 p.           (1999) Montebello renewal A western shield project Diary and trip log 161 p.         (1999) Montebello renewal A western shield project Diary and trip log 161 p.           (2000) Montebello Renewal A western shield Project Diary and trip log 161 p.         (2000) Montebello/Barrow Islands : regional perspective 2000 / Sue Osborne [et al.] x, 60 p. : ill., maps (som col.) Dept. of Conservation & Land Management, Karis (2000) Kontebello Islands           Montebello Islands         (2000) Montebello Renewal and the Pilbara coast, 2000 / Kevin Kenneally [et al.] 24 p. Dept. of Conservation & Land Management, Kensington, W.A.           (2000) Montebello Islands         (2000) Montebello Renewali : sailing the Pilbara coast, October 21-29, 2000 : expedition
Montebelio Islands         (1996) Montebelio renewal In: WATSNU Vol. 3, no. 2 (1996) p. 1-2           (1997) Apraisal drilling programme for Wonnich field south-west of the Montebelio Islands : report and recommendations of the Environmental Protection Authority iii, 1 v. (various pagings) : col. maps Environmental Montebelio Islands           Montebelio Islands         (1997) Montebelio renewal progress In: Landscope Vol. 13, no 1 (1997) p. 8 : col. iii.           Montebelio Islands         (1997) Montebelio renewal progress In: Landscope Vol. 13, no 1 (1997) p. 9-10           Montebelio Islands         (1997) Montebelio renewal progress In: Landscope Vol. 13, no 1 (1997) p. 8 : col. iii.           Montebelio Islands         (1997) Montebelio renewal progress In: Landscope Vol. 13, no 1 (1997) p. 8 : col. iii.           Montebelio Islands         (1997) Montebelio renewal A western shield project Diary and trip log 161 p.           Montebelio Islands         (1999) Montebelio renewal A western shield project Diary and trip log 161 p.           (2000) Montebelio Sarow Islands : regional perspective 2000 / Sue Osborne [et al.] x, 60 p. : iii., maps (som col.) Dept. of Conservation & Land Management, Marine Conservation Branch, Fremantle, W.A.           (2000) Montebelio smagic : sailing the Pilbara coast, 2000 / Kevin Kenneally [et al.] 24 p. Dept. of Conservation & Land Management, Kensington, W.A.           (2000) Montebelio smagic : sailing the Pilbara coast, October 21-29, 2000 : expedition briefing / Kevin Kenneal           Montebelio Islands         [et al.] 23 p. Dept. of Conservation & Land Management, Kens
(1997) Appraisal drilling programme for Wonnich field south-west of the Montebello Islands : report and recommendations of the Environmental Protection Authority iii, 1 v. (various pagings) : col. maps Environmental Protection Authority, Perth           Montebello Islands         (1997) Montebello renewal progress In: Landscope, - Vol. 13, no 1 (1997) p. 8 : col. ill.           Montebello Islands         (1997) Montebello renewal Reprinted from: E + P. Vol. 11 (1997) p. 9 + 0           Montebello Islands         (1997) Montebello renewal Reprinted from: E + P. Vol. 11 (1997) p. 9 + 0           Montebello Islands         (1997) Wonnichega development, south-west of the Montebello Islands : report and recommendations of the Environmental Protection Authority iii, 39 p. : col. maps Environmental Protection Authority, Perth           Montebello Islands         (1999) Visual surveys of sand habitats within and adjacent to pearl oyster leases. Monte bello Islands : report and recommendations of the Gromman Bishaw and Gorham i, 7, 11 leaves : col. ill., maps (som Col.) Dept. of Conservation & L and Management, Marine Conservation Branch, Fremantle, W.A.           Montebello Islands         (2000) Montebellos magic : sailing the Pilbara coast, October 21-29, 2000 : expedition briefing / Kevin Kenneal           Montebello Islands         [et al.] 24 p. Dept. of Conservation & L and Management, Kensington, W.A.           (2000) Montebellos magic : sailing the Pilbara coast, October 21-29, 2000 : expedition briefing / Kevin Kenneal           Montebello Islands         [et al.] 23 p. Dept. of Conservation & L and Management, Kensington, W.A.           (2000) Montebellos magi
recommendations of the Environmental Protection Authority iii, 1 v. (various pagings) : col. maps Environmental Protection Authority, Perth           Montebello Islands         (1997) Montebello renewal progress In: Landscope Vol. 13, no 1 (1997) p. 8 : col. ill.           Montebello Islands         (1997) Montebello renewal Reprinted from: E + P Vol. 11 (1997) p. 9 : 10           Montebello Islands         (1997) Wontebello renewal Reprinted from: E + P Vol. 11 (1997) p. 9 : 10           Montebello Islands         (1997) Wontebello renewal A western shield project Diary and trip log 161 p.           Montebello Islands         (1999) Montebello renewal A western shield project Diary and trip log 161 p.           Montebello Islands         (1999) Montebello Greewal A western shield project Diary and trip log 161 p.           (2000) Montebello/Barrow Islands : regional perspective 2000 / Sue Osborne [et al.] x, 60 p. : ill., maps (som col.) Dept. of Conservation & Land Management, Marine Conservation Branch, Fremantle, W.A.           (2000) Montebello/Barrow Islands : regional perspective 2000 / Kevin Kenneally [et al.] 24 p. Dept. of Conservation & Land Management, Kensington, W.A.           (2000) Montebellos magic : sailing the Pilbara coast, Cotobr 21-29, 2000 : expedition briefing / Kevin Kenneal           Montebello Islands         [et al.] 23 p. Dept. of Conservation & Land Management, Kensington, W.A.           (2000) Survey of the marine fauna of the Montebello Islands, Western Australia and Christmas Island, Indian           Montebello Islands         [et al.] 23 p. Dept. of Conservation
Montebello Islands         Protection Authority, Perth           Montebello Islands         (1997) Montebello renewal progress in: Landscope Vol. 13, no 1 (1997) p. 8 : col. ill.           Montebello Islands         (1997) Montebello renewal Reprinted from: E + P Vol. 11 (1997) p. 9 : 10           Montebello Islands         (1997) Wonnich gas development, south-west of the Montebello Islands : report and recommendations of the Montebello Islands           Montebello Islands         (1999) Wonze protection Authority iii, 39 p. : col. maps Environmental Protection Authority, Perth           Montebello Islands         (1999) Wisual surveys of sand habitats within and adjacent to pearl oyster leases, Monte bello Islands : prepare for Morgan and Company / prepared by Bowman Bishaw and Gorham i, 7, 11 leaves : col. ill. Bowman Bishaw Gorham, West Perth           (2000) Montebello Barrow Islands : regional perspective 2000 / Sue Osborne [et al.] x, 60 p. : ill., maps (som col.) Dept. of Conservation & Land Management, Kensington, W.A.           (2000) Montebellos magic : sailing the Pilbara coast, October 21-29, 2000 : expedition briefing / Kevin Kenneal           Montebello Islands         [et al.] 23 p. Dept. of Conservation & Land Management, Kensington, W.A.           (2000) Montebellos magic : sailing the Pilbara coast, October 21-29, 2000 : expedition briefing / Kevin Kenneal           Montebello Islands         [et al.] 23 p. Dept. of Conservation & Land Management, Kensington, W.A.           (2000) The terrestrial vertebrate fauna of the Montebello Islands, Western Australia An Christmas Island, Indian Ocean / edited by P.F. B
Montebello Islands         (1997) Montebello renewal progress In: Landscope Vol. 13, no 1 (1997) p. 8 : col. ill.           Montebello Islands         (1997) Montebello renewal Reprinted from: E + P Vol. 11 (1997) p. 9-10           Montebello Islands         (1997) Wonnich gas development, south-west of the Montebello Islands : report and recommendations of the Environmental Protection Authority, Perth           Montebello Islands         (1999) Visual surveys of sand habitats within and adjacent to pearl oyster leases, Monte bello Islands : prepare for Morgan and Company / prepared by Bowman Bishaw and Gorham i, 7, 11 leaves : col. ill. Bowman Bishaw Gorham, West Perth           Montebello Islands         (2000) Montebello/Barrow Islands : regional perspective 2000 / Sue Osborne [et al.] x, 60 p. : ill., maps (som col.) Dept. of Conservation & Land Management, Marine Conservation Branch, Fremantle, W.A.           Montebello Islands         (2000) Montebellos magic : sailing the Pilbara coast, 2000 / Kevin Kenneally [et al.] 24 p. Dept. of Conservation & Land Management, Kensington, W.A.           Montebello Islands         [et al.] 23 p. Dept. of Conservation & Land Management, Kensington, W.A.           (2000) Montebellos magic : sailing the Pilbara coast, October 21-29, 2000 : expedition briefing / Kevin Kenneall           Montebello Islands         [et al.] 23 p. Dept. of Conservation & Land Management, Kensington, W.A.           (2000) Montebellos magic : sailing the Pilbara coast, October 21-29, 2000 : expedition briefing / Kevin Kenneall           Montebello Islands         [et al.] 23 p. Dept. of Conservation & Land Management, Kens
Montebello Islands         (1997) Montebello renewal Reprinted from: E + P V. 1.1 (1997) p. 9-10           Montebello Islands         (1997) Wonnich gas development, south-west of the Montebello Islands : report and recommendations of the Environmental Protection Authority iii, 39 p. : col. maps Environmental Protection Authority, Perth           Montebello Islands         (1999) Montebello renewal A western shield project Diary and trip log 161 p.           (1999) Visual surveys of sand habitats within and adjacent to pearl cyster leases, Monte bello Islands : prepare for Morgan and Company / prepared by Bowman Bishaw and Gorham i, 7, 11 leaves : col. ill. Bowman Bishaw Montebello Islands           Montebello Islands         Gorham, West Perth           (2000) Montebello/Barrow Islands : regional perspective 2000 / Sue Osborne [et al.] x, 60 p. : ill., maps (som Montebello Islands           Montebello Islands         (2000) Montebellos magic : sailing the Pilbara coast, 2000 / Kevin Kenneally [et al.] 24 p. Dept. of Conservation & Land Management, Kensington, W.A.           (2000) Montebellos magic : sailing the Pilbara coast, October 21-29, 2000 : expedition briefing / Kevin Kenneall           Montebello Islands         [et al.] 23 p. Dept. of Conservation & Land Management, Kensington, W.A.           (2000) Survey of the marine fauna of the Montebello Islands, Western Australian Museum, Perth           (2000) Survey of the marine fauna of the Montebello Islands, Western Australian Museum, Perth           (2000) Gormar adiation levels at the Montebello Islands, June 2001 / by Radiation Health Section [23] leaves col. ill., maps Health Dept.,
Montebello Islands         (1997) Montebello renewal Reprinted from: E + P V. 1.1 (1997) p. 9-10           (1997) Wonnich gas development, south-west of the Montebello Islands : report and recommendations of the Environmental Protection Authority iii, 39 p. : col. maps Environmental Protection Authority, Perth           Montebello Islands         (1999) Wontebello renewal A western shield project Diary and trip log 161 p.           (1999) Visual surveys of sand habitats within and adjacent to pearl cyster leases, Monte bello Islands : prepare for Morgan and Company / prepared by Bowman Bishaw and Gorham i, 7, 11 leaves : col. ill. Bowman Bishaw Montebello Islands           (2000) Montebello/Barrow Islands : regional perspective 2000 / Sue Osborne [et al.] x, 60 p. : ill., maps (som col.) Dept. of Conservation & Land Management, Marine Conservation Branch, Fremantle, W.A.           (2000) Montebellos magic : sailing the Pilbara coast, 2000 / Kevin Kenneally [et al.] 24 p. Dept. of Conservation & Land Management, Kensington, W.A.           (2000) Montebellos magic : sailing the Pilbara coast, October 21-29, 2000 : expedition briefing / Kevin Kenneall (2000) Montebellos magic : sailing the Pilbara coast, Uctober 21-29, 2000 : expedition briefing / Kevin Kenneall (2000) Survey of the marine fauna of the Montebello Islands, Western Australia and Christmas Island, Indian Ocean / edited by P.F. Berry and F.E. Wells x. 127 p. : maps Western Australian Museum, Perth           (2000) The terrestrial vertebrate fauna of the Montebello Islands, June 2001 / by Radiation Health Section [23] leaves col. ill., maps Health Dept., Perth           (2001) Gamma radiation levels at the Montebello Islands, June 2001 / by Radiation Health Section [23] leaves col. ill., maps Heal
(1997) Wonnich gas development, south-west of the Montebello Islands : report and recommendations of the Environmental Protection Authority iii, 39 p. : col. maps Environmental Protection Authority, Perth Montebello Islands           Montebello Islands         (1999) Montebello renewal A western shield project Diary and trip log 161 p. (1999) Visual surveys of sand habitats within and adjacent to pearl oyster leases, Monte bello Islands : prepare for Morgan and Company / prepared by Bowman Bishaw and Gorham i, 7, 11 leaves : col. ill. Bowman Bishaw Gorham, West Perth           (2000) Montebello/Barrow Islands : regional perspective 2000 / Sue Osborne [et al.] x, 60 p. : ill., maps (som col.) Dept. of Conservation & Land Management, Marine Conservation Branch, Fremantle, W.A.           (2000) Montebellos magic : sailing the Pilbara coast, 2000 / Kevin Kenneally [et al.] 24 p. Dept. of Conservation & Land Management, Kensington, W.A.           (2000) Montebellos magic : sailing the Pilbara coast, October 21-29, 2000 : expedition briefing / Kevin Kenneall [et al.] 23 p. Dept. of Conservation & Land Management, Kensington, W.A.           (2000) Montebellos magic : saling the Pilbara coast, October 21-29, 2000 : expedition briefing / Kevin Kenneall [et al.] 23 p. Dept. of Conservation & Land Management, Kensington, W.A.           (2000) Survey of the marine fauna of the Montebello Islands, Western Australia and Christmas Island, Indian Ocean / edited by P.F. Berry and F.E. Wells x, 127 p. : maps Western Australia / Andrew A. Burbidge [e Montebello Islands           Montebello Islands         In: CALMScience Vol. 3 (2000) p. 95-107 : 1 map           (2001) The terrestrial vertebrate fauna of the Montebello Islands, June 2001 / by Radiation Health Section [23
Montebello Islands         Environmental Protection Authority iii, 39 p. : col. maps Environmental Protection Authority, Perth           Montebello Islands         (1999) Montebello renewal A western shield project Diary and trip log 161 p. (1999) Visual surveys of sand habitats within and adjacent to pearl oyster leases, Monte bello Islands : prepare for Morgan and Company / prepared by Bowman Bishaw and Gorham i, 7, 11 leaves : col. ill. Bowman Bishaw           Montebello Islands         Gorham, West Perth         (2000) Montebello/Barrow Islands : regional perspective 2000 / Sue Osborne [et al.] x, 60 p. : ill., maps (som col.) Dept. of Conservation & Land Management, Marine Conservation Branch, Fremantle, W.A.           Montebello Islands         & Land Management, Kensington, W.A.         (2000) Montebellos magic : sailing the Pilbara coast, October 21-29, 2000 : expedition briefing / Kevin Kenneal Montebello Islands         [et al.] 23 p. Dept. of Conservation & Land Management, Kensington, W.A.           (2000) Montebellos magic : sailing the Pilbara coast, October 21-29, 2000 : expedition briefing / Kevin Kenneal Montebello Islands         [et al.] 23 p. Dept. of Conservation & Land Management, Kensington, W.A.           (2000) Survey of the marine fauna of the Montebello Islands, Western Australia Museum, Perth         (2000) The terrestrial vertebrate fauna of the Montebello Islands, Western Australia / Andrew A. Burbidge [et Montebello Islands           (2001) Garma radiation levels at the Montebello Islands, June 2001 / by Radiation Health Section [23] leaves col. ill., maps Health Dept., Perth           (2002) Turning the tide : the eradication of invasive species : proceedings of the International Conference
Montebello Islands       (1999) Montebello renewal A western shield project Diary and trip log 161 p.         (1999) Visual surveys of sand habitats within and adjacent to pearl cyster leases, Monte bello Islands : prepare for Morgan and Company / prepared by Bowman Bishaw and Gorham, i, 7, 11 leaves : col. ill. Bowman Bishaw         Montebello Islands       (2000) Montebello/Barrow Islands : regional perspective 2000 / Sue Osborne [et al.] x, 60 p. : ill., maps (som col.) Dept. of Conservation & Land Management, Marine Conservation Branch, Fremantle, W.A.         Montebello Islands       (2000) Montebellos magic : sailing the Pilbara coast, 2000 / Kevin Kenneally [et al.] 24 p. Dept. of Conservation & Land Management, Kensington, W.A.         Montebello Islands       (2000) Montebellos magic : sailing the Pilbara coast, October 21-29, 2000 : expedition briefing / Kevin Kenneal [et al.] 23 p. Dept. of Conservation & Land Management, Kensington, W.A.         Montebello Islands       (2000) Survey of the marine fauna of the Montebello Islands, Western Australia and Christmas Island, Indian Ocean / edited by P.F. Berry and F.E. Wells x, 127 p. : maps Western Australia / Andrew A. Burbidge [et In: CALMScience Vol. 3 (2000) p. 95-107 : 1 map         Montebello Islands       (2001) Gamma radiation levels at the Montebello Islands, June 2001 / by Radiation Health Section [23] leaves col. ill., maps Health Dept., Perth         (2002) Turning the tide : the eradication of invasive species : proceedings of the International Conference on Eradication of Island Invasives / edited by C.R. Veitch and M.N. Clout viii, 414 p. : maps IUCN, Gland, Switzerf         (2004) Indicative management plan for the proposed Montebello/B
(1999) Visual surveys of sand habitats within and adjacent to pearl oyster leases, Monte bello Islands : prepare for Morgan and Company / prepared by Bowman Bishaw and Gorham i, 7, 11 leaves : col. ill. Bowman Bishaw Gorham, West Perth         (2000) Montebello/Barrow Islands : regional perspective 2000 / Sue Osborne [et al.] x, 60 p. : ill., maps (som col.) Dept. of Conservation & Land Management, Marine Conservation Branch, Fremantle, W.A.         (2000) Montebellos magic : sailing the Pilbara coast, 2000 / Kevin Kenneally [et al.] 24 p. Dept. of Conservation & Land Management, Kensington, W.A.         (2000) Montebellos magic : sailing the Pilbara coast, October 21-29, 2000 : expedition briefing / Kevin Kenneal [et al.] 23 p. Dept. of Conservation & Land Management, Kensington, W.A.         (2000) Survey of the marine fauna of the Montebello Islands, Western Australia and Christmas Island, Indian Ocean / edited by P.F. Berry and F.E. Wells x, 127 p. : maps Western Australia Andrew A. Burbidge [et Montebello Islands         Montebello Islands       Ocean / edited by P.F. Berry and F.E. Wells x, 127 p. : maps Western Australia / Andrew A. Burbidge [et Montebello Islands         Montebello Islands       (2000) Turning the tide : the eradication of invasive species : proceedings of the International Conference on Eradication of Island Invasives / edited by C.R. Veitch and M.N. Clout viii, 414 p. : maps IUCN, Gland, Switzerf (2004) Indicative management plan for the proposed Montebello/Barrow Islands marine conservation reserves Department of Conservation and Land Management, Marine Parks & Reserves Authority viii, 101 p. : maps (sc Col.) Dept. of Conservation & Land Management, Kensington, W.A.]         (2004) Your guide to Montebello/Barrow Islands marine conserves 1 p
Montebello Islands         for Morgan and Company / prepared by Bowman Bishaw and Gorham i, 7, 11 leaves : col. ill. Bowman Bishaw           Montebello Islands         (2000) Montebello/Barrow Islands : regional perspective 2000 / Sue Osborne [et al.] x, 60 p. : ill., maps (som col.) Dept. of Conservation & Land Management, Marine Conservation Branch, Fremantle, W.A.           Montebello Islands         (2000) Montebellos magic : sailing the Pilbara coast, 2000 / Kevin Kenneally [et al.] 24 p. Dept. of Conservation & Land Management, Kensington, W.A.           (2000) Montebellos magic : sailing the Pilbara coast, October 21-29, 2000 : expedition briefing / Kevin Kenneal           Montebello Islands         [et al.] 23 p. Dept. of Conservation & Land Management, Kensington, W.A.           (2000) Survey of the marine fauna of the Montebello Islands, Western Australia and Christmas Island, Indian Ocean / edited by P.F. Berry and F.E. Wells x, 127 p. : maps Western Australia and Christmas Island, Indian Ocean / edited by P.F. Berry and F.E. Wells x, 127 p. : maps Western Australia / Andrew A. Burbidge [et n: CALMScience Vol. 3 (2000) p. 95-107 : 1 map           Montebello Islands         (2001) Gamma radiation levels at the Montebello Islands, June 2001 / by Radiation Health Section [23] leaves col. ill., maps Health Dept., Perth           Montebello Islands         (2002) Turning the tide : the eradication of invasive species : proceedings of the International Conference on Eradication of Island Invasives / edited by C.R. Veitch and M.N. Clout viii, 414 p. : maps IUCN, Gland, Switzerf           Montebello Islands         (2004) Indicative management plan for the proposed Montebello/Barrow Islands marine conserv
Montebello Islands         Gorham, West Perth           (2000) Montebello/Barrow Islands : regional perspective 2000 / Sue Osborne [et al.] x, 60 p. : ill., maps (som col.) Dept. of Conservation & Land Management, Marine Conservation Branch, Fremantle, W.A.           (2000) Montebellos magic : sailing the Pilbara coast, 2000 / Kevin Kenneally [et al.] 24 p. Dept. of Conservation & Land Management, Kensington, W.A.           (2000) Montebellos magic : sailing the Pilbara coast, October 21-29, 2000 : expedition briefing / Kevin Kenneal [et al.] 23 p. Dept. of Conservation & Land Management, Kensington, W.A.           (2000) Survey of the marine fauna of the Montebello Islands, Western Australia and Christmas Island, Indian Ocean / edited by P.F. Berry and F.E. Wells x, 127 p. : maps Western Australia Museum, Perth           (2000) The terrestrial vertebrate fauna of the Montebello Islands, Western Australia / Andrew A. Burbidge [et In: CALMScience Vol. 3 (2000) p. 95-107 : 1 map           Montebello Islands         (2001) Garma radiation levels at the Montebello Islands, June 2001 / by Radiation Health Section [23] leaves col. ill., maps Health Dept., Perth           Montebello Islands         (2002) Turning the tide : the eradication of invasive species : proceedings of the International Conference on Eradication of Island Invasives / edited by C.R. Veitch and M.N. Clout viii, 414 p. : maps IUCN, Gland, Switzerl (2004) Indicative management plan for the proposed Montebello/Barrow Islands marine conservation reserves Department of Conservation and Land Management, Marine Parks & Reserves Authority viii, 101 p. : maps (sc col.) Dept. of Conservation and Land Management, Marine Parks & Reserves Authority viii, 101 p. : maps (sc col.) Dept. of Conservation and Land Manageme
(2000) Montebello/Barrow Islands : regional perspective 2000 / Sue Osborne [et al.] x, 60 p. : ill., maps (som col.) Dept. of Conservation & Land Management, Marine Conservation Branch, Fremantle, W.A.         (2000) Montebellos magic : sailing the Pilbara coast, 2000 / Kevin Kenneally [et al.] 24 p. Dept. of Conservation & Land Management, Kensington, W.A.         (2000) Montebellos magic : sailing the Pilbara coast, October 21-29, 2000 : expedition briefing / Kevin Kenneal [et al.] 23 p. Dept. of Conservation & Land Management, Kensington, W.A.         (2000) Montebellos magic : sailing the Pilbara coast, October 21-29, 2000 : expedition briefing / Kevin Kenneal [et al.] 23 p. Dept. of Conservation & Land Management, Kensington, W.A.         (2000) Survey of the marine fauna of the Montebello Islands, Western Australia and Christmas Island, Indian Ocean / edited by P.F. Berry and F.E. Wells x, 127 p. : maps Western Australia / Andrew A. Burbidge [et In: CALMScience Vol. 3 (2000) p. 95-107 : 1 map         Montebello Islands       [In: CALMScience Vol. 3 (2000) p. 95-107 : 1 map         (2001) Gamma radiation levels at the Montebello Islands, June 2001 / by Radiation Health Section [23] leaves col. ill., maps Health Dept., Perth         Montebello Islands       [2002) Turning the tide : the eradication of invasive species : proceedings of the International Conference on Eradication of Island Invasives / edited by C.R. Veitch and M.N. Clout viii, 414 p. : maps IUCN, Gland, Switzerl         (2004) Indicative management plan for the proposed Montebello/Barrow Islands marine conservation reserves Department of Conservation & Land Management, Marine Parks & Reserves Authority viii, 101 p. : maps (sc col.) Dept. of Conservation & Land Management,
Montebello Islands         col.) Dept. of Conservation & Land Management, Marine Conservation Branch, Fremantle, W.A.           (2000) Montebellos magic : sailing the Pilbara coast, 2000 / Kevin Kenneally [et al.] 24 p. Dept. of Conservation & Land Management, Kensington, W.A.           (2000) Montebellos magic : sailing the Pilbara coast, October 21-29, 2000 : expedition briefing / Kevin Kenneal           (2000) Montebellos magic : sailing the Pilbara coast, October 21-29, 2000 : expedition briefing / Kevin Kenneal           Montebello Islands         [et al.] 23 p. Dept. of Conservation & Land Management, Kensington, W.A.           (2000) Survey of the marine fauna of the Montebello Islands, Western Australia and Christmas Island, Indian           Ocean / edited by P.F. Berry and F.E. Wells x, 127 p. : maps Western Australia / Andrew A. Burbidge [et ln: CALIMScience Vol. 3 (2000) p. 95-107 : 1 map           (2001) Gamma radiation levels at the Montebello Islands, June 2001 / by Radiation Health Section [23] leaves           col. ill., maps Health Dept., Perth           (2002) Turning the tide : the eradication of invasive species : proceedings of the International Conference on           Eradication of Island Invasives / edited by C.R. Veitch and M.N. Clout vili, 414 p. : maps IUCN, Gland, Switzerl           (2004) Your guide to Montebello/Barrow Islands marine conservation reserves           Depat. of Conservation & Land Management, Kanington, W.A.]           (2004) Your guide to Montebello/Barrow Islands marine conservation reserves 1 pamphlet Dept. of Conservatin and Land Management, Kensington, W.A.] <tr< td=""></tr<>
Montebello Islands         col.) Dept. of Conservation & Land Management, Marine Conservation Branch, Fremantle, W.A.           (2000) Montebellos magic : sailing the Pilbara coast, 2000 / Kevin Kenneally [et al.] 24 p. Dept. of Conservation & Land Management, Kensington, W.A.           (2000) Montebellos magic : sailing the Pilbara coast, October 21-29, 2000 : expedition briefing / Kevin Kenneal [et al.] 23 p. Dept. of Conservation & Land Management, Kensington, W.A.           (2000) Survey of the marine fauna of the Montebello Islands, Western Australia and Christmas Island, Indian Ocean / edited by P.F. Berry and F.E. Wells x, 127 p. : maps Western Australian Museum, Perth (2000) The terrestrial vertebrate fauna of the Montebello Islands, Western Australia / Andrew A. Burbidge [et in: CALMScience Vol. 3 (2000) p. 95-107 : 1 map (2001) Gamma radiation levels at the Montebello Islands, June 2001 / by Radiation Health Section [23] leaves col. ill., maps Health Dept., Perth           Montebello Islands         (2002) Turning the tide : the eradication of invasive species : proceedings of the International Conference on Eradication of Island Invasives / edited by C.R. Veitch and M.N. Clout viii, 414 p. : maps IUCN, Gland, Switzerl (2004) Indicative management plan for the proposed Montebello/Barrow Islands marine conservation reserves Department of Conservation & Land Management, Kensington, W.A.]           (2004) Your guide to Montebello/Barrow Islands marine conservation reserves 1 pamphlet Dept. of Conservation & Land Management, Kensington, W.A.]           (2004) Your guide to Montebello/Barrow Islands marine conservation reserves 1 pamphlet Dept. of Conservation & Land Management, Kensington, W.A.]           (2004) Your guide to Montebello/Barrow Islands marine conservation rese
(2000) Montebellos magic : sailing the Pilbara coast, 2000 / Kevin Kenneally [et al.] 24 p. Dept. of Conservata         Montebello Islands       & Land Management, Kensington, W.A.         (2000) Montebellos magic : sailing the Pilbara coast, October 21-29, 2000 : expedition briefing / Kevin Kenneal         (2000) Montebellos magic : sailing the Pilbara coast, October 21-29, 2000 : expedition briefing / Kevin Kenneal         (2000) Survey of the marine fauna of the Montebello Islands, Western Australia and Christmas Island, Indian         Montebello Islands       Ocean / edited by P.F. Berry and F.E. Wells x, 127 p. : maps Western Australia and Christmas Island, Indian         Montebello Islands       Ocean / edited by P.F. Berry and F.E. Wells x, 127 p. : maps Western Australia / Andrew A. Burbidge [et         Montebello Islands       In: CALMScience Vol. 3 (2000) p. 95-107 : 1 map         (2001) Gamma radiation levels at the Montebello Islands, June 2001 / by Radiation Health Section [23] leaves         col. ill., maps Health Dept., Perth         (2002) Turning the tide : the eradication of invasive species : proceedings of the International Conference on         Eradication of Island Invasives / edited by C.R. Veitch and M.N. Clout viii, 414 p. : maps IUCN, Gland, Switzerl         (2004) Your guide to Montebello/Barrow Islands marine conservation reserves         Department of Conservation at Land Management, Kensington, W.A.]         (2004) Your guide to Montebello/Barrow Islands marine conservation reserves 1 pamphlet Dept. of Conservation <td< td=""></td<>
Montebello Islands         & Land Management, Kensington, W.A.           (2000) Montebellos magic : sailing the Pilbara coast, October 21-29, 2000 : expedition briefing / Kevin Kenneal [et al.] 23 p. Dept. of Conservation & Land Management, Kensington, W.A.           (2000) Survey of the marine fauna of the Montebello Islands, Western Australia and Christmas Island, Indian Ocean / edited by P.F. Berry and F.E. Wells x, 127 p. : maps Western Australian Museum, Perth (2000) The terrestrial vertebrate fauna of the Montebello Islands, Western Australia / Andrew A. Burbidge [ef Montebello Islands           Montebello Islands         In: CALMScience Vol. 3 (2000) p. 95-107 : 1 map (2001) Gamma radiation levels at the Montebello Islands, June 2001 / by Radiation Health Section [23] leaves col. ill., maps Health Dept., Perth           Montebello Islands         (2002) Turning the tide : the eradication of invasive species : proceedings of the International Conference on Eradication of Island Invasives / edited by C.R. Veitch and M.N. Clout viii, 414 p. : maps IUCN, Gland, Switzerl (2004) Indicative management plan for the proposed Montebello/Barrow Islands marine conservation reserves Department of Conservation and Land Management, Marine Parks & Reserves Authority viii, 101 p. : maps (so col.) Dept. of Conservation & Land Management, Kensington, W.A.]           Montebello Islands         & Land Management, Kensington, W.A.           (2004) Your guide to Montebello/Barrow Islands marine conservation reserves 1 pamphlet Dept. of Conservation Reserves, northwest Western Australia / Kevin Bancroft [et al.] Reprinted from: Australian Coral Reef Societ 83rd Annual Conference, Fremantle, Western Australia, 9-11th October, 2007 p. 17 Conference Organising Committee, Perth
(2000) Montebellos magic : sailing the Pilbara coast, October 21-29, 2000 : expedition briefing / Kevin Kenneal         Montebello Islands       [et al.] 23 p. Dept. of Conservation & Land Management, Kensington, W.A.         Montebello Islands       (2000) Survey of the marine fauna of the Montebello Islands, Western Australia and Christmas Island, Indian         Montebello Islands       Ocean / edited by P.F. Berry and F.E. Wells x, 127 p. : maps Western Australia Museum, Perth         (2000) The terrestrial vertebrate fauna of the Montebello Islands, Western Australia / Andrew A. Burbidge [e         Montebello Islands       [2001) Gamma radiation levels at the Montebello Islands, June 2001 / by Radiation Health Section [23] leaves         color) distribute tide : the eradication of invasive species : proceedings of the International Conference on         Eradication of Island Invasives / edited by C.R. Veitch and M.N. Clout viii, 414 p. : maps IUCN, Gland, Switzerl         (2004) Indicative management plan for the proposed Montebello/Barrow Islands marine conservation reserves         Department of Conservation and Land Management, Kensington, W.A.]         (2004) Your guide to Montebello/Barrow Islands marine conservation reserves 1 pamphlet Dept. of Conservation         & Land Management, Kensington, W.A.         (2007) A regionally significant reef complex within the Montebello and Barrow Islands Marine Conservation         Reserves, northwest Western Australia / Kevin Bancroft [et al.] Reprinted from: Australian Coral Reef Societ         83rd Annual Conference, Fremantle, W
Montebello Islands       [et al.] 23 p. Dept. of Conservation & Land Management, Kensington, W.A.         Montebello Islands       (2000) Survey of the marine fauna of the Montebello Islands, Western Australia and Christmas Island, Indian Ocean / edited by P.F. Berry and F.E. Wells x, 127 p. : maps Western Australia Museum, Perth         Montebello Islands       Ocean / edited by P.F. Berry and F.E. Wells x, 127 p. : maps Western Australia / Andrew A. Burbidge [et al.] 23 p. 000 The terrestrial vertebrate fauna of the Montebello Islands, Western Australia / Andrew A. Burbidge [et al.] CALMScience Vol. 3 (2000) p. 95-107 : 1 map         Montebello Islands       (2001) Garmar adiation levels at the Montebello Islands, June 2001 / by Radiation Health Section [23] leaves col. ill., maps Health Dept., Perth         Montebello Islands       (2002) Turning the tide : the eradication of invasive species : proceedings of the International Conference on Eradication of Island Invasives / edited by C.R. Veitch and M.N. Clout viii, 414 p. : maps IUCN, Gland, Switzerl (2004) Indicative management plan for the proposed Montebello/Barrow Islands marine conservation reserves Department of Conservation and Land Management, Kensington, W.A.]         Montebello Islands       & Land Management, Kensington, W.A.]         Montebello Islands       & Land Management, Kensington, W.A.         (2004) Your guide to Montebello/Barrow Islands marine conservation Reserves, northwest Western Australia / Kevin Bancroft [et al.] Reprinted from: Australian Coral Reef Societ 33rd Annual Conference, Fremantle, Western Australia, 9-11th October, 2007 p. 17 Conference Organising Committee, Perth
(2000) Survey of the marine fauna of the Montebello Islands, Western Australia and Christmas Island, Indian         Montebello Islands       Ocean / edited by P.F. Berry and F.E. Wells x, 127 p. : maps Western Australian Museum, Perth         (2000) The terrestrial vertebrate fauna of the Montebello Islands, Western Australia / Andrew A. Burbidge [e         Montebello Islands       In: CALMScience Vol. 3 (2000) p. 95-107 : 1 map         (2001) Gamma radiation levels at the Montebello Islands, June 2001 / by Radiation Health Section [23] leaves         Montebello Islands       col. ill., maps Health Dept., Perth         (2002) Turning the tide : the eradication of invasive species : proceedings of the International Conference on         Erradication of Island Invasives / edited by C.R. Veitch and M.N. Clout viii, 414 p. : maps IUCN, Gland, Switzerl         (2004) Indicative management plan for the proposed Montebello/Barrow Islands marine conservation reserves         Department of Conservation and Land Management, [Kensington, W.A.]         (2004) Your guide to Montebello/Barrow Islands marine conservation reserves 1 pamphlet Dept. of Conservation         Montebello Islands       & Land Management, [Kensington, W.A.]         (2007) A regionally significant reef complex within the Montebello and Barrow Islands Marine Conservation         Reserves, northwest Western Australia / Kevin Bancroft [et al.] Reprinted from: Australian Coral Reef Societ         83rd Annual Conference, Fremantle, Western Australia, 9-11th October, 2007 p. 17 Conference Organising
Montebello Islands         Ocean / edited by P.F. Berry and F.E. Wells x, 127 p. : maps Western Australian Museum, Perth (2000) The terrestrial vertebrate fauna of the Montebello Islands, Western Australia / Andrew A. Burbidge [et In: CALMScience Vol. 3 (2000) p. 95-107 : 1 map (2001) Gamma radiation levels at the Montebello Islands, June 2001 / by Radiation Health Section [23] leaves col. ill., maps Health Dept., Perth           Montebello Islands         (2002) Turning the tide : the eradication of invasive species : proceedings of the International Conference on Eradication of Island Invasives / edited by C.R. Veitch and M.N. Clout viii, 414 p. : maps IUCN, Gland, Switzerl (2004) Indicative management plan for the proposed Montebello/Barrow Islands marine conservation reserves Department of Conservation and Land Management, Marine Parks & Reserves Authority viii, 101 p. : maps (sc col.) Dept. of Conservation & Land Management, [Kensington, W.A.]           Montebello Islands         (2004) Your guide to Montebello/Barrow Islands marine conservation & Land Management, Kensington, W.A.]           Montebello Islands         (2004) Your guide to Montebello/Barrow Islands marine conservation & Land Management, Kensington, W.A.]           (2004) Your guide to Montebello/Barrow Islands marine conservation & Land Management, Kensington, W.A.           (2007) A regionally significant reef complex within the Montebello and Barrow Islands Marine Conservation Reserves, northwest Western Australia / Kevin Bancroft [et al.] Reprinted from: Australian Coral Reef Societ 83rd Annual Conference, Fremantle, Western Australia, 9-11th October, 2007 p. 17 Conference Organising Committee, Perth
(2000) The terrestrial vertebrate fauna of the Montebello Islands, Western Australia / Andrew A. Burbidge [e         Montebello Islands       In: CALMScience Vol. 3 (2000) p. 95-107 : 1 map         (2001) Gamma radiation levels at the Montebello Islands, June 2001 / by Radiation Health Section [23] leaves         Montebello Islands       (2002) Turning the tide : the eradication of invasive species : proceedings of the International Conference on         Montebello Islands       (2002) Turning the tide : the eradication of invasive species : proceedings of the International Conference on         Montebello Islands       Eradication of Island Invasives / edited by C.R. Veitch and M.N. Clout viii, 414 p. : maps IUCN, Gland, Switzerl         (2004) Indicative management plan for the proposed Montebello/Barrow Islands marine conservation reserves       Department of Conservation and Land Management, Marine Parks & Reserves Authority viii, 101 p. : maps (sc         Montebello Islands       (2004) Your guide to Montebello/Barrow Islands marine conservation reserves 1         Montebello Islands       (2007) A regionally significant reef complex within the Montebello and Barrow Islands Marine Conservation Reserves, northwest Western Australia / Kevin Bancroft [et al.] Reprinted from: Australian Coral Reef Societ 83rd Annual Conference, Fremantle, Western Australia, 9-11th October, 2007 p. 17 Conference Organising Committee, Perth
Montebello Islands       In: CALMScience Vol. 3 (2000) p. 95-107 : 1 map         Montebello Islands       (2001) Gamma radiation levels at the Montebello Islands, June 2001 / by Radiation Health Section [23] leaves col. ill., maps Health Dept., Perth         Montebello Islands       (2002) Turning the tide : the eradication of invasive species : proceedings of the International Conference on Eradication of Island Invasives / edited by C.R. Veitch and M.N. Clout viii, 414 p. : maps IUCN, Gland, Switzerl         Montebello Islands       Eradication of Island Invasives / edited by C.R. Veitch and M.N. Clout viii, 414 p. : maps IUCN, Gland, Switzerl         Montebello Islands       Eradication of Island Invasives / edited by C.R. Veitch and M.N. Clout viii, 414 p. : maps IUCN, Gland, Switzerl         Montebello Islands       Eradication of Island Invasives / edited by C.R. Veitch and M.N. Clout viii, 414 p. : maps IUCN, Gland, Switzerl         Montebello Islands       Col.) Indicative management plan for the proposed Montebello/Barrow Islands marine conservation reserves         Montebello Islands       col.) Dept. of Conservation and Land Management, [Kensington, W.A.]         Montebello Islands       & Land Management, Kensington, W.A.         (2007) A regionally significant reef complex within the Montebello and Barrow Islands Marine Conservation Reserves, northwest Western Australia / Kevin Bancroft [et al.] Reprinted from: Australian Coral Reef Societ 83rd Annual Conference, Fremantle, Western Australia, 9-11th October, 2007 p. 17 Conference Organising Montebello Islands
Montebello Islands       In: CALMScience Vol. 3 (2000) p. 95-107 : 1 map         Montebello Islands       (2001) Gamma radiation levels at the Montebello Islands, June 2001 / by Radiation Health Section [23] leaves col. ill., maps Health Dept., Perth         Montebello Islands       (2002) Turning the tide : the eradication of invasive species : proceedings of the International Conference on Eradication of Island Invasives / edited by C.R. Veitch and M.N. Clout viii, 414 p. : maps IUCN, Gland, Switzerl (2004) Indicative management plan for the proposed Montebello/Barrow Islands marine conservation reserves Department of Conservation and Land Management, Marine Parks & Reserves Authority viii, 101 p. : maps (sc col.) Dept. of Conservation & Land Management, [Kensington, W.A.]         Montebello Islands       (2007) A regionally significant reef complex within the Montebello and Barrow Islands Marine Conservation Reserves, northwest Western Australia / Kevin Bancroft [et al.] Reprinted from: Australian Coral Reef Societ 83rd Annual Conference, Fremantle, Western Australia, 9-11th October, 2007 p. 17 Conference Organising Committee, Perth
(2001) Gamma radiation levels at the Montebello Islands, June 2001 / by Radiation Health Section [23] leaves         Montebello Islands       col. ill., maps Health Dept., Perth         (2002) Turning the tide : the eradication of invasive species : proceedings of the International Conference on Eradication of Island Invasives / edited by C.R. Veitch and M.N. Clout viii, 414 p. : maps IUCN, Gland, Switzerl         (2004) Indicative management plan for the proposed Montebello/Barrow Islands marine conservation reserves         Department of Conservation and Land Management, Marine Parks & Reserves Authority viii, 101 p. : maps (sc col.) Dept. of Conservation & Land Management, [Kensington, W.A.]         (2004) Your guide to Montebello/Barrow Islands marine conservation reserves 1 pamphlet Dept. of Conservation & Land Management, [Kensington, W.A.]         (2007) A regionally significant reef complex within the Montebello and Barrow Islands Marine Conservation Reserves, northwest Western Australia / Kevin Bancroft [et al.] Reprinted from: Australian Coral Reef Societ 83rd Annual Conference, Fremantle, Western Australia, 9-11th October, 2007 p. 17 Conference Organising Committee, Perth
Montebello Islands         col. ill., maps Health Dept., Perth           (2002) Turning the tide : the eradication of invasive species : proceedings of the International Conference on Eradication of Island Invasives / edited by C.R. Veitch and M.N. Clout viii, 414 p. : maps IUCN, Gland, Switzerl (2004) Indicative management plan for the proposed Montebello/Barrow Islands marine conservation reserves Department of Conservation and Land Management, Marine Parks & Reserves Authority viii, 101 p. : maps (sc col.) Dept. of Conservation & Land Management, [Kensington, W.A.] (2004) Your guide to Montebello/Barrow Islands marine conservation reserves 1 pamphlet Dept. of Conservation Montebello Islands           Montebello Islands         & Land Management, Kensington, W.A.           (2007) A regionally significant reef complex within the Montebello and Barrow Islands Marine Conservation Reserves, northwest Western Australia / Kevin Bancroft [et al.] Reprinted from: Australian Coral Reef Societ 83rd Annual Conference, Fremantle, Western Australia, 9-11th October, 2007 p. 17 Conference Organising Committee, Perth
Montebello Islands       (2002) Turning the tide : the eradication of invasive species : proceedings of the International Conference on Eradication of Island Invasives / edited by C.R. Veitch and M.N. Clout viii, 414 p. : maps IUCN, Gland, Switzerl (2004) Indicative management plan for the proposed Montebello/Barrow Islands marine conservation reserves Department of Conservation and Land Management, Marine Parks & Reserves Authority viii, 101 p. : maps (sc col.) Dept. of Conservation & Land Management, [Kensington, W.A.]         Montebello Islands       (2004) Your guide to Montebello/Barrow Islands marine conservation reserves 1 (2004) Your guide to Montebello/Barrow Islands marine conservation reserves 1 (2004) Your guide to Montebello/Barrow Islands marine conservation reserves 1 pamphlet Dept. of Conservation & Land Management, [Kensington, W.A.]         Montebello Islands       (2004) Your guide to Montebello/Barrow Islands marine conservation reserves 1 pamphlet Dept. of Conservation & Land Management, [Kensington, W.A.]         Montebello Islands       (2007) A regionally significant reef complex within the Montebello and Barrow Islands Marine Conservation Reserves, northwest Western Australia / Kevin Bancroft [et al.] Reprinted from: Australian Coral Reef Societ 83rd Annual Conference, Fremantle, Western Australia, 9-11th October, 2007 p. 17 Conference Organising Committee, Perth
Montebello Islands         Eradication of Island Invasives / edited by C.R. Veitch and M.N. Clout viii, 414 p. : maps IUCN, Gland, Switzerl (2004) Indicative management plan for the proposed Montebello/Barrow Islands marine conservation reserves Department of Conservation and Land Management, Marine Parks & Reserves Authority viii, 101 p. : maps (sc col.) Dept. of Conservation & Land Management, [Kensington, W.A.]           Montebello Islands         (2004) Your guide to Montebello/Barrow Islands marine conservation reserves 1 pamphlet Dept. of Conservation & Land Management, Kensington, W.A.]           Montebello Islands         & Land Management, Kensington, W.A.           (2007) A regionally significant reef complex within the Montebello and Barrow Islands Marine Conservation Reserves, northwest Western Australia / Kevin Bancroft [et al.] Reprinted from: Australian Coral Reef Societ 83rd Annual Conference, Fremantle, Western Australia, 9-11th October, 2007 p. 17 Conference Organising Committee, Perth
Montebello Islands         Eradication of Island Invasives / edited by C.R. Veitch and M.N. Clout viii, 414 p. : maps IUCN, Gland, Switzerl (2004) Indicative management plan for the proposed Montebello/Barrow Islands marine conservation reserves Department of Conservation and Land Management, Marine Parks & Reserves Authority viii, 101 p. : maps (sc col.) Dept. of Conservation & Land Management, [Kensington, W.A.]           Montebello Islands         (2004) Your guide to Montebello/Barrow Islands marine conservation reserves 1 pamphlet Dept. of Conservation & Land Management, Kensington, W.A.]           Montebello Islands         & Land Management, Kensington, W.A.           (2007) A regionally significant reef complex within the Montebello and Barrow Islands Marine Conservation Reserves, northwest Western Australia / Kevin Bancroft [et al.] Reprinted from: Australian Coral Reef Societ 83rd Annual Conference, Fremantle, Western Australia, 9-11th October, 2007 p. 17 Conference Organising Committee, Perth
(2004) Indicative management plan for the proposed Montebello/Barrow Islands marine conservation reserves         Department of Conservation and Land Management, Marine Parks & Reserves Authority viii, 101 p. : maps (sc         Montebello Islands       col.) Dept. of Conservation & Land Management, [Kensington, W.A.]         (2004) Your guide to Montebello/Barrow Islands marine conservation reserves 1 pamphlet Dept. of Conservation         Montebello Islands       & Land Management, Kensington, W.A.]         (2004) Your guide to Montebello/Barrow Islands marine conservation reserves 1 pamphlet Dept. of Conservation         & Land Management, Kensington, W.A.         (2007) A regionally significant reef complex within the Montebello and Barrow Islands Marine Conservation         Reserves, northwest Western Australia / Kevin Bancroft [et al.] Reprinted from: Australian Coral Reef Societ         83rd Annual Conference, Fremantle, Western Australia, 9-11th October, 2007 p. 17 Conference Organising         Montebello Islands       Committee, Perth
Montebello Islands         Department of Conservation and Land Management, Marine Parks & Reserves Authority viii, 101 p. : maps (sc col.) Dept. of Conservation & Land Management, [Kensington, W.A.]           (2004) Your guide to Montebello/Barrow Islands marine conservation reserves 1 pamphlet Dept. of Conservation & Land Management, Kensington, W.A.           Montebello Islands         & Land Management, Kensington, W.A.           (2007) A regionally significant reef complex within the Montebello and Barrow Islands Marine Conservation Reserves, northwest Western Australia / Kevin Bancroft [et al.] Reprinted from: Australian Coral Reef Societ 83rd Annual Conference, Fremantle, Western Australia, 9-11th October, 2007 p. 17 Conference Organising Committee, Perth
Montebello Islands         col.) Dept. of Conservation & Land Management, [Kensington, W.A.]           (2004) Your guide to Montebello/Barrow Islands marine conservation reserves 1 pamphlet Dept. of Conservation           Montebello Islands         & Land Management, Kensington, W.A.           (2007) A regionally significant reef complex within the Montebello and Barrow Islands Marine Conservation           Reserves, northwest Western Australia / Kevin Bancroft [et al.] Reprinted from: Australian Coral Reef Societ           83rd Annual Conference, Fremantle, Western Australia, 9-11th October, 2007 p. 17 Conference Organising           Montebello Islands         Committee, Perth
(2004)         Your guide to Montebello/Barrow Islands marine conservation reserves 1 pamphlet Dept. of Conservation           Montebello Islands         & Land Management, Kensington, W.A.           (2007)         A regionally significant reef complex within the Montebello and Barrow Islands Marine Conservation           Reserves, northwest Western Australia / Kevin Bancroft [et al.] Reprinted from: Australian Coral Reef Societ           83rd Annual Conference, Fremantle, Western Australia, 9-11th October, 2007 p. 17 Conference Organising           Montebello Islands         Committee, Perth
(2004)         Your guide to Montebello/Barrow Islands marine conservation reserves 1 pamphlet Dept. of Conservation           Montebello Islands         & Land Management, Kensington, W.A.           (2007)         A regionally significant reef complex within the Montebello and Barrow Islands Marine Conservation           Reserves, northwest Western Australia / Kevin Bancroft [et al.] Reprinted from: Australian Coral Reef Societ           83rd Annual Conference, Fremantle, Western Australia, 9-11th October, 2007 p. 17 Conference Organising           Montebello Islands         Committee, Perth
Montebello Islands         & Land Management, Kensington, W.A.           (2007) A regionally significant reef complex within the Montebello and Barrow Islands Marine Conservation Reserves, northwest Western Australia / Kevin Bancroft [et al.] Reprinted from: Australian Coral Reef Societ 83rd Annual Conference, Fremantle, Western Australia, 9-11th October, 2007 p. 17 Conference Organising Committee, Perth
(2007) A regionally significant reef complex within the Montebello and Barrow Islands Marine Conservation Reserves, northwest Western Australia / Kevin Bancroft [et al.] Reprinted from: Australian Coral Reef Societ 83rd Annual Conference, Fremantle, Western Australia, 9-11th October, 2007 p. 17 Conference Organising Montebello Islands Committee, Perth
Reserves, northwest Western Australia / Kevin Bancroft [et al.] Reprinted from: Australian Coral Reef Societ           83rd Annual Conference, Fremantle, Western Australia, 9-11th October, 2007 p. 17 Conference Organising           Montebello Islands         Committee, Perth
83rd Annual Conference, Fremantle, Western Australia, 9-11th October, 2007 p. 17 Conference Organising           Montebello Islands         Committee, Perth
Montebello Islands Committee, Perth
,
(2007) Management plan for the Montehello/Rarrow Islands marine conservation reserves 2007, 2017 includi
the Montebello Islands Marine Park, Barrow Island Marine Park and Barrow Island Marine Management Area /
prepared by the Department of Environment and Conservation vi, 125 p. : maps (some col.) Dept. of Environm
Montebello Islands & Conservation, [Kensington, W.A.]
······································
Montebello Islands Acaster, Ray. (1995). British nuclear testing at the Monte Bello Islands. Early Days Vol. 11, no. 1 (1995) p. 66-
ALGAR, D. (1998) Cat control for Montebello Renewal / D. Algar Dept. of Conservation & Land Management,
Montebello Islands Como, W.A.
ALGAR, D. (2001) Cat eradication on the Montebello Islands / D. Algar, A.A. Burbidge and G.J. Angus In:
Eradication of Island Invasives: Practical Actions and Results Achieved at the University of Auckland, 19-23
Eradication of Island Invasives: Practical Actions and Results Achieved at the University of Auckland, 19-23Montebello IslandsFebruary 2001 p. 11 IUCN Species Survival Commission, Invasive Species Specialist Group, Auckland, N.Z.
Montebello Islands         Eradication of Island Invasives: Practical Actions and Results Achieved at the University of Auckland, 19-23           Montebello Islands         February 2001 p. 11 IUCN Species Survival Commission, Invasive Species Specialist Group, Auckland, N.Z.           ALGAR, D. A. (2002) Cat eradication on Hermite Island, Montebello Islands, Western Australia / D.A. Algar
Montebello Islands         Eradication of Island Invasives: Practical Actions and Results Achieved at the University of Auckland, 19-23           Montebello Islands         February 2001 p. 11 IUCN Species Survival Commission, Invasive Species Specialist Group, Auckland, N.Z.           ALGAR, D. A. (2002) Cat eradication on Hermite Island, Montebello Islands, Western Australia / D.A. Algar           Reprinted from: Turning the tide : the eradication of invasive species : proceedings of the International Conference
Montebello Islands         Eradication of Island Invasives: Practical Actions and Results Achieved at the University of Auckland, 19-23           Montebello Islands         February 2001 p. 11 IUCN Species Survival Commission, Invasive Species Specialist Group, Auckland, N.Z.           ALGAR, D. A. (2002) Cat eradication on Hermite Island, Montebello Islands, Western Australia / D.A. Algar           Reprinted from: Turning the tide : the eradication of invasive species : proceedings of the International Confere           Montebello Islands         on Eradication of Island Invasives (2002) p. 14-18
Montebello Islands         Eradication of Island Invasives: Practical Actions and Results Achieved at the University of Auckland, 19-23           Montebello Islands         February 2001 p. 11 IUCN Species Survival Commission, Invasive Species Specialist Group, Auckland, N.Z.           ALGAR, D. A. (2002) Cat eradication on Hermite Island, Montebello Islands, Western Australia / D.A. Algar           Reprinted from: Turning the tide : the eradication of invasive species : proceedings of the International Conference

Island, group	Reference
	Algar, D., Burbidge, A.A. and Angus, G.J. (2002). Cat Eradication on Hermite Island, Montebello Islands, Western Australia. In: Veitch, C. R.; Clout, M. N. (eds) Turning the tide: the eradication of invasive species. Auckland, IUCN
Montebello Islands	SSC Invasive Species Specialist Group, pp. 14-18.
	ALGAR, DAVID (1995) Cat control for Project Montebello Renewal / by David Algar 5 leaves : 1 map Dept. of
Montebello Islands	Conservation & Land Management, [Woodvale, W.A.]
	ALGAR, DAVID (2000) Isle of cats : the scourging of Hermite Island / by David Algar and Andrew Burbidge In:
Montebello Islands	Landscope Vol. 15, no. 3 (2000) p. 18-22 : col. ill.
	Algar, David and Burbidge, Andrew (2000). Isle of cats : The scourging of Hermite Island. Landscope, Autumn
Montebello Islands	2000, p. 18-22 BANCROFT, K. P. (1999) Planning and pre-declaration processes for a marine protected area in Dampier
	Archipelago region : Marine Reserve Implementation, Pilbara : a collaborative project between CALM Marine
	Conservation Branch and the Pilbara Regional Office : Marine Reserve Implementation, Pilbara / prepared by K.P.
	Bancroft ii, 8, 73 p. : col. maps Dept. of Conservation & Land Management, Marine Conservation Branch,
Montebello Islands	Fremantle, W.A.
	BANCROFT, K. P. (1999) Planning and pre-declaration processes for a marine protected area in the
	Montebello/Barrow islands region : Marine Reserve Implementation, Pilbara : a collaborative project between
Montebello Islands	CALM Marine Conservation Branch and the Pilbara Regional Office / prepared by K.P. Bancroft ii, 8, 73 p. : col.
	maps Dept. of Conservation & Land Management, Marine Conservation Branch, Fremantle, W.A.
	BANCROFT, K. P. (1999) Resource assessment field survey of the Montebello/Barrow Islands and the Dampier
	Archipelago/Cape Preston regions, 14-25 June 1999 : Marine Reserve Implementation, Pilbara : a collaborative
	project between CALM Marine Conservation Branch and the Pilbara Regional Office / prepared by K.P. Bancroft v
Montebello Islands	24 leaves : col. maps Dept. of Conservation & Land Management, Marine Conservation Branch, Fremantle, W.A.
	BANCROFT, K. P. (2000) Developing a broadscale habitat map for the Montebello/Barrow islands and the
	Dampier Archipelago/Cape Preston regions : Marine Reserve Implementation, Pilbara : a collaborative project
	between CALM Marine Conservation Branch and the Pilbara Regional Office / prepared by K.P. Bancroft, M.W.
Mantak alla Jalan da	Sheridan and J.A. Davidson iv, 59 p. : col. maps Dept. of Conservation & Land Management, Marine Conservation
Montebello Islands	Branch, Fremantle, W.A. BANCROFT, K. P. (2000) Marine wildlife distribution in the proposed Montebello/Barrow Islands and Dampier
	Archipelago/Cape Preston marine conservation reserves : Marine Reserve Implementation, Pilbara / prepared by
	K.P. Bancroft, J.A. Davidson and O. Looker iv, 26 p. : 2 col. maps + 1 CD-ROM Dept. of Conservation & Land
Montebello Islands	Management, Marine Conservation Branch, Fremantle, W.A.
	BANCROFT, K. P. (2000) The major marine habitats of the proposed Montebello/Barrow Islands Marine
	Conservation Reserve : Marine Reserve Implementation, Pilbara / prepared by K.P. Bancroft and M.W. Sheridan
	iii, 32 p. : 2 col. maps + 1 CD-ROM Dept. of Conservation & Land Management, Marine Conservation Branch,
Montebello Islands	Fremantle, W.A.
	BANCROFT, KEVIN (2006) Establishing baseline benthic community monitoring sites in the Montebello/Barrow
	islands marine protected areas, 7-22 December 2006 : a collaborative project between the Department of
	Environment and Conservation and the Department of Fisheries / prepared by Kevin Bancroft & Shannon Armstrong iv, 36 p. : col. maps + 1 CD-ROM Dept. of Environment & Conservation, Marine Science Program,
Montebello Islands	Kensington, W.A.
	Notoington, w.r.
	BANCROFT, KEVIN (2006) Long-term monitoring program in the Montebello/Barrow Islands marine protected
	areas: scoping field trip, 8-11 August 2006: a collaborative project between the Department of Environment and
	Conservation and the Department of Fisheries / prepared by Kevin Bancroft, Chris Simpson & Suzanne Long 9 p.
Montebello Islands	Dept. of Environment & Conservation, Marine Science Program, Kensington, W.A.
Montebello Islands	Burbidge, A. (1997). Montebello Renewal. Landscope 12(2): 47-52.
	BURBIDGE, A. (1998) Mala translocation to Trimouille Island, Montebellos / A. Burbidge, D. Langford & P. Fuller
Montebello Islands	In: WATSNU Vol. 5, no. 1 (1998) p. 1-2
Montebello Islands Montebello Islands	BURBIDGE, A. (1999) Montebello renewal update / A. Burbidge In: WATSNU Vol. 6, no. 2 (1999) p. 3 BURBIDGE, A. (2000) Montebello renewal update / A. Burbidge In: WATSNU Vol. 7, no. 2 (2000) p. 5
Montebello Islands	Burbidge, A., Langford, D. and Fuller, P. (1999). Moving mala. Landscope 14(3), 17-21.
	Burbidge, A.A. (1971). The fauna and flora of the Monte Bello Islands. Department of Fisheries and Fauna
Montebello Islands	Western Australia Report No. 7. (Department of Fisheries and Fauna, Perth.)
Montebello Islands	Burbidge, A.A. (1996-7). Montebello renewal. Landscope 12(2) Summer 1996-97 pp 47-52.
	Burbidge, A.A. and Fuller, P.J. (1999). Montebello Islands, Pilbara Region, Western Australia. Seabird Islands No.
Montebello Islands	239. Corella 22(4), 113-115.
	Burbidge, A.A., Blyth, J.D., Fuller, P.J., Kendrick, P.G., Stanley, F.J. and Smith, L.E. (2000). The terrestrial
Montebello Islands	vertebrate fauna of the Montebello Islands, Western Australia. CALMScience 3(2), 95-107.
Mantaha Roberts	BURBIDGE, ANDREW A. (1971) The fauna and flora of the Monte Bello Islands / by A.A. Burbidge 19 p. : maps
Montebello Islands	Dept. of Fisheries & Fauna, Perth
Montebello Islando	BURBIDGE, ANDREW A. (1993-1996) Montebello Islands - rat/cat eradication Various original data Dept. of Conservation & Land Management, Perth
Montebello Islands	Conservation & Land Management, Perth BURBIDGE, ANDREW A. (1996) Montebello renewal / by Andrew Burbidge In: Landscope Vol. 12, no. 2
Montebello Islands	(1996/97) p. 47-52 : col. ill.
	BURBIDGE, ANDREW A. (1998) Montebello Islands, Pilbara Region, Western Australia : seabird islands, no. 241

Island, group	Reference
Montebello Islands	BURBIDGE, ANDREW A. (1999) Moving mala / by Andrew Burbidge, Don Langford and Phil Fuller In: Landscope - Vol. 14, no. 3 (1999) p. 17-21 : col. ill.
Montebello Islands	BURBIDGE, ANDREW A. (2004) Montebello renewal : Western Shield review, February 2003 / Andrew A. Burbidge In: Conservation science Western Australia Vol. 5, no. 2 (2004) p. 194-201
Montebello Islands	BUTLER, W. H. (1970) A formal report on conservation and industry based entirely on Barrow Island Oilfield / by W.H. Butler for West Australian Petroleum Pty Limited [112] leaves W. Butler, [Perth]
Montebello Islands	Calder, John G. (1897). Guano deposits. The West Australian, 19 July 1897, p.6
Montebello Islands	Cathcart, B. (1994). Test of greatness. Britain's struggle for the atom bomb. (John Murray: London.)
	CATHCART, BRIAN (1994) Test of greatness : Britain's struggle for the atom bomb / Brian Cathcart xv, 301 p.,
Montebello Islands	[16] p. of plates : ill. Murray, London Collection of plateographs 1952. The album is qualitable for viewing on request at the Pattyo Library
Montebello Islands	Collection of photographs 1952. The album is available for viewing on request at the Battye Library. COOPER, M. B. (1979) Residual radioactive contamination of the Monte Bello Islands from nuclear weapons tests
Montebello Islands	conducted in 1952 and 1956 / by M.B. Cooper and B.M. Hartley 23, [18] p. : maps Australian Radiation Laboratory Yallambie, Vic.
	COOPER, M. B. (1980) Field and analytical data relating to the 1972 and 1978 surveys of residual contamination
Montebello Islands	of the Monte Bello Islands and Emu atomic weapons test sites / by M.B. Cooper and J.C. Duggleby 5, [50] p. : ill., maps Australian Radiation Laboratory, Yallambie, Vic.
	Cooper, M.B. and Hartley, B.M. (1979). Residual radioactive contamination of the Monte Bello Islands from
Montebello Islands	nuclear weapons tests conducted in 1952 and 1956. ARL/TR010, Australian Radiation Laboratory, Lower Plenty, Victoria.
	DEEGAN, P. M. (1992) Monte Bello and Lowendal Islands : bibliography : report prepared as part a study of the Monte Bello Islands and surrounding waters with funds provided through the Great Barrier Reef Marine Park Authority from the Ocean Rescue 2000 Program / prepared by P.M. Deegan for the Department of Conservation
Montebello Islands	and Land Management 11 leaves Dept. of Conservation & Land Management, [Perth]
	DEECAN D. M. (4002) Mante Dalla and Lawarda Lalanda - summary report of marine resources - report property
	DEEGAN, P. M. (1992) Monte Bello and Lowendal Islands : summary report of marine resources : report prepared
	as part a study of the Monte Bello Islands and surrounding waters with funds provided through the Great Barrier
	Reef Marine Park Authority from the Ocean Rescue 2000 Program / prepared by P.M. Deegan for the Department
Montebello Islands	of Conservation and Land Management 16 leaves Dept. of Conservation & Land Management, [Perth]
Montebello Islands	HARTLEY, BRUCE (1995) The history of atomic testing on the Montebello Islands [videorecording] : implications for management / Bruce Hartley 1 videocassette (60 min.) : sd., col. + 58 slides Flash Frames, [Perth]
Montebello Islands	Haynes, T.H. (1912). Mother-o'pearl shell culture : report to the Montbello Shell
	HILL, A. J. (2000) Planning and pre-declaration processes for a marine protected area in the Montebello/Barrow
	islands region : Marine Reserve Implementation, Pilbara : a collaborative project between CALM Marine
	Conservation Branch and the Pilbara Regional Office / prepared by A.K. Hill & L.J. Jonker vi, 189 p. : col. maps +
	3 pamphlets + 1 CD-ROM Dept. of Conservation & Land Management, Marine Conservation Branch, Fremantle,
Montebello Islands	W.A.
	HILL, A. K. (2001) Community participation in the declaration processes for the proposed Dampier
	Archipelago/Cape Preston and Montebello/Barrow Islands marine protected areas : Marine Reserve
	Implementation, Pilbara region : a collaborative project between Marine Conservation Branch and the Pilbara
	Regional Office of the Department of Conservation and Land Management / prepared by A.K. Hill ii, 7, [18] leaves
Montebello Islands	+ 1 CD-ROM Dept. of Conservation & Land Management, Marine Conservation Branch, Fremantle, W.A.
	HILL, ANDREW (2004) Montebello and Barrow islands marine conservation reserves / by Andrew Hill and Carolyn
Montebello Islands	Thomson-Dans In: Landscope Vol. 19, no. 4 (2004) p. 32-39 : col. ill.
	Hill, F.L. (1955). Notes on the natural history of the Monte Bello Islands. Proceedings of the Linnaean Society of
Montebello Islands	London 165(2), 113-124.
	HILL, FRANK L. (1955) Notes on the natural history of the Monte Bello Islands / by Frank L. Hill. Reprinted from:
Nontebello Islands	Proceedings of the Linnean Society of London Vol. 165 (1955) p. 113-124 : ill.
Mantah alla Jalan da	Langford, D. and Burbidge, A.A. (2001). Translocation of mala from the Tanami Desert, Northern Territory to
Montebello Islands	Trimouille Island, Western Australia. Australian Mammalogy 23, 37-46.
Montebello Islands	LARARD, P. (1984) Monte Bello / P. Larard Reprinted from: Westerly Vol. 29 (1984) p. 25-28
	LEWIS, R. C. (1914) On two new species of tapeworms from the stomach and small intestine of a wallaby,
	Lagorchestes conspicillatus, from Hermite Island, Monte Bello Islands / R.C. Lewis Reprinted from: Proceedings of
Montebello Islands	the Zoological Society of London Vol. 84 (1914) p. 419-433
	MONTAGUE, P. D. (1913) The Montebello Islands / P.D. Montague Reprinted from: Geographical journal Vol.
Montebello Islands	42 (1913) p. 34-44
Mantahalla Jalanda	MONTAGUE, P. D. (1914) A report on the fauna of the Monte Bello Islands / P.D. Montague Reprinted from:
Nontebello Islands	Proceedings of the Zoological Society of London Vol. 84 (1914) p. 625-652 Montague, P.D. (1914). A report on the fauna of the Monte Bello Islands. Proceedings of the Zoological Society of
Montebello Islands	London 1914, 625-652.
Nontebello Islands	Moro, D. and Stanley, F. (2001). Pearls of the Pilbara. Landscope, Winter 2001, p. 34-45
	MORO, DORIAN (2001) Pearls of the Pilbara / by Dorian Moro and Fran Stanley In: Landscope Vol. 16, no. 4
Montebello Islands	(2001) p. 34-40 : col. ill.
	MORONEY, JOHN R. (1982) Environmental radiation at the Monte Bello Islands from nuclear weapons tests
	conducted in 1952 and 1956 / by John R. Moroney and Malcolm B. Cooper [87] p. : maps Australian Radiation
Montebello Islands	Laboratory, Yallambie, Vic.

	Defension
Island, group	Reference MORRIS, K. D. (1991) Management proposals for the Montebello Islands and surrounding waters / K.D. Morris v,
Montebello Islands	10 p. : 2 maps Dept. of Conservation & Land Management, Como, W.A. Morris, K.D. (1991). Management proposals for the Montebello Islands and surrounding waters. CALM Occasional
Montebello Islands	Paper 3/91. Department of Conservation and Land Management, Como.
Montebello Islands	MORRIS, KEITH (1988) Beyond the bomb : Montebellos in 1988 / [Keith Morris, Liana Christensen, Tony Start] In: Landscope Vol. 3, no. 4 (1988) p. 3-7 : col. ill., 1 map
Montebello Islands	Morris, Keith D. (1991). Management proposals for the Montebello Islands and surrounding waters. Como, W.A : Dept. of Conservation and Land Management, 1991. CALM occasional paper 3/91.
	MORTON, S. R. (1995) Refugia for biological diversity in arid and semi-arid Australia : a report to the Biodiversity Unit of the Department of Environment, Sport and Territories / S.R. Morton, J. Short and R.D. Barker ; with an appendix by G.A. Griffin and G. Pearce 171 p. : col. ill., maps Dept. of the Environment, Sport & Territories.
Montebello Islands	Biodiversity Unit, Canberra
	OSBORNE, SUE (2000) An analysis of issues relating to the proposed Montebello/Barrow Islands Marine Conservation Reserve : Marine Reserve Implementation, Pilbara : a collaborative project between CALM Marine Conservation Branch and CALM Karratha Regional Office / Sue Osborne and Lauren Monks iii, 27 leaves : 1 map
Montebello Islands	+ 1 CD-ROM Dept. of Conservation & Land Management, Marine Conservation Branch, Fremantle, W.A.
Montebello Islands	PRINCE, JANE (1999) The effects of farming of the pearl oyster, Pinctada maxima, on the benthic infauna in sediments at the Montebellos Islands, Western Australia : a report for Bowman Bishaw and Gorham / prepared by Jane Prince 7, [19] leaves Ecological Analysis, [Perth?]
Montebello Islands	Radiation Health Section, Department of Health (2001). Radiation Management Plan, Montebello Islands Conservation Park. (CALM, Kensington.)
Montebello Islands	RICHARDSON, J. (2006) The distribution of terrestrial vertebrate fauna in the Montebello Islands / J. Richardson, G. Watson and G. Kregor In: Conservation science Western Australia Vol. 5, no. 3 (2006) p. 11-13 SERVENTY, D. L. (1964) A natural history reconnaissance of Barrow and Montebello islands, 1958 / by D.L.
Montebello Islands	Serventy and A.J. Marshall 23 p. CSIRO, Melbourne Serventy, D.L. and Marshall, A.J. (1964). A natural history reconnaissance of Barrow Island and Monte Bello
Mantahalla lalanda	Islands, 1958. CSIRO Division of Wildlife Research Technical Paper No. 6. (CSIRO Division of Wildlife Research,
Montebello Islands	Canberra.) SHEARD, K. (1950) A visit to the Monte Bello Islands / K. Sheard In: Western Australian naturalist Vol. 2 (1950)
Montebello Islands	p. 150-151
Montebello Islands	Sheard, K. (1950). A visit to the Monte Bello Islands. Western Australian Naturalist 2, 150-151. Stanbury, Myra. (1994). Mother of pearl cultivation : an early 20th century experiment in the Montebello Islands.
Montebello Islands Montebello Islands	The Great circle, Vol.16, no.2 (1994), p.90-120 Tuckfield, Trevor. (1951). The Monte Bello Islands. Walkabout, Vol. 17, No. 8, (1 Aug. 1951), p. 33, 34.
Montebello Islands	VEITCH, DICK (1993) Eradication of rats and cats from the Monte Bello Islands / Dick Veitch 10 p. : 1 map Dept. of Conservation, Auckland, N.Z.
	Western Radiation Services (1993). Radiation hazard assessment and monitoring programme for the Monte Bello Islands. Prepared by Western Radiation Services for the Western Australian Department of Conservation and
Montebello Islands	Land Management.
Muiron Islands	(1996) Marine biological survey of the Muiron Islands and the eastern shore of Exmouth Gulf, Western Australia : prepared for the Ocean Rescue 2000 Program / J.B. Hutchins [et al.] 135 p. : ill. Western Australian Museum, Perth
Muiron Islands	(1997) [Visit to Muiron Island] [videorecording] 1 videocassette (9 min.) : sd., col. Japan Wildlife Centre, [Tokyo?]
Muiron Islands	(1998) Jurabi and Bundegi coastal parks and Muiron Islands : draft management plan / Department of Conservation and Land Management v, 26 p. : ill. Dept. of Conservation & Land Management, Como, W.A.
Muiron Islands	(1999) Analysis of public submissions to the draft management plan for Jurabi and Bundegi coastal parks and Muiron Islands / Shire of Exmouth and the Department of Conservation and Land Management for the National Parks and Nature Conservation Authority vi, 9 p. Dept. of Conservation & Land Management, Como, W.A.
	(1999) Jurabi and Bundegi coastal parks and Muiron Islands : management plan, 1999-2009 / Shire of Exmouth
Muiron Islands	and the Department of Conservation and Land Management v, 24 p. : maps Dept. of Conservation & Land Management, Como, W.A.
	(2004) Ningaloo Marine Park : draft management plan and indicative management plans for the extension to the existing park and the proposed Muiron Islands Marine Management Area / [Department of Conservation and Land Management, Marine Parks and Reserves Authority] x, 110 p. : col. maps Dept. of Conservation & Land
Muiron Islands	Management, Perth (2005) Management plan for the Ningaloo Marine Park and Muiron Islands Marine Management Area : 2005-2015 / [Department of Conservation and Land Management, Marine Parks and Reserves Authority] viii, 112 p. : col.
Muiron Islands	maps Dept. of Conservation & Land Management, Perth
	ARMSTRONG, SHANNON (2006) Establishment of additional long-term monitoring sites for Drupella cornus populations in the southern section of the Ningaloo Marine Park and the Muiron and Sunday Islands marine
Muiron Islands	management areas, 18 August-2 September 2006 / prepared by Shannon Armstrong iii, 32 p. : col. maps + 1 CD- ROM Dept. of Environment & Conservation, Marine Science Program, Kensington, W.A.
	LONG, P. J. (1989) Environmental impact study of a proposed seismic survey of the Muiron Islands, Western Australia : report / prepared by P.J. and V.L. Long 50, [14] p., 7 leaves : col. ill., plans Lasmo Oil (Australia),
Muiron Islands	[Perth?]

Appendix 5 is a limite	su wa island bibliography
Island, group	Reference
	LONG, P. J. (1990) Chelonia seismic survey : Muiron Islands post-survey environmental report / report prepared
Muiron Islands	by P.J. and V.L. Long 1 v. (various pagings) : col. ill., maps Lasmo Oil (Australia), [Perth]
Muiron Islands	Moro, D. and Stanley, F. (2001). Pearls of the Pilbara. Landscope, Winter 2001, p. 34-44
	MORO, DORIAN (2001) Pearls of the Pilbara / by Dorian Moro and Fran Stanley In: Landscope Vol. 16, no. 4
Muiron Islands	(2001) p. 34-40 : col. ill.
	PRINCE, R. I. T. (1998) North west cape and Muiron islands marine turtle nesting population study : report on the
Muiron Islands	1997/98 seasonal work program 5 p.
	1997/90 Seasonal work program 5 p.
	PRINCE, R. I. T. (1999) North West Cape and Muiron Islands marine turtle nesting population study : report on the
Muiron Islands	1998/99 seasonal work program / R.I.T. Prince 6 p. Dept. of Conservation & Land Management, Como, W.A.
Viulion Islands	PRINCE, R. I. T. (2000) North West Cape and Muiron Islands marine turtle nesting population study : report on the
	1999/2000 seasonal work program / R.I.T. Prince 11 p. Dept. of Conservation & Land Management, Kensington,
Muiron Islands	W.A. R.I.T. PRINCE (1999) Northwest cape and Muiron islands marine turtle nesting population study A focal marine
	wildlife management program segment being part of the Western Australian marine turtle project Report on the
Muiron Islands	1998/99 seasonal work program 6 p.
	R.I.T. PRINCE (2000) Draft Northwest cape and muiron islands marine turtle nesting population study A focal
	marine wildlife management program segment being part of the Western Australian marine turtle project Report
Muiron Islands	on the 1999/2000 seasonal work program 11 p.
	Fuller, P.J. and Burbidge, A.A. (1999). North Turtle Island, Pilbara Region, Western Australia. Seabird Islands No.
North Turtle Island	240. Corella 22(4), 116-117.
	FULLER, PHILLIP J. (1998) North Turtle Island, Pilbara Region, Western Australia : seabird islands, no. 240 /
North Turtle Island	Phillip J. Fuller and Andrew A. Burbidge Reprinted from: Corella Vol. 22 (1998) p. 116-117 : 1 map
	Abbott, I. (1980). The floras of 37 south-western Australian islands. WA Herbarium Reseaerch Notes No. 3, Feb
Osprey Island	1980, pp 19-39
	BURBIDGE, ANDREW A. (1991) Nature conservation reserves in the Kimberley, Western Australia / by Andrew
	A. Burbidge, N.L. McKenzie and Kevin F. Kenneally xiii, 117 p. : ill., maps Dept. of Conservation & Land
Pelican Island (Kimberley)	Management, Como, W.A.
	(1991) Surface nesting by little penguins on Penguin Island, Western Australia / N.I. Klomp [et al.] In: Emu
Penguin Island	Vol. 91 (1991) p. 190-193
Penguin Island	(1993) Shoalwater shine-up In: Landscope Vol. 8, no. 4 (1993) p. 8 : col. ill.
	(1995) Dive & snorkel sites in Western Australia 168 p. : ill. (some col.), maps Dept. of Conservation & Land
Penguin Island	Management, Como, W.A.
Penguin Island	(1995) Protecting penguins In: Landscope Vol. 10, no. 3 (1995) p. 7 : col. ill.
· · · · · · · · · · · · · · · · · · ·	
	(1998) Mining and the community : a growing relationship : examples of the minerals industry working with
Penguin Island	communities on environmental projects. Volume 3 27 p. : col. ill. Chamber of Mines & Energy of W.A., Perth
	(1999) Wild places, quiet places / Department of Conservation and Land Management 148 p. : col. ill., col. maps
Penguin Island	Dept. of Conservation & Land Management, Como, W.A.
	(2000) Access audits of recreation sites in Swan Region / [Brian J. Kidd Pty Ltd] [for] Department of Conservation
Penguin Island	and Land Management 35 leaves : ill. Brian J. Kidd, [Perth?]
	(2001) CALM tourism industry exchange : Burswood Convention Centre, 15th May 2001 70 pamphlets Dept. of
Ponguin Island	
Penguin Island	Conservation & Land Management, Kensington, W.A. (2005) More family walks in Perth outdoors / [editor and compiler, Rhianna Mooney] Updated & rev. 168 p. : ill.
Ponguin Island	
Penguin Island	Dept. of Conservation & Land Management, Kensington, W.A. Anon. (1988?) The Tombolo area of Penguin Island : a wildlife management plan. Como, W.A. : Dept. of
Donguin Joland	
Penguin Island	Conservation and Land Management. 3rd FI, Battye Shelves Q 333.784 TOM
	ADENIA D. C. (2002) The reproduction and dist of Ecomic kinetii (Dentilies Osiasidas) an Denswin labor (1944)
Den evia Jalan d	ARENA, P. C. (2003) The reproduction and diet of Egernia kingii (Reptilia: Scincidae) on Penguin Island, Western
Penguin Island	Australia / P.C. Arena & R.D. Wooller In: Australian journal of zoology Vol. 51 (2003) p. 495-504
	BYFIELD, KYLIE (1989) Island interludes / Kylie Byfield In: Landscope Vol. 5, no. 1 (1989) p. 10-16 : col. ill., 1
Penguin Island	
	CHAMBERS, MARTIN (2005) Island life : the book of Penguin Island / Martin Chambers iv, 124 p. : col. ill, maps
Penguin Island	M. Chambers, City Beach, W.A.
Penguin Island	Chambers, Martin. (2005). Island life : the book of Penguin Island.
	CHAPE, STUART (1983) Penguin Island : draft management plan / Stuart Chape 72 p. : col. ill., col. maps
Penguin Island	National Parks Authority, Perth
Penguin Island	
0	National Parks Authority, Perth
0	National Parks Authority, Perth CHAPE, STUART (1984) Penguin Island : draft management plan / Stuart Chape 75 p. : ill., maps National Parks Authority, [Perth]
Penguin Island	National Parks Authority, Perth CHAPE, STUART (1984) Penguin Island : draft management plan / Stuart Chape 75 p. : ill., maps National Parks Authority, [Perth]
Penguin Island	National Parks Authority, Perth         CHAPE, STUART (1984) Penguin Island : draft management plan / Stuart Chape 75 p. : ill., maps National Parks Authority, [Perth]         Chape, Stuart. (1984). Penguin Island draft management plan. Perth, W.A : National Parks Authority and Dept. of
Penguin Island	National Parks Authority, Perth         CHAPE, STUART (1984) Penguin Island : draft management plan / Stuart Chape 75 p. : ill., maps National Parks Authority, [Perth]         Chape, Stuart. (1984). Penguin Island draft management plan. Perth, W.A : National Parks Authority and Dept. of Conservation & Environment.
Penguin Island Penguin Island	National Parks Authority, Perth         CHAPE, STUART (1984) Penguin Island : draft management plan / Stuart Chape 75 p. : ill., maps National Parks Authority, [Perth]         Chape, Stuart. (1984). Penguin Island draft management plan. Perth, W.A : National Parks Authority and Dept. of Conservation & Environment.         CRANE, KEVIN ([1995]) Discovering Penguin Island and the Shoalwater Islands Marine Park / Kevin Crane,
Penguin Island Penguin Island	National Parks Authority, Perth         CHAPE, STUART (1984) Penguin Island : draft management plan / Stuart Chape 75 p. : ill., maps National Parks Authority, [Perth]         Chape, Stuart. (1984). Penguin Island draft management plan. Perth, W.A : National Parks Authority and Dept. of Conservation & Environment.         CRANE, KEVIN ([1995]) Discovering Penguin Island and the Shoalwater Islands Marine Park / Kevin Crane, Carolyn Thomson and Peter Dans 64 p. : col. ill. Dept. of Conservation & Land Management, Como, W.A.
Penguin Island Penguin Island Penguin Island	National Parks Authority, Perth         CHAPE, STUART (1984) Penguin Island : draft management plan / Stuart Chape 75 p. : ill., maps National Parks Authority, [Perth]         Chape, Stuart. (1984). Penguin Island draft management plan. Perth, W.A : National Parks Authority and Dept. of Conservation & Environment.         CRANE, KEVIN ([1995]) Discovering Penguin Island and the Shoalwater Islands Marine Park / Kevin Crane, Carolyn Thomson and Peter Dans 64 p. : col. ill. Dept. of Conservation & Land Management, Como, W.A.         DANS, PETER (1996) The changing face of Penguin Island / by Peter Dans ; photos by Michael James In:
Penguin Island Penguin Island Penguin Island	National Parks Authority, Perth         CHAPE, STUART (1984) Penguin Island : draft management plan / Stuart Chape 75 p. : ill., maps National Parks Authority, [Perth]         Chape, Stuart. (1984). Penguin Island draft management plan. Perth, W.A : National Parks Authority and Dept. of Conservation & Environment.         CRANE, KEVIN ([1995]) Discovering Penguin Island and the Shoalwater Islands Marine Park / Kevin Crane, Carolyn Thomson and Peter Dans 64 p. : col. ill. Dept. of Conservation & Land Management, Como, W.A.
Penguin Island Penguin Island Penguin Island Penguin Island	National Parks Authority, Perth         CHAPE, STUART (1984) Penguin Island : draft management plan / Stuart Chape 75 p. : ill., maps National Parks Authority, [Perth]         Chape, Stuart. (1984). Penguin Island draft management plan. Perth, W.A : National Parks Authority and Dept. of Conservation & Environment.         CRANE, KEVIN ([1995]) Discovering Penguin Island and the Shoalwater Islands Marine Park / Kevin Crane, Carolyn Thomson and Peter Dans 64 p. : col. ill. Dept. of Conservation & Land Management, Como, W.A.         DANS, PETER (1996) The changing face of Penguin Island / by Peter Dans ; photos by Michael James In: Landscope Vol. 12, no. 2 (1996/97) p. 28-35 : col. ill.
Penguin Island Penguin Island Penguin Island Penguin Island	National Parks Authority, Perth         CHAPE, STUART (1984) Penguin Island : draft management plan / Stuart Chape 75 p. : ill., maps National Parks Authority, [Perth]         Chape, Stuart. (1984). Penguin Island draft management plan. Perth, W.A : National Parks Authority and Dept. of Conservation & Environment.         CRANE, KEVIN ([1995]) Discovering Penguin Island and the Shoalwater Islands Marine Park / Kevin Crane, Carolyn Thomson and Peter Dans 64 p. : col. ill. Dept. of Conservation & Land Management, Como, W.A.         DANS, PETER (1996) The changing face of Penguin Island / by Peter Dans ; photos by Michael James In: Landscope Vol. 12, no. 2 (1996/97) p. 28-35 : col. ill.         Dans, Peter. (1996-7). The changing face of Penguin Island. Landscope vol.12, no.2 (Summer 1996-97) p.28-35.
Penguin Island	National Parks Authority, Perth         CHAPE, STUART (1984) Penguin Island : draft management plan / Stuart Chape 75 p. : ill., maps National Parks Authority, [Perth]         Chape, Stuart. (1984). Penguin Island draft management plan. Perth, W.A : National Parks Authority and Dept. of Conservation & Environment.         CRANE, KEVIN ([1995]) Discovering Penguin Island and the Shoalwater Islands Marine Park / Kevin Crane, Carolyn Thomson and Peter Dans 64 p. : col. ill. Dept. of Conservation & Land Management, Como, W.A.         DANS, PETER (1996) The changing face of Penguin Island / by Peter Dans ; photos by Michael James In: Landscope Vol. 12, no. 2 (1996/97) p. 28-35 : col. ill.

Island group	Reference
Island, group	DUNLOP, J. N. ([1988]) The tombolo area of Penguin Island : a wildlife management plan / [J.N. Dunlop] [20]
Penguin Island	leaves : maps Dept. of Conservation & Land Management, [Perth]
	DUNLOP, J. N. ([1989]) Population biology of the bridled tern, Sterna anaethetus on Penguin Island, south-
Penguin Island	western Australia / by J.N. Dunlop and J. Jenkins 23 leaves J. Dunlop, Murdoch, W.A.
0	DUNLOP, J. N. (1988) Penguin Island, Shoalwater Bay, Western Australia : seabird islands, no. 188 / [J.N.
Penguin Island	Dunlop, N.I. Klomp, R.D. Wooller] Reprinted from: Corella Vol. 12 (1988) p. 93-98
	DUNLOP, J. N. (1992) Known-age birds at a subtropical breeding colony of the bridled tern (Sterna anaethetus) :
Penguin Island	a comparison with the sooty tern / J.N. Dunlop and J. Jenkins In: Colonial waterbirds Vol. 15 (1992) p. 75-82
Den autia Jalan d	DUNU OD JUNU (NUO) (4000) The Nieturel Ulatery of The Drivited Terr on Density Island Mesters Australia 40 m
Penguin Island	DUNLOP, J. N. (NIC) (1998) The Natural History of The Bridled Tern on Penguin Island, Western Australia 48 p. Dunlop, J. N. and Bamford, M.J. (2002). The seabirds of Penguin Island, Western Australia. Como, W.A.: Dept. of
Penguin Island	Conservation and Land Management.
renguin Islanu	Dunlop, J. N. and Rippey, El;izabeth (2007?). The natural history of the bridled tern on Penguin Island, Western
Penguin Island	Australia. Naragebup Rockingham Regional Environment Centre. ISN 0646461990
Penguin Island	Dunlop, J. N.(1988). Penguin Island, Shoalwater Bay, W.A. Corella, vol.12 no.3, p.93-98.
	GARAVANTA, C. A. M. (2000) Courtship behaviour and breeding biology of bridled terns Sterna anaethetus on
Penguin Island	Penguin Island, Western Australia / C.A.M. Garavanta & R.D. Wooller In: Emu Vol. 100 (2000) p. 169-174
	HUSSEY, PENNY (1973) Penguin Island, Safety Bay / Penny Hussey In: Western Australian naturalist Vol. 12
Penguin Island	(1973) p. 117-120 : ill.
	KLOMP, N. I. (1988) Diet of little penguins, Eudyptula minor, on Penguin Island, Western Australia / N.I. Klomp
Penguin Island	and R.D. Wooller In: Australian journal of marine and freshwater research Vol. 39 (1988) p. 633-639
Den avrin Jalan J	KLOMP, N. I. (1988) The size of little penguins, Eudyptula minor, on Penguin Island, Western Australia / N.I.
Penguin Island	Klomp and R.D. Wooller In: Records of the Western Australian Museum Vol. 14 (1988) p. 211-215
Donguin Jolond	KLOMP, N. J. (1991) Patterns of arrival and departure by breeding little penguins at Penguin Island, Western
Penguin Island	Australia / N.J. Klomp & R.D. Wooller In: Emu Vol. 91 (1991) p. 32-35 Klomp, N.I. (1988). The size of little penguins Eudyptula minor on Penguin Island. Records of the Western
Penguin Island	Australian Museum, 1988, p.211-223.
enguin isiana	KLOMP, NICHOLAS IGNATIUS (1987) The breeding biology and diet of the little penguin Eudyptula minor
Penguin Island	(Forster) on Penguin Island, Western Australia 121 p. N. Klomp, [Murdoch, W.A.]
	KLOMP, NICK (1988) Little penguins, Eudyptula minor, on Penguin Island, Western Australia / [Nick Klomp] 9
Penguin Island	leaves N. Klomp, [Murdoch, W.A.]
	LANE, J. A. K. (1994) Report on count of silver gulls on Carnac and Penguin Islands on 18 May 1994 / J.A.K.
Penguin Island	Lane Dept. of Conservation & Land Management, Como, W.A.
	LANE, PETER (2004) Geology of Western Australia's national parks : geology for everyone / Peter Lane xiv, 102
Penguin Island	p. : col. ill., col. maps P. Lane, Margaret River, W.A.
	MacDonald, Malcom Donald (1992). Oral History Collection & Alexander Library Building. Interview with Malcolm
Penguin Island	Donald McDonald and Jim Lemon [sound recording] 3rd Fl, Battye Oral Hist OH2511/16 A/r
Denguin Jelend	ORR, KATE ([1992]) Shoalwater Islands : management plan, 1992-2002 / planning team, Kate Orr, Greg Pobar
Penguin Island	viii, 87 p. : maps Dept. of Conservation & Land Management, [Como, W.A.] ORR, KATE (1992) Shoalwater Islands : analysis of the public submissions to the draft management plan /
Penguin Island	prepared by Kate Orr and Alan Clarke 41 p. Dept. of Conservation & Land Management, [Como, W.A.]
	PENNACCHIO, MARCELLO (2000) Blood sampling of king's skink at Penguin Island for genetic studies / Marcello
Penguin Island	Pennacchio 3 leaves : ill. Curtin University, Bentley, W.A.
	Playford, Phillip E. (1950). Penguin Island. Perth : University of Western Australia, Geographical Laboratory. 3rd
Penguin Island	FI, Battye Shelves Q 994.1 PLA
-	
	RIPPEY, ELIZABETH (1995) Plants of the Perth coast and islands / by Elizabeth Rippey ; with descriptions of the
Penguin Island	plants by Barbara Rowland xii, 292 p. : ill. (chiefly col.) ; col. maps University of W.A. Press, Nedlands, W.A.
	SEDGWICK, L. E. (1973) Plant distribution on Penguin Island / L.E. Sedgwick In: Western Australian naturalist
Penguin Island	Vol. 12 (1973) p. 166 : ill.
	WIENECKE, B. C. (1995) Adoption of chicks by little penguins Eudyptula minor on Penguin Island, Western
Penguin Island	Australia / B.C. Wienecke In: Emu Vol. 95 (1995) p. 119-122
Donguin Island	WIENECKE, BARBARA C. ([1990]) The population biology of little penguins on Penguin Island, W.A. / Barbara C.
Penguin Island	Wienecke [14] leaves : 1 map Dept. of Conservation & Land Management, [Como, W.A.] WIENECKE, BARBARA CHRISTINE (1989) The breeding patterns of little penguins on Penguin Island, Western
	Australia, in relation to dietary and oceanographic factors / Barbara Christine Wienecke [188] leaves : ill., maps B.
Penguin Island	Wienecke, [Murdoch, W.A.]
	LANE, J. A. K. (1978) Seabird islands. No. 61, Saint Alouarn Island, Western Australia / J.A.K. Lane In: Corella p.
Saint Alouarn Islands	36-37
	LANE, S. G. (1978) The little shearwater on St. Alouarn Island, W.A. / S.G. Lane In: Western Australian naturalist.
Saint Alouarn Islands	Vol. 14 (1978) p. 55
	Abbott, I. (1980). The floras of 37 south-western Australian islands. WA Herbarium Research Notes No. 3, Feb
Sandy Island	1980, pp 19-45
	(1987) Saladin Oilfield development : environmental review and management programme. Volume 2, technical
	appendices : report to West Australian Petroleum Pty Ltd / by LeProvost Semeniuk & Chalmer [236] p. : col. ill.,
Serrurier Island	maps LeProvost, Semeniuk & Chalmer, Subiaco, W.A.

Island, group	Reference
_	(1990) Interim guidelines for operations : Serrurier Island Nature reserve, July 1990 / compiled by G.A. Oliver 13,
Serrurier Island	[11] p. : maps Dept. of Conservation & Land Management, [Karratha, W.A.?]
	(1993) Environmental appraisal of proposed TP/6 transition zone 2D seismic programme, Serrurier Island : report
<b>.</b>	to BHP Petroleum Pty Ltd / by LeProvost Environmental Consultants in association with Astron Environmental 54,
Serrurier Island	7 leaves : col. maps LeProvost, Como, W.A.
	(1994) Serrurier Island, post-survey terrestrial environmental report : TP/6 transition zone 2D seismic programme :
	report / prepared by Astron Environmental 1 v. (various leaves) : ill. Astron Environmental, [East Victoria Park,
Serrurier Island	W.A.]
Corrunian Joland	(1998) Environmental assessment and management TP/6 transitional and conventional seismic program / Apache Energy 35, [36] leaves : maps Apache Energy, [Perth?]
Serrurier Island	MORO, D. (1996) Thevenard Island mouse : translocation to Serrurier Island, Western Australia / D. Moro In: Re-
Serrurier Island	Introduction News p. 21-22
	MORO, D. (1997) Removal of a feral cat from Serrurier Island / D. Moro In: Western Australian naturalist Vol. 21
Serrurier Island	(1997) p. 153-156
Serrurier Island	Moro, D. and Stanley, F. (2001). Pearls of the Pilbara. Landscope, Winter 2001, p. 34-46
	MORO, DORIAN ([1994]) Translocation proposal : Thevenard Island mouse : Thevenard Island to Serrurier Island
Serrurier Island	/ Dorian Moro 14 leaves Dept. of Conservation & Land Management, [Como, W.A.]
	MORO, DORIAN (2001) Pearls of the Pilbara / by Dorian Moro and Fran Stanley In: Landscope Vol. 16, no. 4
Serrurier Island	(2001) p. 34-40 : col. ill.
	MORO, DORIAN (2001) Update of translocation of Thevenard Island mice to Serrurier Island, Western Australia :
Serrurier Island	success and excess / contributed by Dorian Moro Reprinted from: Re-introduction news Vol. 20 (2001) p. 17-18
Serrurier Island	Oliver, G. A. (1992). Interim guidelines for operations : Serrurier Island Nature Reserve. CALM, Perth
	Segal, Naomi and Fuller, Roy. (1995). Why BHP must leave the Serrurier Islands complex alone : a submission by
	Greenpeace Perth on TP/6 permit wide exploration drilling Exmouth-Onslow, Western Australia consultative
	environmental review. submission by Greenpeace Perth on TP/6 permit wide exploration. Perth, W.A :
Serrurier Island	Greenpeace Australia.
	Alford, J.J., Keighery, G.J. and Trudgeon, M.E. (in prep?). Floras of 29 islands of the Freycinet Sound, Shark Bay
Shark Bay islands	World Heritage Area, Western Australia.
	Burbidge, A.A. and Fuller, P.J. (2000). The breeding seabirds of Shark Bay, Western Australia. CALMScience
Shark Bay islands	3(2), 109-124.
Shelter Island	report(s) on rat eradication?? South Coast Region?? Peter Collins??
Sugarloaf Rock	Anon. (1989). Red-tailed tropicbirds Western Australia Sugarloaf rock. Landscope, Autumn 1989, p.46+
	TARBURTON, M. K. (1968) Nesting of the red- tailed tropic-bird at Sugarloaf Rock, near Cape Naturaliste / M.K.
Sugarloaf Rock	Tarburton In: Western Australian naturalist Vol. 11 (1968) p. 44-45
	TARBURTON, M. K. (1971) Further observations on the red-tailed tropic-bird at Sugarloaf Rock, Cape Naturalist /
Sugarloaf Rock	M.K. Tarburton In: Western Australian naturalist Vol. 12 (1971) p. 24
	TARBURTON, M. K. (1977) Nesting of the red- tailed tropicbird at Sugarloaf Rock, W.A. / M.K. Tarburton In: Emu.
Sugarloaf Rock	Vol. 77 (1977) p. 122-126
	The red-tailed tropic-birds of Sugarloaf Rock. Perth [W.A.] : [Govt. Pr.], 1978. 4p. 3rd Fl, Battye PR Cabinet
Sugarloaf Rock	PR9392
	Abbott, I. (1980). The floras of 37 south-western Australian islands. WA Herbarium Reseaerch Notes No. 3, Feb
Fern Island	1980, pp 19-38
	(1987) A baseline terrestrial biological survey of Thevenard Island, W.A. / for Wapet, Perth, W.A. by Dinara Pty Lto
Thevenard Island	(W.H. & M.A. Butler) [13] leaves Dinara, Perth
	(1987) Saladin Oil Field development : West Australian Petroleum Pty Ltd : report and recommendations of the
Thevenard Island	Environmental Protection Authority iv, 17 leaves : maps Environmental Protection Authority, Perth
	(1987) Saladin Oilfield development : environmental review and management programme. Volume 1 : report to
<b></b>	West Australian Petroleum Pty Ltd / by LeProvost Semeniuk & Chalmer 107 p. : col. ill., maps LeProvost,
Thevenard Island	Semeniuk & Chalmer, Subiaco, W.A.
	(1987) Saladin Oilfield development : environmental review and management programme. Volume 2, technical
	appendices : report to West Australian Petroleum Pty Ltd / by LeProvost Semeniuk & Chalmer [236] p. : col. ill.,
Thevenard Island	maps LeProvost, Semeniuk & Chalmer, Subiaco, W.A.
	(1987) Saladin Oilfield development : environmental review and management programme. Volume 3, technical
	appendix 7 : report to West Australian Petroleum Pty Ltd / by LeProvost Semeniuk & Chalmer 1 v. (various
Thevenard Island	pagings) : maps LeProvost, Semeniuk & Chalmer, Subiaco, W.A.
	(1988) Saladin Field development, Thevenard Island : environmental management programme / West Australian
Thevenard Island	Petroleum Pty Ltd 51, [40] leaves : maps West Australian Petroleum, Perth
	(1992) Saladin Oilfield : triennial environmental management report / West Australian Petroleum Pty Ltd 82
Thevenard Island	leaves, [386] p. : col. ill., col. maps West Australian Petroleum, Subiaco, W.A.
<b>-</b>	(1993) Annual report of environmental management of oilfield operations on Thevenard Island / West Australian
Thevenard Island	Petroleum Pty Limited 42, 28 p., 13 leaves : col. ill. West Australian Petroleum, [Perth]
<b>.</b>	(1994) Environmental appraisal and management of the Crest/Saladin Mardie development on Thevenard Island /
Chovonard Island	West Australian Petroleum Pty Limited 40, [84] p. : col. maps West Australian Petroleum, Perth
Thevenard Island	(1994) Recovery Team updates In: WATSNU No. 3 (1994) p. 9
Thevenard Island Thevenard Island Thevenard Island Thevenard Island Thevenard Island	(1994) Recovery Team updates In: WATSNU No. 3 (1994) p. 9 (1995) Thevenard Island mouse In: WATSNU Vol. 2, no. 1 (1995) p. 4 (1996) Thevenard Island mouse In: WATSNU Vol. 3, no. 1 (1996) p. 3

Island, group	Reference
	(1997) The Thevenard Island mouse : taxonomic and conservation implications from mitochondrial DNA sequence
	variation / D. Moro [et al.] Reprinted from: Conference abstracts : proceedings of the 44th Annual Conference o
Thevenard Island	the Genetics Society of Australia Inc. (1997) p. 50
Thevenard Island	(1997) Thevenard Island mouse In: WATSNU Vol. 4, no. 1 (1997) p. 4
	(1998) Environmental management plan, Mackerel Islands lease, Thevenard Island / Mackerel Islands Pty Ltd 3 p
Thevenard Island	Mackerel Islands, [Onslow, W.A.]
	(1998) The Thevenard Island mouse : historic and conservation implications from mitochondrial DNA sequence-
Thevenard Island	variation / D. Moro [et al.] In: Pacific conservation biology Vol. 4 (1998) p. 282-288 : 1 map
	(1999) Thevenard Island annual environmental report, 1998 / West Australian Petroleum Pty Limited ii, 31, [44] p.
Thevenard Island	col. ill., maps West Australian Petroleum, [Perth?]
	(2000) Sea turtles of the Indo-Pacific : research, management and conservation / edited by Nicolas Pilcher &
Thevenard Island	Ghazally Ismail xxii, 361 p. : ill., maps ASEAN Academic, London
	(2000) Thevenard Island annual environmental report, 1999 / Chevron Australia Pty Ltd iv, 37, [56] p. : col. ill.,
Thevenard Island	maps Chevron Australia, [Perth?]
	(2002) Turning the tide : the eradication of invasive species : proceedings of the International Conference on
Thevenard Island	Eradication of Island Invasives / edited by C.R. Veitch and M.N. Clout viii, 414 p. : maps IUCN, Gland, Switzerland
	(2004) WA oil asset - Barrow and Thevenard Islands : weed management plan / prepared by Astron
Thevenard Island	Environmental ; prepared for ChevronTexaco Australia Pty Ltd v, 97 p. Astron Environmental, Karratha, W.A.
	BUTLER, HARRY ([1988]) Saladin field, Thevenard Island environmental induction [videorecording] / narrated by
Thevenard Island	Harry Butler 1 videocassette (7 min.) : sd., col. West Australian Petroleum, [Perth]
	CHEVRON TEXACO AUSTRALIA (2004) Thevenard Island, Western Australia. Operations Fifth Triennial
Thevenard Island	Environmental Report 2001-2003 97 p. Appendix A - I
	KENDRICK, PETER ([1998]) Thevenard Island Mouse Recovery Team : annual report, 1997 / by Peter Kendrick 8
Thevenard Island	leaves Dept. of Conservation & Land Management, Wanneroo, W.A.
	KENDRICK, PETER ([1999]) Thevenard Island Mouse Recovery Team : annual report, 1998 / by Peter Kendrick
Thevenard Island	11 leaves Dept. of Conservation & Land Management, Wanneroo, W.A.
	MASLIN, B. R. (2007) The Acacia bivenosa group of wattles on Airlie & Thevenard islands, Pilbara region, W.A. :
	a report produced for Apache Energy & Chevron Australia / by B.R. Maslin 36 p. : col. ill. Dept. of Environment &
Thevenard Island	Conservation, Kensington, W.A.
	MORO, D. (1996) Thevenard Island mouse : translocation to Serrurier Island, Western Australia / D. Moro In: Re-
Thevenard Island	Introduction News p. 21-22
	MORO, D. (1999) Water and sodium requirements of field populations of house mice (Mus domesticus) and short-
	tailed mice (Leggadina lakedownensis) on Thevenard Island, in the arid Pilbara region of Western Australia / D.
Thevenard Island	Moro Reprinted from: Journal of comparative physiology. B Vol. 169 (1999) p. 419-428
	MORO, D. (2000) Movements and refugia of Lakeland Downs short-tailed mice, Leggadina lakedownensis, and
	house mice, Mus domesticus, on Thevenard Island, Western Australia / D. Moro & K.D. Morris In: Wildlife
Thevenard Island	research Vol. 27 (2000) p. 11-20
	MORO, D. (2001) Evaluation and cost benefits of controlling house mice Mus domesticus on islands : an example
	from Thevenard Island, Western Australia / D. Moro In: Eradication of Island Invasives: Practical Actions and
They energy laland	Results Achieved at the University of Auckland, 19-23 February 2001 p. 26 IUCN Species Survival Commission,
Thevenard Island	Invasive Species Specialist Group, Auckland, N.Z.
	MORO, D. (2001) Evaluation and cost-benefits of controlling house mice (Mus domesticus) on islands : an
<b>T</b> I	example from Thevenard Island, Western Australia / D. Moro Reprinted from: Biological conservation Vol. 99
Thevenard Island	(2001) p. 355-364
Thevenard Island	Moro, D. and Stanley, F. (2001). Pearls of the Pilbara. Landscope, Winter 2001, p. 34-42
<b>-</b>	MORO, DORIAN ([1994]) Translocation proposal : Thevenard Island mouse : Thevenard Island to Serrurier Island
Thevenard Island	/ Dorian Moro 14 leaves Dept. of Conservation & Land Management, [Como, W.A.]
<b>-</b>	MORO, DORIAN (1995) Thevenard Island mouse / by Dorian Moro In: Landscope Vol. 11, no. 1 (1995) p. 20 :
Thevenard Island	col. ill.
	MORO, DORIAN (1996) Status and conservation of the Thevenard Island mouse, Leggadina lakedownensis,
Thevenard Island	Western Australia / Dorian Moro Reprinted from: Newsletter of the Australian Mammal Society Nov. 1996 p. 32
	MORO, DORIAN (1996) The Thevenard Island mouse : is its safety secure? / Dorian Moro Reprinted from: Wapet
Thevenard Island	world Vol. 25 (1996) p. 5 : ill.
	MORO, DORIAN (1996) Thevenard Island Mouse Recovery Team : annual report, 1995 / by Dorian Moro and
Thevenard Island	Keith Morris 7 p. Dept. of Conservation & Land Management, Wanneroo, W.A.
	MORO, DORIAN (1997) Interactions between native and introduced rodents in an insular environment : strategies
	for the conservation of the Thevenard Island short-tailed mouse / Dorian Moro 241 p. : ill. (some col.), maps D.
Thevenard Island	Moro, Nedlands, W.A.
	MORO, DORIAN (1997) Thevenard Island Mouse Recovery Team : annual report, 1996 / by Dorian Moro 9 leaves
Thevenard Island	: 1 map Dept. of Conservation & Land Management, Wanneroo, W.A.
	MORO, DORIAN (1999) Evaluation and cost-benefits of controlling house mice (Mus domesticus) on Thevenard
Thevenard Island	Island, Western Australia / Dorian Moro 32 p. : maps Dept. of Conservation & Land Management, Woodvale, W.A.
	MORO, DORIAN (2000) Population structure and dynamics of sympatric house mice, Mus domesticus, and
	Lakeland Downs short-tailed mice, Leggadina lakedownensis, on Thevenard Island, Western Australia / Dorian
Thevenard Island	Moro Reprinted from: Wildlife research Vol. 27 (2000) p. 257-268

Island, group	Reference
	MORO, DORIAN (2001) Pearls of the Pilbara / by Dorian Moro and Fran Stanley In: Landscope Vol. 16, no. 4
Thevenard Island	(2001) p. 34-40 : col. ill.
	MORO, DORIAN (2001) Update of translocation of Thevenard Island mice to Serrurier Island, Western Australia :
Thevenard Island	success and excess / contributed by Dorian Moro Reprinted from: Re-introduction news Vol. 20 (2001) p. 17-18
	MORRIS, K. (1988) Conservation of Forrest's mouse Leggadina forresti on Thevenard Island (ABSTRACT) / K.
	Morris In: Department of Conservation and Land Management, Western Australia, Research Information News p.
Thevenard Island	4
	MORRIS, K. D. (1988) The conservation of Forrest's mouse, Leggadina forresti on Thevenard Island / K.D. Morris.
Thevenard Island	- Draft 11, [12] leaves : maps Dept. of Conservation & Land Management, Wanneroo, W.A.
	MORRIS, K. D. (1989) The conservation of Leggadina (Muridae) on Thevenard Island, W.A. / K.D. Morris
Thevenard Island	Reprinted from: Newsletter of the Australian Mammal Society Spring 1989 p. 15
	MORRIS, K. D. (1993) Interim wildlife management guidelines for the Thevenard Island Mouse, Leggadina aff.
Thevenard Island	lakedownensis / K.D. Morris 4 leaves Dept. of Conservation & Land Management, Woodvale, W.A.
	MORRIS, KEITH (1995) Thevenard Island Mouse Recovery Team : annual report, 1994 / by Keith Morris, Peter
Thevenard Island	Kendrick and Dorian Moro ii, 4 p. Dept. of Conservation & Land Management, Wanneroo, W.A.
	WAPET (1994) ENVIRONMENTAL APPRAISAL AND MANAGEMENT OF 1994 CIVIL CONSTRUCTION
Thevenard Island	PROJECTS ON THEVENARD ISLAND
	WAPET (1995) CREST/SALADIN MARDIE DEVELOPMENT ACCESS ROAD CONSTRUCTION PAVEMENT
Thevenard Island	EVALUATION REPORT WAPET
	West Australian Petroleum Pty. Ltd. (1993). Annual report of environmental management of oilfield operations on
	Thevenard Island. (also later reports, later ones authored by Chevron Australia.) (see Alexander Library extract for
Thevenard Island	other oilfield environmental reports.)
	([2003]) Turquoise Coast island nature reserves : analysis of public submissions, 2003 / Department of
	Conservation and Land Management, Conservation Commission of Western Australia 22 leaves Dept. of
Whitlock Island	Conservation & Land Management, Kensington, W.A.
	(1993) Carnarvon fascine development : Shire of Carnarvon : report and recommendations of the Environmental
Whitlock Island	Protection Authority 1 v. (various pagings) : maps Environmental Protection Authority, Perth
	(2001) Turquoise Coast island nature reserves : draft management plan, 2001 / Department of Conservation and
Whitlock Island	Land Management, Conservation Commission Western Australia vi, 59 p. : 2 maps Dept. of Conservation & Land
	Management, Kensington, W.A.
	(2004) Turquoise Coast island nature reserves : management plan, 2004 / Department of Conservation and Land
Whitlook Jolond	Management, Conservation Commission of Western Australia v, 86 p. : 2 maps Dept. of Conservation & Land
Whitlock Island	Management, Kensington, W.A.
	Abbott, I. (1980). The floras of 37 south-western Australian islands. WA Herbarium Research Notes No. 3, Feb
Whitlock Island	1980, pp 19-40
	CHENG, JENNY CHIH-HSUAN (2000) Estimation of population size of the dibbler (Parantechinus apicalis) during
	1997-1999 on two islands in Jurien Bay, Western Australia / Jenny, Chih-Hsuan, Cheng v, 51 leaves : col. ill. J.
Whitlock Island	Cheng, Nedlands, W.A.
	MCCULLOCH, CALLUM (1998) The demography and habitat use of the dibbler (Parantechinus apicalis) on two
Whitlock Island	islands in Jurien Bay, Western Australia / Callum McCulloch 60 leaves : col. ill. C. McCulloch, Nedlands, W.A.
Whitlock Island	
	MILLER, SUSAN (2000) Food availability on Boullanger and Whitlock islands for the dibblers, (Paratechinus

# DEPARTMENT OF ENVIRONMENT AND CONSERVATION RESPONSES TO FINAL REPORT – STATUS PERFORMANCE ASSESSMENT: BIODIVERSITY CONSERVATION ON WESTERN AUSTRALIAN ISLANDS

Responses to the specific recommendations follow.

#### CONTEXT RECOMMENDATIONS (SECTION 3.5)

1. Priorities for island surveillance and management be developed. Priority development should take a risk management approach. Biosecurity surveillance of important islands be allocated a high priority.

Supported. A priority approach is in place in an informal manner through regional management arrangements. In addition, DEC's threatened fauna recovery plans include a monitoring component which applies to island populations for some species. There is a need for heightened biosecurity activity with key islands and this will be pursued within available resources.

# 2. A public education program about island biosecurity be developed and implemented, the primary target should be boat owners.

Supported. DEC undertakes public education about biosecurity for offshore islands through a number of mechanisms. These information strategies vary with the nature of visitation, the values at risk, and threat evaluation. Information includes advice on restricted landing sites, prohibition on taking pets to islands and general biosecurity issues. Information may also be presented in a combined approach, including coastal, marine and island conservation issues, often associated with marine parks and reserves. Examples of information brochures which include biosecurity information are those pertaining to Bernier and Dorre Islands, the Montebello Islands Marine Park brochure and the Dampier Archipelago information sheet. Onsite fixed information panels with biosecurity information include those applying to Lancelin Island and Jurien Bay Marine Park. The production of a generic information pamphlet for biosecurity on conservation islands will be further considered.

3. Further research into the conservation of island (including littoral zone) biodiversity is required. Priorities include: biogeographic survey of reserved islands for which data do not exist or are of poor quality, fire effects and management, and weed distribution, effects and control.

Supported. DEC's Science Division regularly reviews its research priorities, and sets priorities on a statewide basis. "A strategic plan for biodiversity conservation research 2008 – 2017" is the most recent documentation of this approach. The plan includes as a strategic goal, within five years, to develop a ten year plan for the terrestrial and marine biological survey of WA. A further ten year goal is to conduct necessary research to improve the conservation status of threatened fauna especially taxa that were once widespread on the mainland but now are restricted to islands. Other goals relate to the conservation of species, management of threatening processes, and climate change, which will apply to island environments as well as mainland environments. Offshore islands are included as a priority area for biodiversity conservation in a number of current research projects including the Kimberley Islands Biological Survey, and a number involving threatened species on offshore islands. The Australian Institute of Marine Science also undertakes investigation into the fringing coral reefs around the WA coast, which DEC is able to link to through the WA Marine Science Institution, and which may provide some information on littoral zones associated with reserved islands.

4. Research be conducted to identify islands and species on islands, particularly endemics, that will be deleteriously affected by climate change. A first step should be to conduct bioclimatic modelling for species, subspecies or populations of mammals, land birds and reptiles restricted to WA islands. Bioclimatic modelling should also be conducted for all threatened species and any others identified by experts as being likely to be adversely affected by climate change. DEC Policy 29 'Translocation of threatened fauna and flora' should be reviewed so that it includes climate change as a factor to be considered when considering proposed translocations.

Supported. Climate change has been recognised within DEC as a research and management issue, and is being included in research planning for science and climate change investigation (refer to the strategic plan noted above). Specifically, climate change was identified as a threat to WA's island biodiversity at a science planning workshop organised by DEC's Science Division in 2008. Broad concept plans were developed, and the following issues were raised at the workshop: the direct impact on island biodiversity, particularly threatened mammal species; and the impact of rising sea levels on WA's islands, in particular for turtle species which use beaches for nesting.

5. Information on sea turtle breeding beaches should be reviewed and those likely to be affected deleteriously by climate change identified. Modelling and other information should be used to develop climate change response plans.

Supported. A marine turtle recovery plan is being prepared by DEC. The marine turtle recovery team has committed to collect, collate and map information on important nesting sites; conduct surveys for further important nesting sites that are currently not well known; and develop a research plan for turtles in WA, including to predict, monitor, model and manage the effects of climate change on marine turtle biology, ecology and habitat. Major and minor nesting sites (where tagging has been undertaken) have been mapped for flatback, green, hawksbill and loggerhead turtles in the draft recovery plan.

6. Research priorities for islands be reviewed and funds be allocated to conduct high priority projects. There be a specific allocation in the Nature Conservation budget to island conservation reserve management and research.

Supported in part. DEC research priorities are set in a statewide context, however, island biogeography and conservation are recognised as high priority areas. As stated above, a current survey of Kimberley islands, and the recognition of climate change as a research priority are current examples of relevant research priorities being set for offshore islands. DEC does not support setting aside a specific budget for island conservation management and research, but will continue to consider island issues in the overall Nature Conservation budget context. In the current financial context, any call for the allocation of (additional) funds to a specific area needs to recognise (and preferably identify) compensating reductions in funding elsewhere.

#### PLANNING RECOMMENDATIONS (SECTION 4.7)

 Class A status should be sought for all conservation reserve islands that are not so classified.

Supported. This is a worthwhile goal for all high conservation value island reserves, but achieving this is dependent on gaining the support of other parties.

- 3
- 2. The seaward limit of island conservation reserves should be extended to low water mark to protect the littoral zone, excluding those surrounded by marine conservation reserves where the littoral area should be incorporated into the marine park.

Supported as a general principle, to be pursued in revising the boundaries of conservation reserves, subject to recognising existing use patterns.

3. Management Plans be developed for all islands with important biodiversity conservation values. Islands with no management plans could be covered by developing plans that include many islands within a region. While some islands will necessarily require a detailed plan that covers one or a few islands; the majority can be adequately covered by 'overview' plans embracing many islands. Groupings could be by archipelago, Interim Bioregionalisation of Australia (IBRA) or Integrated Marine and Coastal Regionalisation of Australia (IMCRA) regions or by DEC administrative Region or District boundaries.

Supported, subject to statewide management planning priorities.

4. Translocations to islands, particularly in the southern two-thirds of WA, be considered further only after a wide-ranging review as there are few suitable islands and likely to be increasing demand.

Supported in part. DEC currently maintains a rigorous translocation assessment and approval process and a Western Shield translocation planning document exists which includes options for offshore islands. There is also the Ian Abbott case study on translocations referenced in the report. Recent DEC island translocations have included Gilbert's Potoroo to Bald Island. A standard question to be considered in translocation proposals involving islands is what other species occur on the island or could possibly be introduced in future. A formal database of island fauna, including potential species for future introduction, would be worthwhile and will be pursued, resources permitting.

5. A State-wide biosecurity plan be developed for island conservation reserves. The Plan should include procedures for regular surveillance, response to incursions and public education. (See also section 3.5.)

Supported. A standardised biosecurity plan for island conservation reserves will be worthwhile. As stated above, individual biosecurity procedures are in place for selected island reserves, including provisions in management plans where these exist.

6. An island ranking system be developed so that biosecurity surveillance and the use of scarce resources can be better planned.

Supported. Ranking of island priorities is undertaken as part of regional reserve management and other biodiversity conservation activities. A statewide island biosecurity risk ranking system would be worthwhile and will be pursued.

7. Emergency response plans for emergencies such as wildfire, biosecurity breaches, oil spills, etc. be prepared for all high priority islands. Climate change response plans also be developed (see also section 3.5).

Supported. Emergency response plans may be included in specific island reserve management plans, or in response to specific management activities (e.g. petroleum industry development). This could be pursued in concert with the biosecurity risk analysis outlined in recommendation 6 above.

- 4
- 8. Phase 2 of this SPA be conducted to review biodiversity conservation on islands not reserved and vested in CCWA.

Supported, subject to resources and priorities and cooperation from relevant stakeholders.

# INPUTS RECOMMENDATIONS (SECTION 5.2)

1. All DEC Regions with islands (that is, all Regions except Goldfields) have an identified budget for island conservation activities. The budget should be sufficient to allow regular visits to high priority islands by boat or helicopter.

Supported in part. Regional budgets are amalgamated and it would be problematic to attempt to fix budgets for subsets of departmental priorities. Island inspection schedules, should be established and followed, while allowing for some flexibility in response to particular annual budget pressures.

2. Visits to high priority islands be frequent and regular and include biosecurity surveillance. Staff visiting islands should be trained so that they can record necessary information.

Supported in part. The frequency and scheduling of island visits will continue to be subject to resource availability, along with any new risk assessment work that is undertaken. Such visits will be prioritised as part of the regional and statewide requirements for biodiversity conservation.

3. Where marine conservation reserves surround or are adjacent to island reserves, operational activities be coordinated, as is proposed in the Turquoise Coast Island Nature Reserves Management Plan.

Supported. Marine and terrestrial management activities are coordinated where possible. DEC management is best coordinated through the regional offices which seek to optimise staff and other resource use.

4. NatureMap or other online database system be developed for recording and extraction of information on biodiversity and management issues on islands. An easy-to-use, online data entry system would greatly improve information recording, as it would allow/encourage staff to enter data immediately after a trip. It should be a requirement that all DEC staff enter information after all island visits. Unpublished information should be acquired and entered into such a system.

Supported in part. DEC is currently redesigning the threatened flora and fauna databases to enable external data input. Once completed, any threatened or priority flora or fauna observations will be able to be recorded in these data management systems. The Australian Government is also developing a database system (modified from a system used in Victoria) which will enable threatened species management actions to be listed, and activities against those actions recorded. DEC intends to implement this system if it proves to meet the Department's management requirements.

5

5. Existing databases on islands (mammals, seabirds, turtles) be maintained and incorporated into NatureMap or other on-line database of island biodiversity.

Supported. DEC is currently collating threatened fauna datasets into a central corporate data management system. As these datasets are incorporated, they are made available to NatureMap as appropriate, and will thus be available for management and conservation purposes.

6. Available knowledge of islands in relation to conservation and management needs be reviewed and islands/island groups with insufficient data be targeted for biological survey.

Supported. DEC's Science Division has a ten year strategic plan for biodiversity conservation research. Biological survey priorities are set on a statewide basis. A current survey program is operating over a number of Kimberley islands.

7. Procedures be developed that allow naturalists to enter island biodiversity information into databases; ecotourism companies visiting islands be required to report on observations made during visits.

Supported (see reply to recommendation 4 above). A new web-based fauna survey return system has recently been developed by DEC. Under this system, all persons holding a scientific fauna licence will be able to submit fauna survey information online, which will then be available to DEC for management purposes.

8. A budget for research, monitoring and management be provided when island conservation management plans are approved.

Not agreed. Budgets are not specifically tied to management plan implementation, but priorities for budget expenditure take into account management plans and competing pressures and priorities. See also the response to recommendation 6 in section 3.5.

9. Marine reserve staff carry out island conservation work where islands occur within marine reserves.

Supported. All DEC field management staff should carry out relevant functions at the district level across DEC's operational roles.

## MANAGEMENT SYSTEMS RECOMMENDATIONS (SECTION 6.2)

1. Island conservation management be given a higher priority State-wide.

Not agreed. Island conservation management is already a high priority statewide, but sits within a range of other high priority activities. DEC will continue to focus management attention on islands as part of the statewide approach to management for biodiversity conservation. It is appropriate to renew staff awareness of the importance of island reserves and this can be done, in part, through circulation of the Burbidge report.

6

2. There be better monitoring of and response to illegal use of islands.

Supported. Analysis of the risks and biodiversity conservation priority of island conservation reserves will help better target resources in terms of illegal use and impacts. Management will continue to be undertaken within the context of statewide priorities and available resources.

3. Eradication programs, where feasible, be extended to all islands with feral animal populations.

Supported in part. Feral animal eradication programs will continue to be implemented in response to priority biodiversity conservation requirements. This will include the removal of feral animals where necessary prior to any proposed fauna introductions.

4. A review be conducted on the occurrence and impact of weeds on island conservation reserves. It should include bioclimatic modelling to indicate where weeds may spread under current and forecast climates. Weed eradication technology be developed and applied to high priority weeds. Development of buffel grass eradication technology or biological control be a very high priority.

Supported. DEC currently undertakes limited weed modelling but is aware of weed modelling work, including in the face of climate change, being undertaken within other organisations, such as CSIRO. Liaison will occur on this issue to enable management recommendations to be included in DEC's management programs and the review will be listed as a priority for future attention.

# **OUTCOMES RECOMMENDATIONS (SECTION 8.2)**

1. An assessment of the status of biodiversity conservation on non-vested islands be undertaken and include an assessment of the comprehensiveness, adequacy and representativeness of the island conservation reserves system.

Supported, noting that it would require significant resources and cooperation with a range of stakeholders. DEC is currently involved in the preparation of a Kimberley Science and Conservation Strategy. The purpose of this strategy is to help ensure the region's natural and cultural values are protected as its economic potential is fulfilled. This strategy is incorporating the results to date from the Kimberley Islands Biological Survey, which has been under way since 2007, and previous Kimberley island and mainland survey work by DEC and others, including the Western Australian Museum. The proposed assessment of non conservation reserve islands would best be conducted once the Kimberley strategy and Kimberley islands survey work are completed. The Commission may also wish to contract its own review of non-vested islands.